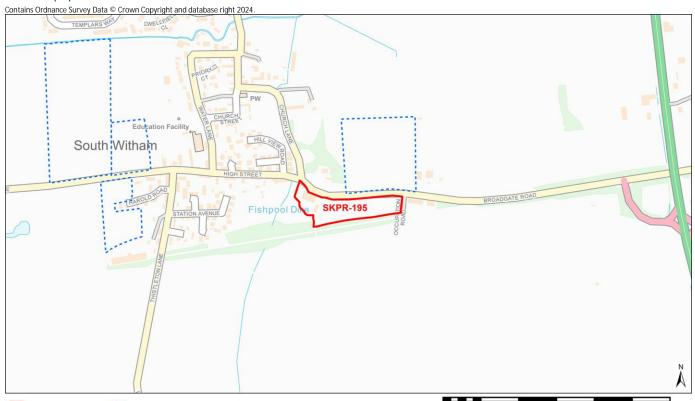
Site Name Land south of Broadgate Road. South Witham.



Ã								
300 400 500 m	200	100	0	100		unding Site	Surrounding S	Assessed Site
	<i>w</i> ay	15km av	re than		Distance: The neares	AQMA)	ement Area (AQMA)	Air Quality Manager
				ary (if any):	% Overlap with Site E			
						ERSITY	ND GEODIVERSIT	
		PA)	Area (SF		Distance: 10242m - S	Internationally Protected Site		
					% Overlap with Site B			
			WS	odge Meado	Distance:2902m - Cr	t (SSSI)	entific Interest (SSSI)	Site of Special Scien
					% Overlap with Site E			
				tham Quarry	Distance: 639m - Soi		Site	Local Geological Sit
				ary (if any):	% Overlap with Site E			
				tham Quarry	Distance: 640m - Soi	al Site	ant Geological Site	Regionally Importan
				ary (if any):	% Overlap with Site E			
				tham Verges	Distance: 158m - Sou			Local Wildlife Site
				ary (if any):	% Overlap with Site E			
				n's Pit	Distance: 10536m - 3		erve	Local Nature Reser
				ary (if any):	% Overlap with Site E			
			Voods	ast Morkery W	Distance: 1306m - W			Ancient Woodland
				ary (if any):	% Overlap with Site E			
				woodland	Distance: 28m - Deci			Priority Habitat
Overlap)	land (11%	us wood	eciduo	ary (if any): D	% Overlap with Site E			
							ONMENT	HISTORIC ENVIRO
		st	e Baptis	of St John The	Distance: 400m - Chi		ding	Grade I Listed Build
	any): 0	dary (if a	e Boun	ngs within Site	No. of Grade I Listed			
			as	Of St Nichola	Distance: 2005m - Cl		uilding	Grade II* Listed Buil
	any): 0	ındary (if	Site Bou	dings within S	No. of Grade II* Liste			
		'n	And Bar	armhouse A	Distance: 302m - Tar		ilding	Grade II Listed Build
	any): 0	ndary (if	te Bour	ings within Sit	No. of Grade II Listed			
mill and fishponds	tory, water	r precep	Templar	s of Knights T	Distance: 1329m - Ro		nent	Scheduled Monume
				ary (if any):	% Overlap with Site E			
mill and fish	• ·	• (s of Knights T	Distance: 1329m - Ro		nent	Scheduled Monume

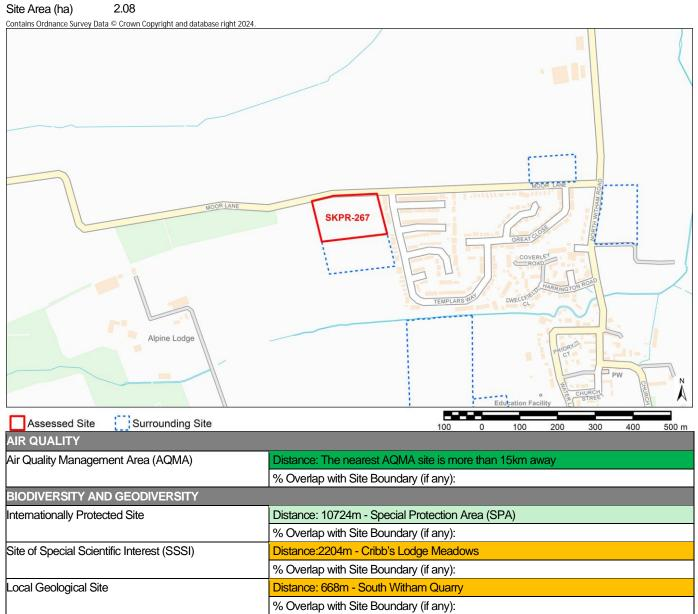
Conservation Area	Distance: 34m - South Witham Conservation Area
	% Overlap with Site Boundary (if any):
Registered Park and Garden	Distance: 5871m - Exton Park
	% Overlap with Site Boundary (if any):
LANDSCAPE	7 77
Tree Preservation Order (TPO)	Distance: 124m - 252- South Witham Water Lane
	No. of TPO's within Site Boundary (if any): 0
Flood Zone 2	Distance: 133
	% Overlap with Site Boundary (if any): 0
Flood Zone 3	Distance: 395
	% Overlap with Site Boundary (if any):
LAND, SOIL, AND WATER RESOURCES	
Agricultural Land Classification – Grade I	% Overlap with Site Boundary (if any): No Overlap with Grade 1 Agricultural Land
Agricultural Land Classification – Grade II	% Overlap with Site Boundary (if any): No Overlap with Grade 2 Agricultural Land
Agricultural Land Classification – Grade III	% Overlap with Site Boundary (if any): 100% - Overlap with Grade 3 Agricultural Land
Mineral Safeguarding Area	% Overlap with Site Boundary (if any): Limestone Mineral Safeguarding Area (100% Overlap)
Mineral Consultation Area	% Overlap with Site Boundary (if any):
River	Distance: 496m
	% Overlap with Site Boundary (if any):
Source Protection Zone	% Overlap with Site Boundary (if any): Direct overlap with Source Protection Zones 2/2c and/or 3
COMMUNITY WELLBEING	
Employment Site	Distance: 13475m - SKLP323
	% Overlap with Site Boundary (if any):
Primary Service - Shop	Distance: 378m
	No. of Shops within Site Boundary (if any): 0
Primary Service – Primary School	Distance: 423m
	No. of Primary Schools within Site Boundary (if any): 0
Primary Service – Secondary School/College	Distance: 9046m
	No. of Secondary Schools/Colleges within Site Boundary (if any): 0
Primary Service – Surgery	Distance: 4996m
	No. of Surgeries within Site Boundary (if any): 0
Town Centre	Distance: 0
	% Overlap with Site Boundary (if any):
Open Space	Distance: 373m - Parish Church
	% Overlap with Site Boundary (if any):
TRANSPORTATION	
Bus Route	Distance: 299m
Bus Stop	Distance: 370m
	No. of Bus Stops within Site Boundary (if any): 0
Train Station	Distance: 11921m
	No. of Train Stations within Site Boundary (if any): 0
Public Right of Way (PROW)	Distance: 189m - South Witham

Notes:

* Distances from sites to constraints have been calculated from a single point at the centre of each site boundary ** % Overlaps and Point Counts have been generated using the full extent of the site boundary of each site

^{***} In cases where % Overlap is 0 this means the constraint is **adjacent** to the site. Sites with no overlaps will be left blank

Site Name Land to South of Moor Lane, South Witham(Smaller)



Distance: The nearest AQMA site is more than 15km away
% Overlap with Site Boundary (if any):
Distance: 10724m - Special Protection Area (SPA)
% Overlap with Site Boundary (if any):
Distance:2204m - Cribb's Lodge Meadows
% Overlap with Site Boundary (if any):
Distance: 668m - South Witham Quarry
% Overlap with Site Boundary (if any):
Distance: 664m - South Witham Quarry
% Overlap with Site Boundary (if any):
Distance: 1282m - South Witham Verges
% Overlap with Site Boundary (if any):
Distance: 11606m - Stanton's Pit
% Overlap with Site Boundary (if any):
Distance: 2068m - Battlebourn Head
% Overlap with Site Boundary (if any):
Distance: 278m - Deciduous woodland
% Overlap with Site Boundary (if any):
Distance: 791m - Church Of St John The Baptist
No. of Grade I Listed Buildings within Site Boundary (if any): 0
Distance: 1972m - Church Of St Nicholas
No. of Grade II* Listed Buildings within Site Boundary (if any): 0
Distance: 726m - Priory Farmhouse
No. of Grade II Listed Buildings within Site Boundary (if any): 0
Distance: 868m - Remains of Knights Templar preceptory, watermill and fishponds
% Overlap with Site Boundary (if any):

Conservation Area	Distance: 650m - South Witham Conservation Area
	% Overlap with Site Boundary (if any):
Registered Park and Garden	Distance: 5642m - Easton Park
	% Overlap with Site Boundary (if any):
LANDSCAPE	7 77
Tree Preservation Order (TPO)	Distance: 803m - 252- South Witham Water Lane
, ,	No. of TPO's within Site Boundary (if any): 0
Flood Zone 2	Distance: 263
	% Overlap with Site Boundary (if any):
Flood Zone 3	Distance: 355
	% Overlap with Site Boundary (if any):
LAND, SOIL, AND WATER RESOURCES	
Agricultural Land Classification – Grade I	% Overlap with Site Boundary (if any): No Overlap with Grade 1 Agricultural Land
Agricultural Land Classification – Grade II	% Overlap with Site Boundary (if any): No Overlap with Grade 2 Agricultural Land
Agricultural Land Classification – Grade III	% Overlap with Site Boundary (if any): 100% - Overlap with Grade 3 Agricultural Land
Mineral Safeguarding Area	% Overlap with Site Boundary (if any): Limestone Mineral Safeguarding Area (100% Overlap), South Kesteven - Minerals Safeguarding Area (100% Overlap)
Mineral Consultation Area	% Overlap with Site Boundary (if any):
River	Distance: 262m
	% Overlap with Site Boundary (if any):
Source Protection Zone	% Overlap with Site Boundary (if any): No overlap with Source Protection Zones
COMMUNITY WELLBEING	
Employment Site	Distance: 12739m - SKLP323
1	
	% Overlap with Site Boundary (if any):
Primary Service - Shop	
Primary Service - Shop	% Overlap with Site Boundary (if any):
Primary Service - Shop Primary Service – Primary School	% Overlap with Site Boundary (if any): Distance: 353m
	% Overlap with Site Boundary (if any): Distance: 353m No. of Shops within Site Boundary (if any): 0 Distance: 769m No. of Primary Schools within Site Boundary (if any): 0
	% Overlap with Site Boundary (if any): Distance: 353m No. of Shops within Site Boundary (if any): 0 Distance: 769m No. of Primary Schools within Site Boundary (if any): 0 Distance: 9432m
Primary Service – Primary School	% Overlap with Site Boundary (if any): Distance: 353m No. of Shops within Site Boundary (if any): 0 Distance: 769m No. of Primary Schools within Site Boundary (if any): 0
Primary Service – Primary School	% Overlap with Site Boundary (if any): Distance: 353m No. of Shops within Site Boundary (if any): 0 Distance: 769m No. of Primary Schools within Site Boundary (if any): 0 Distance: 9432m No. of Secondary Schools/Colleges within Site Boundary (if any): 0 Distance: 4424m
Primary Service – Primary School Primary Service – Secondary School/College Primary Service – Surgery	% Overlap with Site Boundary (if any): Distance: 353m No. of Shops within Site Boundary (if any): 0 Distance: 769m No. of Primary Schools within Site Boundary (if any): 0 Distance: 9432m No. of Secondary Schools/Colleges within Site Boundary (if any): 0 Distance: 4424m No. of Surgeries within Site Boundary (if any): 0
Primary Service – Primary School Primary Service – Secondary School/College	% Overlap with Site Boundary (if any): Distance: 353m No. of Shops within Site Boundary (if any): 0 Distance: 769m No. of Primary Schools within Site Boundary (if any): 0 Distance: 9432m No. of Secondary Schools/Colleges within Site Boundary (if any): 0 Distance: 4424m No. of Surgeries within Site Boundary (if any): 0 Distance: 0
Primary Service – Primary School Primary Service – Secondary School/College Primary Service – Surgery	% Overlap with Site Boundary (if any): Distance: 353m No. of Shops within Site Boundary (if any): 0 Distance: 769m No. of Primary Schools within Site Boundary (if any): 0 Distance: 9432m No. of Secondary Schools/Colleges within Site Boundary (if any): 0 Distance: 4424m No. of Surgeries within Site Boundary (if any): 0 Distance: 0 % Overlap with Site Boundary (if any):
Primary Service – Primary School Primary Service – Secondary School/College Primary Service – Surgery	% Overlap with Site Boundary (if any): Distance: 353m No. of Shops within Site Boundary (if any): 0 Distance: 769m No. of Primary Schools within Site Boundary (if any): 0 Distance: 9432m No. of Secondary Schools/Colleges within Site Boundary (if any): 0 Distance: 4424m No. of Surgeries within Site Boundary (if any): 0 Distance: 0 % Overlap with Site Boundary (if any): Distance: 292m - Great Close Recreation Ground
Primary Service – Primary School Primary Service – Secondary School/College Primary Service – Surgery Town Centre Open Space	% Overlap with Site Boundary (if any): Distance: 353m No. of Shops within Site Boundary (if any): 0 Distance: 769m No. of Primary Schools within Site Boundary (if any): 0 Distance: 9432m No. of Secondary Schools/Colleges within Site Boundary (if any): 0 Distance: 4424m No. of Surgeries within Site Boundary (if any): 0 Distance: 0 % Overlap with Site Boundary (if any):
Primary Service – Primary School Primary Service – Secondary School/College Primary Service – Surgery Town Centre Open Space TRANSPORTATION	% Overlap with Site Boundary (if any): Distance: 353m No. of Shops within Site Boundary (if any): 0 Distance: 769m No. of Primary Schools within Site Boundary (if any): 0 Distance: 9432m No. of Secondary Schools/Colleges within Site Boundary (if any): 0 Distance: 4424m No. of Surgeries within Site Boundary (if any): 0 Distance: 0 % Overlap with Site Boundary (if any): Distance: 292m - Great Close Recreation Ground % Overlap with Site Boundary (if any):
Primary Service – Primary School Primary Service – Secondary School/College Primary Service – Surgery Town Centre Open Space TRANSPORTATION Bus Route	% Overlap with Site Boundary (if any): Distance: 353m No. of Shops within Site Boundary (if any): 0 Distance: 769m No. of Primary Schools within Site Boundary (if any): 0 Distance: 9432m No. of Secondary Schools/Colleges within Site Boundary (if any): 0 Distance: 4424m No. of Surgeries within Site Boundary (if any): 0 Distance: 0 % Overlap with Site Boundary (if any): Distance: 292m - Great Close Recreation Ground % Overlap with Site Boundary (if any): Distance: 595m
Primary Service – Primary School Primary Service – Secondary School/College Primary Service – Surgery Town Centre Open Space TRANSPORTATION	% Overlap with Site Boundary (if any): Distance: 353m No. of Shops within Site Boundary (if any): 0 Distance: 769m No. of Primary Schools within Site Boundary (if any): 0 Distance: 9432m No. of Secondary Schools/Colleges within Site Boundary (if any): 0 Distance: 4424m No. of Surgeries within Site Boundary (if any): 0 Distance: 0 % Overlap with Site Boundary (if any): Distance: 292m - Great Close Recreation Ground % Overlap with Site Boundary (if any): Distance: 595m Distance: 121m
Primary Service – Primary School Primary Service – Secondary School/College Primary Service – Surgery Town Centre Open Space TRANSPORTATION Bus Route Bus Stop	% Overlap with Site Boundary (if any): Distance: 353m No. of Shops within Site Boundary (if any): 0 Distance: 769m No. of Primary Schools within Site Boundary (if any): 0 Distance: 9432m No. of Secondary Schools/Colleges within Site Boundary (if any): 0 Distance: 4424m No. of Surgeries within Site Boundary (if any): 0 Distance: 0 % Overlap with Site Boundary (if any): Distance: 292m - Great Close Recreation Ground % Overlap with Site Boundary (if any): Distance: 595m Distance: 121m No. of Bus Stops within Site Boundary (if any): 0
Primary Service – Primary School Primary Service – Secondary School/College Primary Service – Surgery Town Centre Open Space TRANSPORTATION Bus Route	% Overlap with Site Boundary (if any): Distance: 353m No. of Shops within Site Boundary (if any): 0 Distance: 769m No. of Primary Schools within Site Boundary (if any): 0 Distance: 9432m No. of Secondary Schools/Colleges within Site Boundary (if any): 0 Distance: 4424m No. of Surgeries within Site Boundary (if any): 0 Distance: 0 % Overlap with Site Boundary (if any): Distance: 292m - Great Close Recreation Ground % Overlap with Site Boundary (if any): Distance: 595m Distance: 121m No. of Bus Stops within Site Boundary (if any): 0 Distance: 11049m
Primary Service – Primary School Primary Service – Secondary School/College Primary Service – Surgery Town Centre Open Space TRANSPORTATION Bus Route Bus Stop	% Overlap with Site Boundary (if any): Distance: 353m No. of Shops within Site Boundary (if any): 0 Distance: 769m No. of Primary Schools within Site Boundary (if any): 0 Distance: 9432m No. of Secondary Schools/Colleges within Site Boundary (if any): 0 Distance: 4424m No. of Surgeries within Site Boundary (if any): 0 Distance: 0 % Overlap with Site Boundary (if any): Distance: 292m - Great Close Recreation Ground % Overlap with Site Boundary (if any): Distance: 595m Distance: 121m No. of Bus Stops within Site Boundary (if any): 0

Notes:

* Distances from sites to constraints have been calculated from a single point at the centre of each site boundary

** % Overlaps and Point Counts have been generated using the full extent of the site boundary of each site

^{***} In cases where % Overlap is 0 this means the constraint is **adjacent** to the site. Sites with no overlaps will be left blank

Site Name Thistleton Lane and Mill Lane South Witham



100 0 100 200 300 400 500 m
100 0 100 200 000 400 000 11
Distance: The nearest AQMA site is more than 15km away
% Overlap with Site Boundary (if any):
Distance: 10096m - Special Protection Area (SPA)
% Overlap with Site Boundary (if any):
Distance:2308m - Cribb's Lodge Meadows
% Overlap with Site Boundary (if any):
Distance: 43m - South Witham Quarry
% Overlap with Site Boundary (if any): 1
Distance: 44m - South Witham Quarry
% Overlap with Site Boundary (if any): 0
Distance: 751m - South Witham Verges
% Overlap with Site Boundary (if any):
Distance: 11121m - Stanton's Pit
% Overlap with Site Boundary (if any):
Distance: 1888m - West/East Morkery Woods
% Overlap with Site Boundary (if any):
Distance: 164m - Deciduous woodland
% Overlap with Site Boundary (if any):
Distance: 453m - Church Of St John The Baptist
No. of Grade I Listed Buildings within Site Boundary (if any): 0
Distance: 1538m - Church Of St Nicholas
No. of Grade II* Listed Buildings within Site Boundary (if any): 0
Distance: 257m - 39 And 41, High Street
No. of Grade II Listed Buildings within Site Boundary (if any): 0
Distance: 1343m - Remains of Knights Templar preceptory, watermill and fishponds
% Overlap with Site Boundary (if any):

Conservation Area	Distance: 212m - South Witham Conservation Area
	% Overlap with Site Boundary (if any):
Registered Park and Garden	Distance: 5776m - Exton Park
	% Overlap with Site Boundary (if any):
LANDSCAPE	
Tree Preservation Order (TPO)	Distance: 284m - 143-South Witham (Water Lane)
·	No. of TPO's within Site Boundary (if any): 0
Flood Zone 2	Distance: 358
	% Overlap with Site Boundary (if any):
Flood Zone 3	Distance: 460
	% Overlap with Site Boundary (if any):
LAND, SOIL, AND WATER RESOURCES	
Agricultural Land Classification – Grade I	% Overlap with Site Boundary (if any): No Overlap with Grade 1 Agricultural Land
Agricultural Land Classification – Grade II	% Overlap with Site Boundary (if any): No Overlap with Grade 2 Agricultural Land
Agricultural Land Classification – Grade III	% Overlap with Site Boundary (if any): 100% - Overlap with Grade 3 Agricultural Land
Mineral Safeguarding Area	% Overlap with Site Boundary (if any): Limestone Mineral Safeguarding Area (100% Overlap), South Kesteven - Minerals Safeguarding Area (100% Overlap)
Mineral Consultation Area	% Overlap with Site Boundary (if any): 99
River	Distance: 442m
	% Overlap with Site Boundary (if any):
Source Protection Zone	% Overlap with Site Boundary (if any): Direct overlap with Source Protection Zones 2/2c and/or 3
COMMUNITY WELLBEING	
Employment Site	Distance: 13465m - SKLP323
	% Overlap with Site Boundary (if any):
Primary Service - Shop	Distance: 264m
	No. of Shops within Site Boundary (if any): 0
Primary Service – Primary School	Distance: 293m
	No. of Primary Schools within Site Boundary (if any): 0
Primary Service – Secondary School/College	Distance: 9535m
	No. of Secondary Schools/Colleges within Site Boundary (if any): 0
Primary Service – Surgery	Distance: 5065m
	No. of Surgeries within Site Boundary (if any): 0
Town Centre	Distance: 0
	% Overlap with Site Boundary (if any):
Open Space	Distance: 190m - South Witham Community Primary School
	% Overlap with Site Boundary (if any):
TRANSPORTATION	
Bus Route	Distance: 344m
Bus Stop	Distance: 276m
	No. of Bus Stops within Site Boundary (if any): 0
Train Station	Distance: 11324m
	No. of Train Ctations within City Downston (if any), O
Public Right of Way (PROW)	No. of Train Stations within Site Boundary (if any): 0 Distance: 140m - South Witham - Order diverting route made 2002

Notes:

* Distances from sites to constraints have been calculated from a single point at the centre of each site boundary ** % Overlaps and Point Counts have been generated using the full extent of the site boundary of each site

^{***} In cases where % Overlap is 0 this means the constraint is **adjacent** to the site. Sites with no overlaps will be left blank

Site Name Land North of High Street South Witham



Assessed Site Surrounding Site	100 0 100 200 300 400 500 m
AIR QUALITY	
Air Quality Management Area (AQMA)	Distance: The nearest AQMA site is more than 15km away
	% Overlap with Site Boundary (if any):
BIODIVERSITY AND GEODIVERSITY	
Internationally Protected Site	Distance: 10273m - Special Protection Area (SPA)
	% Overlap with Site Boundary (if any):
Site of Special Scientific Interest (SSSI)	Distance:2367m - Cribb's Lodge Meadows
	% Overlap with Site Boundary (if any):
Local Geological Site	Distance: 117m - South Witham Quarry
	% Overlap with Site Boundary (if any):
Regionally Important Geological Site	Distance: 115m - South Witham Quarry
	% Overlap with Site Boundary (if any):
Local Wildlife Site	Distance: 731m - South Witham Verges
	% Overlap with Site Boundary (if any):
Local Nature Reserve	Distance: 11125m - Stanton's Pit
	% Overlap with Site Boundary (if any):
Ancient Woodland	Distance: 1812m - Battlebourn Head
	% Overlap with Site Boundary (if any):
Priority Habitat	Distance: 304m - Deciduous woodland
	% Overlap with Site Boundary (if any):
HISTORIC ENVIRONMENT	
Grade I Listed Building	Distance: 330m - Church Of St John The Baptist
	No. of Grade I Listed Buildings within Site Boundary (if any): 0
Grade II* Listed Building	Distance: 1688m - Church Of St Nicholas
_	No. of Grade II* Listed Buildings within Site Boundary (if any): 0
Grade II Listed Building	Distance: 222m - 39 And 41, High Street
-	No. of Grade II Listed Buildings within Site Boundary (if any): 0
Scheduled Monument	Distance: 1166m - Remains of Knights Templar preceptory, watermill and fishponds
	% Overlap with Site Boundary (if any):

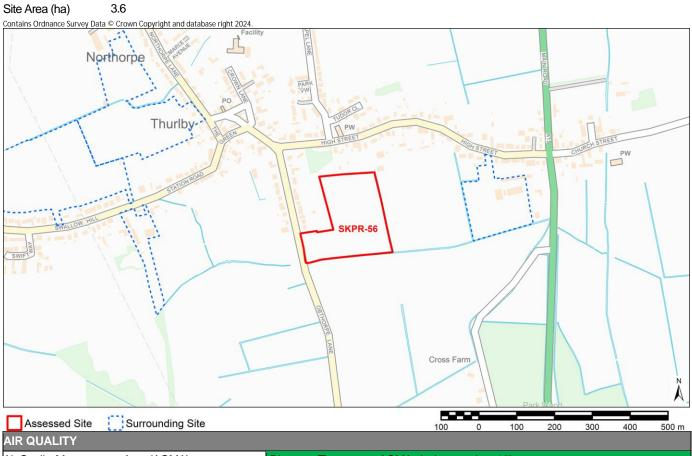
Registered Park and Garden	% Overlap with Site Boundary (if any): Distance: 5953m - Exton Park
-5	% Overlap with Site Boundary (if any):
LANDSCAPE	
Tree Preservation Order (TPO)	Distance: 223m - 252- South Witham Water Lane
	No. of TPO's within Site Boundary (if any): 0
Flood Zone 2	Distance: 260
	% Overlap with Site Boundary (if any):
Flood Zone 3	Distance: 288
	% Overlap with Site Boundary (if any):
LAND, SOIL, AND WATER RESOURCES	
Agricultural Land Classification – Grade I	% Overlap with Site Boundary (if any): No Overlap with Grade 1 Agricultural Land
Agricultural Land Classification – Grade II	% Overlap with Site Boundary (if any): No Overlap with Grade 2 Agricultural Land
Agricultural Land Classification – Grade III	% Overlap with Site Boundary (if any): 100% - Overlap with Grade 3 Agricultural Land
Mineral Safeguarding Area	% Overlap with Site Boundary (if any): Limestone Mineral Safeguarding Area (100% Overlap), South Kesteven - Minerals Safeguarding Area (100% Overlap)
Mineral Consultation Area	% Overlap with Site Boundary (if any):
River	Distance: 268m
	% Overlap with Site Boundary (if any):
Source Protection Zone	% Overlap with Site Boundary (if any): Direct overlap with Source Protection Zones 2/20 and/or 3
COMMUNITY WELLBEING	
Employment Site	Distance: 13291m - SKLP323
1 - 7	
	% Overlap with Site Boundary (if any):
Primary Service - Shop	Distance: 213m
Primary Service - Shop	Distance: 213m No. of Shops within Site Boundary (if any): 0
	Distance: 213m No. of Shops within Site Boundary (if any): 0 Distance: 188m
Primary Service - Shop Primary Service – Primary School	Distance: 213m No. of Shops within Site Boundary (if any): 0 Distance: 188m No. of Primary Schools within Site Boundary (if any): 0
Primary Service - Shop	Distance: 213m No. of Shops within Site Boundary (if any): 0 Distance: 188m No. of Primary Schools within Site Boundary (if any): 0 Distance: 9412m
Primary Service - Shop Primary Service - Primary School Primary Service - Secondary School/College	Distance: 213m No. of Shops within Site Boundary (if any): 0 Distance: 188m No. of Primary Schools within Site Boundary (if any): 0 Distance: 9412m No. of Secondary Schools/Colleges within Site Boundary (if any): 0
Primary Service - Shop Primary Service – Primary School	Distance: 213m No. of Shops within Site Boundary (if any): 0 Distance: 188m No. of Primary Schools within Site Boundary (if any): 0 Distance: 9412m No. of Secondary Schools/Colleges within Site Boundary (if any): 0 Distance: 4888m
Primary Service - Shop Primary Service - Primary School Primary Service - Secondary School/College Primary Service - Surgery	Distance: 213m No. of Shops within Site Boundary (if any): 0 Distance: 188m No. of Primary Schools within Site Boundary (if any): 0 Distance: 9412m No. of Secondary Schools/Colleges within Site Boundary (if any): 0 Distance: 4888m No. of Surgeries within Site Boundary (if any): 0
Primary Service - Shop Primary Service - Primary School Primary Service - Secondary School/College	Distance: 213m No. of Shops within Site Boundary (if any): 0 Distance: 188m No. of Primary Schools within Site Boundary (if any): 0 Distance: 9412m No. of Secondary Schools/Colleges within Site Boundary (if any): 0 Distance: 4888m No. of Surgeries within Site Boundary (if any): 0 Distance: 0
Primary Service - Shop Primary Service - Primary School Primary Service - Secondary School/College Primary Service - Surgery Town Centre	Distance: 213m No. of Shops within Site Boundary (if any): 0 Distance: 188m No. of Primary Schools within Site Boundary (if any): 0 Distance: 9412m No. of Secondary Schools/Colleges within Site Boundary (if any): 0 Distance: 4888m No. of Surgeries within Site Boundary (if any): 0 Distance: 0 % Overlap with Site Boundary (if any):
Primary Service - Shop Primary Service - Primary School Primary Service - Secondary School/College Primary Service - Surgery	Distance: 213m No. of Shops within Site Boundary (if any): 0 Distance: 188m No. of Primary Schools within Site Boundary (if any): 0 Distance: 9412m No. of Secondary Schools/Colleges within Site Boundary (if any): 0 Distance: 4888m No. of Surgeries within Site Boundary (if any): 0 Distance: 0 % Overlap with Site Boundary (if any): Distance: 50m - South Witham Community Primary School
Primary Service - Shop Primary Service - Primary School Primary Service - Secondary School/College Primary Service - Surgery Town Centre Open Space	Distance: 213m No. of Shops within Site Boundary (if any): 0 Distance: 188m No. of Primary Schools within Site Boundary (if any): 0 Distance: 9412m No. of Secondary Schools/Colleges within Site Boundary (if any): 0 Distance: 4888m No. of Surgeries within Site Boundary (if any): 0 Distance: 0 % Overlap with Site Boundary (if any):
Primary Service - Shop Primary Service - Primary School Primary Service - Secondary School/College Primary Service - Surgery Town Centre Open Space TRANSPORTATION	Distance: 213m No. of Shops within Site Boundary (if any): 0 Distance: 188m No. of Primary Schools within Site Boundary (if any): 0 Distance: 9412m No. of Secondary Schools/Colleges within Site Boundary (if any): 0 Distance: 4888m No. of Surgeries within Site Boundary (if any): 0 Distance: 0 % Overlap with Site Boundary (if any): Distance: 50m - South Witham Community Primary School % Overlap with Site Boundary (if any): 0
Primary Service - Shop Primary Service - Primary School Primary Service - Secondary School/College Primary Service - Surgery Town Centre Open Space TRANSPORTATION Bus Route	Distance: 213m No. of Shops within Site Boundary (if any): 0 Distance: 188m No. of Primary Schools within Site Boundary (if any): 0 Distance: 9412m No. of Secondary Schools/Colleges within Site Boundary (if any): 0 Distance: 4888m No. of Surgeries within Site Boundary (if any): 0 Distance: 0 % Overlap with Site Boundary (if any): Distance: 50m - South Witham Community Primary School % Overlap with Site Boundary (if any): 0 Distance: 242m
Primary Service - Shop Primary Service - Primary School Primary Service - Secondary School/College Primary Service - Surgery Town Centre Open Space TRANSPORTATION	Distance: 213m No. of Shops within Site Boundary (if any): 0 Distance: 188m No. of Primary Schools within Site Boundary (if any): 0 Distance: 9412m No. of Secondary Schools/Colleges within Site Boundary (if any): 0 Distance: 4888m No. of Surgeries within Site Boundary (if any): 0 Distance: 0 % Overlap with Site Boundary (if any): Distance: 50m - South Witham Community Primary School % Overlap with Site Boundary (if any): 0
Primary Service - Shop Primary Service - Primary School Primary Service - Secondary School/College Primary Service - Surgery Town Centre Open Space TRANSPORTATION Bus Route	Distance: 213m No. of Shops within Site Boundary (if any): 0 Distance: 188m No. of Primary Schools within Site Boundary (if any): 0 Distance: 9412m No. of Secondary Schools/Colleges within Site Boundary (if any): 0 Distance: 4888m No. of Surgeries within Site Boundary (if any): 0 Distance: 0 % Overlap with Site Boundary (if any): Distance: 50m - South Witham Community Primary School % Overlap with Site Boundary (if any): 0 Distance: 242m Distance: 222m
Primary Service - Shop Primary Service - Primary School Primary Service - Secondary School/College Primary Service - Surgery Town Centre Open Space TRANSPORTATION Bus Route Bus Stop	Distance: 213m No. of Shops within Site Boundary (if any): 0 Distance: 188m No. of Primary Schools within Site Boundary (if any): 0 Distance: 9412m No. of Secondary Schools/Colleges within Site Boundary (if any): 0 Distance: 4888m No. of Surgeries within Site Boundary (if any): 0 Distance: 0 % Overlap with Site Boundary (if any): Distance: 50m - South Witham Community Primary School % Overlap with Site Boundary (if any): 0 Distance: 242m Distance: 222m No. of Bus Stops within Site Boundary (if any): 0

Notes:

* Distances from sites to constraints have been calculated from a single point at the centre of each site boundary ** % Overlaps and Point Counts have been generated using the full extent of the site boundary of each site

^{***} In cases where % Overlap is 0 this means the constraint is **adjacent** to the site. Sites with no overlaps will be left blank

Site Name Land at Obthorpe Lane, Thurlby



Assessed Site Surrounding Site	100 0 100 200 300 400 500 m
AIR QUALITY	
Air Quality Management Area (AQMA)	Distance: The nearest AQMA site is more than 15km away
	% Overlap with Site Boundary (if any):
BIODIVERSITY AND GEODIVERSITY	
Internationally Protected Site	Distance: 2738m - Special Area of Conservation (SAC)
	% Overlap with Site Boundary (if any):
Site of Special Scientific Interest (SSSI)	Distance:706m - Dole Wood
	% Overlap with Site Boundary (if any):
Local Geological Site	Distance: 3622m - Baston No. 2 Pit
	% Overlap with Site Boundary (if any):
Regionally Important Geological Site	Distance:
	% Overlap with Site Boundary (if any):
Local Wildlife Site	Distance: 439m - Park Wood, Thurlby
	% Overlap with Site Boundary (if any):
Local Nature Reserve	Distance: 5969m - Stanton's Pit
	% Overlap with Site Boundary (if any):
Ancient Woodland	Distance: 438m - Park Wood
	% Overlap with Site Boundary (if any):
Priority Habitat	Distance: 435m - Deciduous woodland
	% Overlap with Site Boundary (if any):
HISTORIC ENVIRONMENT	
Grade I Listed Building	Distance: 720m - Church Of St Firmin
	No. of Grade I Listed Buildings within Site Boundary (if any): 0
Grade II* Listed Building	Distance: 3057m - Church Of St. Faith
	No. of Grade II* Listed Buildings within Site Boundary (if any): 0
Grade II Listed Building	Distance: 205m - 18, High Street
	No. of Grade II Listed Buildings within Site Boundary (if any): 0
Scheduled Monument	Distance: 810m - Earthworks of Car Dyke in Park Wood, 175m east of King Street (A15)

	% Overlap with Site Boundary (if any):
Conservation Area	Distance: 3112m - Bourne Conservation Area
	% Overlap with Site Boundary (if any):
Registered Park and Garden	Distance: 4828m - Greatford Hall
a togistion i antana oardon	% Overlap with Site Boundary (if any):
LANDSCAPE	70 Overlap with one boardary (if any).
Tree Preservation Order (TPO)	Distance: 133m - 22-Thurlby (Obthorpe Lane)
The Frederical Crack (11 C)	No. of TPO's within Site Boundary (if any): 2
	10. of 11 00 minimone boundary (if arry). 2
Flood Zone 2	Distance: 608
	% Overlap with Site Boundary (if any):
Flood Zone 3	Distance: 614
. 1000 20110 0	% Overlap with Site Boundary (if any):
LAND, SOIL, AND WATER RESOURCES	70 Cronap Marione Boardary (Ir arry).
Agricultural Land Classification – Grade I	% Overlap with Site Boundary (if any): No Overlap with Grade 1 Agricultural Land
Agricultural Land Classification – Grade II	% Overlap with Site Boundary (if any): 94% - Overlap with Grade 2 Agricultural Land
Agricultural Land Classification – Grade III	% Overlap with Site Boundary (if any): 6% - Overlap with Grade 3 Agricultural Land
Mineral Safeguarding Area	% Overlap with Site Boundary (if any):
Mineral Consultation Area	% Overlap with Site Boundary (if any):
ivinicial consultation, wea	70 Overlap with one boardary (if any).
River	Distance: 589m
	% Overlap with Site Boundary (if any):
Source Protection Zone	% Overlap with Site Boundary (if any): No overlap with Source Protection Zones
COMMUNITY WELLBEING	
Employment Site	Distance: 3221m - SKLP236
	% Overlap with Site Boundary (if any):
Primary Service - Shop	Distance: 442m
	No. of Shops within Site Boundary (if any): 0
Primary Service – Primary School	Distance: 541m
	No. of Primary Schools within Site Boundary (if any): 0
Primary Service – Secondary School/College	Distance: 2953m
	No. of Secondary Schools/Colleges within Site Boundary (if any): 0
Primary Service – Surgery	Distance: 3565m
	No. of Surgeries within Site Boundary (if any): 0
Town Centre	Distance: 3414m - Bourne Town Centre
	% Overlap with Site Boundary (if any):
Open Space	Distance: 409m - Crown Lane Recreation Ground
	% Overlap with Site Boundary (if any):
TRANSPORTATION	
Bus Route	Distance: 203m
Bus Stop	Distance: 392m
	No. of Bus Stops within Site Boundary (if any): 0
Train Station	Distance: 12139m
	No. of Train Stations within Site Boundary (if any): 0
Public Right of Way (PROW)	Distance: 93m - Fp from Spring Farm South
<u> </u>	

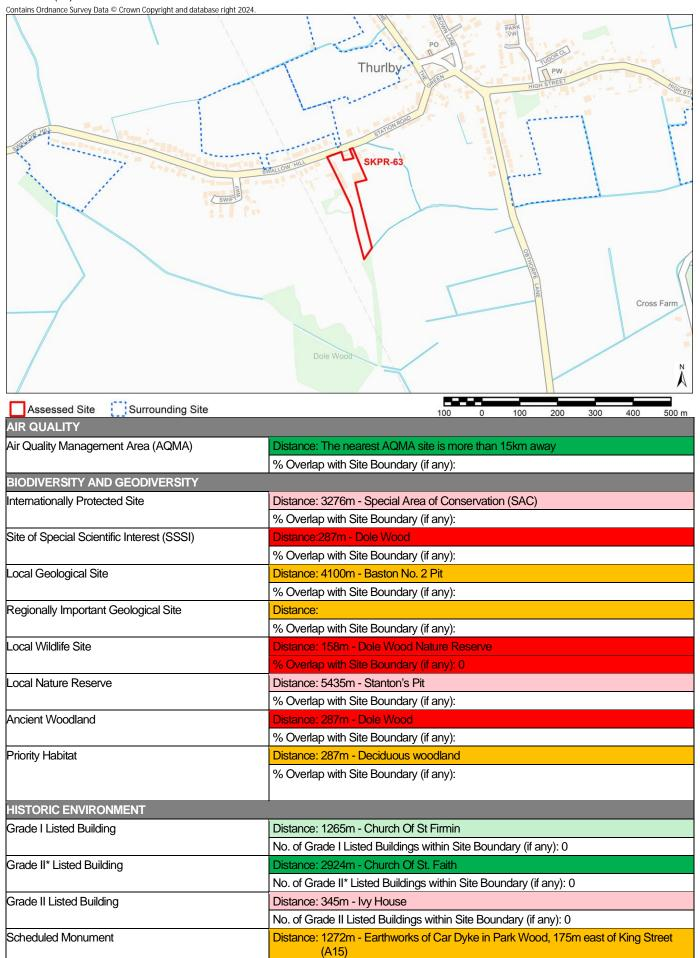
Notes:

* Distances from sites to constraints have been calculated from a single point at the centre of each site boundary

** % Overlaps and Point Counts have been generated using the full extent of the site boundary of each site

^{***} In cases where % Overlap is 0 this means the constraint is **adjacent** to the site. Sites with no overlaps will be left blank

Site Name Thurlby Highways Depot, Station Road, Thurlby



	% Overlap with Site Boundary (if any):
Conservation Area	Distance: 3153m - Bourne Conservation Area
	% Overlap with Site Boundary (if any):
Registered Park and Garden	Distance: 4642m - Greatford Hall
	% Overlap with Site Boundary (if any):
LANDSCAPE	
Tree Preservation Order (TPO)	Distance: 391m - 22-Thurlby (Obthorpe Lane)
,	No. of TPO's within Site Boundary (if any): 0
	7 7
Flood Zone 2	Distance: 1105
	% Overlap with Site Boundary (if any):
Flood Zone 3	Distance: 1110
	% Overlap with Site Boundary (if any):
LAND, SOIL, AND WATER RESOURCES	1 1 1 1 1 1 1 1 1 1 1 1 1 1 1 1 1 1 1
Agricultural Land Classification – Grade I	% Overlap with Site Boundary (if any): No Overlap with Grade 1 Agricultural Land
Agricultural Land Classification – Grade II	% Overlap with Site Boundary (if any): No Overlap with Grade 2 Agricultural Land
Agricultural Land Classification – Grade III	% Overlap with Site Boundary (if any): 100% - Overlap with Grade 3 Agricultural Land
Mineral Safeguarding Area	% Overlap with Site Boundary (if any):
Mineral Consultation Area	% Overlap with Site Boundary (if any):
	11 1 1 1 1 1 1 1 1 1 1 1 1 1 1 1 1 1 1
River	Distance: 1083m
	% Overlap with Site Boundary (if any):
Source Protection Zone	% Overlap with Site Boundary (if any): No overlap with Source Protection Zones
COMMUNITY WELLBEING	
Employment Site	Distance: 3129m - SKLP236
	% Overlap with Site Boundary (if any):
Primary Service - Shop	Distance: 422m
	No. of Shops within Site Boundary (if any): 0
Primary Service – Primary School	Distance: 582m
	No. of Primary Schools within Site Boundary (if any): 0
Primary Service – Secondary School/College	Distance: 3067m
	No. of Secondary Schools/Colleges within Site Boundary (if any): 0
Primary Service – Surgery	Distance: 3626m
	No. of Surgeries within Site Boundary (if any): 0
Town Centre	Distance: 3500m - Bourne Town Centre
	% Overlap with Site Boundary (if any):
Open Space	Distance: 564m - Crown Lane Recreation Ground
	% Overlap with Site Boundary (if any):
TRANSPORTATION	
Bus Route	Distance: 338m
Bus Stop	Distance: 281m
	No. of Bus Stops within Site Boundary (if any): 0
Train Station	Distance: 11776m
	No. of Train Stations within Site Boundary (if any): 0
Public Right of Way (PROW)	Distance: 344m - West of Thurlby

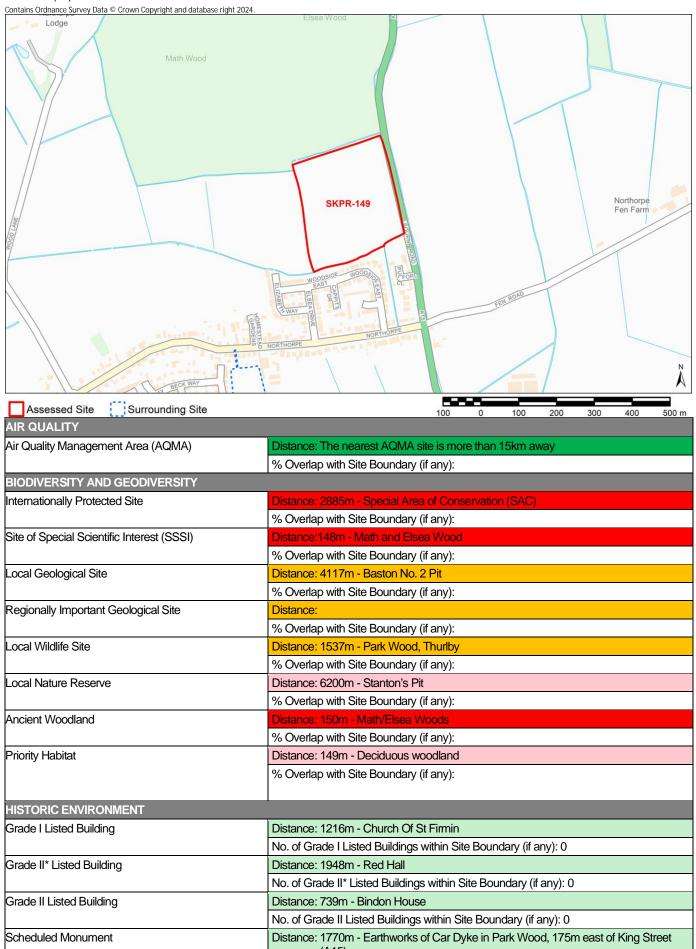
Notes:

* Distances from sites to constraints have been calculated from a single point at the centre of each site boundary

** % Overlaps and Point Counts have been generated using the full extent of the site boundary of each site

^{***} In cases where % Overlap is 0 this means the constraint is **adjacent** to the site. Sites with no overlaps will be left blank

Site Name Land off Bourne Road, Northorpe, Bourne, Lincolnshire, adjacent to PE10 0HT



1	% Overlap with Site Boundary (if any):
Conservation Area	Distance: 1892m - Bourne Conservation Area
	% Overlap with Site Boundary (if any):
Registered Park and Garden	Distance: 6010m - Grimsthorpe Castle
Registered Fark and Garden	% Overlap with Site Boundary (if any):
LANDSCAPE	78 Overlap with site boundary (if any).
	Distance: 990m 224 Thurlby Changl Class
Tree Preservation Order (TPO)	Distance: 889m - 234- Thurlby Chapel Close No. of TPO's within Site Boundary (if any): 0
	No. of TPO's within Site Boundary (if any). 0
Flood Zone 2	Distance: 146
1 1000 20116 2	% Overlap with Site Boundary (if any): 0
Flood Zone 3	Distance: 146
Flood 2011e 3	
LAND COULAND WATER RESOLIDOES	% Overlap with Site Boundary (if any): 0
LAND, SOIL, AND WATER RESOURCES	0/ O codes with City Develope (if any) No O codes with Create 4 Agricultural Lond
Agricultural Land Classification – Grade I	% Overlap with Site Boundary (if any): No Overlap with Grade 1 Agricultural Land
Agricultural Land Classification – Grade II	% Overlap with Site Boundary (if any): 100% - Overlap with Grade 2 Agricultural Land
Agricultural Land Classification – Grade III	% Overlap with Site Boundary (if any): No Overlap with Grade 3 Agricultural Land
Mineral Safeguarding Area	% Overlap with Site Boundary (if any):
Mineral Consultation Area	% Overlap with Site Boundary (if any):
River	Distance: 438m
	% Overlap with Site Boundary (if any):
Source Protection Zone	% Overlap with Site Boundary (if any): Direct overlap with Source Protection Zones 2/2c and/or 3
COMMUNITY WELLBEING	
Employment Site	Distance: 2138m - SKLP279
	% Overlap with Site Boundary (if any):
Primary Service - Shop	Distance: 822m
	No. of Shops within Site Boundary (if any): 0
Primary Service – Primary School	Distance: 952m
	No. of Primary Schools within Site Boundary (if any): 0
Primary Service – Secondary School/College	Distance: 1713m
	No. of Secondary Schools/Colleges within Site Boundary (if any): 0
Primary Service – Surgery	Distance: 2357m
	No. of Surgeries within Site Boundary (if any): 0
Town Centre	Distance: 2185m - Bourne Town Centre
	% Overlap with Site Boundary (if any):
Open Space	Distance: 809m - Crown Lane Recreation Ground
	% Overlap with Site Boundary (if any):
TRANSPORTATION	, , , , , , , , , , , , , , , , , , ,
Bus Route	Distance: 111m
Bus Stop	Distance: 352m
r	No. of Bus Stops within Site Boundary (if any): 0
Train Station	Distance: 13303m
	No. of Train Stations within Site Boundary (if any): 0
Public Right of Way (PROW)	Distance: 1m - Fp Elsea Drive, Northorp
i dolo ragili di vvay (i 110vv)	Distance. Title 1 p Lisca Dilve, Northolp

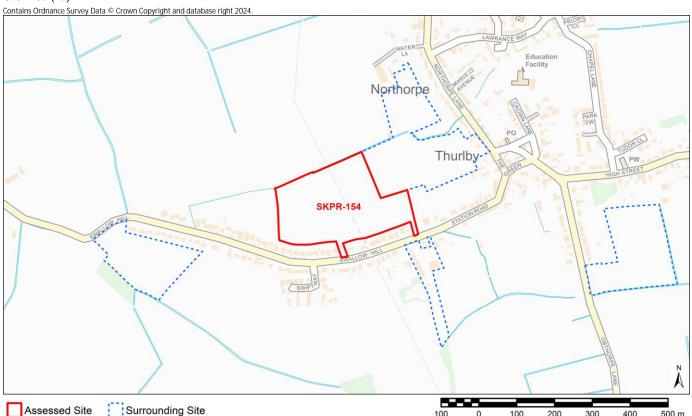
Notes:

* Distances from sites to constraints have been calculated from a single point at the centre of each site boundary

** % Overlaps and Point Counts have been generated using the full extent of the site boundary of each site

^{***} In cases where % Overlap is 0 this means the constraint is **adjacent** to the site. Sites with no overlaps will be left blank

Site Name Land North of Swallow Hill, Thurlby



Assessed Site Surrounding Site	100 0 100 200 300 400 500 m
AIR QUALITY	
Air Quality Management Area (AQMA)	Distance: The nearest AQMA site is more than 15km away
	% Overlap with Site Boundary (if any):
BIODIVERSITY AND GEODIVERSITY	
Internationally Protected Site	Distance: 3525m - Special Area of Conservation (SAC)
	% Overlap with Site Boundary (if any):
Site of Special Scientific Interest (SSSI)	Distance:447m - Dole Wood
	% Overlap with Site Boundary (if any):
Local Geological Site	Distance: 4393m - Baston No. 2 Pit
	% Overlap with Site Boundary (if any):
Regionally Important Geological Site	Distance:
	% Overlap with Site Boundary (if any):
Local Wildlife Site	Distance: 442m - Dole Wood Nature Reserve
	% Overlap with Site Boundary (if any):
Local Nature Reserve	Distance: 5182m - Stanton's Pit
	% Overlap with Site Boundary (if any):
Ancient Woodland	Distance: 447m - Dole Wood
	% Overlap with Site Boundary (if any):
Priority Habitat	Distance: 448m - Deciduous woodland
	% Overlap with Site Boundary (if any):
HISTORIC ENVIRONMENT	
Grade I Listed Building	Distance: 1484m - Church Of St Firmin
	No. of Grade I Listed Buildings within Site Boundary (if any): 0
Grade II* Listed Building	Distance: 3103m - Red Hall
	No. of Grade II* Listed Buildings within Site Boundary (if any): 0
Grade II Listed Building	Distance: 428m - Ivy House
	No. of Grade II Listed Buildings within Site Boundary (if any): 0
Scheduled Monument	Distance: 1564m - Earthworks of Car Dyke in Park Wood, 175m east of King Street (A15)

	% Overlap with Site Boundary (if any):
Conservation Area	Distance: 2967m - Bourne Conservation Area
	% Overlap with Site Boundary (if any):
Registered Park and Garden	Distance: 4809m - Greatford Hall
	% Overlap with Site Boundary (if any):
LANDSCAPE	
Tree Preservation Order (TPO)	Distance: 604m - 22-Thurlby (Obthorpe Lane)
	No. of TPO's within Site Boundary (if any): 0
Flood Zone 2	Distance: 1385
	% Overlap with Site Boundary (if any):
Flood Zone 3	Distance: 1389
	% Overlap with Site Boundary (if any):
LAND, SOIL, AND WATER RESOURCES	, consumptions of the second o
Agricultural Land Classification – Grade I	% Overlap with Site Boundary (if any): No Overlap with Grade 1 Agricultural Land
Agricultural Land Classification – Grade II	% Overlap with Site Boundary (if any): No Overlap with Grade 2 Agricultural Land
Agricultural Land Classification – Grade III	% Overlap with Site Boundary (if any): 100% - Overlap with Grade 3 Agricultural Land
Mineral Safeguarding Area	% Overlap with Site Boundary (if any):
Mineral Consultation Area	% Overlap with Site Boundary (if any):
ivii lorai consultation, reca	To evenup with one boundary (ii arry).
River	Distance: 1359m
	% Overlap with Site Boundary (if any):
Source Protection Zone	% Overlap with Site Boundary (if any): No overlap with Source Protection Zones
COMMUNITY WELLBEING	
Employment Site	Distance: 2880m - SKLP236
	% Overlap with Site Boundary (if any):
Primary Service - Shop	Distance: 479m
	No. of Shops within Site Boundary (if any): 0
Primary Service – Primary School	Distance: 585m
	No. of Primary Schools within Site Boundary (if any): 0
Primary Service – Secondary School/College	Distance: 2921m
	No. of Secondary Schools/Colleges within Site Boundary (if any): 0
Primary Service – Surgery	Distance: 3448m
	No. of Surgeries within Site Boundary (if any): 0
Town Centre	Distance: 3333m - Bourne Town Centre
	% Overlap with Site Boundary (if any):
Open Space	Distance: 527m - Crown Lane Recreation Ground
	% Overlap with Site Boundary (if any):
TRANSPORTATION	
Bus Route	Distance: 408m
Bus Stop	Distance: 155m
'	No. of Bus Stops within Site Boundary (if any): 0
1	
Train Station	
Train Station	Distance: 11817m No. of Train Stations within Site Boundary (if any): 0

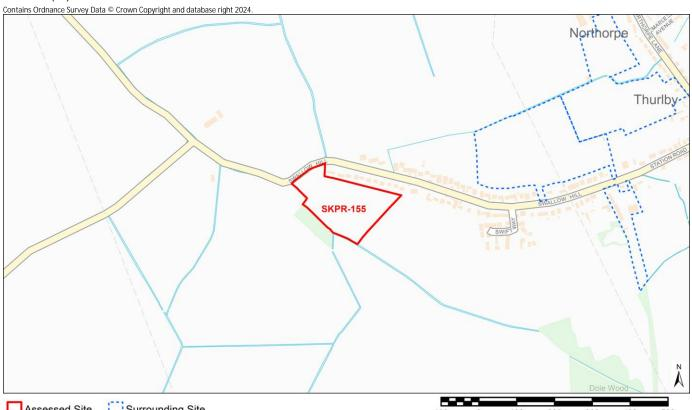
Notes:

* Distances from sites to constraints have been calculated from a single point at the centre of each site boundary

** % Overlaps and Point Counts have been generated using the full extent of the site boundary of each site

^{***} In cases where % Overlap is 0 this means the constraint is **adjacent** to the site. Sites with no overlaps will be left blank

Site Name Land South-West of Swallow Hill



<u> </u>				Dole \	Nood	/ //
Assessed Site Surrounding Site	100 0	100	200	300	400	500 m
AIR QUALITY						
Air Quality Management Area (AQMA)	Distance: The nearest AQMA site is more tha	n 15km aw	<i>a</i> y			
	% Overlap with Site Boundary (if any):					
BIODIVERSITY AND GEODIVERSITY						
Internationally Protected Site	Distance: 4031m - Special Area of Conservat	ion (SAC)				
	% Overlap with Site Boundary (if any):					
Site of Special Scientific Interest (SSSI)	Distance:610m - Dole Wood					
	% Overlap with Site Boundary (if any):					
Local Geological Site	Distance: 4678m - Stanton's Pit					
	% Overlap with Site Boundary (if any):					
Regionally Important Geological Site	Distance: 14878m - Tomling Hole					
	% Overlap with Site Boundary (if any):					
Local Wildlife Site	Distance: 670m - Dole Wood Nature Reserve)				
	% Overlap with Site Boundary (if any):					
Local Nature Reserve	Distance: 4678m - Stanton's Pit					
	% Overlap with Site Boundary (if any):					
Ancient Woodland	Distance: 610m - Dole Wood					
	% Overlap with Site Boundary (if any):					
Priority Habitat	Distance: 612m - Deciduous woodland					
	% Overlap with Site Boundary (if any):					
HISTORIC ENVIRONMENT						
Grade I Listed Building	Distance: 2005m - Church Of St Firmin					
	No. of Grade I Listed Buildings within Site Bou	undary (if ar	ny): 0			
Grade II* Listed Building	Distance: 3067m - Church Of St. Faith					
	No. of Grade II* Listed Buildings within Site Bo	oundary (if	any): 0			
Grade II Listed Building	Distance: 960m - Ivy House					
	No. of Grade II Listed Buildings within Site Bo	undary (if a	ny): 0			
Scheduled Monument	Distance: 2017m - Earthworks of Car Dyke in (A15)	Park Wood	d, 175n	n east o	f King S	treet

	% Overlap with Site Boundary (if any):
Conservation Area	Distance: 2986m - Witham On The Hill Conservation Area
0.00.74.0.77.00	% Overlap with Site Boundary (if any):
Registered Park and Garden	Distance: 4645m - Greatford Hall
	% Overlap with Site Boundary (if any):
LANDSCAPE	To crossap that site beat taking the arry).
Tree Preservation Order (TPO)	Distance: 1132m - 22-Thurlby (Obthorpe Lane)
()	No. of TPO's within Site Boundary (if any): 0
	The state of the military (i. a. 1), to
Flood Zone 2	Distance: 1345
	% Overlap with Site Boundary (if any):
Flood Zone 3	Distance: 1366
1 1000 20110 0	% Overlap with Site Boundary (if any):
LAND, SOIL, AND WATER RESOURCES	To crossap that site beat taking the array.
Agricultural Land Classification – Grade I	% Overlap with Site Boundary (if any): No Overlap with Grade 1 Agricultural Land
Agricultural Land Classification – Grade II	% Overlap with Site Boundary (if any): 69% - Overlap with Grade 2 Agricultural Land
Agricultural Land Classification – Grade III	% Overlap with Site Boundary (if any): 31% - Overlap with Grade 3 Agricultural Land
Mineral Safeguarding Area	% Overlap with Site Boundary (if any): Sand and Gravel Minerals Safeguarding Area
initial caleguatum Alea	(98% Overlap)
Mineral Consultation Area	% Overlap with Site Boundary (if any):
River	Distance: 1356m
	% Overlap with Site Boundary (if any):
Source Protection Zone	% Overlap with Site Boundary (if any): No overlap with Source Protection Zones
COMMUNITY WELLBEING	
Employment Site	Distance: 2950m - SKLP236
	% Overlap with Site Boundary (if any):
Primary Service - Shop	Distance: 1010m
	No. of Shops within Site Boundary (if any): 0
Primary Service – Primary School	Distance: 1102m
	No. of Primary Schools within Site Boundary (if any): 0
Primary Service – Secondary School/College	Distance: 3216m
	No. of Secondary Schools/Colleges within Site Boundary (if any): 0
Primary Service – Surgery	Distance: 3680m
	No. of Surgeries within Site Boundary (if any): 0
Town Centre	Distance: 3575m - Bourne Town Centre
	% Overlap with Site Boundary (if any):
Open Space	Distance: 1030m - Crown Lane Recreation Ground
	% Overlap with Site Boundary (if any):
TRANSPORTATION	
Bus Route	Distance: 917m
Bus Stop	Distance: 477m
'	No. of Bus Stops within Site Boundary (if any): 0
Train Station	Distance: 11438m
	No. of Train Stations within Site Boundary (if any): 0
Public Right of Way (PROW)	Distance: 356m - Fp joins Fp 3 West thurlby
J J V: 1	11. 1 1 1 1 1 1 1 1 1 1 1 1 1 1 1 1 1 1

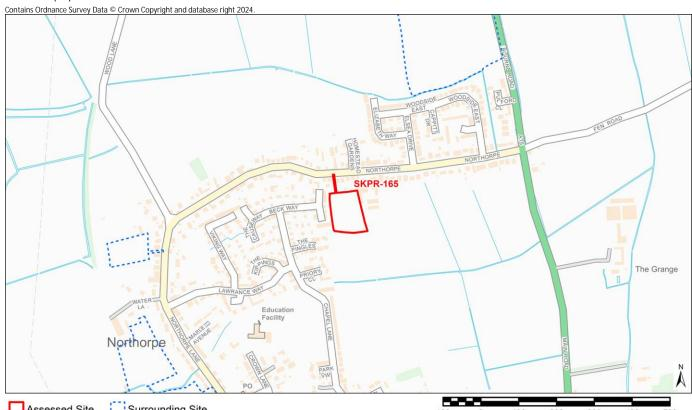
Notes:

* Distances from sites to constraints have been calculated from a single point at the centre of each site boundary

 $^{^{\}star\star}$ % Overlaps and Point Counts have been generated using the full extent of the site boundary of each site

^{***} In cases where % Overlap is 0 this means the constraint is **adjacent** to the site. Sites with no overlaps will be left blank

Site Name Land South of Northorpe (Road), Thurlby



Assessed Site Surrounding Site	100 0 100 200 300 400 500 m
AIR QUALITY	
Air Quality Management Area (AQMA)	Distance: The nearest AQMA site is more than 15km away
	% Overlap with Site Boundary (if any):
BIODIVERSITY AND GEODIVERSITY	
Internationally Protected Site	Distance: 2937m - Special Area of Conservation (SAC)
	% Overlap with Site Boundary (if any):
Site of Special Scientific Interest (SSSI)	Distance:567m - Math and Elsea Wood
	% Overlap with Site Boundary (if any):
Local Geological Site	Distance: 4039m - Baston No. 2 Pit
	% Overlap with Site Boundary (if any):
Regionally Important Geological Site	Distance:
	% Overlap with Site Boundary (if any):
Local Wildlife Site	Distance: 1092m - Dole Wood Nature Reserve
	% Overlap with Site Boundary (if any):
Local Nature Reserve	Distance: 5896m - Stanton's Pit
	% Overlap with Site Boundary (if any):
Ancient Woodland	Distance: 567m - Math/Elsea Woods
	% Overlap with Site Boundary (if any):
Priority Habitat	Distance: 266m - Deciduous woodland
	% Overlap with Site Boundary (if any):
HISTORIC ENVIRONMENT	
	Pintages 000ss Obunda Of 01 Finalia
Grade I Listed Building	Distance: 986m - Church Of St Firmin
One de 11% Linte d Duildin o	No. of Grade I Listed Buildings within Site Boundary (if any): 0
Grade II* Listed Building	Distance: 2397m - Red Hall
One de III inte d Duildin e	No. of Grade II* Listed Buildings within Site Boundary (if any): 0
Grade II Listed Building	Distance: 349m - Bindon House
	No. of Grade II Listed Buildings within Site Boundary (if any): 0
Scheduled Monument	Distance: 1426m - Earthworks of Car Dyke in Park Wood, 175m east of King Street (A15)

	% Overlap with Site Boundary (if any):
Conservation Area	Distance: 2335m - Bourne Conservation Area
	% Overlap with Site Boundary (if any):
Registered Park and Garden	Distance: 5566m - Greatford Hall
registered i anvaria Garden	% Overlap with Site Boundary (if any):
LANDSCAPE	70 Overlap with one boardary (if arry).
Tree Preservation Order (TPO)	Distance: 362m - 234- Thurlby Chapel Close
Tree reservation order (11 0)	No. of TPO's within Site Boundary (if any): 0
	No. of 11 O3 with intolle boundary (if arry). O
Flood Zone 2	Distance: 538
1000 Z01 e Z	% Overlap with Site Boundary (if any):
Flood Zono 2	Distance: 543
Flood Zone 3	
LAND COULAND WATER RECOURSES	% Overlap with Site Boundary (if any):
LAND, SOIL, AND WATER RESOURCES	Of Overden with Oite Department of any Alle Overden with Overden A Aminetty and
Agricultural Land Classification – Grade I	% Overlap with Site Boundary (if any): No Overlap with Grade 1 Agricultural Land
Agricultural Land Classification – Grade II	% Overlap with Site Boundary (if any): 100% - Overlap with Grade 2 Agricultural Land
Agricultural Land Classification – Grade III	% Overlap with Site Boundary (if any): No Overlap with Grade 3 Agricultural Land
Mineral Safeguarding Area	% Overlap with Site Boundary (if any):
Mineral Consultation Area	% Overlap with Site Boundary (if any):
River	Distance: 514m
	% Overlap with Site Boundary (if any):
Source Protection Zone	% Overlap with Site Boundary (if any): No overlap with Source Protection Zones
COMMUNITY WELLBEING	
Employment Site	Distance: 2490m - SKLP236
	% Overlap with Site Boundary (if any):
Primary Service - Shop	Distance: 554m
	No. of Shops within Site Boundary (if any): 0
Primary Service – Primary School	Distance: 400m
	No. of Primary Schools within Site Boundary (if any): 0
Primary Service – Secondary School/College	Distance: 2179m
	No. of Secondary Schools/Colleges within Site Boundary (if any): 0
Primary Service – Surgery	Distance: 2789m
	No. of Surgeries within Site Boundary (if any): 0
Town Centre	Distance: 2637m - Bourne Town Centre
	% Overlap with Site Boundary (if any):
Open Space	Distance: 259m - Crown Lane Recreation Ground
	% Overlap with Site Boundary (if any):
TRANSPORTATION	
Bus Route	Distance: 88m
Bus Stop	Distance: 190m
'	No. of Bus Stops within Site Boundary (if any): 0
Train Station	Distance: 12751m
	No. of Train Stations within Site Boundary (if any): 0
Public Right of Way (PROW)	Distance: 45m - Fp linking Northorpe with Thurlby
abilio raight of vivay (1 100v)	Distance. Tom 1 Plinting Noticipe with Thurby

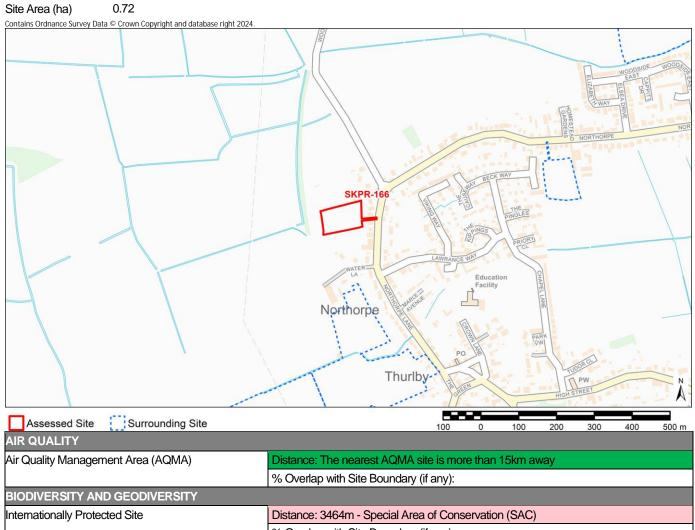
Notes:

* Distances from sites to constraints have been calculated from a single point at the centre of each site boundary

** % Overlaps and Point Counts have been generated using the full extent of the site boundary of each site

^{***} In cases where % Overlap is 0 this means the constraint is **adjacent** to the site. Sites with no overlaps will be left blank

Site Name Land West of Northorpe, Thurlby



Air Quality Management Area (AQMA)	Distance: The nearest AQMA site is more than 15km away
	% Overlap with Site Boundary (if any):
BIODIVERSITY AND GEODIVERSITY	
Internationally Protected Site	Distance: 3464m - Special Area of Conservation (SAC)
	% Overlap with Site Boundary (if any):
Site of Special Scientific Interest (SSSI)	Distance:693m - Math and Elsea Wood
	% Overlap with Site Boundary (if any):
Local Geological Site	Distance: 4486m - Baston No. 2 Pit
	% Overlap with Site Boundary (if any):
Regionally Important Geological Site	Distance: 14985m - Tomling Hole
	% Overlap with Site Boundary (if any):
Local Wildlife Site	Distance: 912m - Dole Wood Nature Reserve
	% Overlap with Site Boundary (if any):
Local Nature Reserve	Distance: 5318m - Stanton's Pit
	% Overlap with Site Boundary (if any):
Ancient Woodland	Distance: 693m - Math/Elsea Woods
	% Overlap with Site Boundary (if any):
Priority Habitat	Distance: 262m - Traditional orchard
	% Overlap with Site Boundary (if any):
HISTORIC ENVIRONMENT	
Grade I Listed Building	Distance: 1437m - Church Of St Firmin
, and the second	No. of Grade I Listed Buildings within Site Boundary (if any): 0
Grade II* Listed Building	Distance: 2534m - Red Hall
-	No. of Grade II* Listed Buildings within Site Boundary (if any): 0
Grade II Listed Building	Distance: 247m - West Farmhouse
_	No. of Grade II Listed Buildings within Site Boundary (if any): 0
Scheduled Monument	Distance: 1725m - Earthworks of Car Dyke in Park Wood, 175m east of King Street (A15)

	% Overlap with Site Boundary (if any):
Conservation Area	Distance: 2406m - Bourne Conservation Area
Conscivation / tica	% Overlap with Site Boundary (if any):
Registered Park and Garden	Distance: 5373m - Greatford Hall
registered i ark and Galden	% Overlap with Site Boundary (if any):
LANDSCAPE	76 Overlap with Site boundary (if any).
Tree Preservation Order (TPO)	Distance: 620m 224 Thurlby Chanal Class
Tree Preservation Order (TPO)	Distance: 630m - 234- Thurlby Chapel Close No. of TPO's within Site Boundary (if any): 0
	INO. OF I PO'S WILLIET SILE BOURDARY (IF AITY). O
Flood Zone 2	Distance: 951
Flood Zorie Z	1.00 11 11
El- 17 0	% Overlap with Site Boundary (if any):
Flood Zone 3	Distance: 955
	% Overlap with Site Boundary (if any):
LAND, SOIL, AND WATER RESOURCES	
Agricultural Land Classification – Grade I	% Overlap with Site Boundary (if any): No Overlap with Grade 1 Agricultural Land
Agricultural Land Classification – Grade II	% Overlap with Site Boundary (if any): 2% - Overlap with Grade 2 Agricultural Land
Agricultural Land Classification – Grade III	% Overlap with Site Boundary (if any): 98% - Overlap with Grade 3 Agricultural Land
Mineral Safeguarding Area	% Overlap with Site Boundary (if any):
Mineral Consultation Area	% Overlap with Site Boundary (if any):
River	Distance: 1085m
	% Overlap with Site Boundary (if any):
Source Protection Zone	% Overlap with Site Boundary (if any): Direct overlap with Source Protection Zones 2/20 and/or 3
COMMUNITY WELLBEING	
Employment Site	Distance: 2381m - SKLP236
	% Overlap with Site Boundary (if any):
Primary Service - Shop	Distance: 488m
	No. of Shops within Site Boundary (if any): 0
Primary Service – Primary School	Distance: 404m
	No. of Primary Schools within Site Boundary (if any): 0
Primary Service – Secondary School/College	Distance: 2351m
	No. of Secondary Schools/Colleges within Site Boundary (if any): 0
Primary Service – Surgery	Distance: 2884m
	No. of Surgeries within Site Boundary (if any): 0
Town Centre	Distance: 2766m - Bourne Town Centre
	% Overlap with Site Boundary (if any):
Open Space	Distance: 314m - Crown Lane Recreation Ground
	% Overlap with Site Boundary (if any):
TRANSPORTATION	
Bus Route	Distance: 87m
Bus Stop	Distance: 164m
	No. of Bus Stops within Site Boundary (if any): 0
Train Station	Distance: 12365m
	No. of Train Stations within Site Boundary (if any): 0
Public Right of Way (PROW)	Distance: 54m - Fp West of Northorpe to North of Swallow Hill
abilio ragnit di vvay (FINOVV)	Distance. On the Prest of Northolpe to North of Owallow Fill

Notes:

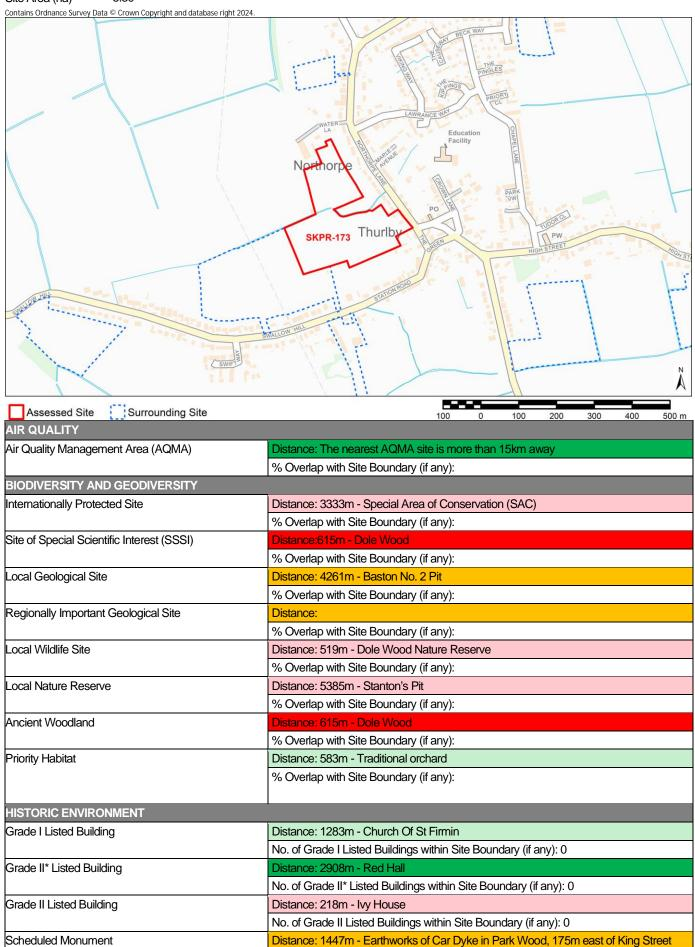
* Distances from sites to constraints have been calculated from a single point at the centre of each site boundary

** % Overlaps and Point Counts have been generated using the full extent of the site boundary of each site

^{***} In cases where % Overlap is 0 this means the constraint is **adjacent** to the site. Sites with no overlaps will be left blank

Site Name Land West of Northorpe Lane, Thurlby

Site Area (ha) 5.39



(A15)

	% Overlap with Site Boundary (if any):
Conservation Area	Distance: 2792m - Bourne Conservation Area
	% Overlap with Site Boundary (if any):
Registered Park and Garden	Distance: 4996m - Greatford Hall
	% Overlap with Site Boundary (if any):
LANDSCAPE	
Tree Preservation Order (TPO)	Distance: 409m - 22-Thurlby (Obthorpe Lane)
,	No. of TPO's within Site Boundary (if any): 0
	7. 7.
Flood Zone 2	Distance: 1217
	% Overlap with Site Boundary (if any):
Flood Zone 3	Distance: 1221
	% Overlap with Site Boundary (if any):
LAND, SOIL, AND WATER RESOURCES	The constant of the constant o
Agricultural Land Classification – Grade I	% Overlap with Site Boundary (if any): No Overlap with Grade 1 Agricultural Land
Agricultural Land Classification – Grade II	% Overlap with Site Boundary (if any): No Overlap with Grade 2 Agricultural Land
Agricultural Land Classification – Grade III	% Overlap with Site Boundary (if any): 100% - Overlap with Grade 3 Agricultural Land
Mineral Safeguarding Area	% Overlap with Site Boundary (if any):
Mineral Consultation Area	% Overlap with Site Boundary (if any):
Trimoral Concatagony toda	To cromap multiplic boundary (in any).
River	Distance: 1102m
	% Overlap with Site Boundary (if any):
Source Protection Zone	% Overlap with Site Boundary (if any): No overlap with Source Protection Zones
COMMUNITY WELLBEING	
Employment Site	Distance: 2772m - SKLP236
	% Overlap with Site Boundary (if any):
Primary Service - Shop	Distance: 240m
	No. of Shops within Site Boundary (if any): 0
Primary Service – Primary School	Distance: 321m
	No. of Primary Schools within Site Boundary (if any): 0
Primary Service – Secondary School/College	Distance: 2716m
	No. of Secondary Schools/Colleges within Site Boundary (if any): 0
Primary Service – Surgery	Distance: 3266m
	No. of Surgeries within Site Boundary (if any): 0
Town Centre	Distance: 3143m - Bourne Town Centre
	% Overlap with Site Boundary (if any):
Open Space	Distance: 263m - Crown Lane Recreation Ground
	% Overlap with Site Boundary (if any):
TRANSPORTATION	
Bus Route	Distance: 144m
Bus Stop	Distance: 246m
	No. of Bus Stops within Site Boundary (if any): 0
Train Station	Distance: 12065m
	No. of Train Stations within Site Boundary (if any): 0
Public Right of Way (PROW)	Distance: 5m - West of Thurlby

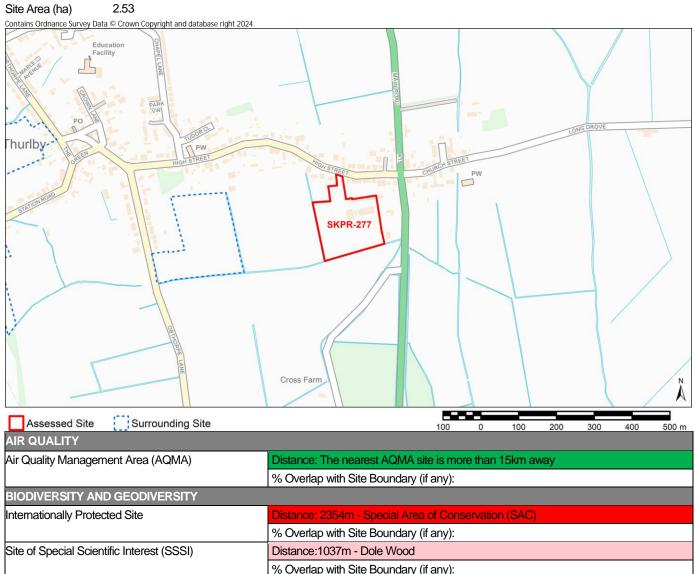
Notes:

* Distances from sites to constraints have been calculated from a single point at the centre of each site boundary

** % Overlaps and Point Counts have been generated using the full extent of the site boundary of each site

^{***} In cases where % Overlap is 0 this means the constraint is **adjacent** to the site. Sites with no overlaps will be left blank

Site Name Part of Elm Farm Yard Thurlby



Air Quality Management Area (AQMA)	Distance: The nearest AQMA site is more than 15km away
	% Overlap with Site Boundary (if any):
BIODIVERSITY AND GEODIVERSITY	
Internationally Protected Site	Distance: 2354m - Special Area of Conservation (SAC)
	% Overlap with Site Boundary (if any):
Site of Special Scientific Interest (SSSI)	Distance:1037m - Dole Wood
	% Overlap with Site Boundary (if any):
Local Geological Site	Distance: 3289m - Baston No. 2 Pit
	% Overlap with Site Boundary (if any):
Regionally Important Geological Site	Distance:
	% Overlap with Site Boundary (if any):
Local Wildlife Site	Distance: 316m - Park Wood, Thurlby
	% Overlap with Site Boundary (if any):
Local Nature Reserve	Distance: 6353m - Stanton's Pit
	% Overlap with Site Boundary (if any):
Ancient Woodland	Distance: 317m - Park Wood
	% Overlap with Site Boundary (if any):
Priority Habitat	Distance: 172m - Deciduous woodland
	% Overlap with Site Boundary (if any):
HISTORIC ENVIRONMENT	
Grade I Listed Building	Distance: 334m - Church Of St Firmin
	No. of Grade I Listed Buildings within Site Boundary (if any): 0
Grade II* Listed Building	Distance: 3176m - Red Hall
	No. of Grade II* Listed Buildings within Site Boundary (if any): 0
Grade II Listed Building	Distance: 226m - Park Farmhouse
	No. of Grade II Listed Buildings within Site Boundary (if any): 0
Scheduled Monument	Distance: 569m - Earthworks of Car Dyke in Park Wood, 175m east of King Street (A15)

	% Overlap with Site Boundary (if any):
Conservation Area	Distance: 3120m - Bourne Conservation Area
Conservation / wea	% Overlap with Site Boundary (if any):
Registered Park and Garden	Distance: 4984m - Greatford Hall
registered i ark and Garden	% Overlap with Site Boundary (if any):
LANDSCAPE	70 Overlap with one boundary (if any).
Tree Preservation Order (TPO)	Distance: 457m - 246- Thurlby 16 High Street
Thee Freservation Order (TFO)	No. of TPO's within Site Boundary (if any): 0
	No. of TPO's within Site Boundary (if any). O
Flood Zone 2	Distance: 257
1 1000 20116 2	% Overlap with Site Boundary (if any):
Flood Zone 3	Distance: 278
Flood 2011e 3	
LAND COULAND WATER RECOURSES	% Overlap with Site Boundary (if any):
LAND, SOIL, AND WATER RESOURCES	0/ O code a with Oile Decorder of from A No Ocean with Oreal of A Amicultural Land
Agricultural Land Classification – Grade I	% Overlap with Site Boundary (if any): No Overlap with Grade 1 Agricultural Land
Agricultural Land Classification – Grade II	% Overlap with Site Boundary (if any): 100% - Overlap with Grade 2 Agricultural Land
Agricultural Land Classification – Grade III	% Overlap with Site Boundary (if any): No Overlap with Grade 3 Agricultural Land
Mineral Safeguarding Area	% Overlap with Site Boundary (if any):
Mineral Consultation Area	% Overlap with Site Boundary (if any):
River	Distance: 267m
	% Overlap with Site Boundary (if any):
Source Protection Zone	% Overlap with Site Boundary (if any): No overlap with Source Protection Zones
COMMUNITY WELLBEING	
Employment Site	Distance: 3277m - SKLP279
	% Overlap with Site Boundary (if any):
Primary Service - Shop	Distance: 761m
	No. of Shops within Site Boundary (if any): 0
Primary Service – Primary School	Distance: 797m
	No. of Primary Schools within Site Boundary (if any): 0
Primary Service – Secondary School/College	Distance: 2943m
	No. of Secondary Schools/Colleges within Site Boundary (if any): 0
Primary Service – Surgery	Distance: 3583m
	No. of Surgeries within Site Boundary (if any): 0
Town Centre	Distance: 3414m - Bourne Town Centre
	% Overlap with Site Boundary (if any):
Open Space	Distance: 300m - Thurlby Parish Church
. ,	% Overlap with Site Boundary (if any):
TRANSPORTATION	
Bus Route	Distance: 112m
Bus Stop	Distance: 187m
	No. of Bus Stops within Site Boundary (if any): 0
Train Station	Distance: 12399m
	No. of Train Stations within Site Boundary (if any): 0
Public Right of Way (PROW)	Distance: 259m - Fp parallel to Church Street, Thurlby
i abilo ragili di vvay (i 110vv)	Distance. 20011-1 p parallel to Orlatel Totalet, Thurby

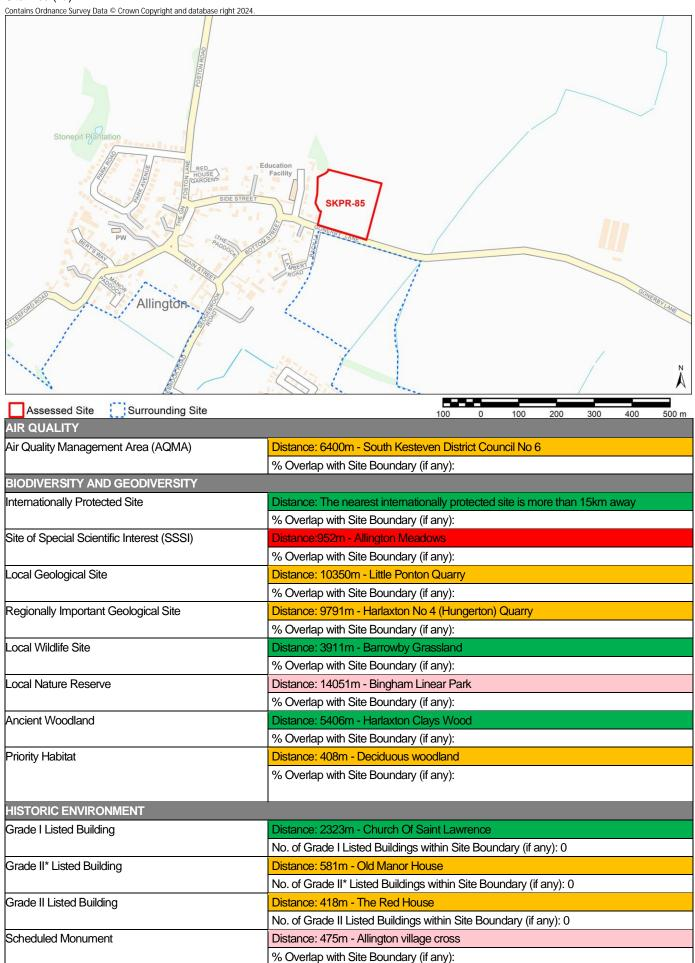
Notes:

* Distances from sites to constraints have been calculated from a single point at the centre of each site boundary

** % Overlaps and Point Counts have been generated using the full extent of the site boundary of each site

^{***} In cases where % Overlap is 0 this means the constraint is **adjacent** to the site. Sites with no overlaps will be left blank

Site Name White Rose Farmyard



Conservation Area	Distance: 130m - Allington Conservation Area
	% Overlap with Site Boundary (if any):
Registered Park and Garden	Distance: 4531m - Marston Hall
	% Overlap with Site Boundary (if any):
LANDSCAPE	The state of the s
Tree Preservation Order (TPO)	Distance: 426m - 66-Allington (Allington Hall)
	No. of TPO's within Site Boundary (if any): 0
	7. "
Flood Zone 2	Distance: 268
	% Overlap with Site Boundary (if any):
Flood Zone 3	Distance: 268
	% Overlap with Site Boundary (if any):
LAND, SOIL, AND WATER RESOURCES	
Agricultural Land Classification – Grade I	% Overlap with Site Boundary (if any): No Overlap with Grade 1 Agricultural Land
Agricultural Land Classification – Grade II	% Overlap with Site Boundary (if any): No Overlap with Grade 2 Agricultural Land
Agricultural Land Classification – Grade III	% Overlap with Site Boundary (if any): 100% - Overlap with Grade 3 Agricultural Land
Mineral Safeguarding Area	% Overlap with Site Boundary (if any):
Mineral Consultation Area	% Overlap with Site Boundary (if any):
River	Distance: 1099m
	% Overlap with Site Boundary (if any):
Source Protection Zone	% Overlap with Site Boundary (if any): No overlap with Source Protection Zones
COMMUNITY WELLBEING	
Employment Site	Distance: 3685m - Roseland
	% Overlap with Site Boundary (if any):
	70 Overlap with the Boardary (in arry).
Primary Service - Shop	Distance: 4163m
Primary Service - Shop	
Primary Service - Shop Primary Service – Primary School	Distance: 4163m
	Distance: 4163m No. of Shops within Site Boundary (if any): 0
	Distance: 4163m No. of Shops within Site Boundary (if any): 0 Distance: 144m
Primary Service – Primary School	Distance: 4163m No. of Shops within Site Boundary (if any): 0 Distance: 144m No. of Primary Schools within Site Boundary (if any): 0
Primary Service – Primary School	Distance: 4163m No. of Shops within Site Boundary (if any): 0 Distance: 144m No. of Primary Schools within Site Boundary (if any): 0 Distance: 6149m
Primary Service – Primary School Primary Service – Secondary School/College	Distance: 4163m No. of Shops within Site Boundary (if any): 0 Distance: 144m No. of Primary Schools within Site Boundary (if any): 0 Distance: 6149m No. of Secondary Schools/Colleges within Site Boundary (if any): 0
Primary Service – Primary School Primary Service – Secondary School/College	Distance: 4163m No. of Shops within Site Boundary (if any): 0 Distance: 144m No. of Primary Schools within Site Boundary (if any): 0 Distance: 6149m No. of Secondary Schools/Colleges within Site Boundary (if any): 0 Distance: 5674m
Primary Service – Primary School Primary Service – Secondary School/College Primary Service – Surgery	Distance: 4163m No. of Shops within Site Boundary (if any): 0 Distance: 144m No. of Primary Schools within Site Boundary (if any): 0 Distance: 6149m No. of Secondary Schools/Colleges within Site Boundary (if any): 0 Distance: 5674m No. of Surgeries within Site Boundary (if any): 0
Primary Service – Primary School Primary Service – Secondary School/College Primary Service – Surgery	Distance: 4163m No. of Shops within Site Boundary (if any): 0 Distance: 144m No. of Primary Schools within Site Boundary (if any): 0 Distance: 6149m No. of Secondary Schools/Colleges within Site Boundary (if any): 0 Distance: 5674m No. of Surgeries within Site Boundary (if any): 0 Distance: 6459m - Grantham Town Centre % Overlap with Site Boundary (if any): Distance: 137m - Allington with Sedgebrook CE Primary School
Primary Service – Primary School Primary Service – Secondary School/College Primary Service – Surgery Town Centre Open Space	Distance: 4163m No. of Shops within Site Boundary (if any): 0 Distance: 144m No. of Primary Schools within Site Boundary (if any): 0 Distance: 6149m No. of Secondary Schools/Colleges within Site Boundary (if any): 0 Distance: 5674m No. of Surgeries within Site Boundary (if any): 0 Distance: 6459m - Grantham Town Centre % Overlap with Site Boundary (if any):
Primary Service – Primary School Primary Service – Secondary School/College Primary Service – Surgery Town Centre	Distance: 4163m No. of Shops within Site Boundary (if any): 0 Distance: 144m No. of Primary Schools within Site Boundary (if any): 0 Distance: 6149m No. of Secondary Schools/Colleges within Site Boundary (if any): 0 Distance: 5674m No. of Surgeries within Site Boundary (if any): 0 Distance: 6459m - Grantham Town Centre % Overlap with Site Boundary (if any): Distance: 137m - Allington with Sedgebrook CE Primary School % Overlap with Site Boundary (if any):
Primary Service – Primary School Primary Service – Secondary School/College Primary Service – Surgery Town Centre Open Space	Distance: 4163m No. of Shops within Site Boundary (if any): 0 Distance: 144m No. of Primary Schools within Site Boundary (if any): 0 Distance: 6149m No. of Secondary Schools/Colleges within Site Boundary (if any): 0 Distance: 5674m No. of Surgeries within Site Boundary (if any): 0 Distance: 6459m - Grantham Town Centre % Overlap with Site Boundary (if any): Distance: 137m - Allington with Sedgebrook CE Primary School
Primary Service – Primary School Primary Service – Secondary School/College Primary Service – Surgery Town Centre Open Space TRANSPORTATION	Distance: 4163m No. of Shops within Site Boundary (if any): 0 Distance: 144m No. of Primary Schools within Site Boundary (if any): 0 Distance: 6149m No. of Secondary Schools/Colleges within Site Boundary (if any): 0 Distance: 5674m No. of Surgeries within Site Boundary (if any): 0 Distance: 6459m - Grantham Town Centre % Overlap with Site Boundary (if any): Distance: 137m - Allington with Sedgebrook CE Primary School % Overlap with Site Boundary (if any):
Primary Service – Primary School Primary Service – Secondary School/College Primary Service – Surgery Town Centre Open Space TRANSPORTATION Bus Route	Distance: 4163m No. of Shops within Site Boundary (if any): 0 Distance: 144m No. of Primary Schools within Site Boundary (if any): 0 Distance: 6149m No. of Secondary Schools/Colleges within Site Boundary (if any): 0 Distance: 5674m No. of Surgeries within Site Boundary (if any): 0 Distance: 6459m - Grantham Town Centre % Overlap with Site Boundary (if any): Distance: 137m - Allington with Sedgebrook CE Primary School % Overlap with Site Boundary (if any): Distance: 81m Distance: 438m No. of Bus Stops within Site Boundary (if any): 0
Primary Service – Primary School Primary Service – Secondary School/College Primary Service – Surgery Town Centre Open Space TRANSPORTATION Bus Route	Distance: 4163m No. of Shops within Site Boundary (if any): 0 Distance: 144m No. of Primary Schools within Site Boundary (if any): 0 Distance: 6149m No. of Secondary Schools/Colleges within Site Boundary (if any): 0 Distance: 5674m No. of Surgeries within Site Boundary (if any): 0 Distance: 6459m - Grantham Town Centre % Overlap with Site Boundary (if any): Distance: 137m - Allington with Sedgebrook CE Primary School % Overlap with Site Boundary (if any): Distance: 81m Distance: 438m No. of Bus Stops within Site Boundary (if any): 0 Distance: 5197m
Primary Service – Primary School Primary Service – Secondary School/College Primary Service – Surgery Town Centre Open Space TRANSPORTATION Bus Route Bus Stop	Distance: 4163m No. of Shops within Site Boundary (if any): 0 Distance: 144m No. of Primary Schools within Site Boundary (if any): 0 Distance: 6149m No. of Secondary Schools/Colleges within Site Boundary (if any): 0 Distance: 5674m No. of Surgeries within Site Boundary (if any): 0 Distance: 6459m - Grantham Town Centre % Overlap with Site Boundary (if any): Distance: 137m - Allington with Sedgebrook CE Primary School % Overlap with Site Boundary (if any): Distance: 81m Distance: 438m No. of Bus Stops within Site Boundary (if any): 0

Notes:

* Distances from sites to constraints have been calculated from a single point at the centre of each site boundary

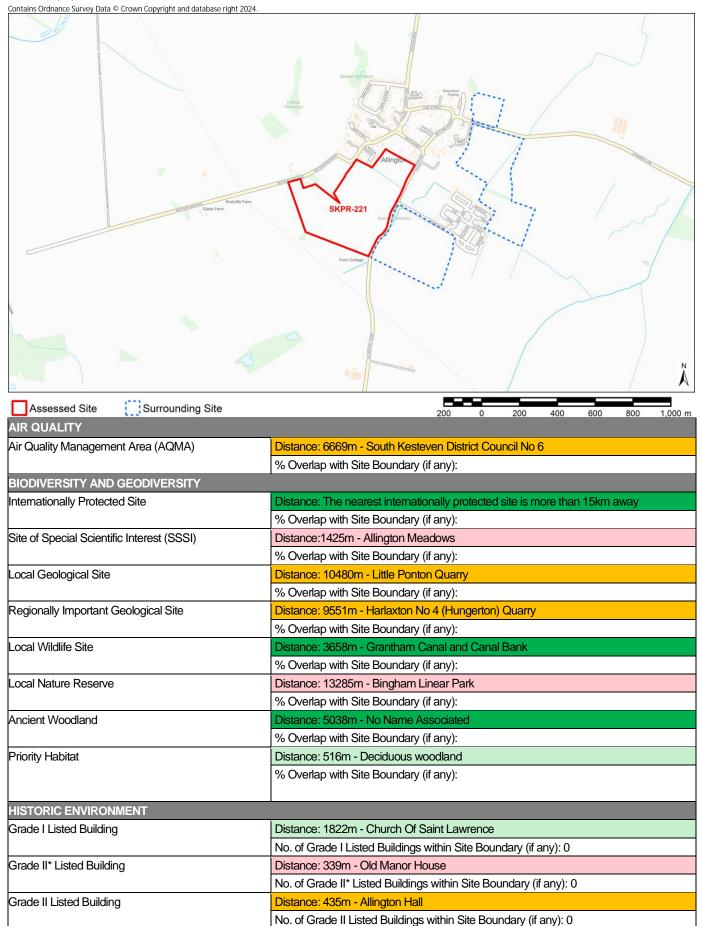
** % Overlaps and Point Counts have been generated using the full extent of the site boundary of each site

*** In cases where % Overlap is 0 this means the constraint is **adjacent** to the site. Sites with no overlaps will be left blank

Site Name Land to the west of Sedgebrook Road

Site Area (ha) 18.5

Scheduled Monument



Distance: 444m - Allington village cross
% Overlap with Site Boundary (if any):

Conservation Area	Distance: 247m - Allington Conservation Area
	% Overlap with Site Boundary (if any): 0
Registered Park and Garden	Distance: 5373m - Marston Hall
	% Overlap with Site Boundary (if any):
LANDSCAPE	
Tree Preservation Order (TPO)	Distance: 261m - 78-Allington (Bottesford Lane)
	No. of TPO's within Site Boundary (if any): 0
Flood Zone 2	Distance: 992
	% Overlap with Site Boundary (if any):
Flood Zone 3	Distance: 992
	% Overlap with Site Boundary (if any):
LAND, SOIL, AND WATER RESOURCES	
Agricultural Land Classification – Grade I	% Overlap with Site Boundary (if any): No Overlap with Grade 1 Agricultural Land
Agricultural Land Classification – Grade II	% Overlap with Site Boundary (if any): No Overlap with Grade 2 Agricultural Land
Agricultural Land Classification – Grade III	% Overlap with Site Boundary (if any): 100% - Overlap with Grade 3 Agricultural Land
Mineral Safeguarding Area	% Overlap with Site Boundary (if any):
Mineral Consultation Area	% Overlap with Site Boundary (if any):
River	Distance: 1153m
	% Overlap with Site Boundary (if any):
Source Protection Zone	% Overlap with Site Boundary (if any): No overlap with Source Protection Zones
COMMUNITY WELLBEING	
Employment Site	Distance: 3294m - Roseland
<u>Етпрюуттелі: әіте</u>	
	% Overlap with Site Boundary (if any):
Employment Site Primary Service - Shop	% Overlap with Site Boundary (if any): Distance: 4444m
Primary Service - Shop	% Overlap with Site Boundary (if any):
	% Overlap with Site Boundary (if any): Distance: 4444m No. of Shops within Site Boundary (if any): 0 Distance: 779m
Primary Service - Shop Primary Service – Primary School	% Overlap with Site Boundary (if any): Distance: 4444m No. of Shops within Site Boundary (if any): 0 Distance: 779m No. of Primary Schools within Site Boundary (if any): 0
Primary Service - Shop	% Overlap with Site Boundary (if any): Distance: 4444m No. of Shops within Site Boundary (if any): 0 Distance: 779m No. of Primary Schools within Site Boundary (if any): 0 Distance: 6481m
Primary Service - Shop Primary Service - Primary School Primary Service - Secondary School/College	% Overlap with Site Boundary (if any): Distance: 4444m No. of Shops within Site Boundary (if any): 0 Distance: 779m No. of Primary Schools within Site Boundary (if any): 0 Distance: 6481m No. of Secondary Schools/Colleges within Site Boundary (if any): 0
Primary Service - Shop Primary Service – Primary School	% Overlap with Site Boundary (if any): Distance: 4444m No. of Shops within Site Boundary (if any): 0 Distance: 779m No. of Primary Schools within Site Boundary (if any): 0 Distance: 6481m
Primary Service - Shop Primary Service - Primary School Primary Service - Secondary School/College	% Overlap with Site Boundary (if any): Distance: 4444m No. of Shops within Site Boundary (if any): 0 Distance: 779m No. of Primary Schools within Site Boundary (if any): 0 Distance: 6481m No. of Secondary Schools/Colleges within Site Boundary (if any): 0
Primary Service - Shop Primary Service - Primary School Primary Service - Secondary School/College	% Overlap with Site Boundary (if any): Distance: 4444m No. of Shops within Site Boundary (if any): 0 Distance: 779m No. of Primary Schools within Site Boundary (if any): 0 Distance: 6481m No. of Secondary Schools/Colleges within Site Boundary (if any): 0 Distance: 5818m No. of Surgeries within Site Boundary (if any): 0 Distance: 6722m - Grantham Town Centre
Primary Service - Shop Primary Service - Primary School Primary Service - Secondary School/College Primary Service - Surgery Town Centre	% Overlap with Site Boundary (if any): Distance: 4444m No. of Shops within Site Boundary (if any): 0 Distance: 779m No. of Primary Schools within Site Boundary (if any): 0 Distance: 6481m No. of Secondary Schools/Colleges within Site Boundary (if any): 0 Distance: 5818m No. of Surgeries within Site Boundary (if any): 0 Distance: 6722m - Grantham Town Centre % Overlap with Site Boundary (if any):
Primary Service - Shop Primary Service - Primary School Primary Service - Secondary School/College Primary Service - Surgery	% Overlap with Site Boundary (if any): Distance: 4444m No. of Shops within Site Boundary (if any): 0 Distance: 779m No. of Primary Schools within Site Boundary (if any): 0 Distance: 6481m No. of Secondary Schools/Colleges within Site Boundary (if any): 0 Distance: 5818m No. of Surgeries within Site Boundary (if any): 0 Distance: 6722m - Grantham Town Centre % Overlap with Site Boundary (if any): Distance: 120m - Allington Recreation Ground
Primary Service - Shop Primary Service - Primary School Primary Service - Secondary School/College Primary Service - Surgery Town Centre Open Space	% Overlap with Site Boundary (if any): Distance: 4444m No. of Shops within Site Boundary (if any): 0 Distance: 779m No. of Primary Schools within Site Boundary (if any): 0 Distance: 6481m No. of Secondary Schools/Colleges within Site Boundary (if any): 0 Distance: 5818m No. of Surgeries within Site Boundary (if any): 0 Distance: 6722m - Grantham Town Centre % Overlap with Site Boundary (if any):
Primary Service - Shop Primary Service - Primary School Primary Service - Secondary School/College Primary Service - Surgery Town Centre Open Space TRANSPORTATION	% Overlap with Site Boundary (if any): Distance: 4444m No. of Shops within Site Boundary (if any): 0 Distance: 779m No. of Primary Schools within Site Boundary (if any): 0 Distance: 6481m No. of Secondary Schools/Colleges within Site Boundary (if any): 0 Distance: 5818m No. of Surgeries within Site Boundary (if any): 0 Distance: 6722m - Grantham Town Centre % Overlap with Site Boundary (if any): Distance: 120m - Allington Recreation Ground % Overlap with Site Boundary (if any): 0
Primary Service - Shop Primary Service - Primary School Primary Service - Secondary School/College Primary Service - Surgery Town Centre Open Space TRANSPORTATION Bus Route	% Overlap with Site Boundary (if any): Distance: 4444m No. of Shops within Site Boundary (if any): 0 Distance: 779m No. of Primary Schools within Site Boundary (if any): 0 Distance: 6481m No. of Secondary Schools/Colleges within Site Boundary (if any): 0 Distance: 5818m No. of Surgeries within Site Boundary (if any): 0 Distance: 6722m - Grantham Town Centre % Overlap with Site Boundary (if any): Distance: 120m - Allington Recreation Ground % Overlap with Site Boundary (if any): 0 Distance: 223m
Primary Service - Shop Primary Service - Primary School Primary Service - Secondary School/College Primary Service - Surgery Town Centre Open Space TRANSPORTATION	% Overlap with Site Boundary (if any): Distance: 4444m No. of Shops within Site Boundary (if any): 0 Distance: 779m No. of Primary Schools within Site Boundary (if any): 0 Distance: 6481m No. of Secondary Schools/Colleges within Site Boundary (if any): 0 Distance: 5818m No. of Surgeries within Site Boundary (if any): 0 Distance: 6722m - Grantham Town Centre % Overlap with Site Boundary (if any): Distance: 120m - Allington Recreation Ground % Overlap with Site Boundary (if any): 0 Distance: 223m Distance: 522m
Primary Service - Shop Primary Service - Primary School Primary Service - Secondary School/College Primary Service - Surgery Town Centre Open Space TRANSPORTATION Bus Route Bus Stop	% Overlap with Site Boundary (if any): Distance: 4444m No. of Shops within Site Boundary (if any): 0 Distance: 779m No. of Primary Schools within Site Boundary (if any): 0 Distance: 6481m No. of Secondary Schools/Colleges within Site Boundary (if any): 0 Distance: 5818m No. of Surgeries within Site Boundary (if any): 0 Distance: 6722m - Grantham Town Centre % Overlap with Site Boundary (if any): Distance: 120m - Allington Recreation Ground % Overlap with Site Boundary (if any): 0 Distance: 223m Distance: 522m No. of Bus Stops within Site Boundary (if any): 0
Primary Service - Shop Primary Service - Primary School Primary Service - Secondary School/College Primary Service - Surgery Town Centre Open Space TRANSPORTATION Bus Route	% Overlap with Site Boundary (if any): Distance: 4444m No. of Shops within Site Boundary (if any): 0 Distance: 779m No. of Primary Schools within Site Boundary (if any): 0 Distance: 6481m No. of Secondary Schools/Colleges within Site Boundary (if any): 0 Distance: 5818m No. of Surgeries within Site Boundary (if any): 0 Distance: 6722m - Grantham Town Centre % Overlap with Site Boundary (if any): Distance: 120m - Allington Recreation Ground % Overlap with Site Boundary (if any): 0 Distance: 522m No. of Bus Stops within Site Boundary (if any): 0 Distance: 4426m
Primary Service - Shop Primary Service - Primary School Primary Service - Secondary School/College Primary Service - Surgery Town Centre Open Space TRANSPORTATION Bus Route Bus Stop	% Overlap with Site Boundary (if any): Distance: 4444m No. of Shops within Site Boundary (if any): 0 Distance: 779m No. of Primary Schools within Site Boundary (if any): 0 Distance: 6481m No. of Secondary Schools/Colleges within Site Boundary (if any): 0 Distance: 5818m No. of Surgeries within Site Boundary (if any): 0 Distance: 6722m - Grantham Town Centre % Overlap with Site Boundary (if any): Distance: 120m - Allington Recreation Ground % Overlap with Site Boundary (if any): 0 Distance: 223m Distance: 522m No. of Bus Stops within Site Boundary (if any): 0

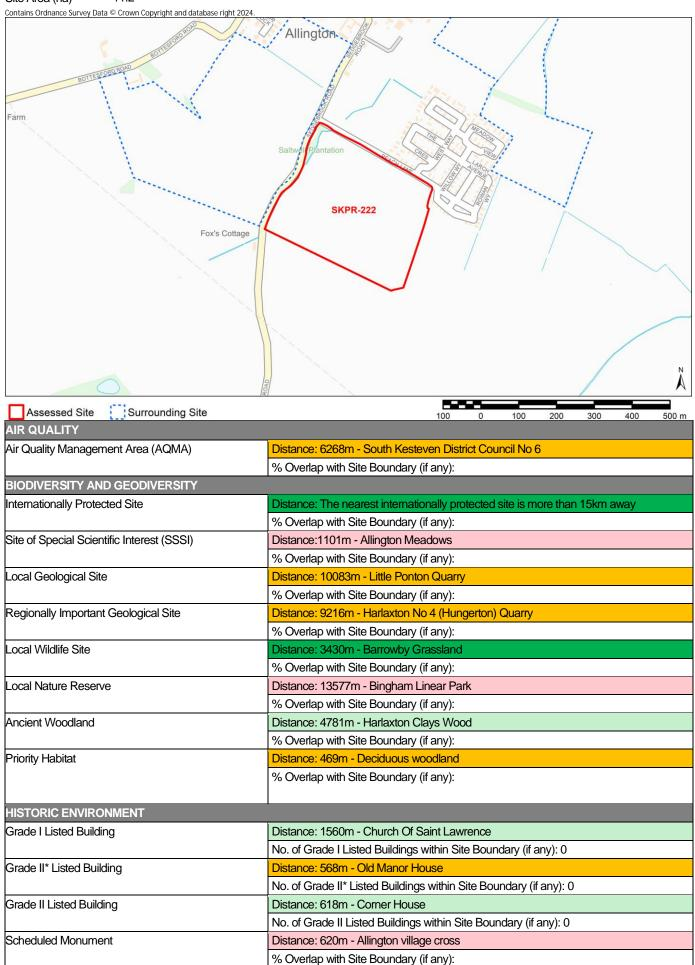
Notes:

* Distances from sites to constraints have been calculated from a single point at the centre of each site boundary

** % Overlaps and Point Counts have been generated using the full extent of the site boundary of each site

*** In cases where % Overlap is 0 this means the constraint is **adjacent** to the site. Sites with no overlaps will be left blank

Site Name Land to the South of Peach Lane/East of Sedgebrook Road



Conservation Area	Distance: 438m - Allington Conservation Area
CONSCIPCION NO.	% Overlap with Site Boundary (if any):
Registered Park and Garden	Distance: 5326m - Marston Hall
	% Overlap with Site Boundary (if any):
LANDSCAPE	
Tree Preservation Order (TPO)	Distance: 452m - 329- Allington Dalestorth Farm
	No. of TPO's within Site Boundary (if any): 0
	71 77
Flood Zone 2	Distance: 664
	% Overlap with Site Boundary (if any):
Flood Zone 3	Distance: 664
	% Overlap with Site Boundary (if any):
LAND, SOIL, AND WATER RESOURCES	
Agricultural Land Classification – Grade I	% Overlap with Site Boundary (if any): No Overlap with Grade 1 Agricultural Land
Agricultural Land Classification – Grade II	% Overlap with Site Boundary (if any): No Overlap with Grade 2 Agricultural Land
Agricultural Land Classification – Grade III	% Overlap with Site Boundary (if any): 100% - Overlap with Grade 3 Agricultural Land
Mineral Safeguarding Area	% Overlap with Site Boundary (if any):
Mineral Consultation Area	% Overlap with Site Boundary (if any):
River	Distance: 752m
	% Overlap with Site Boundary (if any):
Source Protection Zone	% Overlap with Site Boundary (if any): No overlap with Source Protection Zones
COMMUNITY WELLBEING	
Employment Site	Distance: 3695m - Roseland
	% Overlap with Site Boundary (if any):
Primary Service - Shop	Distance: 4065m
	No. of Shops within Site Boundary (if any): 0
Primary Service – Primary School	Distance: 811m
	No. of Primary Schools within Site Boundary (if any): 0
Primary Service – Secondary School/College	Distance: 6085m
	No. of Secondary Schools/Colleges within Site Boundary (if any): 0
Primary Service – Surgery	Distance: 6160m
	No. of Surgeries within Site Boundary (if any): 0
Town Centre	Distance: 6321m - Grantham Town Centre
	% Overlap with Site Boundary (if any):
Open Space	Distance: 521m - Allington Recreation Ground
	% Overlap with Site Boundary (if any):
TRANSPORTATION	
Bus Route	Distance: 175m
Bus Stop	Distance: 690m
	No. of Bus Stops within Site Boundary (if any): 0
Train Station	Distance: 4726m
	No. of Train Stations within Site Boundary (if any): 0
	<u> </u>

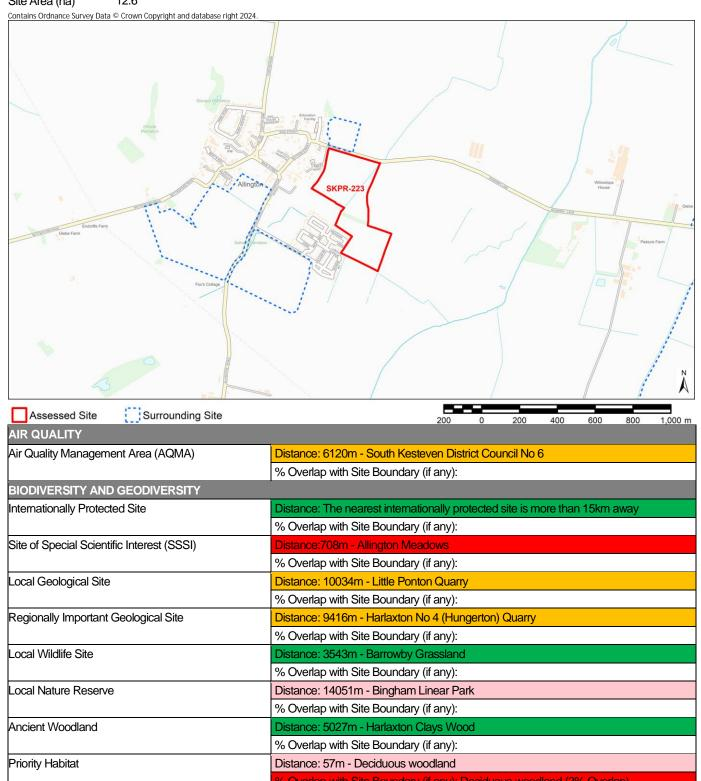
Notes:

* Distances from sites to constraints have been calculated from a single point at the centre of each site boundary

** % Overlaps and Point Counts have been generated using the full extent of the site boundary of each site

*** In cases where % Overlap is 0 this means the constraint is **adjacent** to the site. Sites with no overlaps will be left blank

Site Name Land to the East of Back Lane



	70 Overlap with one boundary (if any).
Priority Habitat	Distance: 57m - Deciduous woodland
	% Overlap with Site Boundary (if any): Deciduous woodland (2% Overlap)
HISTORIC ENVIRONMENT	
Grade I Listed Building	Distance: 1967m - Church Of Saint Lawrence
	No. of Grade I Listed Buildings within Site Boundary (if any): 0
Grade II* Listed Building	Distance: 634m - Old Manor House
	No. of Grade II* Listed Buildings within Site Boundary (if any): 0
Grade II Listed Building	Distance: 548m - Corner House
	No. of Grade II Listed Buildings within Site Boundary (if any): 0
Scheduled Monument	Distance: 581m - Allington village cross
	% Overlap with Site Boundary (if any):

Conservation Area	Distance: 307m - Allington Conservation Area
O SO VALIOTI AIGA	% Overlap with Site Boundary (if any):
Registered Park and Garden	Distance: 4776m - Marston Hall
	% Overlap with Site Boundary (if any):
LANDSCAPE	The state of the s
Tree Preservation Order (TPO)	Distance: 437m - 329- Allington Dalestorth Farm
(11 0)	No. of TPO's within Site Boundary (if any): 0
	7. "
Flood Zone 2	Distance: 287
	% Overlap with Site Boundary (if any):
Flood Zone 3	Distance: 287
	% Overlap with Site Boundary (if any):
LAND, SOIL, AND WATER RESOURCES	
Agricultural Land Classification – Grade I	% Overlap with Site Boundary (if any): No Overlap with Grade 1 Agricultural Land
Agricultural Land Classification – Grade II	% Overlap with Site Boundary (if any): No Overlap with Grade 2 Agricultural Land
Agricultural Land Classification – Grade III	% Overlap with Site Boundary (if any): 100% - Overlap with Grade 3 Agricultural Land
Mineral Safeguarding Area	% Overlap with Site Boundary (if any):
Mineral Consultation Area	% Overlap with Site Boundary (if any):
River	Distance: 737m
	% Overlap with Site Boundary (if any):
Source Protection Zone	% Overlap with Site Boundary (if any): No overlap with Source Protection Zones
COMMUNITY WELLBEING	
COMMUNITY WELLBEING Employment Site	Distance: 3890m - Roseland
	Distance: 3890m - Roseland % Overlap with Site Boundary (if any):
Employment Site	% Overlap with Site Boundary (if any):
Employment Site	% Overlap with Site Boundary (if any): Distance: 3935m
Employment Site Primary Service - Shop	% Overlap with Site Boundary (if any): Distance: 3935m No. of Shops within Site Boundary (if any): 0
Employment Site Primary Service - Shop	% Overlap with Site Boundary (if any): Distance: 3935m No. of Shops within Site Boundary (if any): 0 Distance: 462m
Employment Site Primary Service - Shop Primary Service - Primary School Primary Service - Secondary School/College	% Overlap with Site Boundary (if any): Distance: 3935m No. of Shops within Site Boundary (if any): 0 Distance: 462m No. of Primary Schools within Site Boundary (if any): 0
Employment Site Primary Service - Shop Primary Service - Primary School	% Overlap with Site Boundary (if any): Distance: 3935m No. of Shops within Site Boundary (if any): 0 Distance: 462m No. of Primary Schools within Site Boundary (if any): 0 Distance: 5908m
Employment Site Primary Service - Shop Primary Service - Primary School Primary Service - Secondary School/College	% Overlap with Site Boundary (if any): Distance: 3935m No. of Shops within Site Boundary (if any): 0 Distance: 462m No. of Primary Schools within Site Boundary (if any): 0 Distance: 5908m No. of Secondary Schools/Colleges within Site Boundary (if any): 0 Distance: 6029m No. of Surgeries within Site Boundary (if any): 0
Employment Site Primary Service - Shop Primary Service - Primary School Primary Service - Secondary School/College	% Overlap with Site Boundary (if any): Distance: 3935m No. of Shops within Site Boundary (if any): 0 Distance: 462m No. of Primary Schools within Site Boundary (if any): 0 Distance: 5908m No. of Secondary Schools/Colleges within Site Boundary (if any): 0 Distance: 6029m
Employment Site Primary Service - Shop Primary Service - Primary School Primary Service - Secondary School/College Primary Service - Surgery	% Overlap with Site Boundary (if any): Distance: 3935m No. of Shops within Site Boundary (if any): 0 Distance: 462m No. of Primary Schools within Site Boundary (if any): 0 Distance: 5908m No. of Secondary Schools/Colleges within Site Boundary (if any): 0 Distance: 6029m No. of Surgeries within Site Boundary (if any): 0 Distance: 6177m - Grantham Town Centre % Overlap with Site Boundary (if any):
Employment Site Primary Service - Shop Primary Service - Primary School Primary Service - Secondary School/College Primary Service - Surgery	% Overlap with Site Boundary (if any): Distance: 3935m No. of Shops within Site Boundary (if any): 0 Distance: 462m No. of Primary Schools within Site Boundary (if any): 0 Distance: 5908m No. of Secondary Schools/Colleges within Site Boundary (if any): 0 Distance: 6029m No. of Surgeries within Site Boundary (if any): 0 Distance: 6177m - Grantham Town Centre % Overlap with Site Boundary (if any): Distance: 440m - Allington with Sedgebrook CE Primary School
Employment Site Primary Service - Shop Primary Service - Primary School Primary Service - Secondary School/College Primary Service - Surgery Town Centre Open Space	% Overlap with Site Boundary (if any): Distance: 3935m No. of Shops within Site Boundary (if any): 0 Distance: 462m No. of Primary Schools within Site Boundary (if any): 0 Distance: 5908m No. of Secondary Schools/Colleges within Site Boundary (if any): 0 Distance: 6029m No. of Surgeries within Site Boundary (if any): 0 Distance: 6177m - Grantham Town Centre % Overlap with Site Boundary (if any):
Employment Site Primary Service - Shop Primary Service - Primary School Primary Service - Secondary School/College Primary Service - Surgery Town Centre Open Space TRANSPORTATION	% Overlap with Site Boundary (if any): Distance: 3935m No. of Shops within Site Boundary (if any): 0 Distance: 462m No. of Primary Schools within Site Boundary (if any): 0 Distance: 5908m No. of Secondary Schools/Colleges within Site Boundary (if any): 0 Distance: 6029m No. of Surgeries within Site Boundary (if any): 0 Distance: 6177m - Grantham Town Centre % Overlap with Site Boundary (if any): Distance: 440m - Allington with Sedgebrook CE Primary School % Overlap with Site Boundary (if any):
Employment Site Primary Service - Shop Primary Service - Primary School Primary Service - Secondary School/College Primary Service - Surgery Town Centre Open Space TRANSPORTATION Bus Route	% Overlap with Site Boundary (if any): Distance: 3935m No. of Shops within Site Boundary (if any): 0 Distance: 462m No. of Primary Schools within Site Boundary (if any): 0 Distance: 5908m No. of Secondary Schools/Colleges within Site Boundary (if any): 0 Distance: 6029m No. of Surgeries within Site Boundary (if any): 0 Distance: 6177m - Grantham Town Centre % Overlap with Site Boundary (if any): Distance: 440m - Allington with Sedgebrook CE Primary School % Overlap with Site Boundary (if any): Distance: 248m
Employment Site Primary Service - Shop Primary Service - Primary School Primary Service - Secondary School/College Primary Service - Surgery Town Centre Open Space TRANSPORTATION	% Overlap with Site Boundary (if any): Distance: 3935m No. of Shops within Site Boundary (if any): 0 Distance: 462m No. of Primary Schools within Site Boundary (if any): 0 Distance: 5908m No. of Secondary Schools/Colleges within Site Boundary (if any): 0 Distance: 6029m No. of Surgeries within Site Boundary (if any): 0 Distance: 6177m - Grantham Town Centre % Overlap with Site Boundary (if any): Distance: 440m - Allington with Sedgebrook CE Primary School % Overlap with Site Boundary (if any): Distance: 248m Distance: 595m
Employment Site Primary Service - Shop Primary Service - Primary School Primary Service - Secondary School/College Primary Service - Surgery Town Centre Open Space TRANSPORTATION Bus Route Bus Stop	% Overlap with Site Boundary (if any): Distance: 3935m No. of Shops within Site Boundary (if any): 0 Distance: 462m No. of Primary Schools within Site Boundary (if any): 0 Distance: 5908m No. of Secondary Schools/Colleges within Site Boundary (if any): 0 Distance: 6029m No. of Surgeries within Site Boundary (if any): 0 Distance: 6177m - Grantham Town Centre % Overlap with Site Boundary (if any): Distance: 440m - Allington with Sedgebrook CE Primary School % Overlap with Site Boundary (if any): Distance: 248m Distance: 595m No. of Bus Stops within Site Boundary (if any): 0
Employment Site Primary Service - Shop Primary Service - Primary School Primary Service - Secondary School/College Primary Service - Surgery Town Centre Open Space TRANSPORTATION Bus Route	% Overlap with Site Boundary (if any): Distance: 3935m No. of Shops within Site Boundary (if any): 0 Distance: 462m No. of Primary Schools within Site Boundary (if any): 0 Distance: 5908m No. of Secondary Schools/Colleges within Site Boundary (if any): 0 Distance: 6029m No. of Surgeries within Site Boundary (if any): 0 Distance: 6177m - Grantham Town Centre % Overlap with Site Boundary (if any): Distance: 440m - Allington with Sedgebrook CE Primary School % Overlap with Site Boundary (if any): Distance: 248m Distance: 595m No. of Bus Stops within Site Boundary (if any): 0 Distance: 5192m
Employment Site Primary Service - Shop Primary Service - Primary School Primary Service - Secondary School/College Primary Service - Surgery Town Centre Open Space TRANSPORTATION Bus Route Bus Stop	% Overlap with Site Boundary (if any): Distance: 3935m No. of Shops within Site Boundary (if any): 0 Distance: 462m No. of Primary Schools within Site Boundary (if any): 0 Distance: 5908m No. of Secondary Schools/Colleges within Site Boundary (if any): 0 Distance: 6029m No. of Surgeries within Site Boundary (if any): 0 Distance: 6177m - Grantham Town Centre % Overlap with Site Boundary (if any): Distance: 440m - Allington with Sedgebrook CE Primary School % Overlap with Site Boundary (if any): Distance: 248m Distance: 595m No. of Bus Stops within Site Boundary (if any): 0

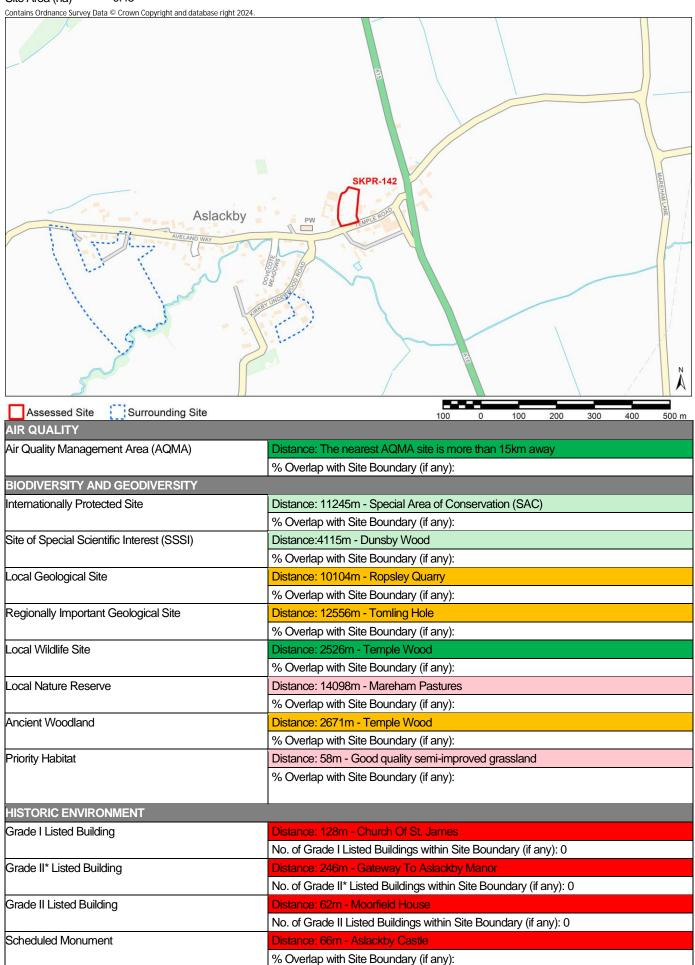
Notes:

* Distances from sites to constraints have been calculated from a single point at the centre of each site boundary

** % Overlaps and Point Counts have been generated using the full extent of the site boundary of each site

*** In cases where % Overlap is 0 this means the constraint is **adjacent** to the site. Sites with no overlaps will be left blank

Site Name Land to the North of Temple Road, Aslackby



Conservation Area	Distance: 0m - Aslackby Conservation Area
	% Overlap with Site Boundary (if any): 100
Registered Park and Garden	Distance: 7960m - Grimsthorpe Castle
	% Overlap with Site Boundary (if any):
LANDSCAPE	
Tree Preservation Order (TPO)	Distance: 645m - 347- Aslackby, plot 2 Aveland Way
	No. of TPO's within Site Boundary (if any): 0
Flood Zone 2	Distance: 123
	% Overlap with Site Boundary (if any):
Flood Zone 3	Distance: 125
	% Overlap with Site Boundary (if any):
LAND, SOIL, AND WATER RESOURCES	
Agricultural Land Classification – Grade I	% Overlap with Site Boundary (if any): No Overlap with Grade 1 Agricultural Land
Agricultural Land Classification – Grade II	% Overlap with Site Boundary (if any): No Overlap with Grade 2 Agricultural Land
Agricultural Land Classification – Grade III	% Overlap with Site Boundary (if any): 100% - Overlap with Grade 3 Agricultural Land
Mineral Safeguarding Area	% Overlap with Site Boundary (if any):
Mineral Consultation Area	% Overlap with Site Boundary (if any):
River	Distance: 2535m
	% Overlap with Site Boundary (if any):
Source Protection Zone	% Overlap with Site Boundary (if any): Direct overlap with Source Protection Zones 2/2c and/or 3
COMMUNITY WELLBEING	anwor 5
Employment Site	Distance: 10189m - SKLP277
Employment one	% Overlap with Site Boundary (if any):
Primary Service - Shop	Distance: 3541m
I filled y convice chop	No. of Shops within Site Boundary (if any): 0
Primary Service – Primary School	Distance: 3092m
I filliary Service—I filliary Scriool	No. of Primary Schools within Site Boundary (if any): 0
Primary Service – Secondary School/College	Distance: 9767m
Fillinary Service – Secondary Scribbly College	No. of Secondary Schools/Colleges within Site Boundary (if any): 0
Primary Service – Surgery	Distance: 4874m
Filliary Service – Surgery	
Town Centre	No. of Surgeries within Site Boundary (if any): 0 Distance: 9990m - Bourne Town Centre
Town Centre	
Ones Cores	% Overlap with Site Boundary (if any):
Open Space	Distance: 72m - Parish Church
TO A MODORITATION	% Overlap with Site Boundary (if any):
TRANSPORTATION Due Boute	Distance 44 m
Bus Route	Distance: 41m
Bus Stop	Distance: 169m
	No. of Bus Stops within Site Boundary (if any): 0
Train Station	Distance: 14420m
	INI. of Tuein Otefiene within Oite Develope //fem. A. O
Public Right of Way (PROW)	No. of Train Stations within Site Boundary (if any): 0 Distance: 258m - Fp from Aslackby towards Graby

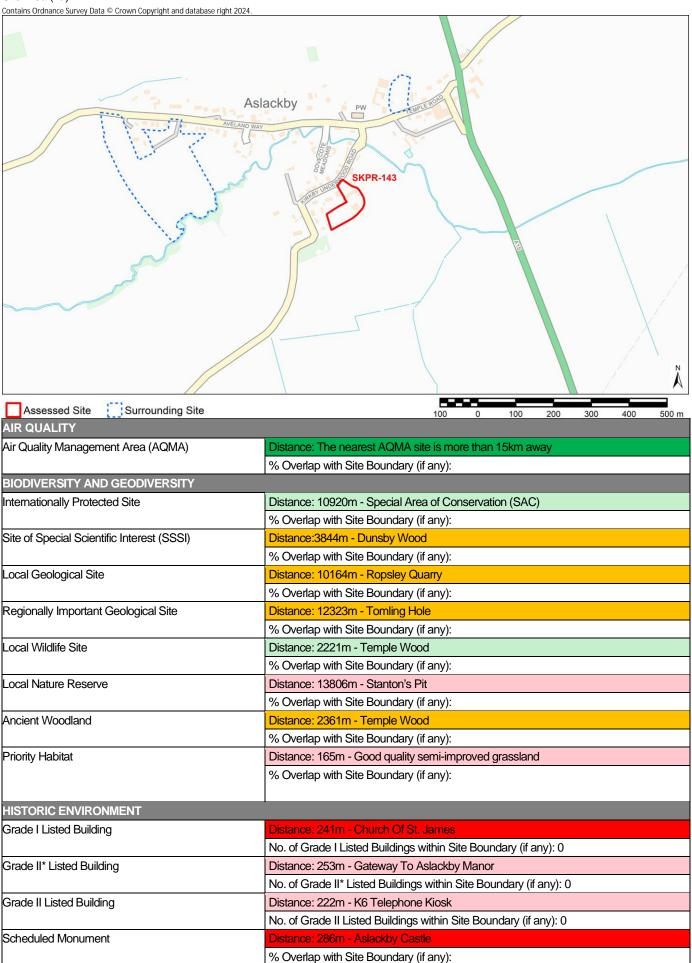
Notes:

* Distances from sites to constraints have been calculated from a single point at the centre of each site boundary

** % Overlaps and Point Counts have been generated using the full extent of the site boundary of each site

*** In cases where % Overlap is 0 this means the constraint is **adjacent** to the site. Sites with no overlaps will be left blank

Site Name Land South East of Sovereign Street



Conservation Area	Distance: 107m - Aslackby Conservation Area % Overlap with Site Boundary (if any):
Registered Park and Garden	Distance: 7641m - Grimsthorpe Castle
nogistered i ain and Galden	% Overlap with Site Boundary (if any):
LANDSCAPE	70 Overlap with one both loarly (if arry).
Tree Preservation Order (TPO)	Distance: 553m - 347- Aslackby, plot 2 Aveland Way
Troot rootvalion order (11 G)	No. of TPO's within Site Boundary (if any): 0
	The state of the manufactor boardary (in arry).
Flood Zone 2	Distance: 137
	% Overlap with Site Boundary (if any):
Flood Zone 3	Distance: 138
	% Overlap with Site Boundary (if any):
LAND, SOIL, AND WATER RESOURCES	
Agricultural Land Classification – Grade I	% Overlap with Site Boundary (if any): No Overlap with Grade 1 Agricultural Land
Agricultural Land Classification – Grade II	% Overlap with Site Boundary (if any): No Overlap with Grade 2 Agricultural Land
Agricultural Land Classification – Grade III	% Overlap with Site Boundary (if any): 100% - Overlap with Grade 3 Agricultural Land
Mineral Safeguarding Area	% Overlap with Site Boundary (if any):
Mineral Consultation Area	% Overlap with Site Boundary (if any):
River	Distance: 2694m
	% Overlap with Site Boundary (if any):
Source Protection Zone	% Overlap with Site Boundary (if any): Direct overlap with Source Protection Zones 2/20 and/or 3
COMMUNITY WELLBEING	
Employment Site	Distance: 9936m - SKLP277
	% Overlap with Site Boundary (if any):
Primary Service - Shop	Distance: 3757m
	No. of Shops within Site Boundary (if any): 0
Primary Service – Primary School	Distance: 3361m
	No. of Primary Schools within Site Boundary (if any): 0
Primary Service – Secondary School/College	Distance: 9499m
	No. of Secondary Schools/Colleges within Site Boundary (if any): 0
Primary Service – Surgery	Distance: 5190m
	No. of Surgeries within Site Boundary (if any): 0
Town Centre	Distance: 9713m - Bourne Town Centre
	% Overlap with Site Boundary (if any):
Open Space	Distance: 218m - Parish Church
	% Overlap with Site Boundary (if any):
TRANSPORTATION	
Bus Route	Distance: 94m
Bus Stop	Distance: 475m
	No. of Bus Stops within Site Boundary (if any): 0
Train Station	Distance: 14745m
Train Station	No. of Train Stations within Site Boundary (if any): 0

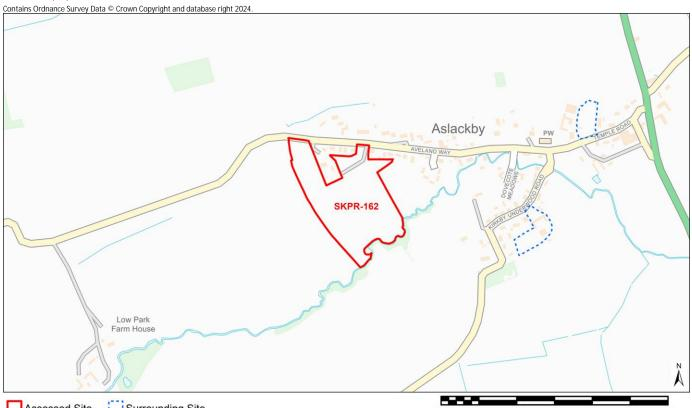
Notes:

* Distances from sites to constraints have been calculated from a single point at the centre of each site boundary

** % Overlaps and Point Counts have been generated using the full extent of the site boundary of each site

*** In cases where % Overlap is 0 this means the constraint is **adjacent** to the site. Sites with no overlaps will be left blank

Site Name Land West of Aslackby



Assessed Site Surrounding Site	100 0 100 200 300 400 500 m
AIR QUALITY	
Air Quality Management Area (AQMA)	Distance: The nearest AQMA site is more than 15km away
	% Overlap with Site Boundary (if any):
BIODIVERSITY AND GEODIVERSITY	
Internationally Protected Site	Distance: 10770m - Special Area of Conservation (SAC)
	% Overlap with Site Boundary (if any):
Site of Special Scientific Interest (SSSI)	Distance:3977m - Dunsby Wood
	% Overlap with Site Boundary (if any):
Local Geological Site	Distance: 9726m - Ropsley Quarry
	% Overlap with Site Boundary (if any):
Regionally Important Geological Site	Distance: 11895m - Tomling Hole
	% Overlap with Site Boundary (if any):
Local Wildlife Site	Distance: 1959m - Temple Wood
	% Overlap with Site Boundary (if any):
Local Nature Reserve	Distance: 13730m - Stanton's Pit
	% Overlap with Site Boundary (if any):
Ancient Woodland	Distance: 2123m - Temple Wood
	% Overlap with Site Boundary (if any):
Priority Habitat	Distance: 0m - Good quality semi-improved grassland
	% Overlap with Site Boundary (if any): Good quality semi-improved grassland (69% Overlap)
HISTORIC ENVIRONMENT	
Grade I Listed Building	Distance: 428m - Aslackby Manor House
	No. of Grade I Listed Buildings within Site Boundary (if any): 0
Grade II* Listed Building	Distance: 417m - Gateway To Aslackby Manor
	No. of Grade II* Listed Buildings within Site Boundary (if any): 0
Grade II Listed Building	Distance: 441m - Outhouse At Aslackby Manor House
	No. of Grade II Listed Buildings within Site Boundary (if any): 0
Scheduled Monument	Distance: 499m - Aslackby Castle
	% Overlap with Site Boundary (if any):

Conservation Area	Distance: 274m - Aslackby Conservation Area
	% Overlap with Site Boundary (if any):
Registered Park and Garden	Distance: 7430m - Grimsthorpe Castle
	% Overlap with Site Boundary (if any):
LANDSCAPE	
Tree Preservation Order (TPO)	Distance: 146m - 347- Aslackby, plot 2 Aveland Way
	No. of TPO's within Site Boundary (if any): 0
Flood Zone 2	Distance: 101
	% Overlap with Site Boundary (if any): 12
Flood Zone 3	Distance: 101
	% Overlap with Site Boundary (if any): 11
LAND, SOIL, AND WATER RESOURCES	
Agricultural Land Classification – Grade I	% Overlap with Site Boundary (if any): No Overlap with Grade 1 Agricultural Land
Agricultural Land Classification – Grade II	% Overlap with Site Boundary (if any): No Overlap with Grade 2 Agricultural Land
Agricultural Land Classification – Grade III	% Overlap with Site Boundary (if any): 100% - Overlap with Grade 3 Agricultural Land
Mineral Safeguarding Area	% Overlap with Site Boundary (if any):
Mineral Consultation Area	% Overlap with Site Boundary (if any):
River	Distance: 3172m
	% Overlap with Site Boundary (if any):
Source Protection Zone	% Overlap with Site Boundary (if any): Direct overlap with Source Protection Zones 2/2c and/or 3
COMMUNITY WELLBEING	
Employment Site	Distance: 10147m - SKLP277
	% Overlap with Site Boundary (if any):
Primary Service - Shop	Distance: 3529m
	No. of Shops within Site Boundary (if any): 0
Primary Service – Primary School	Distance: 3746m
	No. of Primary Schools within Site Boundary (if any): 0
Primary Service – Secondary School/College	Distance: 9664m
	No. of Secondary Schools/Colleges within Site Boundary (if any): 0
Primary Service – Surgery	Distance: 5446m
	No. of Surgeries within Site Boundary (if any): 0
Town Centre	Distance: 9864m - Bourne Town Centre
	% Overlap with Site Boundary (if any):
Open Space	Distance: 210m - Unknown
	% Overlap with Site Boundary (if any):
TRANSPORTATION	
Bus Route	Distance: 362m
Bus Stop	Distance: 828m
	No. of Bus Stops within Site Boundary (if any): 0
Train Station	Distance: 14616m
	No. of Train Stations within Site Boundary (if any): 0
Public Right of Way (PROW)	Distance: 215m - Fp Aslackby Centre

Notes:

* Distances from sites to constraints have been calculated from a single point at the centre of each site boundary

** % Overlaps and Point Counts have been generated using the full extent of the site boundary of each site

*** In cases where % Overlap is 0 this means the constraint is **adjacent** to the site. Sites with no overlaps will be left blank

Site Name Belton Farmyard



The Wildemess	A
Assessed Site	100 0 100 200 300 400 500 n
AIR QUALITY	
Air Quality Management Area (AQMA)	Distance: 3419m - South Kesteven District Council No 6
	% Overlap with Site Boundary (if any):
BIODIVERSITY AND GEODIVERSITY	
Internationally Protected Site	Distance: The nearest internationally protected site is more than 15km away
	% Overlap with Site Boundary (if any):
Site of Special Scientific Interest (SSSI)	Distance:3503m - Honington Camp
	% Overlap with Site Boundary (if any):
Local Geological Site	Distance: 5495m - Copper Hill Quarry
	% Overlap with Site Boundary (if any):
Regionally Important Geological Site	Distance: 9574m - Harlaxton No 4 (Hungerton) Quarry
	% Overlap with Site Boundary (if any):
Local Wildlife Site	Distance: 76m - Belton Park and Golf Course
	% Overlap with Site Boundary (if any):
Local Nature Reserve	Distance: 14691m - Mareham Pastures
	% Overlap with Site Boundary (if any):
Ancient Woodland	Distance: 2018m - Minnetts Wood
	% Overlap with Site Boundary (if any):
Priority Habitat	Distance: 185m - Deciduous woodland
	% Overlap with Site Boundary (if any):
HISTORIC ENVIRONMENT	
Grade I Listed Building	Distance: 159m - Church Of Saint Peter And Saint Paul
	No. of Grade I Listed Buildings within Site Boundary (if any): 0
Grade II* Listed Building	Distance: 191m - Sundial 150 Metres North Of Belton House
	No. of Grade II* Listed Buildings within Site Boundary (if any): 0
Grade II Listed Building	Distance: 71m - Implement Shed Granary And Stable 75 Metres South Of Home Farmhouse
	No. of Grade II Listed Buildings within Site Boundary (if any): 0
Scheduled Monument	Distance: 3500m - Honington camp

	% Overlap with Site Boundary (if any):
Conservation Area	Distance: 52m - Belton Conservation Area
on borvalor / woa	% Overlap with Site Boundary (if any):
Registered Park and Garden	Distance: 61m - Belton House
I togistored i ant and Garden	% Overlap with Site Boundary (if any):
LANDSCAPE	70 Overlap with one boardary (if arry).
Tree Preservation Order (TPO)	Distance: 150m - 193-Belton Park
Thee reservation order (11 0)	No. of TPO's within Site Boundary (if any): 0
	No. of 11 O3 with intolle boundary (if arry). O
Flood Zone 2	Distance: 240
1 1000 20116 2	% Overlap with Site Boundary (if any):
Flood Zone 3	Distance: 251
100d 20He 3	% Overlap with Site Boundary (if any):
LAND SOIL AND WATER RESOLIDEES	% Overlap with Site boundary (if any).
LAND, SOIL, AND WATER RESOURCES	0/ Overlan with Cita Powedon / if any // No Overlan with Crede 1 Agricultural Land
Agricultural Land Classification – Grade I	% Overlap with Site Boundary (if any): No Overlap with Grade 1 Agricultural Land % Overlap with Site Boundary (if any): No Overlap with Grade 2 Agricultural Land
Agricultural Land Classification – Grade II	
Agricultural Land Classification – Grade III	% Overlap with Site Boundary (if any): 100% - Overlap with Grade 3 Agricultural Land
Mineral Safeguarding Area	% Overlap with Site Boundary (if any):
Mineral Consultation Area	% Overlap with Site Boundary (if any):
River	Distance: 280m
	% Overlap with Site Boundary (if any):
Source Protection Zone	% Overlap with Site Boundary (if any): No overlap with Source Protection Zones
COMMUNITY WELLBEING	
Employment Site	Distance: 5845m - SKLP323
	% Overlap with Site Boundary (if any):
Primary Service - Shop	Distance: 2082m
	No. of Shops within Site Boundary (if any): 0
Primary Service – Primary School	Distance: 1942m
	No. of Primary Schools within Site Boundary (if any): 0
Primary Service – Secondary School/College	Distance: 3052m
	No. of Secondary Schools/Colleges within Site Boundary (if any): 0
Primary Service – Surgery	Distance: 2802m
	No. of Surgeries within Site Boundary (if any): 0
Town Centre	Distance: 3820m - Grantham Town Centre
	% Overlap with Site Boundary (if any):
Open Space	Distance: 1353m - Parish Church
	% Overlap with Site Boundary (if any):
TRANSPORTATION	
Bus Route	Distance: 326m
Bus Stop	Distance: 172m
·	No. of Bus Stops within Site Boundary (if any): 0
Train Station	Distance: 4711m
	No. of Train Stations within Site Boundary (if any): 0
Public Right of Way (PROW)	Distance: 821m - Belton Woods Hotel Golf Course
ubilo Migrit or vvay (FNOVV)	Distance, 02 IIII - Delicit Woods Hotel Guil Course

Notes:

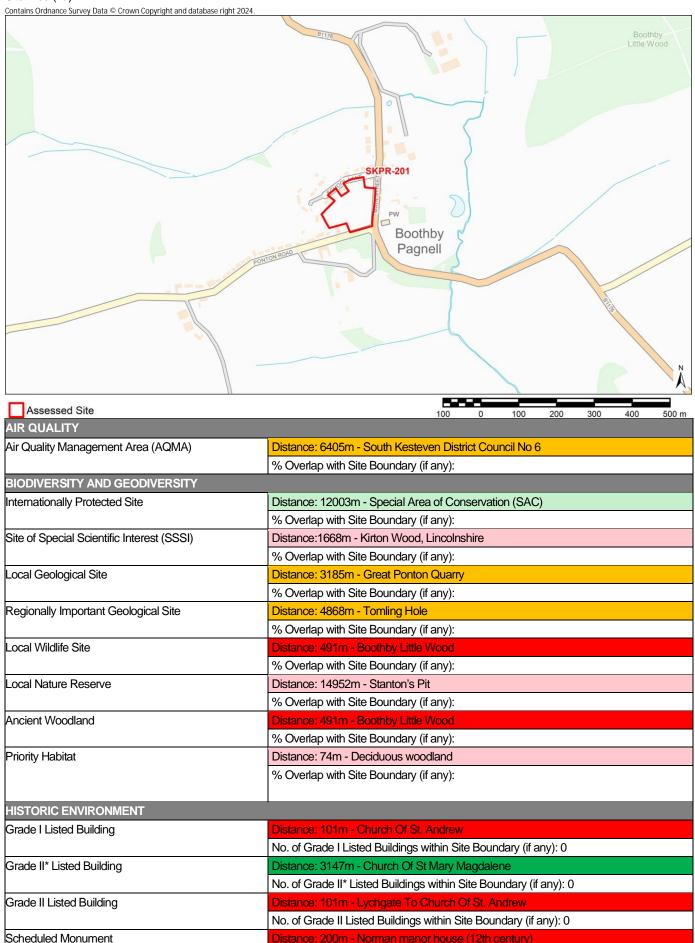
* Distances from sites to constraints have been calculated from a single point at the centre of each site boundary

** % Overlaps and Point Counts have been generated using the full extent of the site boundary of each site

^{***} In cases where % Overlap is 0 this means the constraint is **adjacent** to the site. Sites with no overlaps will be left blank

Site Name Land off School Lane and Main Street, Boothby Pagnell, Lincolnshire

Site Area (ha) 1.34



% Overlap with Site Boundary (if any):

Conservation Area	Distance: 3793m - Ropsley Conservation Area
Consolvation 7 tica	% Overlap with Site Boundary (if any):
Registered Park and Garden	Distance: 4842m - Stoke Rochford Hall
r toglotorou i antana Gardon	% Overlap with Site Boundary (if any):
LANDSCAPE	70 Cronap manche Boundary (in any).
Tree Preservation Order (TPO)	Distance: 165m - 171- Boothby Pagnell
	No. of TPO's within Site Boundary (if any): 0
	· · · · · · · · · · · · · · · · · · ·
Flood Zone 2	Distance: 275
	% Overlap with Site Boundary (if any):
Flood Zone 3	Distance: 278
	% Overlap with Site Boundary (if any):
LAND, SOIL, AND WATER RESOURCES	(say)
Agricultural Land Classification – Grade I	% Overlap with Site Boundary (if any): No Overlap with Grade 1 Agricultural Land
Agricultural Land Classification – Grade II	% Overlap with Site Boundary (if any): No Overlap with Grade 2 Agricultural Land
Agricultural Land Classification – Grade III	% Overlap with Site Boundary (if any): 100% - Overlap with Grade 3 Agricultural Land
Mineral Safeguarding Area	% Overlap with Site Boundary (if any):
Mineral Consultation Area	% Overlap with Site Boundary (if any):
River	Distance: 268m
	% Overlap with Site Boundary (if any):
Source Protection Zone	% Overlap with Site Boundary (if any): No overlap with Source Protection Zones
COMMUNITY WELLBEING	
Employment Site	Distance: 5298m - SKLP323
	% Overlap with Site Boundary (if any):
Primary Service - Shop	Distance: 5077m
	No. of Shops within Site Boundary (if any): 0
Primary Service – Primary School	Distance: 4003m
	No. of Primary Schools within Site Boundary (if any): 0
Primary Service – Secondary School/College	Distance: 6938m
	No. of Secondary Schools/Colleges within Site Boundary (if any): 0
Primary Service – Surgery	Distance: 6965m
	No. of Surgeries within Site Boundary (if any): 0
Town Centre	Distance: 7057m - Grantham Town Centre
	% Overlap with Site Boundary (if any):
Open Space	Distance: 73m - R/O Village Hall
	% Overlap with Site Boundary (if any):
TRANSPORTATION	
Bus Route	Distance: 55m
Bus Stop	Distance: 47m
	No. of Bus Stops within Site Boundary (if any): 1
Train Station	Distance: 7180m
	No. of Train Stations within Site Boundary (if any): 0
Public Right of Way (PROW)	Distance: 176m - No name associated

Notes:

* Distances from sites to constraints have been calculated from a single point at the centre of each site boundary

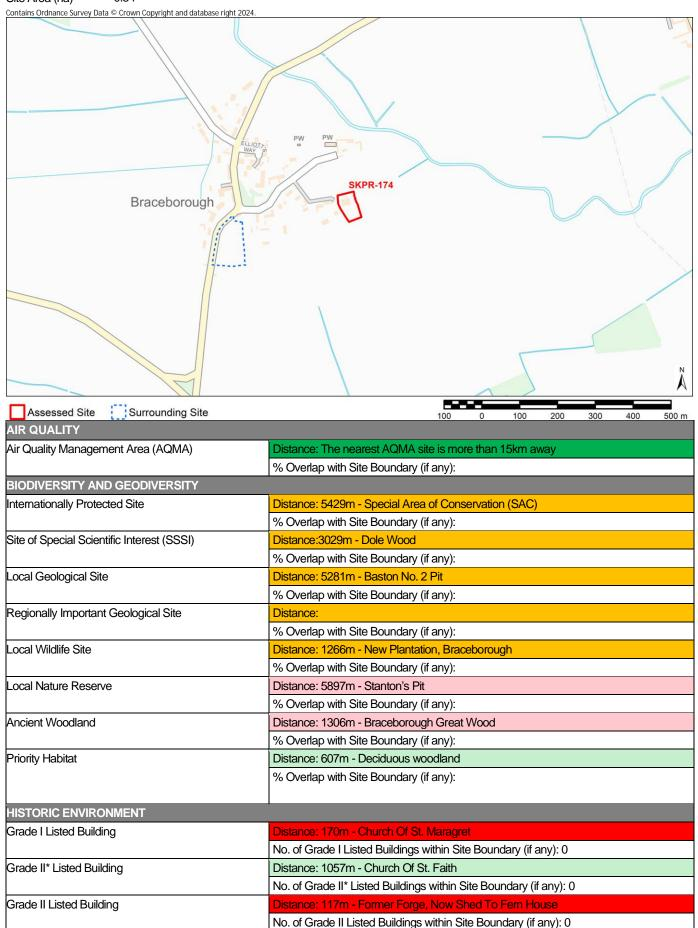
** % Overlaps and Point Counts have been generated using the full extent of the site boundary of each site

*** In cases where % Overlap is 0 this means the constraint is **adjacent** to the site. Sites with no overlaps will be left blank

Site Name Bob Story Grain Store

Site Area (ha) 0.34

Scheduled Monument



Distance: 1441m - Settlement site at Greatford

% Overlap with Site Boundary (if any):

Conservation Area	Distance: 32m - Braceborough Conservation Area
	% Overlap with Site Boundary (if any): 0
Registered Park and Garden	Distance: 1150m - Greatford Hall
	% Overlap with Site Boundary (if any):
LANDSCAPE	7 77
Tree Preservation Order (TPO)	Distance: 159m - 135-Braceborough (Braceborough House)
	No. of TPO's within Site Boundary (if any): 0
Flood Zone 2	Distance: 150
	% Overlap with Site Boundary (if any):
Flood Zone 3	Distance: 159
	% Overlap with Site Boundary (if any):
LAND, SOIL, AND WATER RESOURCES	
Agricultural Land Classification – Grade I	% Overlap with Site Boundary (if any): No Overlap with Grade 1 Agricultural Land
Agricultural Land Classification – Grade II	% Overlap with Site Boundary (if any): 100% - Overlap with Grade 2 Agricultural Land
Agricultural Land Classification – Grade III	% Overlap with Site Boundary (if any): No Overlap with Grade 3 Agricultural Land
Mineral Safeguarding Area	% Overlap with Site Boundary (if any): Sand and Gravel Minerals Safeguarding Area (100% Overlap)
Mineral Consultation Area	% Overlap with Site Boundary (if any):
River	Distance: 184m
	% Overlap with Site Boundary (if any):
Source Protection Zone	% Overlap with Site Boundary (if any): No overlap with Source Protection Zones
COMMUNITY WELLBEING	
Employment Site	Distance: 5297m - SKLP281
	% Overlap with Site Boundary (if any):
Primary Service - Shop	Distance: 3047m
	No. of Shops within Site Boundary (if any): 0
Primary Service – Primary School	Distance: 3559m
	No. of Primary Schools within Site Boundary (if any): 0
Primary Service – Secondary School/College	Distance: 6624m
	No. of Secondary Schools/Colleges within Site Boundary (if any): 0
Primary Service – Surgery	Distance: 6050m
	No. of Surgeries within Site Boundary (if any): 0
Town Centre	Distance: 6357m - Deepings Town Centre
	% Overlap with Site Boundary (if any):
Open Space	Distance: 143m - Parish Church
	Distance: 143m - Parish Church % Overlap with Site Boundary (if any):
TRANSPORTATION	% Overlap with Site Boundary (if any):
TRANSPORTATION Bus Route	% Overlap with Site Boundary (if any): Distance: 2788m
TRANSPORTATION	% Overlap with Site Boundary (if any): Distance: 2788m Distance: 294m
TRANSPORTATION Bus Route Bus Stop	% Overlap with Site Boundary (if any): Distance: 2788m Distance: 294m No. of Bus Stops within Site Boundary (if any): 0
TRANSPORTATION Bus Route	% Overlap with Site Boundary (if any): Distance: 2788m Distance: 294m No. of Bus Stops within Site Boundary (if any): 0 Distance: 8426m
TRANSPORTATION Bus Route Bus Stop	% Overlap with Site Boundary (if any): Distance: 2788m Distance: 294m No. of Bus Stops within Site Boundary (if any): 0

Notes:

* Distances from sites to constraints have been calculated from a single point at the centre of each site boundary

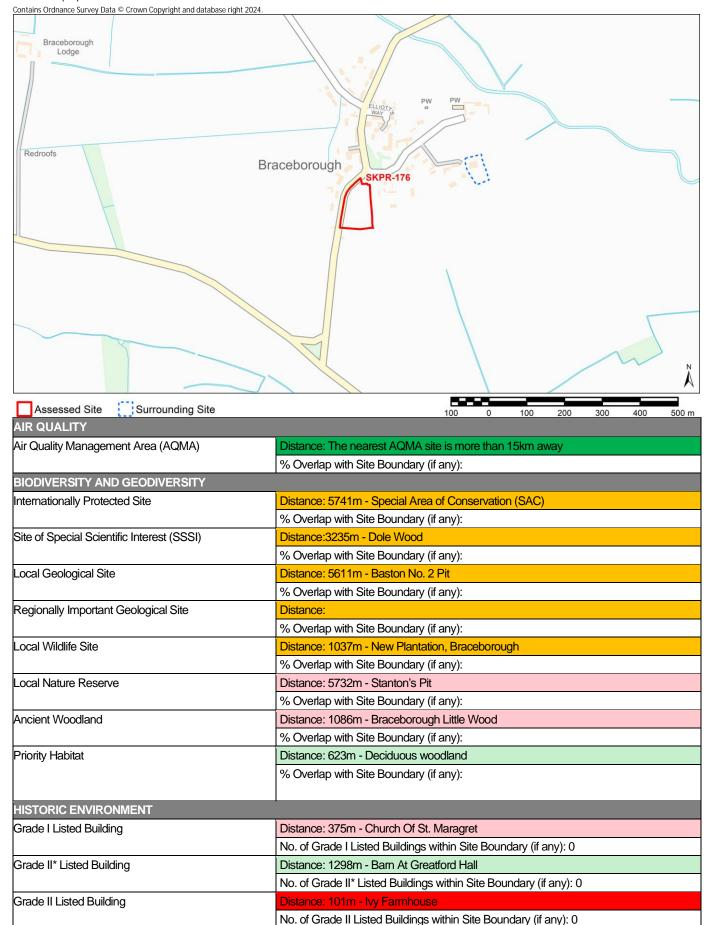
** % Overlaps and Point Counts have been generated using the full extent of the site boundary of each site

^{***} In cases where % Overlap is 0 this means the constraint is **adjacent** to the site. Sites with no overlaps will be left blank

Site Name Land west of Ivy Farm

Site Area (ha) 0.86

Scheduled Monument



Distance: 1483m - Medieval settlement remains at Shillingthorpe Park

% Overlap with Site Boundary (if any):

Conservation Area	Distance: 0m - Braceborough Conservation Area
on sorvation, to a	% Overlap with Site Boundary (if any): 100
Registered Park and Garden	Distance: 1112m - Greatford Hall
	% Overlap with Site Boundary (if any):
LANDSCAPE	
Tree Preservation Order (TPO)	Distance: 132m - 135-Braceborough (Braceborough House)
	No. of TPO's within Site Boundary (if any): 0
Flood Zone 2	Distance: 408
	% Overlap with Site Boundary (if any):
Flood Zone 3	Distance: 413
	% Overlap with Site Boundary (if any):
LAND, SOIL, AND WATER RESOURCES	
Agricultural Land Classification – Grade I	% Overlap with Site Boundary (if any): No Overlap with Grade 1 Agricultural Land
Agricultural Land Classification – Grade II	% Overlap with Site Boundary (if any): 59% - Overlap with Grade 2 Agricultural Land
Agricultural Land Classification – Grade III	% Overlap with Site Boundary (if any): 41% - Overlap with Grade 3 Agricultural Land
Mineral Safeguarding Area	% Overlap with Site Boundary (if any): Sand and Gravel Minerals Safeguarding Area (0% Overlap)
Mineral Consultation Area	% Overlap with Site Boundary (if any):
River	Distance: 426m
	% Overlap with Site Boundary (if any):
Source Protection Zone	% Overlap with Site Boundary (if any): No overlap with Source Protection Zones
COMMUNITY WELLBEING	
Employment Site	Distance: 5557m - SKLP281
	% Overlap with Site Boundary (if any):
Primary Service - Shop	Distance: 3028m
	No. of Shops within Site Boundary (if any): 0
Primary Service – Primary School	Distance: 3891m
	No. of Primary Schools within Site Boundary (if any): 0
Primary Service – Secondary School/College	Distance: 6798m
	No. of Secondary Schools/Colleges within Site Boundary (if any): 0
Primary Service – Surgery	Distance: 6308m
	No. of Surgeries within Site Boundary (if any): 0
Town Centre	Distance: 6585m - Deepings Town Centre
	% Overlap with Site Boundary (if any):
Open Space	Distance: 331m - Parish Church
	% Overlap with Site Boundary (if any):
TRANSPORTATION	
Bus Route	Distance: 2591m
Bus Stop	Distance: 104m
T : 0: ::	No. of Bus Stops within Site Boundary (if any): 0
Train Station	Distance: 8148m
D. L.E. Di. L. (M. (DDC))	No. of Train Stations within Site Boundary (if any): 0
Public Right of Way (PROW)	Distance: 217m - Fp through Braceborough Woods to Braceborough

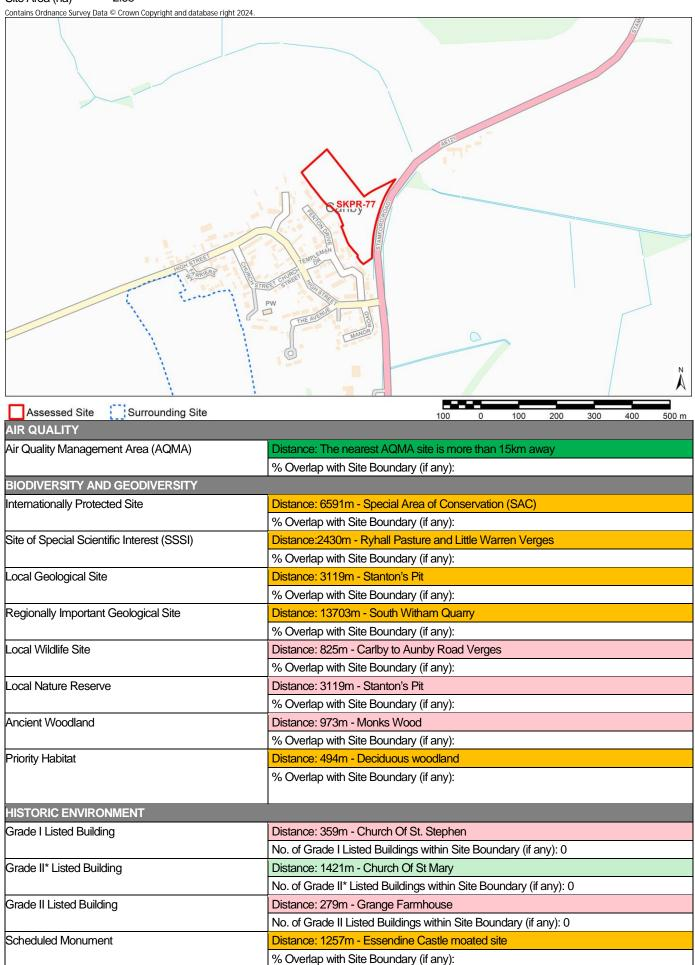
Notes:

* Distances from sites to constraints have been calculated from a single point at the centre of each site boundary

** % Overlaps and Point Counts have been generated using the full extent of the site boundary of each site

^{***} In cases where % Overlap is 0 this means the constraint is **adjacent** to the site. Sites with no overlaps will be left blank

Site Name Land at Grange Farm, Carlby



Conservation Area	Distance: 2086m - Witham On The Hill Conservation Area
	% Overlap with Site Boundary (if any):
Registered Park and Garden	Distance: 3749m - Greatford Hall
	% Overlap with Site Boundary (if any):
LANDSCAPE	, and the second
Tree Preservation Order (TPO)	Distance: 314m - 221- Carlby
, ,	No. of TPO's within Site Boundary (if any): 0
Flood Zone 2	Distance: 515
	% Overlap with Site Boundary (if any):
Flood Zone 3	Distance: 550
	% Overlap with Site Boundary (if any):
LAND, SOIL, AND WATER RESOURCES	
Agricultural Land Classification – Grade I	% Overlap with Site Boundary (if any): No Overlap with Grade 1 Agricultural Land
Agricultural Land Classification – Grade II	% Overlap with Site Boundary (if any): No Overlap with Grade 2 Agricultural Land
Agricultural Land Classification – Grade III	% Overlap with Site Boundary (if any): 100% - Overlap with Grade 3 Agricultural Land
Mineral Safeguarding Area	% Overlap with Site Boundary (if any): Limestone Mineral Safeguarding Area (40% Overlap)
Mineral Consultation Area	% Overlap with Site Boundary (if any):
River	Distance: 574m
	% Overlap with Site Boundary (if any):
Source Protection Zone	% Overlap with Site Boundary (if any): Direct overlap with Source Protection Zones 2/20 and/or 3
COMMUNITY WELLBEING	
Employment Site	Distance: 6110m - SKLP322
	% Overlap with Site Boundary (if any):
Primary Service - Shop	Distance: 2548m
	No. of Shops within Site Boundary (if any): 0
Primary Service – Primary School	Distance: 5211m
	No. of Primary Schools within Site Boundary (if any): 0
Primary Service – Secondary School/College	Distance: 6333m
	No. of Secondary Schools/Colleges within Site Boundary (if any): 0
Primary Service – Surgery	Distance: 6749m
	No. of Surgeries within Site Boundary (if any): 0
Town Centre	Distance: 7147m - Stamford Town Centre
	% Overlap with Site Boundary (if any):
Open Space	Distance: 313m - Parish Church
	% Overlap with Site Boundary (if any):
TRANSPORTATION	
Bus Route	Distance: 101m
Bus Stop	Distance: 268m
	No. of Bus Stops within Site Boundary (if any): 0
Train Station	Distance: 7867m
	No. of Train Stations within Site Boundary (if any): 0
Public Right of Way (PROW)	Distance: 7m - Carlby - Public Hearing line moved 11.11.99

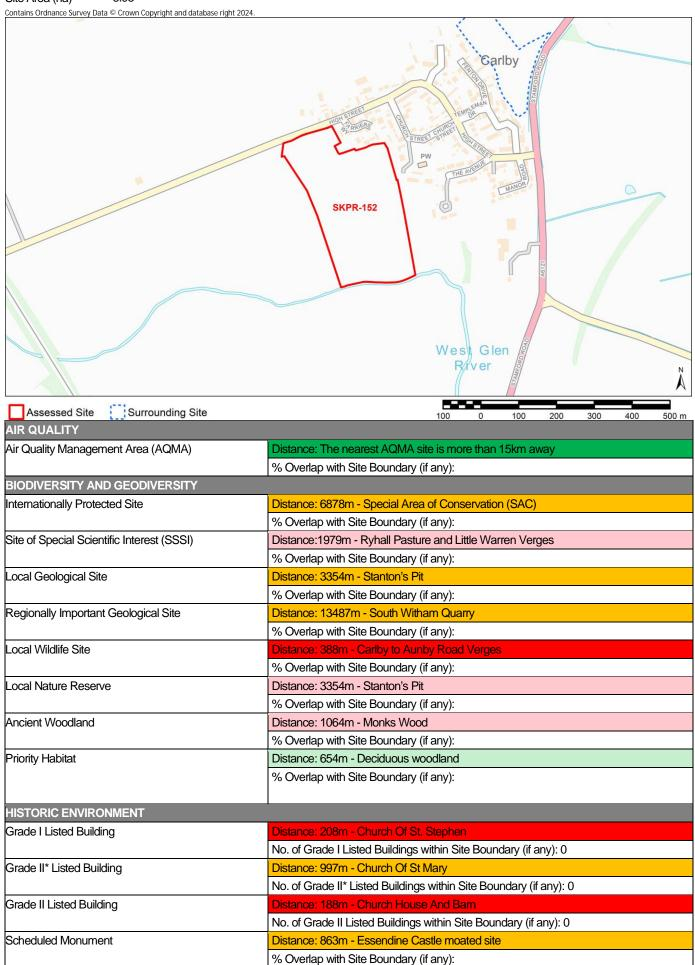
Notes:

* Distances from sites to constraints have been calculated from a single point at the centre of each site boundary

** % Overlaps and Point Counts have been generated using the full extent of the site boundary of each site

^{***} In cases where % Overlap is 0 this means the constraint is **adjacent** to the site. Sites with no overlaps will be left blank

Site Name Land off High Street, Carlby



Conservation Area	Distance: 2551m - Witham On The Hill Conservation Area
	% Overlap with Site Boundary (if any):
Registered Park and Garden	Distance: 3818m - Greatford Hall
	% Overlap with Site Boundary (if any):
LANDSCAPE	
Tree Preservation Order (TPO)	Distance: 206m - 221- Carlby
	No. of TPO's within Site Boundary (if any): 0
Flood Zone 2	Distance: 100
	% Overlap with Site Boundary (if any): 24
Flood Zone 3	Distance: 121
	% Overlap with Site Boundary (if any): 19
LAND, SOIL, AND WATER RESOURCES	
Agricultural Land Classification – Grade I	% Overlap with Site Boundary (if any): No Overlap with Grade 1 Agricultural Land
Agricultural Land Classification – Grade II	% Overlap with Site Boundary (if any): No Overlap with Grade 2 Agricultural Land
Agricultural Land Classification – Grade III	% Overlap with Site Boundary (if any): 100% - Overlap with Grade 3 Agricultural Land
Mineral Safeguarding Area	% Overlap with Site Boundary (if any): Limestone Mineral Safeguarding Area (100% Overlap)
Mineral Consultation Area	% Overlap with Site Boundary (if any):
River	Distance: 180m
	% Overlap with Site Boundary (if any): 4
Source Protection Zone	% Overlap with Site Boundary (if any): Direct overlap with Source Protection Zones 2/2c and/or 3
COMMUNITY WELLBEING	
Employment Site	Distance: 5653m - SKLP322
	% Overlap with Site Boundary (if any):
Primary Service - Shop	Distance: 3107m
	No. of Shops within Site Boundary (if any): 0
Primary Service – Primary School	Distance: 5761m
	No. of Primary Schools within Site Boundary (if any): 0
Primary Service – Secondary School/College	Distance: 5821m
	No. of Secondary Schools/Colleges within Site Boundary (if any): 0
Primary Service – Surgery	Distance: 6279m
	No. of Surgeries within Site Boundary (if any): 0
Town Centre	Distance: 6660m - Stamford Town Centre
	% Overlap with Site Boundary (if any):
Open Space	Distance: 191m - Parish Church
	% Overlap with Site Boundary (if any):
TRANSPORTATION	
Bus Route	Distance: 472m
Bus Stop	Distance: 489m
	No. of Bus Stops within Site Boundary (if any): 0
Train Station	Distance: 7376m
Train Station Public Right of Way (PROW)	Distance: 7376m No. of Train Stations within Site Boundary (if any): 0 Distance: 130m - FP South West of Carlby TF 01 SW

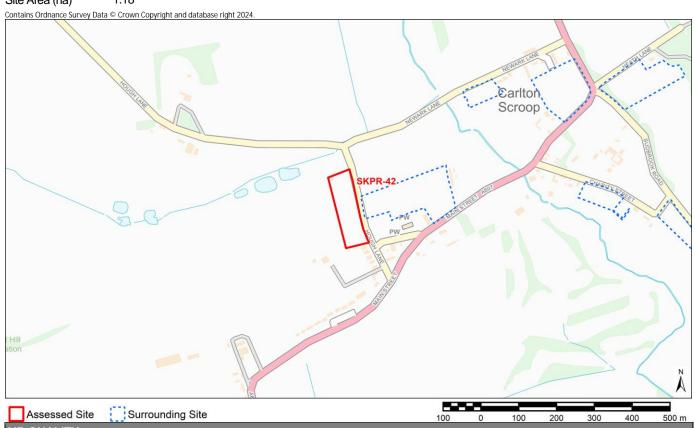
Notes:

* Distances from sites to constraints have been calculated from a single point at the centre of each site boundary

** % Overlaps and Point Counts have been generated using the full extent of the site boundary of each site

^{***} In cases where % Overlap is 0 this means the constraint is **adjacent** to the site. Sites with no overlaps will be left blank

Site Name Carlton Scroop Area B



	N N
Assessed Site Surrounding Site	100 0 100 200 300 400 500 m
AIR QUALITY	100 0 100 200 100 000 111
Air Quality Management Area (AQMA)	Distance: 9044m - South Kesteven District Council No 6
	% Overlap with Site Boundary (if any):
BIODIVERSITY AND GEODIVERSITY	
Internationally Protected Site	Distance: The nearest internationally protected site is more than 15km away
	% Overlap with Site Boundary (if any):
Site of Special Scientific Interest (SSSI)	Distance:2762m - Honington Camp
	% Overlap with Site Boundary (if any):
Local Geological Site	Distance: 2514m - Sudbrook Sand and Gravel Pit
	% Overlap with Site Boundary (if any):
Regionally Important Geological Site	Distance:
	% Overlap with Site Boundary (if any):
Local Wildlife Site	Distance: 2068m - Frieston Ironstone Lakes
	% Overlap with Site Boundary (if any):
Local Nature Reserve	Distance: 12350m - Mareham Pastures
	% Overlap with Site Boundary (if any):
Ancient Woodland	Distance: 2638m - Minnetts Wood
	% Overlap with Site Boundary (if any):
Priority Habitat	Distance: 476m - Deciduous woodland
	% Overlap with Site Boundary (if any):
HISTORIC ENVIRONMENT	
Grade I Listed Building	Distance: 164m - Church Of St Nicholas
	No. of Grade I Listed Buildings within Site Boundary (if any): 0
Grade II* Listed Building	Distance: 1233m - Parish Church Of St Nicholas
	No. of Grade II* Listed Buildings within Site Boundary (if any): 0
Grade II Listed Building	Distance: 256m - The Old Rectory
	No. of Grade II Listed Buildings within Site Boundary (if any): 0
Scheduled Monument	Distance: 672m - Iron Age settlement
	% Overlap with Site Boundary (if any):

Conservation Area	Distance: 2213m - Hough-On-The-Hill Conservation Area
	% Overlap with Site Boundary (if any):
Registered Park and Garden	Distance: 3319m - Caythorpe Court
	% Overlap with Site Boundary (if any):
LANDSCAPE	
Tree Preservation Order (TPO)	Distance: 98m - 197- Carlton Scroop
	No. of TPO's within Site Boundary (if any): 0
Flood Zone 2	Distance: 286
	% Overlap with Site Boundary (if any):
Flood Zone 3	Distance: 306
	% Overlap with Site Boundary (if any):
LAND, SOIL, AND WATER RESOURCES	
Agricultural Land Classification – Grade I	% Overlap with Site Boundary (if any): No Overlap with Grade 1 Agricultural Land
Agricultural Land Classification – Grade II	% Overlap with Site Boundary (if any): No Overlap with Grade 2 Agricultural Land
Agricultural Land Classification – Grade III	% Overlap with Site Boundary (if any): 100% - Overlap with Grade 3 Agricultural Land
Mineral Safeguarding Area	% Overlap with Site Boundary (if any):
Mineral Consultation Area	% Overlap with Site Boundary (if any):
River	Distance: 3313m
	% Overlap with Site Boundary (if any):
Source Protection Zone	% Overlap with Site Boundary (if any): No overlap with Source Protection Zones
COMMUNITY WELLBEING	
Employment Site	Distance: 11521m - SKLP323
	% Overlap with Site Boundary (if any):
Primary Service - Shop	Distance: 3166m
	No. of Shops within Site Boundary (if any): 0
Primary Service – Primary School	Distance: 3194m
	No. of Primary Schools within Site Boundary (if any): 0
Primary Service – Secondary School/College	Distance: 8601m
, , ,	No. of Secondary Schools/Colleges within Site Boundary (if any): 0
Primary Service – Surgery	Distance: 3448m
	No. of Surgeries within Site Boundary (if any): 0
Town Centre	Distance: 9433m - Grantham Town Centre
	% Overlap with Site Boundary (if any):
Open Space	Distance: 120m - Parish Church
	% Overlap with Site Boundary (if any):
TRANSPORTATION	
Bus Route	Distance: 218m
Bus Stop	Distance: 193m
	No. of Bus Stops within Site Boundary (if any): 0
Train Station	Distance: 3870m
	No. of Train Stations within Site Boundary (if any): 0
	Distance: 99m - Carlton Scroop

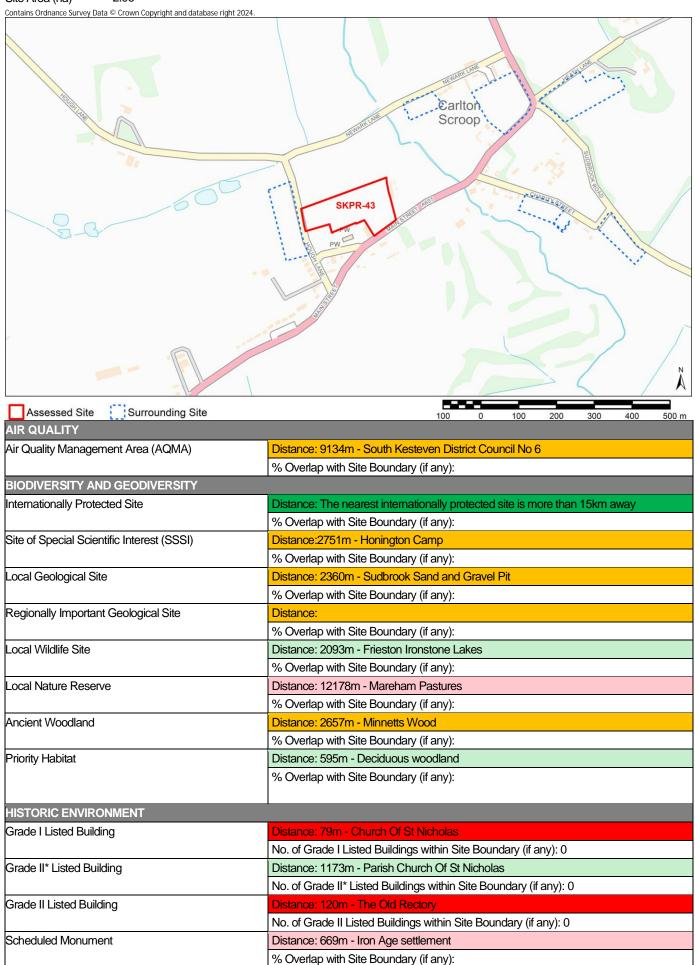
Notes:

* Distances from sites to constraints have been calculated from a single point at the centre of each site boundary

** % Overlaps and Point Counts have been generated using the full extent of the site boundary of each site

*** In cases where % Overlap is 0 this means the constraint is **adjacent** to the site. Sites with no overlaps will be left blank

Site Name Carlton Scroop Area C



Conservation Area	Distance: 2332m - Hough-On-The-Hill Conservation Area
	% Overlap with Site Boundary (if any):
Registered Park and Garden	Distance: 3230m - Caythorpe Court
	% Overlap with Site Boundary (if any):
LANDSCAPE	
Tree Preservation Order (TPO)	Distance: 130m - 197- Carlton Scroop
	No. of TPO's within Site Boundary (if any): 0
Flood Zone 2	Distance: 146
	% Overlap with Site Boundary (if any):
Flood Zone 3	Distance: 161
	% Overlap with Site Boundary (if any):
LAND, SOIL, AND WATER RESOURCES	
Agricultural Land Classification – Grade I	% Overlap with Site Boundary (if any): No Overlap with Grade 1 Agricultural Land
Agricultural Land Classification – Grade II	% Overlap with Site Boundary (if any): No Overlap with Grade 2 Agricultural Land
Agricultural Land Classification – Grade III	% Overlap with Site Boundary (if any): 100% - Overlap with Grade 3 Agricultural Land
Mineral Safeguarding Area	% Overlap with Site Boundary (if any):
Mineral Consultation Area	% Overlap with Site Boundary (if any):
River	Distance: 3467m
	% Overlap with Site Boundary (if any):
Source Protection Zone	% Overlap with Site Boundary (if any): No overlap with Source Protection Zones
COMMUNITY WELLBEING	
Employment Site	Distance: 11597m - SKLP323
	% Overlap with Site Boundary (if any):
Primary Service - Shop	Distance: 3181m
·	No. of Shops within Site Boundary (if any): 0
Primary Service – Primary School	Distance: 3210m
	No. of Primary Schools within Site Boundary (if any): 0
Primary Service – Secondary School/College	Distance: 8698m
	No. of Secondary Schools/Colleges within Site Boundary (if any): 0
Primary Service – Surgery	Distance: 3460m
	No. of Surgeries within Site Boundary (if any): 0
Town Centre	Distance: 9525m - Grantham Town Centre
	% Overlap with Site Boundary (if any):
Open Space	Distance: 37m - Parish Church
	% Overlap with Site Boundary (if any): 0
TRANSPORTATION	
Bus Route	Distance: 115m
Bus Stop	Distance: 136m
	No. of Bus Stops within Site Boundary (if any): 0
Train Station	Distance: 3706m
	No. of Train Stations within Site Boundary (if any): 0
Public Right of Way (PROW)	Distance: 106m - Carlton Scroop

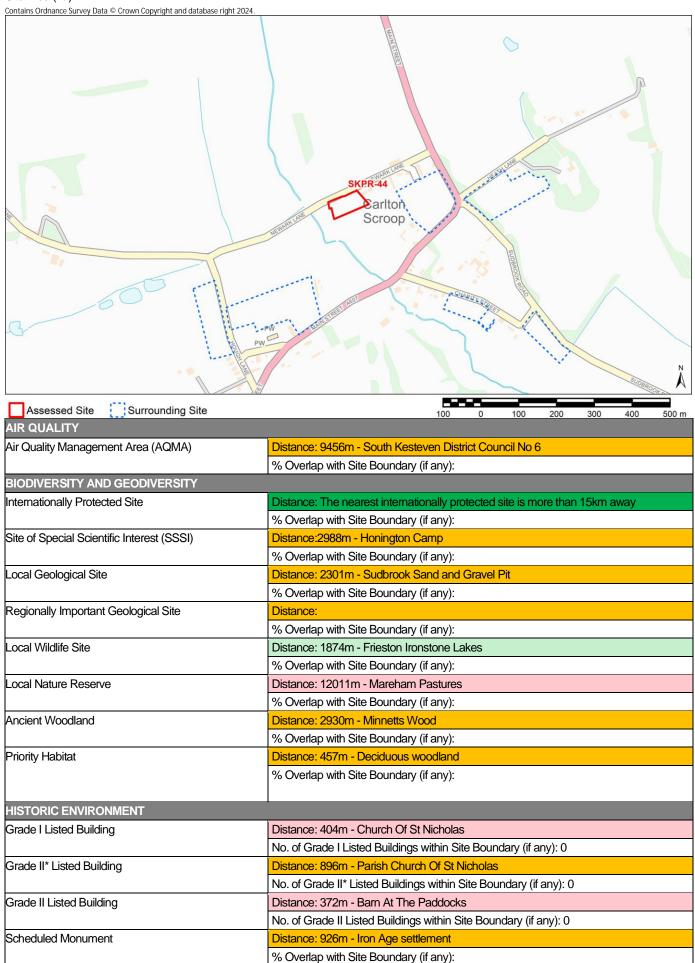
Notes:

* Distances from sites to constraints have been calculated from a single point at the centre of each site boundary

** % Overlaps and Point Counts have been generated using the full extent of the site boundary of each site

*** In cases where % Overlap is 0 this means the constraint is **adjacent** to the site. Sites with no overlaps will be left blank

Site Name Carlton Scroop Area D



Conservation Area	Distance: 2346m - Hough-On-The-Hill Conservation Area
	% Overlap with Site Boundary (if any):
Registered Park and Garden	Distance: 2914m - Caythorpe Court
	% Overlap with Site Boundary (if any):
LANDSCAPE	
Tree Preservation Order (TPO)	Distance: 394m - 120-Carlton Scroop (Heath Lane)
,	No. of TPO's within Site Boundary (if any): 0
Flood Zone 2	Distance: 78
	% Overlap with Site Boundary (if any):
Flood Zone 3	Distance: 81
	% Overlap with Site Boundary (if any):
LAND, SOIL, AND WATER RESOURCES	
Agricultural Land Classification – Grade I	% Overlap with Site Boundary (if any): No Overlap with Grade 1 Agricultural Land
Agricultural Land Classification – Grade II	% Overlap with Site Boundary (if any): No Overlap with Grade 2 Agricultural Land
Agricultural Land Classification – Grade III	% Overlap with Site Boundary (if any): 100% - Overlap with Grade 3 Agricultural Land
Mineral Safeguarding Area	% Overlap with Site Boundary (if any):
Mineral Consultation Area	% Overlap with Site Boundary (if any):
River	Distance: 3782m
	% Overlap with Site Boundary (if any):
Source Protection Zone	% Overlap with Site Boundary (if any): No overlap with Source Protection Zones
COMMUNITY WELLBEING	
Employment Site	Distance: 11910m - SKLP323
	% Overlap with Site Boundary (if any):
Primary Service - Shop	Distance: 2984m
	No. of Shops within Site Boundary (if any): 0
Primary Service – Primary School	Distance: 3013m
	No. of Primary Schools within Site Boundary (if any): 0
Primary Service – Secondary School/College	Distance: 9022m
	No. of Secondary Schools/Colleges within Site Boundary (if any): 0
Primary Service – Surgery	Distance: 3256m
	No. of Surgeries within Site Boundary (if any): 0
Town Centre	Distance: 9847m - Grantham Town Centre
	% Overlap with Site Boundary (if any):
Open Space	Distance: 358m - Parish Church
	% Overlap with Site Boundary (if any):
TRANSPORTATION	
Bus Route	Distance: 200m
Bus Stop	Distance: 257m
	No. of Bus Stops within Site Boundary (if any): 0
Train Station	Distance: 3592m
	No. of Train Stations within Site Boundary (if any): 0
Public Right of Way (PROW)	Distance: 43m - Carlton Scroop

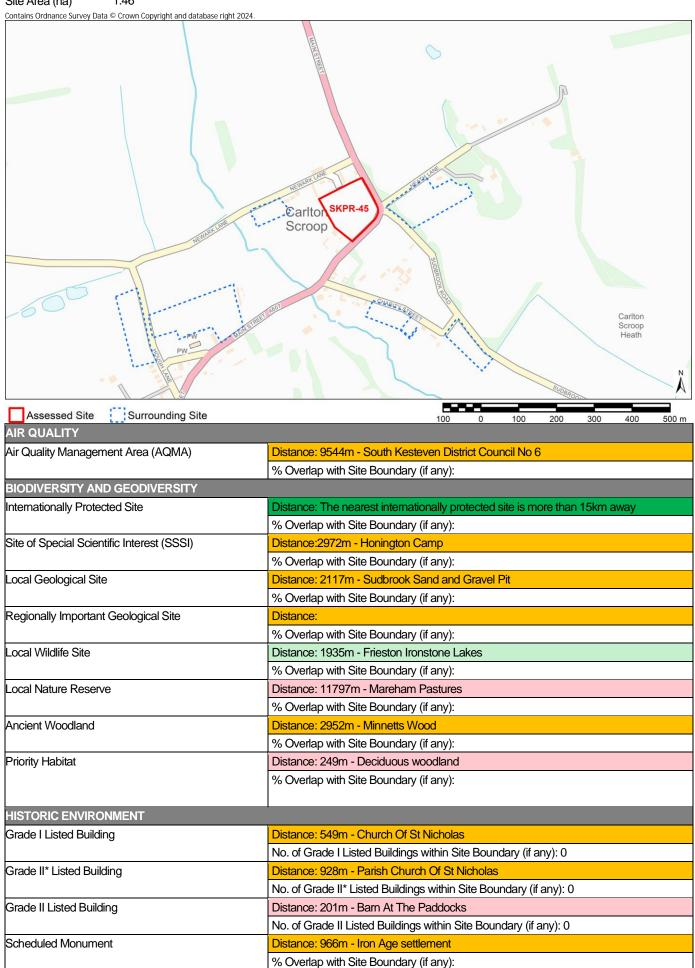
Notes:

* Distances from sites to constraints have been calculated from a single point at the centre of each site boundary

** % Overlaps and Point Counts have been generated using the full extent of the site boundary of each site

*** In cases where % Overlap is 0 this means the constraint is **adjacent** to the site. Sites with no overlaps will be left blank

Site Name Carlton Scroop Area E



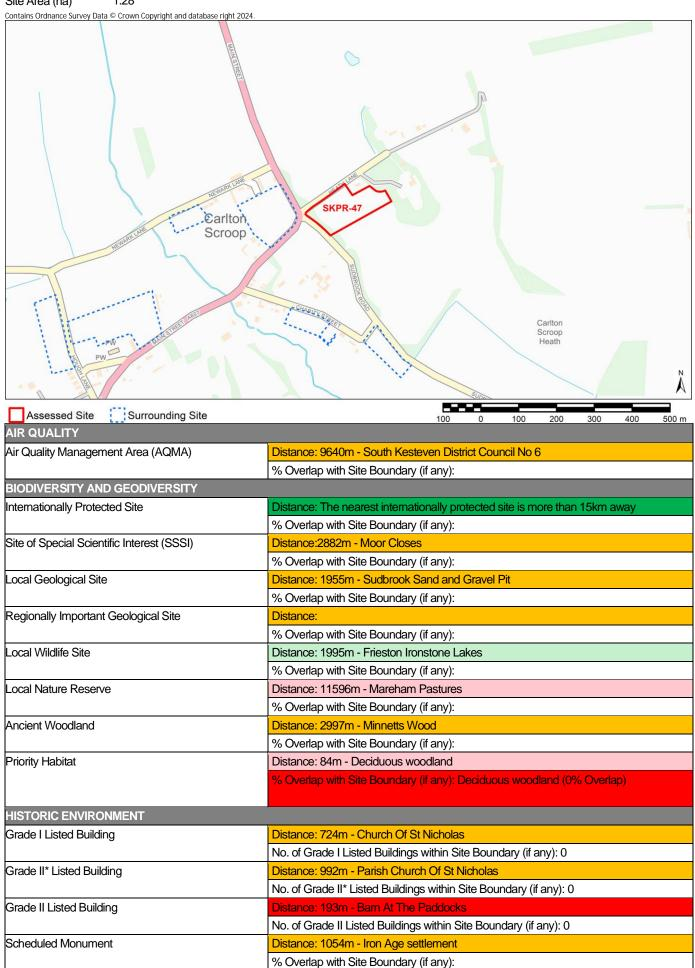
Distance: 2536m - Hough-On-The-Hill Conservation Area
% Overlap with Site Boundary (if any):
Distance: 2851m - Caythorpe Court
% Overlap with Site Boundary (if any):
Distance: 179m - 120-Carlton Scroop (Heath Lane)
No. of TPO's within Site Boundary (if any): 0
Distance: 232
% Overlap with Site Boundary (if any):
Distance: 235
% Overlap with Site Boundary (if any):
% Overlap with Site Boundary (if any): No Overlap with Grade 1 Agricultural Land
% Overlap with Site Boundary (if any): 70% - Overlap with Grade 2 Agricultural Land
% Overlap with Site Boundary (if any): 30% - Overlap with Grade 3 Agricultural Land
% Overlap with Site Boundary (if any): Limestone Mineral Safeguarding Area (21% Overlap)
% Overlap with Site Boundary (if any):
Distance: 3954m
% Overlap with Site Boundary (if any):
% Overlap with Site Boundary (if any): No overlap with Source Protection Zones
Distance: 11979m - SKLP323
% Overlap with Site Boundary (if any):
% Overlap with Site Boundary (if any): Distance: 3063m
Distance: 3063m
Distance: 3063m No. of Shops within Site Boundary (if any): 0 Distance: 3093m No. of Primary Schools within Site Boundary (if any): 0
Distance: 3063m No. of Shops within Site Boundary (if any): 0 Distance: 3093m
Distance: 3063m No. of Shops within Site Boundary (if any): 0 Distance: 3093m No. of Primary Schools within Site Boundary (if any): 0
Distance: 3063m No. of Shops within Site Boundary (if any): 0 Distance: 3093m No. of Primary Schools within Site Boundary (if any): 0 Distance: 9118m
Distance: 3063m No. of Shops within Site Boundary (if any): 0 Distance: 3093m No. of Primary Schools within Site Boundary (if any): 0 Distance: 9118m No. of Secondary Schools/Colleges within Site Boundary (if any): 0
Distance: 3063m No. of Shops within Site Boundary (if any): 0 Distance: 3093m No. of Primary Schools within Site Boundary (if any): 0 Distance: 9118m No. of Secondary Schools/Colleges within Site Boundary (if any): 0 Distance: 3329m
Distance: 3063m No. of Shops within Site Boundary (if any): 0 Distance: 3093m No. of Primary Schools within Site Boundary (if any): 0 Distance: 9118m No. of Secondary Schools/Colleges within Site Boundary (if any): 0 Distance: 3329m No. of Surgeries within Site Boundary (if any): 0
Distance: 3063m No. of Shops within Site Boundary (if any): 0 Distance: 3093m No. of Primary Schools within Site Boundary (if any): 0 Distance: 9118m No. of Secondary Schools/Colleges within Site Boundary (if any): 0 Distance: 3329m No. of Surgeries within Site Boundary (if any): 0 Distance: 9937m - Grantham Town Centre
Distance: 3063m No. of Shops within Site Boundary (if any): 0 Distance: 3093m No. of Primary Schools within Site Boundary (if any): 0 Distance: 9118m No. of Secondary Schools/Colleges within Site Boundary (if any): 0 Distance: 3329m No. of Surgeries within Site Boundary (if any): 0 Distance: 9937m - Grantham Town Centre % Overlap with Site Boundary (if any):
Distance: 3063m No. of Shops within Site Boundary (if any): 0 Distance: 3093m No. of Primary Schools within Site Boundary (if any): 0 Distance: 9118m No. of Secondary Schools/Colleges within Site Boundary (if any): 0 Distance: 3329m No. of Surgeries within Site Boundary (if any): 0 Distance: 9937m - Grantham Town Centre % Overlap with Site Boundary (if any): Distance: 507m - Parish Church % Overlap with Site Boundary (if any):
Distance: 3063m No. of Shops within Site Boundary (if any): 0 Distance: 3093m No. of Primary Schools within Site Boundary (if any): 0 Distance: 9118m No. of Secondary Schools/Colleges within Site Boundary (if any): 0 Distance: 3329m No. of Surgeries within Site Boundary (if any): 0 Distance: 9937m - Grantham Town Centre % Overlap with Site Boundary (if any): Distance: 507m - Parish Church % Overlap with Site Boundary (if any):
Distance: 3063m No. of Shops within Site Boundary (if any): 0 Distance: 3093m No. of Primary Schools within Site Boundary (if any): 0 Distance: 9118m No. of Secondary Schools/Colleges within Site Boundary (if any): 0 Distance: 3329m No. of Surgeries within Site Boundary (if any): 0 Distance: 9937m - Grantham Town Centre % Overlap with Site Boundary (if any): Distance: 507m - Parish Church % Overlap with Site Boundary (if any):
Distance: 3063m No. of Shops within Site Boundary (if any): 0 Distance: 3093m No. of Primary Schools within Site Boundary (if any): 0 Distance: 9118m No. of Secondary Schools/Colleges within Site Boundary (if any): 0 Distance: 3329m No. of Surgeries within Site Boundary (if any): 0 Distance: 9937m - Grantham Town Centre % Overlap with Site Boundary (if any): Distance: 507m - Parish Church % Overlap with Site Boundary (if any): Distance: 70m Distance: 117m No. of Bus Stops within Site Boundary (if any): 0
Distance: 3063m No. of Shops within Site Boundary (if any): 0 Distance: 3093m No. of Primary Schools within Site Boundary (if any): 0 Distance: 9118m No. of Secondary Schools/Colleges within Site Boundary (if any): 0 Distance: 3329m No. of Surgeries within Site Boundary (if any): 0 Distance: 9937m - Grantham Town Centre % Overlap with Site Boundary (if any): Distance: 507m - Parish Church % Overlap with Site Boundary (if any):
Distance: 3063m No. of Shops within Site Boundary (if any): 0 Distance: 3093m No. of Primary Schools within Site Boundary (if any): 0 Distance: 9118m No. of Secondary Schools/Colleges within Site Boundary (if any): 0 Distance: 3329m No. of Surgeries within Site Boundary (if any): 0 Distance: 9937m - Grantham Town Centre % Overlap with Site Boundary (if any): Distance: 507m - Parish Church % Overlap with Site Boundary (if any): Distance: 70m Distance: 117m No. of Bus Stops within Site Boundary (if any): 0

Notes:

* Distances from sites to constraints have been calculated from a single point at the centre of each site boundary ** % Overlaps and Point Counts have been generated using the full extent of the site boundary of each site

^{***} In cases where % Overlap is 0 this means the constraint is **adjacent** to the site. Sites with no overlaps will be left blank

Site Name Carlton Scroop Area F



Conservation Area	Distance: 2679m - Frieston Green Conservation Area
55	% Overlap with Site Boundary (if any):
Registered Park and Garden	Distance: 2795m - Caythorpe Court
	% Overlap with Site Boundary (if any):
LANDSCAPE	
Tree Preservation Order (TPO)	Distance: 25m - 120-Carlton Scroop (Heath Lane)
	No. of TPO's within Site Boundary (if any): 3
Flood Zone 2	Distance: 382
	% Overlap with Site Boundary (if any):
Flood Zone 3	Distance: 382
	% Overlap with Site Boundary (if any):
LAND, SOIL, AND WATER RESOURCES	
Agricultural Land Classification – Grade I	% Overlap with Site Boundary (if any): No Overlap with Grade 1 Agricultural Land
Agricultural Land Classification – Grade II	% Overlap with Site Boundary (if any): 100% - Overlap with Grade 2 Agricultural Land
Agricultural Land Classification – Grade III	% Overlap with Site Boundary (if any): No Overlap with Grade 3 Agricultural Land
Mineral Safeguarding Area	% Overlap with Site Boundary (if any): Limestone Mineral Safeguarding Area (100% Overlap)
Mineral Consultation Area	% Overlap with Site Boundary (if any):
River	Distance: 4126m
	% Overlap with Site Boundary (if any):
Source Protection Zone	% Overlap with Site Boundary (if any): No overlap with Source Protection Zones
COMMUNITY WELLBEING	
Employment Site	Distance: 12057m - SKLP323
	% Overlap with Site Boundary (if any):
Primary Service - Shop	Distance: 3140m
	No. of Shops within Site Boundary (if any): 0
Primary Service – Primary School	Distance: 3170m
	No. of Primary Schools within Site Boundary (if any): 0
Primary Service – Secondary School/College	Distance: 9222m
	No. of Secondary Schools/Colleges within Site Boundary (if any): 0
Primary Service – Surgery	Distance: 3399m
	No. of Surgeries within Site Boundary (if any): 0
Town Centre	Distance: 10035m - Grantham Town Centre
	% Overlap with Site Boundary (if any):
Open Space	Distance: 686m - Parish Church
	% Overlap with Site Boundary (if any):
TRANSPORTATION	
Bus Route	Distance: 124m
Bus Stop	Distance: 218m
T : 0: ::	No. of Bus Stops within Site Boundary (if any): 0
Train Station	Distance: 3201m
D. I.E. Di. I.A. (MA. (DDC))	No. of Train Stations within Site Boundary (if any): 0
Public Right of Way (PROW)	Distance: 304m - Carlton Scroop

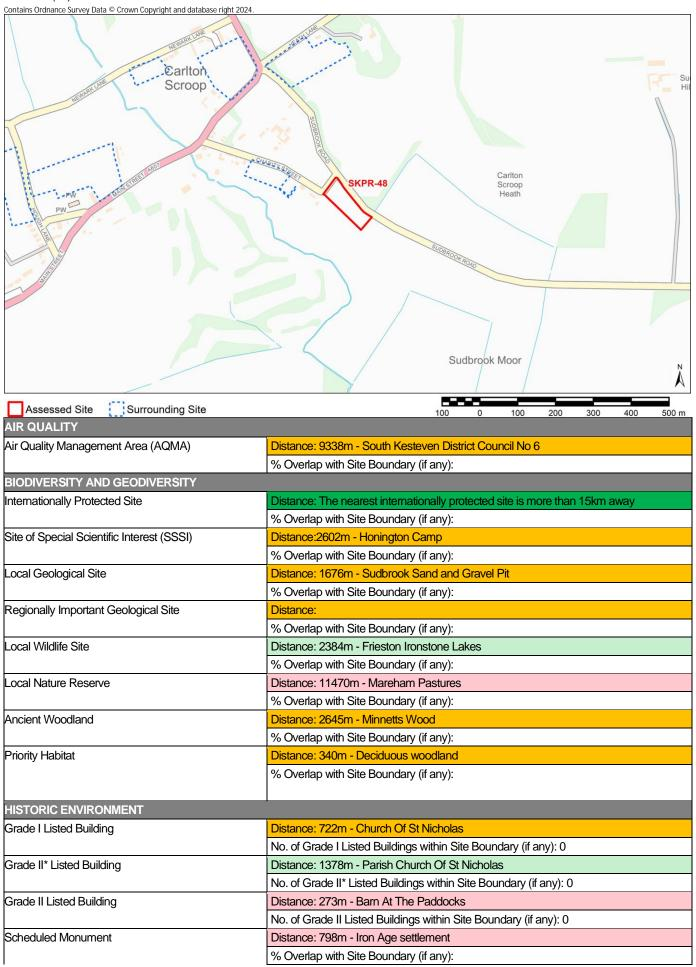
Notes:

* Distances from sites to constraints have been calculated from a single point at the centre of each site boundary

** % Overlaps and Point Counts have been generated using the full extent of the site boundary of each site

^{***} In cases where % Overlap is 0 this means the constraint is **adjacent** to the site. Sites with no overlaps will be left blank

Site Name Carlton Scroop Area G



Conservation Area	Distance: 2974m - Hough-On-The-Hill Conservation Area
5574451174164	% Overlap with Site Boundary (if any):
Registered Park and Garden	Distance: 3158m - Caythorpe Court
	% Overlap with Site Boundary (if any):
LANDSCAPE	
Tree Preservation Order (TPO)	Distance: 225m - 120-Carlton Scroop (Heath Lane)
	No. of TPO's within Site Boundary (if any): 0
Flood Zone 2	Distance: 147
	% Overlap with Site Boundary (if any):
Flood Zone 3	Distance: 149
	% Overlap with Site Boundary (if any):
LAND, SOIL, AND WATER RESOURCES	
Agricultural Land Classification – Grade I	% Overlap with Site Boundary (if any): No Overlap with Grade 1 Agricultural Land
Agricultural Land Classification – Grade II	% Overlap with Site Boundary (if any): 100% - Overlap with Grade 2 Agricultural Land
Agricultural Land Classification – Grade III	% Overlap with Site Boundary (if any): No Overlap with Grade 3 Agricultural Land
Mineral Safeguarding Area	% Overlap with Site Boundary (if any): Limestone Mineral Safeguarding Area (100% Overlap)
Mineral Consultation Area	% Overlap with Site Boundary (if any):
River	Distance: 3997m
	% Overlap with Site Boundary (if any):
Source Protection Zone	% Overlap with Site Boundary (if any): No overlap with Source Protection Zones
COMMUNITY WELLBEING	
Employment Site	Distance: 11730m - SKLP323
	% Overlap with Site Boundary (if any):
Primary Service - Shop	Distance: 3126m
	No. of Shops within Site Boundary (if any): 0
Primary Service – Primary School	Distance: 3196m
	No. of Primary Schools within Site Boundary (if any): 0
Primary Service – Secondary School/College	Distance: 8930m
	No. of Secondary Schools/Colleges within Site Boundary (if any): 0
Primary Service – Surgery	Distance: 3265m
	No. of Surgeries within Site Boundary (if any): 0
Town Centre	Distance: 9734m - Grantham Town Centre
	% Overlap with Site Boundary (if any):
Open Space	Distance: 682m - Parish Church
	% Overlap with Site Boundary (if any):
TRANSPORTATION	
Bus Route	Distance: 404m
Bus Stop	Distance: 564m
T . O	No. of Bus Stops within Site Boundary (if any): 0
Train Station	Distance: 2999m
D. I.E. Di. I.A. (NA. (DDC))	No. of Train Stations within Site Boundary (if any): 0
Public Right of Way (PROW)	Distance: 420m - Carlton Scroop

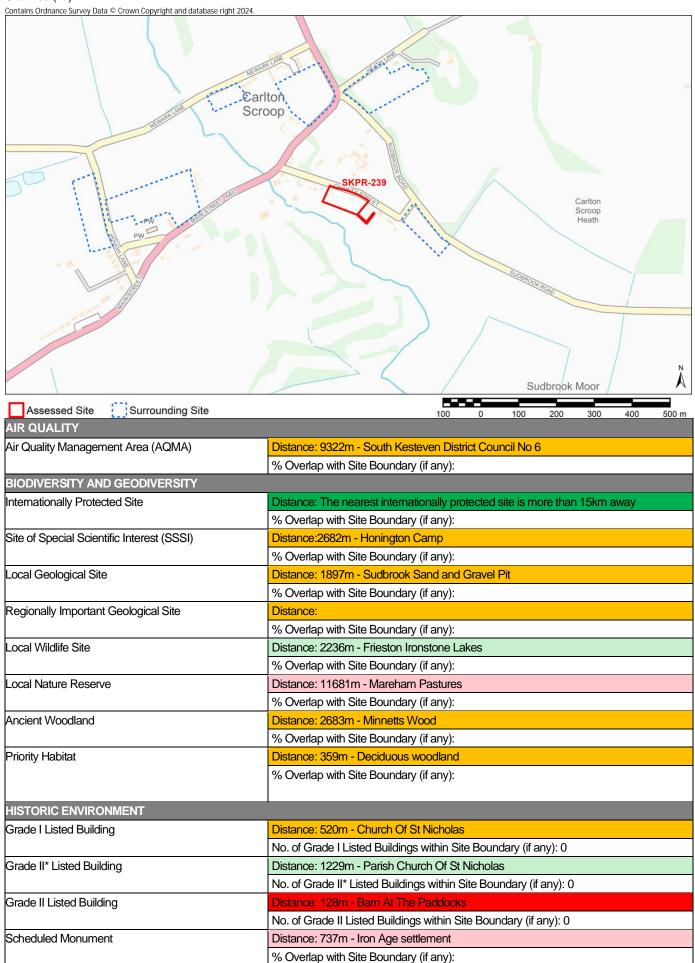
Notes:

* Distances from sites to constraints have been calculated from a single point at the centre of each site boundary

** % Overlaps and Point Counts have been generated using the full extent of the site boundary of each site

^{***} In cases where % Overlap is 0 this means the constraint is **adjacent** to the site. Sites with no overlaps will be left blank

Site Name Land South of Charity Street



Conservation Area	Distance: 2754m - Hough-On-The-Hill Conservation Area
	% Overlap with Site Boundary (if any):
Registered Park and Garden	Distance: 3110m - Caythorpe Court
	% Overlap with Site Boundary (if any):
LANDSCAPE	
Tree Preservation Order (TPO)	Distance: 314m - 120-Carlton Scroop (Heath Lane)
	No. of TPO's within Site Boundary (if any): 0
Flood Zone 2	Distance: 66
	% Overlap with Site Boundary (if any):
Flood Zone 3	Distance: 66
	% Overlap with Site Boundary (if any):
LAND, SOIL, AND WATER RESOURCES	
Agricultural Land Classification – Grade I	% Overlap with Site Boundary (if any): No Overlap with Grade 1 Agricultural Land
Agricultural Land Classification – Grade II	% Overlap with Site Boundary (if any): 16% - Overlap with Grade 2 Agricultural Land
Agricultural Land Classification – Grade III	% Overlap with Site Boundary (if any): 84% - Overlap with Grade 3 Agricultural Land
Mineral Safeguarding Area	% Overlap with Site Boundary (if any): Limestone Mineral Safeguarding Area (9% Overlap)
Mineral Consultation Area	% Overlap with Site Boundary (if any):
River	Distance: 3865m
	% Overlap with Site Boundary (if any):
Source Protection Zone	% Overlap with Site Boundary (if any): No overlap with Source Protection Zones
COMMUNITY WELLBEING	
Employment Site	Distance: 11738m - SKLP323
	% Overlap with Site Boundary (if any):
Primary Service - Shop	Distance: 3347m
	No. of Shops within Site Boundary (if any): 0
Primary Service – Primary School	Distance: 3392m
	No. of Primary Schools within Site Boundary (if any): 0
Primary Service – Secondary School/College	Distance: 8905m
	No. of Secondary Schools/Colleges within Site Boundary (if any): 0
Primary Service – Surgery	Distance: 3486m
	No. of Surgeries within Site Boundary (if any): 0
Town Centre	Distance: 9717m - Grantham Town Centre
	% Overlap with Site Boundary (if any):
Open Space	Distance: 483m - Parish Church
	% Overlap with Site Boundary (if any):
TRANSPORTATION	
Bus Route	Distance: 213m
Bus Stop	Distance: 411m
	No. of Bus Stops within Site Boundary (if any): 0
Train Station	Distance: 3218m
	No. of Train Stations within Site Boundary (if any): 0
Public Right of Way (PROW)	Distance: 206m - Carlton Scroop
-	

Notes:

* Distances from sites to constraints have been calculated from a single point at the centre of each site boundary ** % Overlaps and Point Counts have been generated using the full extent of the site boundary of each site

^{***} In cases where % Overlap is 0 this means the constraint is **adjacent** to the site. Sites with no overlaps will be left blank

Site Name Land west of Hollywell Road



Assessed Site	100 0 100 200 300 400 500 m
AIR QUALITY	100 0 100 200 000 400 000 111
Air Quality Management Area (AQMA)	Distance: The nearest AQMA site is more than 15km away
	% Overlap with Site Boundary (if any):
BIODIVERSITY AND GEODIVERSITY	
Internationally Protected Site	Distance: 4887m - Special Area of Conservation (SAC)
	% Overlap with Site Boundary (if any):
Site of Special Scientific Interest (SSSI)	Distance:300m - Castle Bytham Quarry
	% Overlap with Site Boundary (if any):
Local Geological Site	Distance: 771m - Thunderbolt Quarry, Castle Bytham
	% Overlap with Site Boundary (if any):
Regionally Important Geological Site	Distance: 7032m - South Witham Quarry
	% Overlap with Site Boundary (if any):
Local Wildlife Site	Distance: 65m - Castle Bytham Road Verges
	% Overlap with Site Boundary (if any): 0
Local Nature Reserve	Distance: 4116m - Stanton's Pit
	% Overlap with Site Boundary (if any):
Ancient Woodland	Distance: 1280m - Lawn Wood
	% Overlap with Site Boundary (if any):
Priority Habitat	Distance: 83m - No main habitat but additional habitats present
	% Overlap with Site Boundary (if any):
HISTORIC ENVIRONMENT	
Grade I Listed Building	Distance: 799m - Church Of St James
	No. of Grade I Listed Buildings within Site Boundary (if any): 0
Grade II* Listed Building	Distance: 770m - The Priory
	No. of Grade II* Listed Buildings within Site Boundary (if any): 0
Grade II Listed Building	Distance: 782m - Barn At The Priory
	No. of Grade II Listed Buildings within Site Boundary (if any): 0
Scheduled Monument	Distance: 559m - Castle Bytham Castle, associated town defences and ponds
	% Overlap with Site Boundary (if any):

Conservation Area	Distance: 539m - Castle Bytham Conservation Area
OGISCIVATION AIGA	% Overlap with Site Boundary (if any):
Registered Park and Garden	Distance: 1337m - Holywell Hall Park
Togiciorou r aint aira Caraon	% Overlap with Site Boundary (if any):
LANDSCAPE	70 Cronap marono Boardady (irany).
Tree Preservation Order (TPO)	Distance: 141m - 233- Castle Bytham Rectory
	No. of TPO's within Site Boundary (if any): 0
	7 77
Flood Zone 2	Distance: 487
	% Overlap with Site Boundary (if any):
Flood Zone 3	Distance: 488
	% Overlap with Site Boundary (if any):
LAND, SOIL, AND WATER RESOURCES	
Agricultural Land Classification – Grade I	% Overlap with Site Boundary (if any): No Overlap with Grade 1 Agricultural Land
Agricultural Land Classification – Grade II	% Overlap with Site Boundary (if any): No Overlap with Grade 2 Agricultural Land
Agricultural Land Classification – Grade III	% Overlap with Site Boundary (if any): 100% - Overlap with Grade 3 Agricultural Land
Mineral Safeguarding Area	% Overlap with Site Boundary (if any): Limestone Mineral Safeguarding Area (100% Overlap)
Mineral Consultation Area	% Overlap with Site Boundary (if any): 100
Diver	Distances F27m
River	Distance: 527m
Course Distortion Zone	% Overlap with Site Boundary (if any):
Source Protection Zone	% Overlap with Site Boundary (if any): Direct overlap with Source Protection Zones 2/2c and/or 3
COMMUNITY WELLBEING	
Employment Site	Distance: 9319m - SKLP236
	% Overlap with Site Boundary (if any):
Primary Service - Shop	Distance: 373m
	No. of Shops within Site Boundary (if any): 0
Primary Service – Primary School	Distance: 2494m
	No. of Primary Schools within Site Boundary (if any): 0
Primary Service – Secondary School/College	Distance: 7047m
	No. of Secondary Schools/Colleges within Site Boundary (if any): 0
Primary Service – Surgery	Distance: 955m
	No. of Surgeries within Site Boundary (if any): 0
Town Centre	Distance: 10365m - Bourne Town Centre
	% Overlap with Site Boundary (if any):
Open Space	Distance: 61m
TD ANCROPTATION	% Overlap with Site Boundary (if any): 0
TRANSPORTATION Bus Route	Distance: 69m
Bus Stop	Distance: 207m
- Dag 0.0p	No. of Bus Stops within Site Boundary (if any): 0
Train Station	Distance: 11604m
Train Gaugi	No. of Train Stations within Site Boundary (if any): 0
Public Right of Way (PROW)	Distance: 411m - From Centre of Caslte Bytham South
p dono ragnitor vvay (r 1304)	Distance. +1 IIII - I Totti Gentie di Gasile Dytham South

Notes:

* Distances from sites to constraints have been calculated from a single point at the centre of each site boundary

** % Overlaps and Point Counts have been generated using the full extent of the site boundary of each site

^{***} In cases where % Overlap is 0 this means the constraint is **adjacent** to the site. Sites with no overlaps will be left blank

Site Name Land off Station Road, Castle Bytham



Assessed Site	100 0 100 200 300 400 500 m
AIR QUALITY	
Air Quality Management Area (AQMA)	Distance: The nearest AQMA site is more than 15km away
	% Overlap with Site Boundary (if any):
BIODIVERSITY AND GEODIVERSITY	
Internationally Protected Site	Distance: 4699m - Special Area of Conservation (SAC)
	% Overlap with Site Boundary (if any):
Site of Special Scientific Interest (SSSI)	Distance:260m - Castle Bytham Quarry
	% Overlap with Site Boundary (if any):
Local Geological Site	Distance: 532m - Thunderbolt Quarry, Castle Bytham
	% Overlap with Site Boundary (if any):
Regionally Important Geological Site	Distance: 6727m - South Witham Quarry
	% Overlap with Site Boundary (if any):
Local Wildlife Site	Distance: 134m - Castle Bytham Earthworks
	% Overlap with Site Boundary (if any):
Local Nature Reserve	Distance: 4447m - Stanton's Pit
	% Overlap with Site Boundary (if any):
Ancient Woodland	Distance: 700m - Lawn Wood
	% Overlap with Site Boundary (if any):
Priority Habitat	Distance: 134m - Good quality semi-improved grassland
	% Overlap with Site Boundary (if any): Good quality semi-improved grassland (0% Overlap)
HISTORIC ENVIRONMENT	
Grade I Listed Building	Distance: 190m - Church Of St James
	No. of Grade I Listed Buildings within Site Boundary (if any): 0
Grade II* Listed Building	Distance: 172m - The Priory
	No. of Grade II* Listed Buildings within Site Boundary (if any): 0
Grade II Listed Building	Distance: 154m - Barn At The Priory
	No. of Grade II Listed Buildings within Site Boundary (if any): 0
Scheduled Monument	Distance: 9m - Castle Bytham Castle, associated town defences and ponds
	% Overlap with Site Boundary (if any): 18

Conservation Area	Distance: 11m - Castle Bytham Conservation Area
	% Overlap with Site Boundary (if any): 57
Registered Park and Garden	Distance: 2053m - Holywell Hall Park
	% Overlap with Site Boundary (if any):
LANDSCAPE	
Tree Preservation Order (TPO)	Distance: 215m - TPO-390
	No. of TPO's within Site Boundary (if any): 0
Flood Zone 2	Distance: 55
	% Overlap with Site Boundary (if any): 13
Flood Zone 3	Distance: 78
	% Overlap with Site Boundary (if any): 6
LAND, SOIL, AND WATER RESOURCES	
Agricultural Land Classification – Grade I	% Overlap with Site Boundary (if any): No Overlap with Grade 1 Agricultural Land
Agricultural Land Classification – Grade II	% Overlap with Site Boundary (if any): No Overlap with Grade 2 Agricultural Land
Agricultural Land Classification – Grade III	% Overlap with Site Boundary (if any): 100% - Overlap with Grade 3 Agricultural Land
Mineral Safeguarding Area	% Overlap with Site Boundary (if any): Limestone Mineral Safeguarding Area (100% Overlap)
Mineral Consultation Area	% Overlap with Site Boundary (if any):
River	Distance: 75m
	% Overlap with Site Boundary (if any): 12
Source Protection Zone	% Overlap with Site Boundary (if any): Direct overlap with Source Protection Zones 2/2c and/or 3
COMMUNITY WELLBEING	
Employment Site	Distance: 9398m - SKLP236
	% Overlap with Site Boundary (if any):
Primary Service - Shop	Distance: 355m
	No. of Shops within Site Boundary (if any): 0
Primary Service – Primary School	Distance: 2388m
	No. of Primary Schools within Site Boundary (if any): 0
Primary Service – Secondary School/College	Distance: 6391m
	No. of Secondary Schools/Colleges within Site Boundary (if any): 0
Primary Service – Surgery	Distance: 315m
	No. of Surgeries within Site Boundary (if any): 0
F	Distance: 10424m - Bourne Town Centre
Town Centre	Distance. 1042-4111- Bounte Town Centre
Town Centre	% Overlap with Site Boundary (if any):
Open Space	
Open Space	% Overlap with Site Boundary (if any):
	% Overlap with Site Boundary (if any): Distance: 157m - Castle Bytham Parish Church % Overlap with Site Boundary (if any):
Open Space TRANSPORTATION Bus Route	% Overlap with Site Boundary (if any): Distance: 157m - Castle Bytham Parish Church % Overlap with Site Boundary (if any): Distance: 102m
Open Space TRANSPORTATION	% Overlap with Site Boundary (if any): Distance: 157m - Castle Bytham Parish Church % Overlap with Site Boundary (if any): Distance: 102m Distance: 192m
Open Space TRANSPORTATION Bus Route Bus Stop	% Overlap with Site Boundary (if any): Distance: 157m - Castle Bytham Parish Church % Overlap with Site Boundary (if any): Distance: 102m Distance: 192m No. of Bus Stops within Site Boundary (if any): 0
Open Space TRANSPORTATION Bus Route	% Overlap with Site Boundary (if any): Distance: 157m - Castle Bytham Parish Church % Overlap with Site Boundary (if any): Distance: 102m Distance: 192m No. of Bus Stops within Site Boundary (if any): 0 Distance: 12327m
Open Space TRANSPORTATION Bus Route Bus Stop	% Overlap with Site Boundary (if any): Distance: 157m - Castle Bytham Parish Church % Overlap with Site Boundary (if any): Distance: 102m Distance: 192m No. of Bus Stops within Site Boundary (if any): 0

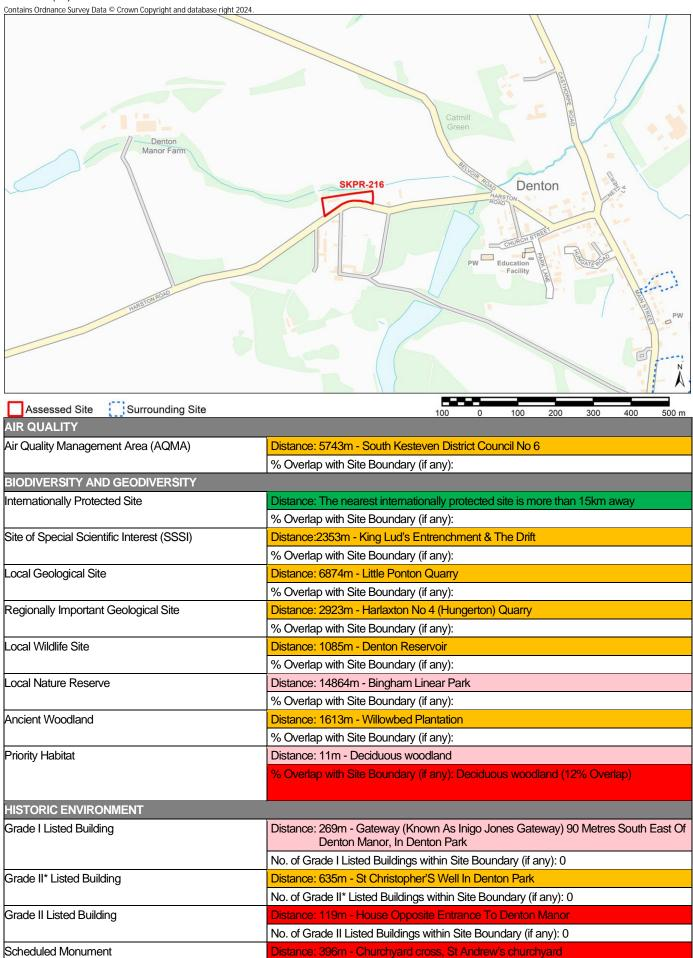
Notes:

* Distances from sites to constraints have been calculated from a single point at the centre of each site boundary

** % Overlaps and Point Counts have been generated using the full extent of the site boundary of each site

^{***} In cases where % Overlap is 0 this means the constraint is **adjacent** to the site. Sites with no overlaps will be left blank

Site Name The Sawmill, Denton



	% Overlap with Site Boundary (if any):
Conservation Area	Distance: 358m - Denton Conservation Area
	% Overlap with Site Boundary (if any):
Registered Park and Garden	Distance: 1839m - Belvoir Castle
registered Fairk and Garden	% Overlap with Site Boundary (if any):
LANDSCAPE	70 Overlap with one boundary (if any).
Tree Preservation Order (TPO)	Distance: 1553m - 58-Harlaxton
Tree reservation Graci (11 G)	No. of TPO's within Site Boundary (if any): 0
	140. Of 11 O 5 Will lift Oile Bourladily (if dirty). O
Flood Zone 2	Distance: 2506
. 1000 =0110 =	% Overlap with Site Boundary (if any):
Flood Zone 3	Distance: 2506
1 1000 20110 0	% Overlap with Site Boundary (if any):
LAND, SOIL, AND WATER RESOURCES	70 Cronap with Gio Boardary (il arry).
Agricultural Land Classification – Grade I	% Overlap with Site Boundary (if any): No Overlap with Grade 1 Agricultural Land
Agricultural Land Classification – Grade II	% Overlap with Site Boundary (if any): No Overlap with Grade 2 Agricultural Land
Agricultural Land Classification – Grade III	% Overlap with Site Boundary (if any): 100% - Overlap with Grade 3 Agricultural Land
Mineral Safeguarding Area	% Overlap with Site Boundary (if any):
Mineral Consultation Area	% Overlap with Site Boundary (if any): 100
ivilileral Consultation Area	% Overlap with Site Boundary (II any). 100
River	Distance: 1625m
	% Overlap with Site Boundary (if any):
Source Protection Zone	% Overlap with Site Boundary (if any): No overlap with Source Protection Zones
COMMUNITY WELLBEING	
Employment Site	Distance: 4330m - SKLP323
	% Overlap with Site Boundary (if any):
Primary Service - Shop	Distance: 2287m
	No. of Shops within Site Boundary (if any): 0
Primary Service – Primary School	Distance: 507m
	No. of Primary Schools within Site Boundary (if any): 0
Primary Service – Secondary School/College	Distance: 4555m
	No. of Secondary Schools/Colleges within Site Boundary (if any): 0
Primary Service – Surgery	Distance: 2434m
	No. of Surgeries within Site Boundary (if any): 0
Town Centre	Distance: 5762m - Grantham Town Centre
	% Overlap with Site Boundary (if any):
Open Space	Distance: 353m - Parish Church
Span Space	% Overlap with Site Boundary (if any):
TRANSPORTATION	
Bus Route	Distance: 24m
Bus Stop	Distance: 727m
- - -	No. of Bus Stops within Site Boundary (if any): 0
Train Station	Distance: 5780m
	No. of Train Stations within Site Boundary (if any): 0
Public Right of Way (PROW)	Distance: 343m - North of Denton
JJ ()	

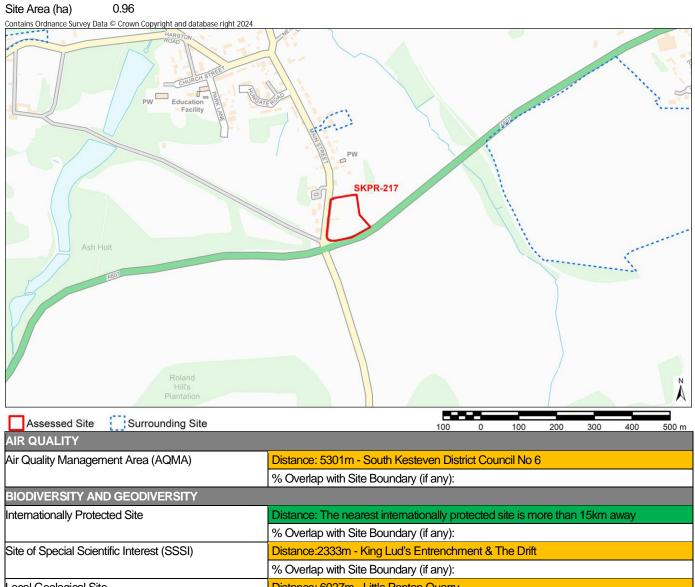
Notes:

* Distances from sites to constraints have been calculated from a single point at the centre of each site boundary

** % Overlaps and Point Counts have been generated using the full extent of the site boundary of each site

^{***} In cases where % Overlap is 0 this means the constraint is **adjacent** to the site. Sites with no overlaps will be left blank

Site Name Land Opposite Pendle, Denton



Air Quality Management Area (AQMA)	Distance: 5301m - South Kesteven District Council No 6				
	% Overlap with Site Boundary (if any):				
BIODIVERSITY AND GEODIVERSITY					
Internationally Protected Site	Distance: The nearest internationally protected site is more than 15km away				
	% Overlap with Site Boundary (if any):				
Site of Special Scientific Interest (SSSI)	Distance:2333m - King Lud's Entrenchment & The Drift				
	% Overlap with Site Boundary (if any):				
Local Geological Site	Distance: 6027m - Little Ponton Quarry				
	% Overlap with Site Boundary (if any):				
Regionally Important Geological Site	Distance: 1998m - Harlaxton No 4 (Hungerton) Quarry				
	% Overlap with Site Boundary (if any):				
Local Wildlife Site	Distance: 1119m - Denton Reservoir				
	% Overlap with Site Boundary (if any):				
Local Nature Reserve	Distance: The nearest LNR is more than 15km away				
	% Overlap with Site Boundary (if any):				
Ancient Woodland	Distance: 1213m - Willowbed Plantation				
	% Overlap with Site Boundary (if any):				
Priority Habitat	Distance: 82m - Deciduous woodland				
	% Overlap with Site Boundary (if any):				
HISTORIC ENVIRONMENT					
Grade I Listed Building	Distance: 582m - Church Of St Andrew				
	No. of Grade I Listed Buildings within Site Boundary (if any): 0				
Grade II* Listed Building	Distance: 88m - Garden Gateway To Agents House				
	No. of Grade II* Listed Buildings within Site Boundary (if any): 0				
Grade II Listed Building	Distance: 74m - The Laurels				
	No. of Grade II Listed Buildings within Site Boundary (if any): 0				
Scheduled Monument	Distance: 545m - Denton village cross				

% Overlap with Site Boundary (if any):

Conservation Area	Distance: 0m - Denton Conservation Area				
	% Overlap with Site Boundary (if any): 88				
Registered Park and Garden	Distance: 1528m - Harlaxton Manor				
	% Overlap with Site Boundary (if any):				
LANDSCAPE	70 Cronap IIIII Cho Douriday (ii diry).				
Tree Preservation Order (TPO)	Distance: 808m - 58-Harlaxton				
,	No. of TPO's within Site Boundary (if any): 0				
Flood Zone 2	Distance: 2904				
	% Overlap with Site Boundary (if any):				
Flood Zone 3	Distance: 3174				
	% Overlap with Site Boundary (if any):				
LAND, SOIL, AND WATER RESOURCES					
Agricultural Land Classification – Grade I	% Overlap with Site Boundary (if any): No Overlap with Grade 1 Agricultural Land				
Agricultural Land Classification – Grade II	% Overlap with Site Boundary (if any): No Overlap with Grade 2 Agricultural Land				
Agricultural Land Classification – Grade III	% Overlap with Site Boundary (if any): 100% - Overlap with Grade 3 Agricultural Land				
Mineral Safeguarding Area	% Overlap with Site Boundary (if any):				
Mineral Consultation Area	% Overlap with Site Boundary (if any): 0				
River	Distance: 1779m				
	% Overlap with Site Boundary (if any):				
Source Protection Zone	% Overlap with Site Boundary (if any): No overlap with Source Protection Zones				
COMMUNITY WELLBEING					
Employment Site	D				
Linkoyine ir oire	Distance: 3573m - SKLP323				
Employment one	% Overlap with Site Boundary (if any):				
Primary Service - Shop					
	% Overlap with Site Boundary (if any):				
	% Overlap with Site Boundary (if any): Distance: 1522m				
Primary Service - Shop	% Overlap with Site Boundary (if any): Distance: 1522m No. of Shops within Site Boundary (if any): 0				
Primary Service - Shop	% Overlap with Site Boundary (if any): Distance: 1522m No. of Shops within Site Boundary (if any): 0 Distance: 499m				
Primary Service - Shop Primary Service - Primary School	% Overlap with Site Boundary (if any): Distance: 1522m No. of Shops within Site Boundary (if any): 0 Distance: 499m No. of Primary Schools within Site Boundary (if any): 0				
Primary Service - Shop Primary Service - Primary School	% Overlap with Site Boundary (if any): Distance: 1522m No. of Shops within Site Boundary (if any): 0 Distance: 499m No. of Primary Schools within Site Boundary (if any): 0 Distance: 3984m				
Primary Service - Shop Primary Service - Primary School Primary Service - Secondary School/College	% Overlap with Site Boundary (if any): Distance: 1522m No. of Shops within Site Boundary (if any): 0 Distance: 499m No. of Primary Schools within Site Boundary (if any): 0 Distance: 3984m No. of Secondary Schools/Colleges within Site Boundary (if any): 0				
Primary Service - Shop Primary Service - Primary School Primary Service - Secondary School/College	% Overlap with Site Boundary (if any): Distance: 1522m No. of Shops within Site Boundary (if any): 0 Distance: 499m No. of Primary Schools within Site Boundary (if any): 0 Distance: 3984m No. of Secondary Schools/Colleges within Site Boundary (if any): 0 Distance: 1555m				
Primary Service - Shop Primary Service - Primary School Primary Service - Secondary School/College Primary Service - Surgery	% Overlap with Site Boundary (if any): Distance: 1522m No. of Shops within Site Boundary (if any): 0 Distance: 499m No. of Primary Schools within Site Boundary (if any): 0 Distance: 3984m No. of Secondary Schools/Colleges within Site Boundary (if any): 0 Distance: 1555m No. of Surgeries within Site Boundary (if any): 0				
Primary Service - Shop Primary Service - Primary School Primary Service - Secondary School/College Primary Service - Surgery	% Overlap with Site Boundary (if any): Distance: 1522m No. of Shops within Site Boundary (if any): 0 Distance: 499m No. of Primary Schools within Site Boundary (if any): 0 Distance: 3984m No. of Secondary Schools/Colleges within Site Boundary (if any): 0 Distance: 1555m No. of Surgeries within Site Boundary (if any): 0 Distance: 5316m - Grantham Town Centre				
Primary Service - Shop Primary Service - Primary School Primary Service - Secondary School/College Primary Service - Surgery Town Centre	% Overlap with Site Boundary (if any): Distance: 1522m No. of Shops within Site Boundary (if any): 0 Distance: 499m No. of Primary Schools within Site Boundary (if any): 0 Distance: 3984m No. of Secondary Schools/Colleges within Site Boundary (if any): 0 Distance: 1555m No. of Surgeries within Site Boundary (if any): 0 Distance: 5316m - Grantham Town Centre % Overlap with Site Boundary (if any):				
Primary Service - Shop Primary Service - Primary School Primary Service - Secondary School/College Primary Service - Surgery Town Centre	% Overlap with Site Boundary (if any): Distance: 1522m No. of Shops within Site Boundary (if any): 0 Distance: 499m No. of Primary Schools within Site Boundary (if any): 0 Distance: 3984m No. of Secondary Schools/Colleges within Site Boundary (if any): 0 Distance: 1555m No. of Surgeries within Site Boundary (if any): 0 Distance: 5316m - Grantham Town Centre % Overlap with Site Boundary (if any): Distance: 331m - Hungate Road				
Primary Service - Shop Primary Service - Primary School Primary Service - Secondary School/College Primary Service - Surgery Town Centre Open Space	% Overlap with Site Boundary (if any): Distance: 1522m No. of Shops within Site Boundary (if any): 0 Distance: 499m No. of Primary Schools within Site Boundary (if any): 0 Distance: 3984m No. of Secondary Schools/Colleges within Site Boundary (if any): 0 Distance: 1555m No. of Surgeries within Site Boundary (if any): 0 Distance: 5316m - Grantham Town Centre % Overlap with Site Boundary (if any): Distance: 331m - Hungate Road				
Primary Service - Shop Primary Service - Primary School Primary Service - Secondary School/College Primary Service - Surgery Town Centre Open Space TRANSPORTATION	% Overlap with Site Boundary (if any): Distance: 1522m No. of Shops within Site Boundary (if any): 0 Distance: 499m No. of Primary Schools within Site Boundary (if any): 0 Distance: 3984m No. of Secondary Schools/Colleges within Site Boundary (if any): 0 Distance: 1555m No. of Surgeries within Site Boundary (if any): 0 Distance: 5316m - Grantham Town Centre % Overlap with Site Boundary (if any): Distance: 331m - Hungate Road % Overlap with Site Boundary (if any):				
Primary Service - Shop Primary Service - Primary School Primary Service - Secondary School/College Primary Service - Surgery Town Centre Open Space TRANSPORTATION Bus Route	% Overlap with Site Boundary (if any): Distance: 1522m No. of Shops within Site Boundary (if any): 0 Distance: 499m No. of Primary Schools within Site Boundary (if any): 0 Distance: 3984m No. of Secondary Schools/Colleges within Site Boundary (if any): 0 Distance: 1555m No. of Surgeries within Site Boundary (if any): 0 Distance: 5316m - Grantham Town Centre % Overlap with Site Boundary (if any): Distance: 331m - Hungate Road % Overlap with Site Boundary (if any):				
Primary Service - Shop Primary Service - Primary School Primary Service - Secondary School/College Primary Service - Surgery Town Centre Open Space TRANSPORTATION Bus Route	% Overlap with Site Boundary (if any): Distance: 1522m No. of Shops within Site Boundary (if any): 0 Distance: 499m No. of Primary Schools within Site Boundary (if any): 0 Distance: 3984m No. of Secondary Schools/Colleges within Site Boundary (if any): 0 Distance: 1555m No. of Surgeries within Site Boundary (if any): 0 Distance: 5316m - Grantham Town Centre % Overlap with Site Boundary (if any): Distance: 331m - Hungate Road % Overlap with Site Boundary (if any): Distance: 45m Distance: 45m Distance: 89m				
Primary Service - Shop Primary Service - Primary School Primary Service - Secondary School/College Primary Service - Surgery Town Centre Open Space TRANSPORTATION Bus Route Bus Stop	% Overlap with Site Boundary (if any): Distance: 1522m No. of Shops within Site Boundary (if any): 0 Distance: 499m No. of Primary Schools within Site Boundary (if any): 0 Distance: 3984m No. of Secondary Schools/Colleges within Site Boundary (if any): 0 Distance: 1555m No. of Surgeries within Site Boundary (if any): 0 Distance: 5316m - Grantham Town Centre % Overlap with Site Boundary (if any): Distance: 331m - Hungate Road % Overlap with Site Boundary (if any): Distance: 45m Distance: 89m No. of Bus Stops within Site Boundary (if any): 0				

Notes:

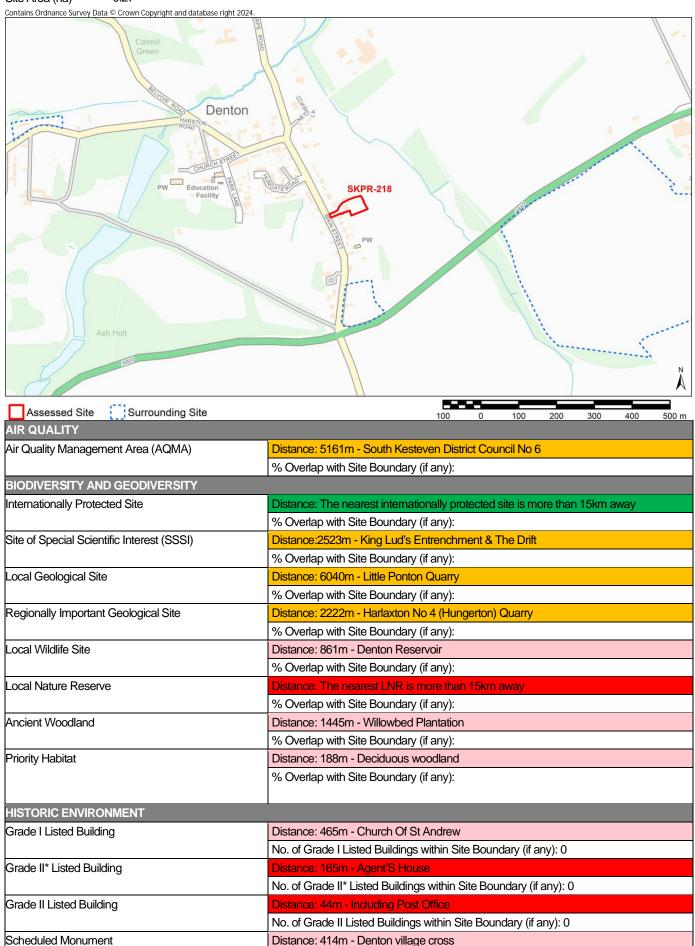
* Distances from sites to constraints have been calculated from a single point at the centre of each site boundary

** % Overlaps and Point Counts have been generated using the full extent of the site boundary of each site

*** In cases where % Overlap is 0 this means the constraint is **adjacent** to the site. Sites with no overlaps will be left blank

Site Name The Works Site, Main Street, Denton

Site Area (ha) 0.27



% Overlap with Site Boundary (if any):

Conservation Area	Distance: 0m - Denton Conservation Area				
	% Overlap with Site Boundary (if any): 95				
Registered Park and Garden	Distance: 1555m - Harlaxton Manor				
	% Overlap with Site Boundary (if any):				
LANDSCAPE					
Tree Preservation Order (TPO)	Distance: 733m - 58-Harlaxton				
	No. of TPO's within Site Boundary (if any): 0				
Flood Zone 2	Distance: 3146				
	% Overlap with Site Boundary (if any):				
Flood Zone 3	Distance: 3213				
	% Overlap with Site Boundary (if any):				
LAND, SOIL, AND WATER RESOURCES					
Agricultural Land Classification – Grade I	% Overlap with Site Boundary (if any): No Overlap with Grade 1 Agricultural Land				
Agricultural Land Classification – Grade II	% Overlap with Site Boundary (if any): No Overlap with Grade 2 Agricultural Land				
Agricultural Land Classification – Grade III	% Overlap with Site Boundary (if any): 100% - Overlap with Grade 3 Agricultural Land				
Mineral Safeguarding Area	% Overlap with Site Boundary (if any):				
Mineral Consultation Area	% Overlap with Site Boundary (if any): 2				
River	Distance: 1551m				
	% Overlap with Site Boundary (if any):				
Source Protection Zone	% Overlap with Site Boundary (if any): No overlap with Source Protection Zones				
COMMUNITY WELLBEING					
Employment Site	Distance: 3536m - SKLP323				
	% Overlap with Site Boundary (if any):				
Primary Service - Shop	Distance: 1475m				
	No. of Shops within Site Boundary (if any): 0				
Primary Service – Primary School	Distance: 357m				
	No. of Primary Schools within Site Boundary (if any): 0				
Primary Service – Secondary School/College	Distance: 3877m				
	No. of Secondary Schools/Colleges within Site Boundary (if any): 0				
Primary Service – Surgery	Distance: 1578m				
	No. of Surgeries within Site Boundary (if any): 0				
Town Centre	Distance: 5176m - Grantham Town Centre				
	% Overlap with Site Boundary (if any):				
Open Space	Distance: 165m - Hungate Road				
. ,	% Overlap with Site Boundary (if any):				
TRANSPORTATION					
Bus Route	Distance: 75m				
Bus Stop	Distance: 146m				
·	No. of Bus Stops within Site Boundary (if any): 0				
Train Station	Distance: 5154m				
	No. of Train Stations within Site Boundary (if any): 0				
Public Right of Way (PROW)	Distance: 23m - SW of Denton				
J J ()					

Notes:

* Distances from sites to constraints have been calculated from a single point at the centre of each site boundary

** % Overlaps and Point Counts have been generated using the full extent of the site boundary of each site

*** In cases where % Overlap is 0 this means the constraint is **adjacent** to the site. Sites with no overlaps will be left blank

Site Name Land at Spinney Farm, Dowsby



Assessed Site	100 0 100 200 300 400 500 m
AIR QUALITY	
Air Quality Management Area (AQMA)	Distance: The nearest AQMA site is more than 15km away
	% Overlap with Site Boundary (if any):
BIODIVERSITY AND GEODIVERSITY	
Internationally Protected Site	Distance: 12001m - Special Area of Conservation (SAC)
	% Overlap with Site Boundary (if any):
Site of Special Scientific Interest (SSSI)	Distance:3786m - Dunsby Wood
	% Overlap with Site Boundary (if any):
Local Geological Site	Distance: 12994m - Ropsley Quarry
	% Overlap with Site Boundary (if any):
Regionally Important Geological Site	Distance: 14892m - Tomling Hole
	% Overlap with Site Boundary (if any):
Local Wildlife Site	Distance: 1442m - Fen Road Drain
	% Overlap with Site Boundary (if any):
Local Nature Reserve	Distance: 14382m - Stanton's Pit
	% Overlap with Site Boundary (if any):
Ancient Woodland	Distance: 3786m - Dunsby Wood
	% Overlap with Site Boundary (if any):
Priority Habitat	Distance: 283m - Deciduous woodland
	% Overlap with Site Boundary (if any):
HISTORIC ENVIRONMENT	
Grade I Listed Building	Distance: 2271m - Church Of St Andrew
	No. of Grade I Listed Buildings within Site Boundary (if any): 0
Grade II* Listed Building	Distance: 144m - Church Of St. Andrew
	No. of Grade II* Listed Buildings within Site Boundary (if any): 0
Grade II Listed Building	Distance: 66m - Spinney Farmhouse
-	No. of Grade II Listed Buildings within Site Boundary (if any): 0
Scheduled Monument	Distance: 2208m - Rippingale village cross
	% Overlap with Site Boundary (if any):

Conservation Area	Distance: 2417m - Dunsby Conservation Area				
	% Overlap with Site Boundary (if any):				
Registered Park and Garden	Distance: 9004m - Grimsthorpe Castle				
	% Overlap with Site Boundary (if any):				
LANDSCAPE					
Tree Preservation Order (TPO)	Distance: 56m - 180- Dowsby				
	No. of TPO's within Site Boundary (if any): 0				
Flood Zone 2	Distance: 616				
	% Overlap with Site Boundary (if any):				
Flood Zone 3	Distance: 1074				
	% Overlap with Site Boundary (if any):				
LAND, SOIL, AND WATER RESOURCES					
Agricultural Land Classification – Grade I	% Overlap with Site Boundary (if any): No Overlap with Grade 1 Agricultural Land				
Agricultural Land Classification – Grade II	% Overlap with Site Boundary (if any): 100% - Overlap with Grade 2 Agricultural Land				
Agricultural Land Classification – Grade III	% Overlap with Site Boundary (if any): No Overlap with Grade 3 Agricultural Land				
Mineral Safeguarding Area	% Overlap with Site Boundary (if any):				
Mineral Consultation Area	% Overlap with Site Boundary (if any):				
River	Distance: 1075m				
	% Overlap with Site Boundary (if any):				
Source Protection Zone	% Overlap with Site Boundary (if any): Direct overlap with Source Protection Zones 2/2c and/or 3				
COMMUNITY WELLBEING					
Employment Site	Distance: 8873m - SKLP277				
	% Overlap with Site Boundary (if any):				
Primary Service - Shop	Distance: 4580m				
	No. of Shops within Site Boundary (if any): 0				
Primary Service – Primary School	Distance: 2534m				
	No. of Primary Schools within Site Boundary (if any): 0				
Primary Service – Secondary School/College	Distance: 8708m				
	No. of Secondary Schools/Colleges within Site Boundary (if any): 0				
Primary Service – Surgery	Distance: 4831m				
	No. of Surgeries within Site Boundary (if any): 0				
Town Centre	Distance: 9067m - Bourne Town Centre				
	% Overlap with Site Boundary (if any):				
Open Space	Distance: 95m - Dowsby Parish Church				
	% Overlap with Site Boundary (if any):				
TRANSPORTATION					
Bus Route	Distance: 91m				
Bus Stop	Distance: 88m				
	No. of Bus Stops within Site Boundary (if any): 0				
Train Station	Distance: 14516m				
	No. of Train Stations within Site Boundary (if any): 0				
Public Right of Way (PROW)	Distance: 296m - Legal Event Order LCC 14.08.07				

Notes:

* Distances from sites to constraints have been calculated from a single point at the centre of each site boundary

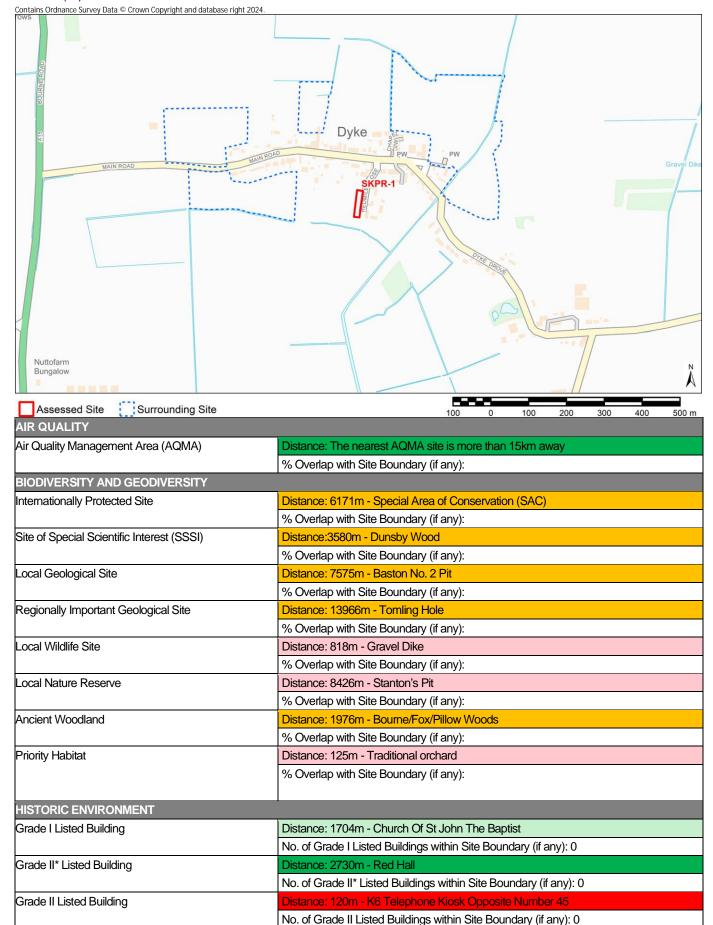
** % Overlaps and Point Counts have been generated using the full extent of the site boundary of each site

*** In cases where % Overlap is 0 this means the constraint is **adjacent** to the site. Sites with no overlaps will be left blank

Site Name Land Rear of Comile Bank - Parallel To Redmile Close

Site Area (ha) 0.1

Scheduled Monument



Distance: 125m - Car Dyke, S of Dyke % Overlap with Site Boundary (if any):

Conservation Area	Distance: 1441m - Morton Conservation Area
	% Overlap with Site Boundary (if any):
Registered Park and Garden	Distance: 5472m - Grimsthorpe Castle
	% Overlap with Site Boundary (if any):
LANDSCAPE	
Tree Preservation Order (TPO)	Distance: 201m - 185- Dyke
	No. of TPO's within Site Boundary (if any): 0
Flood Zone 2	Distance: 64
	% Overlap with Site Boundary (if any):
Flood Zone 3	Distance: 64
	% Overlap with Site Boundary (if any):
LAND, SOIL, AND WATER RESOURCES	
Agricultural Land Classification – Grade I	% Overlap with Site Boundary (if any): No Overlap with Grade 1 Agricultural Land
Agricultural Land Classification – Grade II	% Overlap with Site Boundary (if any): No Overlap with Grade 2 Agricultural Land
Agricultural Land Classification – Grade III	% Overlap with Site Boundary (if any): 100% - Overlap with Grade 3 Agricultural Land
Mineral Safeguarding Area	% Overlap with Site Boundary (if any):
Mineral Consultation Area	% Overlap with Site Boundary (if any):
River	Distance: 128m
	% Overlap with Site Boundary (if any):
Source Protection Zone	% Overlap with Site Boundary (if any): Direct overlap with Source Protection Zones 2/2c and/or 3
COMMUNITY WELLBEING	
Employment Site	Distance: 1965m - SKLP277
	% Overlap with Site Boundary (if any):
Primary Service - Shop	Distance: 1847m
	No. of Shops within Site Boundary (if any): 0
Primary Service – Primary School	Distance: 1603m
	No. of Primary Schools within Site Boundary (if any): 0
Primary Service – Secondary School/College	Distance: 1672m
	No. of Secondary Schools/Colleges within Site Boundary (if any): 0
Primary Service – Surgery	Distance: 1688m
	No. of Surgeries within Site Boundary (if any): 0
Town Centre	Distance: 2082m - Bourne Town Centre
	% Overlap with Site Boundary (if any):
Open Space	Distance: 177m
	% Overlap with Site Boundary (if any):
TRANSPORTATION	
Bus Route	Distance: 863m
Bus Stop	Distance: 839m
·	No. of Bus Stops within Site Boundary (if any): 0
Train Station	Distance: 13943m
	No. of Train Stations within Site Boundary (if any): 0
Public Right of Way (PROW)	Distance: 103m - Fp south of Dyke/North end of fp claimed LCC MMO confirmed 26.03

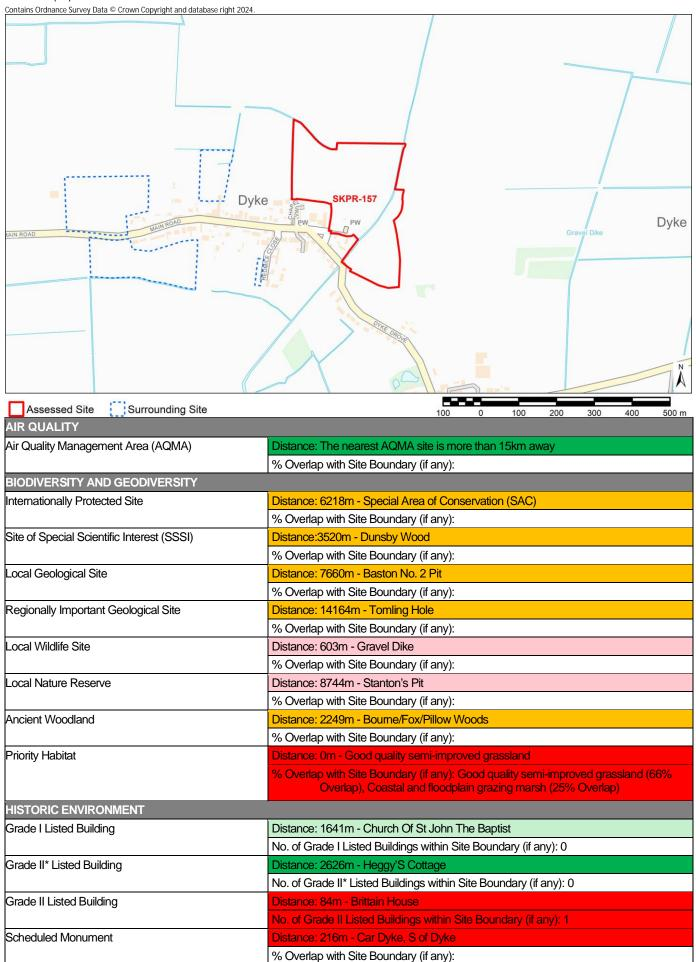
Notes:

* Distances from sites to constraints have been calculated from a single point at the centre of each site boundary

** % Overlaps and Point Counts have been generated using the full extent of the site boundary of each site

*** In cases where % Overlap is 0 this means the constraint is **adjacent** to the site. Sites with no overlaps will be left blank

Site Name Land North-East of Dyke Village



	Tr
LANDSCAPE Tree Preservation Order (TPO)	Distance: 91m - 185- Dyke
Tree rieservation order (11 0)	No. of TPO's within Site Boundary (if any): 1
	110. Of 11 O G Willin Glo Dourbary (in driy).
Flood Zone 2	Distance: 59
	% Overlap with Site Boundary (if any): 35
Flood Zone 3	Distance: 59
	% Overlap with Site Boundary (if any): 33
LAND, SOIL, AND WATER RESOURCES	70 Cronop mar one Doublessif (i. carry), co
Agricultural Land Classification – Grade I	% Overlap with Site Boundary (if any): No Overlap with Grade 1 Agricultural Land
Agricultural Land Classification – Grade II	% Overlap with Site Boundary (if any): 30% - Overlap with Grade 2 Agricultural Land
Agricultural Land Classification – Grade III	% Overlap with Site Boundary (if any): 70% - Overlap with Grade 3 Agricultural Land
Mineral Safeguarding Area	% Overlap with Site Boundary (if any):
Mineral Consultation Area	% Overlap with Site Boundary (if any):
River	Distance: 61m
	% Overlap with Site Boundary (if any): 16
Source Protection Zone	% Overlap with Site Boundary (if any): Direct overlap with Source Protection Zones 2/20 and/or 3
COMMUNITY WELLBEING	
Employment Site	Distance: 2108m - SKLP277
	% Overlap with Site Boundary (if any):
Primary Service - Shop	Distance: 1832m
	No. of Shops within Site Boundary (if any): 0
Primary Service – Primary School	Distance: 1508m
	No. of Primary Schools within Site Boundary (if any): 0
	D: 4 4000
Primary Service – Secondary School/College	Distance: 1926m
Primary Service – Secondary School/College	No. of Secondary Schools/Colleges within Site Boundary (if any): 0
, , ,	
Primary Service – Secondary School/College Primary Service – Surgery	No. of Secondary Schools/Colleges within Site Boundary (if any): 0
, , ,	No. of Secondary Schools/Colleges within Site Boundary (if any): 0 Distance: 1982m
Primary Service – Surgery	No. of Secondary Schools/Colleges within Site Boundary (if any): 0 Distance: 1982m No. of Surgeries within Site Boundary (if any): 0
Primary Service – Surgery	No. of Secondary Schools/Colleges within Site Boundary (if any): 0 Distance: 1982m No. of Surgeries within Site Boundary (if any): 0 Distance: 2364m - Bourne Town Centre
Primary Service – Surgery Town Centre	No. of Secondary Schools/Colleges within Site Boundary (if any): 0 Distance: 1982m No. of Surgeries within Site Boundary (if any): 0 Distance: 2364m - Bourne Town Centre % Overlap with Site Boundary (if any):
Primary Service – Surgery Town Centre	No. of Secondary Schools/Colleges within Site Boundary (if any): 0 Distance: 1982m No. of Surgeries within Site Boundary (if any): 0 Distance: 2364m - Bourne Town Centre % Overlap with Site Boundary (if any): Distance: 118m
Primary Service – Surgery Town Centre Open Space	No. of Secondary Schools/Colleges within Site Boundary (if any): 0 Distance: 1982m No. of Surgeries within Site Boundary (if any): 0 Distance: 2364m - Bourne Town Centre % Overlap with Site Boundary (if any): Distance: 118m
Primary Service – Surgery Town Centre Open Space TRANSPORTATION	No. of Secondary Schools/Colleges within Site Boundary (if any): 0 Distance: 1982m No. of Surgeries within Site Boundary (if any): 0 Distance: 2364m - Bourne Town Centre % Overlap with Site Boundary (if any): Distance: 118m % Overlap with Site Boundary (if any): 0
Primary Service – Surgery Town Centre Open Space TRANSPORTATION Bus Route	No. of Secondary Schools/Colleges within Site Boundary (if any): 0 Distance: 1982m No. of Surgeries within Site Boundary (if any): 0 Distance: 2364m - Bourne Town Centre % Overlap with Site Boundary (if any): Distance: 118m % Overlap with Site Boundary (if any): 0 Distance: 1106m
Primary Service – Surgery Town Centre Open Space TRANSPORTATION Bus Route	No. of Secondary Schools/Colleges within Site Boundary (if any): 0 Distance: 1982m No. of Surgeries within Site Boundary (if any): 0 Distance: 2364m - Bourne Town Centre % Overlap with Site Boundary (if any): Distance: 118m % Overlap with Site Boundary (if any): 0 Distance: 1106m Distance: 1096m
Primary Service – Surgery Town Centre Open Space TRANSPORTATION Bus Route Bus Stop	No. of Secondary Schools/Colleges within Site Boundary (if any): 0 Distance: 1982m No. of Surgeries within Site Boundary (if any): 0 Distance: 2364m - Bourne Town Centre % Overlap with Site Boundary (if any): Distance: 118m % Overlap with Site Boundary (if any): 0 Distance: 1106m Distance: 1096m No. of Bus Stops within Site Boundary (if any): 0

Notes:

* Distances from sites to constraints have been calculated from a single point at the centre of each site boundary

** % Overlaps and Point Counts have been generated using the full extent of the site boundary of each site

*** In cases where % Overlap is 0 this means the constraint is **adjacent** to the site. Sites with no overlaps will be left blank

Site Name Land North-West of Stubbs Close, Dyke, Bourne, PE10 0AE



Assessed Site Surrounding Site	100 0 100 200 300 400 500 m
AIR QUALITY	
Air Quality Management Area (AQMA)	Distance: The nearest AQMA site is more than 15km away
	% Overlap with Site Boundary (if any):
BIODIVERSITY AND GEODIVERSITY	
Internationally Protected Site	Distance: 6530m - Special Area of Conservation (SAC)
	% Overlap with Site Boundary (if any):
Site of Special Scientific Interest (SSSI)	Distance:3259m - Dunsby Wood
	% Overlap with Site Boundary (if any):
Local Geological Site	Distance: 7909m - Baston No. 2 Pit
	% Overlap with Site Boundary (if any):
Regionally Important Geological Site	Distance: 13525m - Tomling Hole
	% Overlap with Site Boundary (if any):
Local Wildlife Site	Distance: 1244m - Gravel Dike
	% Overlap with Site Boundary (if any):
Local Nature Reserve	Distance: 8229m - Stanton's Pit
	% Overlap with Site Boundary (if any):
Ancient Woodland	Distance: 1595m - Bourne/Fox/Pillow Woods
	% Overlap with Site Boundary (if any):
Priority Habitat	Distance: 179m - Traditional orchard
	% Overlap with Site Boundary (if any):
HISTORIC ENVIRONMENT	
Grade I Listed Building	Distance: 1424m - Church Of St John The Baptist
	No. of Grade I Listed Buildings within Site Boundary (if any): 0
Grade II* Listed Building	Distance: 2642m - Heggy'S Cottage
	No. of Grade II* Listed Buildings within Site Boundary (if any): 0
Grade II Listed Building	Distance: 242m - Dyke Mill
	No. of Grade II Listed Buildings within Site Boundary (if any): 0
Scheduled Monument	Distance: 551m - Car Dyke, S of Dyke
	% Overlap with Site Boundary (if any):

Conservation Area	Distance: 1163m - Morton Conservation Area				
	% Overlap with Site Boundary (if any):				
Registered Park and Garden	Distance: 5063m - Grimsthorpe Castle				
	% Overlap with Site Boundary (if any):				
LANDSCAPE					
Tree Preservation Order (TPO)	Distance: 601m - 185- Dyke				
	No. of TPO's within Site Boundary (if any): 0				
Flood Zone 2	Distance: 216				
	% Overlap with Site Boundary (if any):				
Flood Zone 3	Distance: 217				
	% Overlap with Site Boundary (if any):				
LAND, SOIL, AND WATER RESOURCES					
Agricultural Land Classification – Grade I	% Overlap with Site Boundary (if any): No Overlap with Grade 1 Agricultural Land				
Agricultural Land Classification – Grade II	% Overlap with Site Boundary (if any): No Overlap with Grade 2 Agricultural Land				
Agricultural Land Classification – Grade III	% Overlap with Site Boundary (if any): 100% - Overlap with Grade 3 Agricultural Land				
Mineral Safeguarding Area	% Overlap with Site Boundary (if any):				
Mineral Consultation Area	% Overlap with Site Boundary (if any):				
River	Distance: 558m				
	% Overlap with Site Boundary (if any):				
Source Protection Zone	% Overlap with Site Boundary (if any): Direct overlap with Source Protection Zones 2/2c and/or 3				
COMMUNITY WELLBEING					
Employment Site	Distance: 2269m - SKLP277				
	% Overlap with Site Boundary (if any):				
Primary Service - Shop	Distance: 1507m				
	No. of Shops within Site Boundary (if any): 0				
Primary Service – Primary School	Distance: 1368m				
	No. of Primary Schools within Site Boundary (if any): 0				
Primary Service – Secondary School/College	Distance: 1816m				
	No. of Secondary Schools/Colleges within Site Boundary (if any): 0				
Primary Service – Surgery	Distance: 1715m				
	No. of Surgeries within Site Boundary (if any): 0				
Town Centre	Distance: 2137m - Bourne Town Centre				
	% Overlap with Site Boundary (if any):				
Open Space	Distance: 555m				
	% Overlap with Site Boundary (if any):				
TRANSPORTATION					
Bus Route	Distance: 445m				
Bus Stop	Distance: 442m				
	No. of Bus Stops within Site Boundary (if any): 0				
Train Station	Distance: 14348m				
	No. of Train Stations within Site Boundary (if any): 0				
Public Right of Way (PROW)	Distance: 141m - Fp North of Dyke				

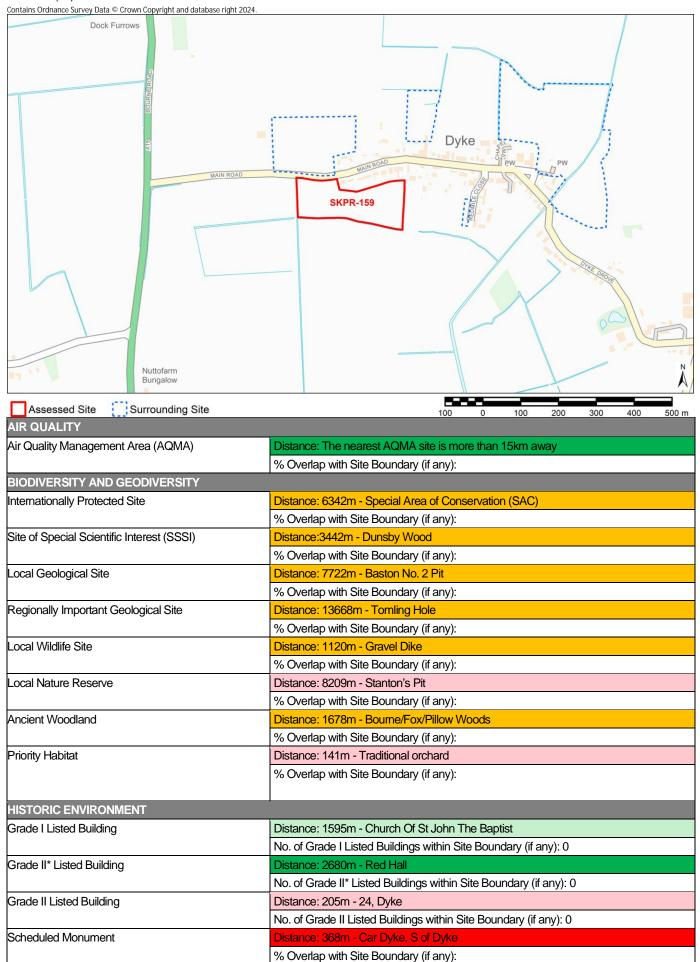
Notes:

* Distances from sites to constraints have been calculated from a single point at the centre of each site boundary

** % Overlaps and Point Counts have been generated using the full extent of the site boundary of each site

*** In cases where % Overlap is 0 this means the constraint is **adjacent** to the site. Sites with no overlaps will be left blank

Site Name Land South-West of Dyke, Bourne, PE10 0AE



Conservation Area	Distance: 1333m - Morton Conservation Area				
	% Overlap with Site Boundary (if any):				
Registered Park and Garden	Distance: 5170m - Grimsthorpe Castle				
	% Overlap with Site Boundary (if any):				
LANDSCAPE					
Tree Preservation Order (TPO)	Distance: 488m - 185- Dyke				
	No. of TPO's within Site Boundary (if any): 0				
Flood Zone 2	Distance: 43				
	% Overlap with Site Boundary (if any): 1				
Flood Zone 3	Distance: 43				
	% Overlap with Site Boundary (if any): 1				
LAND, SOIL, AND WATER RESOURCES					
Agricultural Land Classification – Grade I	% Overlap with Site Boundary (if any): No Overlap with Grade 1 Agricultural Land				
Agricultural Land Classification – Grade II	% Overlap with Site Boundary (if any): No Overlap with Grade 2 Agricultural Land				
Agricultural Land Classification – Grade III	% Overlap with Site Boundary (if any): 100% - Overlap with Grade 3 Agricultural Land				
Mineral Safeguarding Area	% Overlap with Site Boundary (if any):				
Mineral Consultation Area	% Overlap with Site Boundary (if any):				
River	Distance: 376m				
	% Overlap with Site Boundary (if any):				
Source Protection Zone	% Overlap with Site Boundary (if any): Direct overlap with Source Protection Zones 2/2c and/or 3				
COMMUNITY WELLBEING					
Employment Site	Distance: 2083m - SKLP277				
	% Overlap with Site Boundary (if any):				
Primary Service - Shop	Distance: 1691m				
	No. of Shops within Site Boundary (if any): 0				
Primary Service – Primary School	Distance: 1528m				
	No. of Primary Schools within Site Boundary (if any): 0				
Primary Service – Secondary School/College	Distance: 1660m				
	No. of Secondary Schools/Colleges within Site Boundary (if any): 0				
Primary Service – Surgery	Distance: 1593m				
	No. of Surgeries within Site Boundary (if any): 0				
Town Centre	Distance: 2009m - Bourne Town Centre				
	% Overlap with Site Boundary (if any):				
Open Space	Distance: 450m				
	% Overlap with Site Boundary (if any):				
TRANSPORTATION					
Bus Route	Distance: 560m				
Bus Stop	Distance: 536m				
	No. of Bus Stops within Site Boundary (if any): 0				
Train Station	Distance: 14244m				
	No. of Train Stations within Site Boundary (if any): 0				
Public Right of Way (PROW)	Distance: 138m - Fp South of Dyke to Bourne				

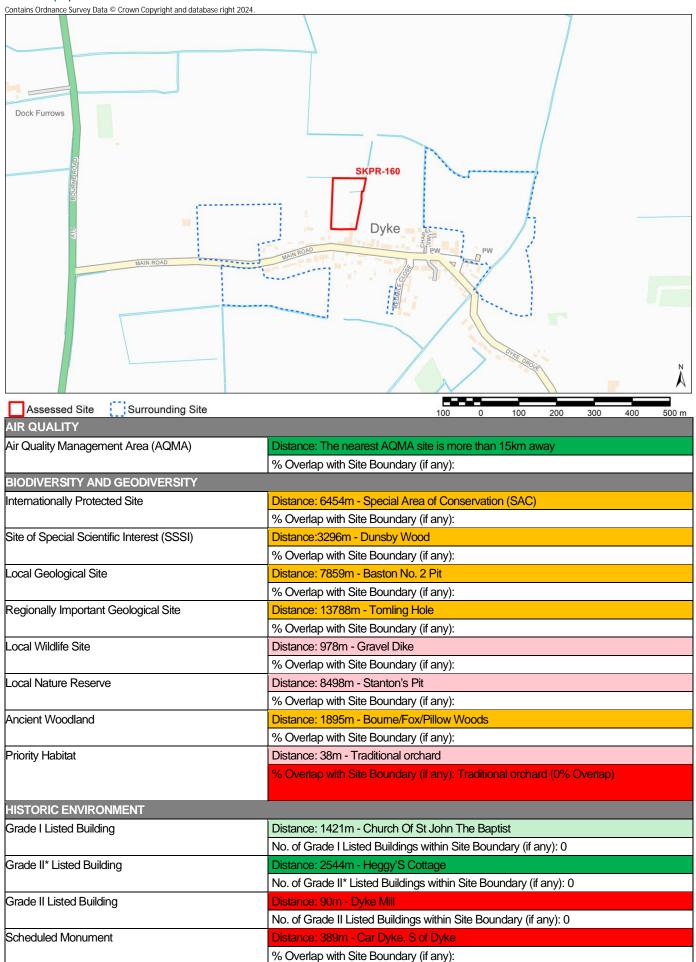
Notes:

* Distances from sites to constraints have been calculated from a single point at the centre of each site boundary

** % Overlaps and Point Counts have been generated using the full extent of the site boundary of each site

*** In cases where % Overlap is 0 this means the constraint is **adjacent** to the site. Sites with no overlaps will be left blank

Site Name Land rear of The Wishing Well, Dyke, Bourne. PE10 0AF



Conservation Area	Distance: 1158m - Morton Conservation Area			
	% Overlap with Site Boundary (if any):			
Registered Park and Garden	Distance: 5356m - Grimsthorpe Castle			
	% Overlap with Site Boundary (if any):			
LANDSCAPE				
Tree Preservation Order (TPO)	Distance: 346m - 185- Dyke			
	No. of TPO's within Site Boundary (if any): 0			
Flood Zone 2	Distance: 23			
	% Overlap with Site Boundary (if any): 7			
Flood Zone 3	Distance: 25			
	% Overlap with Site Boundary (if any): 5			
LAND, SOIL, AND WATER RESOURCES				
Agricultural Land Classification – Grade I	% Overlap with Site Boundary (if any): No Overlap with Grade 1 Agricultural Land			
Agricultural Land Classification – Grade II	% Overlap with Site Boundary (if any): No Overlap with Grade 2 Agricultural Land			
Agricultural Land Classification – Grade III	% Overlap with Site Boundary (if any): 100% - Overlap with Grade 3 Agricultural Land			
Mineral Safeguarding Area	% Overlap with Site Boundary (if any):			
Mineral Consultation Area	% Overlap with Site Boundary (if any):			
River	Distance: 386m			
	% Overlap with Site Boundary (if any):			
Source Protection Zone	% Overlap with Site Boundary (if any): Direct overlap with Source Protection Zones 2/2c and/or 3			
COMMUNITY WELLBEING				
Employment Site	Distance: 2245m - SKLP277			
	% Overlap with Site Boundary (if any):			
Primary Service - Shop	Distance: 1564m			
	No. of Shops within Site Boundary (if any): 0			
Primary Service – Primary School	Distance: 1324m			
	No. of Primary Schools within Site Boundary (if any): 0			
Primary Service – Secondary School/College	Distance: 1906m			
	No. of Secondary Schools/Colleges within Site Boundary (if any): 0			
Primary Service – Surgery	Distance: 1873m			
, , ,	No. of Surgeries within Site Boundary (if any): 0			
Town Centre	Distance: 2283m - Bourne Town Centre			
	% Overlap with Site Boundary (if any):			
Open Space	Distance: 300m			
	% Overlap with Site Boundary (if any):			
TRANSPORTATION				
Bus Route	Distance: 732m			
Bus Stop	Distance: 742m			
Bus Stop	Distance: 742m No. of Bus Stops within Site Boundary (if any): 0			
Bus Stop Train Station				
	No. of Bus Stops within Site Boundary (if any): 0			

Notes:

* Distances from sites to constraints have been calculated from a single point at the centre of each site boundary

** % Overlaps and Point Counts have been generated using the full extent of the site boundary of each site

*** In cases where % Overlap is 0 this means the constraint is **adjacent** to the site. Sites with no overlaps will be left blank

Site Name Former Coal Yard Edenham



Assessed Site		100 0	100	200	300	400	500 m
AIR QUALITY							
Air Quality Management Area (AQMA)	Distance: The nearest AQMA site	e is more thai	n 15km a	way			
	% Overlap with Site Boundary (if	any):					
BIODIVERSITY AND GEODIVERSITY							
nternationally Protected Site	Distance: 3073m - Special Area	of Conservati	on (SAC)				
	% Overlap with Site Boundary (if	any):					
Site of Special Scientific Interest (SSSI)	Distance:2472m - Grimsthorpe P	Park					
	% Overlap with Site Boundary (if	any):					
Local Geological Site	Distance: 5198m - Stanton's Pit						
	% Overlap with Site Boundary (if	any):					
Regionally Important Geological Site	Distance: 10019m - Tomling Hole	e					
	% Overlap with Site Boundary (if	any):					
Local Wildlife Site	Distance: 1102m - Gunboro' Wo	od					
	% Overlap with Site Boundary (if	any):					
Local Nature Reserve	Distance: 5198m - Stanton's Pit						
	% Overlap with Site Boundary (if	any):					
Ancient Woodland	Distance: 1131m - Nab Wood						
	% Overlap with Site Boundary (if	any):					
Priority Habitat	Distance: 44m - Coastal and floo	dplain grazin	g marsh				
	% Overlap with Site Boundary (if	any):					
HISTORIC ENVIRONMENT							
Grade I Listed Building	Distance: 150m - Church Of St M	Nichael And A	II Angels				
	No. of Grade I Listed Buildings w	rithin Site Bou	ndary (if a	any): 0			
Grade II* Listed Building	Distance: 1472m - Gardeners Co	ottage					
	No. of Grade II* Listed Buildings	within Site Bo	undary (i	f any): 0			
Grade II Listed Building	Distance: 72m - 55 And 57, Main	Street					
	No. of Grade II Listed Buildings w	vithin Site Bou	ındary (if	any): 0			
Scheduled Monument	Distance: 139m - Churchyard cro	oss, St Michae	el's churc	hyard			
	% Overlap with Site Boundary (if	any):					

Conservation Area	Distance: 3206m - Bourne Conservation Area
05.105174401174104	% Overlap with Site Boundary (if any):
Registered Park and Garden	Distance: 1245m - Grimsthorpe Castle
	% Overlap with Site Boundary (if any):
LANDSCAPE	70 Cronap marche Boardary (ir arry).
Tree Preservation Order (TPO)	Distance: 2843m - 220- Bourne Beech Avenue
	No. of TPO's within Site Boundary (if any): 0
	rolls: Troomain old Domissely (in sury).
Flood Zone 2	Distance: 1
	% Overlap with Site Boundary (if any): 36
Flood Zone 3	Distance: 12
	% Overlap with Site Boundary (if any): 24
LAND, SOIL, AND WATER RESOURCES	, a c c c c c c c c c c c c c c c c c c
Agricultural Land Classification – Grade I	% Overlap with Site Boundary (if any): No Overlap with Grade 1 Agricultural Land
Agricultural Land Classification – Grade II	% Overlap with Site Boundary (if any): No Overlap with Grade 2 Agricultural Land
Agricultural Land Classification – Grade III	% Overlap with Site Boundary (if any): 100% - Overlap with Grade 3 Agricultural Land
Mineral Safeguarding Area	% Overlap with Site Boundary (if any):
Mineral Consultation Area	% Overlap with Site Boundary (if any):
River	Distance: 16m
	% Overlap with Site Boundary (if any): 34
Source Protection Zone	% Overlap with Site Boundary (if any): Direct overlap with Source Protection Zones 2/2c
	and/or 3
COMMUNITY WELLBEING	
Employment Site	Distance: 3164m - SKLP236
	% Overlap with Site Boundary (if any):
Primary Service - Shop	Distance: 3524m
	No. of Shops within Site Boundary (if any): 0
Primary Service – Primary School	Distance: 106m
	No. of Primary Schools within Site Boundary (if any): 0
Primary Service – Secondary School/College	Distance: 4154m
	No. of Secondary Schools/Colleges within Site Boundary (if any): 0
Primary Service – Surgery	Distance: 3649m
	No. of Surgeries within Site Boundary (if any): 0
Town Centre	Distance: 3626m - Bourne Town Centre
	% Overlap with Site Boundary (if any):
Open Space	Distance: 88m - Parish Church
	% Overlap with Site Boundary (if any):
TRANSPORTATION	
Bus Route	Distance: 2794m
Bus Stop	Distance: 88m
	No. of Bus Stops within Site Boundary (if any): 0
Train Station	Distance: Train station further than 15kmm
	No. of Train Stations within Site Boundary (if any): 0
Public Right of Way (PROW)	Distance: 132m - Changed by LCC Legal Event Order 11.01.01

Notes:

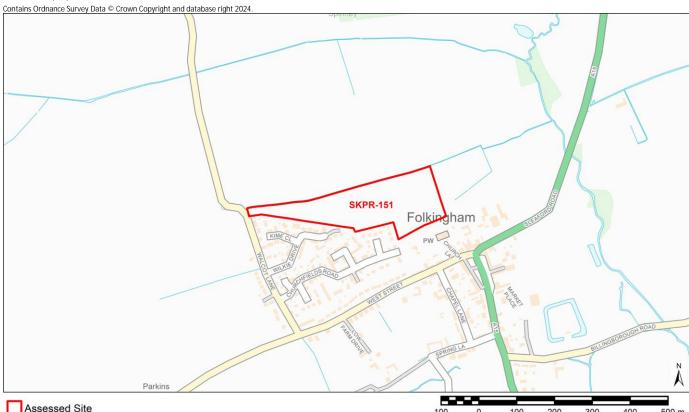
* Distances from sites to constraints have been calculated from a single point at the centre of each site boundary

** % Overlaps and Point Counts have been generated using the full extent of the site boundary of each site

*** In cases where % Overlap is 0 this means the constraint is **adjacent** to the site. Sites with no overlaps will be left blank

Site Name Land off Walcot Lane, Folkingham

Site Area (ha) 4.59



Assessed Site	100 0 100 200 300 400 500 m
AIR QUALITY	100 0 100 200 100 100 100 100 100 100 10
Air Quality Management Area (AQMA)	Distance: 14852m - South Kesteven District Council No 6
	% Overlap with Site Boundary (if any):
BIODIVERSITY AND GEODIVERSITY	
Internationally Protected Site	Distance: 13734m - Special Area of Conservation (SAC)
	% Overlap with Site Boundary (if any):
Site of Special Scientific Interest (SSSI)	Distance:3672m - Sapperton & Pickworth Woods
	% Overlap with Site Boundary (if any):
Local Geological Site	Distance: 6986m - Ropsley Quarry
	% Overlap with Site Boundary (if any):
Regionally Important Geological Site	Distance: 12719m - Tomling Hole
	% Overlap with Site Boundary (if any):
Local Wildlife Site	Distance: 585m - Greenfields Lane
	% Overlap with Site Boundary (if any):
Local Nature Reserve	Distance: 10655m - Mareham Pastures
	% Overlap with Site Boundary (if any):
Ancient Woodland	Distance: 3528m - Newton Wood
	% Overlap with Site Boundary (if any):
Priority Habitat	Distance: 464m - Traditional orchard
	% Overlap with Site Boundary (if any):
HISTORIC ENVIRONMENT	
Grade I Listed Building	Distance: 204m - Church Of St. Andrew
	No. of Grade I Listed Buildings within Site Boundary (if any): 0
Grade II* Listed Building	Distance: 284m - The Greyhound
	No. of Grade II* Listed Buildings within Site Boundary (if any): 0
Grade II Listed Building	Distance: 228m - The New Inn
	No. of Grade II Listed Buildings within Site Boundary (if any): 0
Scheduled Monument	Distance: 415m - Folkingham Castle
1	

% Overlap with Site Boundary (if any):

Conservation Area	Distance: 92m - Folkingham Conservation Area
	% Overlap with Site Boundary (if any): 3
Registered Park and Garden	Distance: 5701m - Aswarby Park
	% Overlap with Site Boundary (if any):
LANDSCAPE	
Tree Preservation Order (TPO)	Distance: 232m - 29- Folkingham (West Street)
	No. of TPO's within Site Boundary (if any): 0
Flood Zone 2	Distance: 451
	% Overlap with Site Boundary (if any):
Flood Zone 3	Distance: 455
	% Overlap with Site Boundary (if any):
LAND, SOIL, AND WATER RESOURCES	
Agricultural Land Classification – Grade I	% Overlap with Site Boundary (if any): No Overlap with Grade 1 Agricultural Land
Agricultural Land Classification – Grade II	% Overlap with Site Boundary (if any): No Overlap with Grade 2 Agricultural Land
Agricultural Land Classification – Grade III	% Overlap with Site Boundary (if any): 100% - Overlap with Grade 3 Agricultural Land
Mineral Safeguarding Area	% Overlap with Site Boundary (if any):
Mineral Consultation Area	% Overlap with Site Boundary (if any):
River	Distance: 2166m
	% Overlap with Site Boundary (if any):
Source Protection Zone	% Overlap with Site Boundary (if any): Direct overlap with Source Protection Zones 2/2c and/or 3
COMMUNITY WELLBEING	
Employment Site	Distance: 13880m - SKLP277
	% Overlap with Site Boundary (if any):
Primary Service - Shop	Distance: 274m
	No. of Shops within Site Boundary (if any): 0
Primary Service – Primary School	Distance: 4816m
	No. of Primary Schools within Site Boundary (if any): 0
Primary Service – Secondary School/College	Distance: 11408m
	No. of Secondary Schools/Colleges within Site Boundary (if any): 0
Primary Service – Surgery	Distance: 4834m
	No. of Surgeries within Site Boundary (if any): 0
Town Centre	Distance: 13572m - Bourne Town Centre
	% Overlap with Site Boundary (if any):
Open Space	Distance: 151m - Folkingham Parish Church
	% Overlap with Site Boundary (if any): 0
TRANSPORTATION	
Bus Route	Distance: 215m
Bus Stop	Distance: 304m
· ·	No. of Bus Stops within Site Boundary (if any): 0
Train Station	Distance: 10883m
	No. of Train Stations within Site Boundary (if any): 0
Public Right of Way (PROW)	Distance: 51m - Fp off West Street
i dono ragnitor vvay (i ragvv)	Dictation of the Lip of West Greek

Notes:

* Distances from sites to constraints have been calculated from a single point at the centre of each site boundary

** % Overlaps and Point Counts have been generated using the full extent of the site boundary of each site

*** In cases where % Overlap is 0 this means the constraint is **adjacent** to the site. Sites with no overlaps will be left blank

Site Name Land Off Spalding Road, Frognall

Site Area (na) 2.09	
Contains Ordnance Survey Data © Crown Copyright and database right 2024.	SKPR:52
Assessed Site Surrounding Site	100 0 100 200 300 400 500 m
AIR QUALITY	
Air Quality Management Area (AQMA)	Distance: 12833m - AQMA No.1
	% Overlap with Site Boundary (if any):
BIODIVERSITY AND GEODIVERSITY	
Internationally Protected Site	Distance: 7193m - Special Area of Conservation (SAC)
0'' 10 110 1 17 1 1 1 1 1 1 1 1 1 1 1 1 1 1	% Overlap with Site Boundary (if any):
Site of Special Scientific Interest (SSSI)	Distance:1884m - Cross Drain
Local Coological Site	% Overlap with Site Boundary (if any):
Local Geological Site	Distance: 2288m - Deeping Lakes
Regionally Important Geological Site	% Overlap with Site Boundary (if any): Distance:
ncegionally important Geological Site	% Overlap with Site Boundary (if any):
Local Wildlife Site	Distance: 2647m - Deeping Lakes
- Social Friding Oilo	% Overlap with Site Boundary (if any):
Local Nature Reserve	Distance: 8956m - Dogsthorpe Star Pit
	% Overlap with Site Boundary (if anv):
Ancient Woodland	% Overlap with Site Boundary (if any): Distance: 6773m - Steeping Wood
Ancient Woodland	% Overlap with Site Boundary (if any): Distance: 6773m - Steeping Wood % Overlap with Site Boundary (if any):
Ancient Woodland Priority Habitat	Distance: 6773m - Steeping Wood
	Distance: 6773m - Steeping Wood % Overlap with Site Boundary (if any):
	Distance: 6773m - Steeping Wood % Overlap with Site Boundary (if any): Distance: 107m - Deciduous woodland
	Distance: 6773m - Steeping Wood % Overlap with Site Boundary (if any): Distance: 107m - Deciduous woodland
Priority Habitat	Distance: 6773m - Steeping Wood % Overlap with Site Boundary (if any): Distance: 107m - Deciduous woodland
Priority Habitat HISTORIC ENVIRONMENT	Distance: 6773m - Steeping Wood % Overlap with Site Boundary (if any): Distance: 107m - Deciduous woodland % Overlap with Site Boundary (if any):
Priority Habitat HISTORIC ENVIRONMENT	Distance: 6773m - Steeping Wood % Overlap with Site Boundary (if any): Distance: 107m - Deciduous woodland % Overlap with Site Boundary (if any): Distance: 1168m - Church Of St. James No. of Grade I Listed Buildings within Site Boundary (if any): 0 Distance: 1139m - Priory Farmhouse
Priority Habitat HISTORIC ENVIRONMENT Grade I Listed Building	Distance: 6773m - Steeping Wood % Overlap with Site Boundary (if any): Distance: 107m - Deciduous woodland % Overlap with Site Boundary (if any): Distance: 1168m - Church Of St. James No. of Grade I Listed Buildings within Site Boundary (if any): 0 Distance: 1139m - Priory Farmhouse No. of Grade II* Listed Buildings within Site Boundary (if any): 0
Priority Habitat HISTORIC ENVIRONMENT Grade I Listed Building	Distance: 6773m - Steeping Wood % Overlap with Site Boundary (if any): Distance: 107m - Deciduous woodland % Overlap with Site Boundary (if any): Distance: 1168m - Church Of St. James No. of Grade I Listed Buildings within Site Boundary (if any): 0 Distance: 1139m - Priory Farmhouse No. of Grade II* Listed Buildings within Site Boundary (if any): 0 Distance: 1179m - Three Table Tombs 6 Yards From South Side Of Church Of St. James
Priority Habitat HISTORIC ENVIRONMENT Grade I Listed Building Grade II* Listed Building	Distance: 6773m - Steeping Wood % Overlap with Site Boundary (if any): Distance: 107m - Deciduous woodland % Overlap with Site Boundary (if any): Distance: 1168m - Church Of St. James No. of Grade I Listed Buildings within Site Boundary (if any): 0 Distance: 1139m - Priory Farmhouse No. of Grade II* Listed Buildings within Site Boundary (if any): 0 Distance: 1179m - Three Table Tombs 6 Yards From South Side Of Church Of St.

	% Overlap with Site Boundary (if any):
Conservation Area	Distance: 1063m - Deeping St James Conservation Area
	% Overlap with Site Boundary (if any):
Registered Park and Garden	Distance: 7734m - Greatford Hall
	% Overlap with Site Boundary (if any):
LANDSCAPE	70 CTONAP WILL CHO DOWNARD (II ANY).
Tree Preservation Order (TPO)	Distance: 138m - 270- Deeping St James
Troot receivation creek (11 c)	No. of TPO's within Site Boundary (if any): 0
	The of the minor Boardary (in arry).
Flood Zone 2	Distance: 336
1 1000 20110 2	% Overlap with Site Boundary (if any):
Flood Zone 3	Distance: 336
1 1000 20116 3	% Overlap with Site Boundary (if any):
LAND, SOIL, AND WATER RESOURCES	78 Overlap with one boundary (if any).
Agricultural Land Classification – Grade I	% Overlap with Site Boundary (if any): No Overlap with Grade 1 Agricultural Land
Agricultural Land Classification – Grade II	% Overlap with Site Boundary (if any): No Overlap with Grade 1 Agricultural Land
Agricultural Land Classification – Grade III	% Overlap with Site Boundary (if any): 100% - Overlap with Grade 3 Agricultural Land
Mineral Safeguarding Area	% Overlap with Site Boundary (if any): Sand and Gravel Minerals Safeguarding Area
iviirierai Sareguardirig Area	(100% Overlap)
Mineral Consultation Area	% Overlap with Site Boundary (if any):
River	Distance: 1250m
	% Overlap with Site Boundary (if any):
Source Protection Zone	% Overlap with Site Boundary (if any): No overlap with Source Protection Zones
COMMUNITY WELLBEING	
Employment Site	Distance: 1851m - SKLP177
	% Overlap with Site Boundary (if any):
Primary Service - Shop	Distance: 916m
·	No. of Shops within Site Boundary (if any): 0
Primary Service – Primary School	Distance: 1237m
,	No. of Primary Schools within Site Boundary (if any): 0
Primary Service – Secondary School/College	Distance: 1301m
, , , , ,	No. of Secondary Schools/Colleges within Site Boundary (if any): 0
Primary Service – Surgery	Distance: 2616m
3 3	No. of Surgeries within Site Boundary (if any): 0
Town Centre	Distance: 2461m - Deepings Town Centre
	% Overlap with Site Boundary (if any):
Open Space	Distance: 1070m - Deeping St James Pp School
	% Overlap with Site Boundary (if any):
TRANSPORTATION	
Bus Route	Distance: 95m
Bus Stop	Distance: 935m
– - r	No. of Bus Stops within Site Boundary (if any): 0
Train Station	Distance: 11832m
Hair Ciation	No. of Train Stations within Site Boundary (if any): 0
Public Right of Way (PROW)	Distance: 223m - joins Fp9 & 10 at Frognall TF 11 SE
. abilo ragili di vvay (i 100vv)	Dictarios. 22011 joins 1 po & 10 dt 11 ognali 11 11 oc

Notes:

* Distances from sites to constraints have been calculated from a single point at the centre of each site boundary

 $^{^{\}star\star}$ % Overlaps and Point Counts have been generated using the full extent of the site boundary of each site

^{***} In cases where % Overlap is 0 this means the constraint is **adjacent** to the site. Sites with no overlaps will be left blank

Site Name Rutland Field



Assessed Site	100 0 100 200 300 400 500 m
AIR QUALITY	
Air Quality Management Area (AQMA)	Distance: 13278m - South Kesteven District Council No 6
	% Overlap with Site Boundary (if any):
BIODIVERSITY AND GEODIVERSITY	
Internationally Protected Site	Distance: The nearest internationally protected site is more than 15km away
	% Overlap with Site Boundary (if any):
Site of Special Scientific Interest (SSSI)	Distance:4283m - High Dyke
	% Overlap with Site Boundary (if any):
Local Geological Site	Distance: 5653m - Sudbrook Sand and Gravel Pit
	% Overlap with Site Boundary (if any):
Regionally Important Geological Site	Distance:
	% Overlap with Site Boundary (if any):
Local Wildlife Site	Distance: 1852m - Fulbeck Heath Road Verges
	% Overlap with Site Boundary (if any):
Local Nature Reserve	Distance: 12924m - Lollycocks Field
	% Overlap with Site Boundary (if any):
Ancient Woodland	Distance: 1802m - No Name Associated
	% Overlap with Site Boundary (if any):
Priority Habitat	Distance: 457m - Traditional orchard
	% Overlap with Site Boundary (if any):
HISTORIC ENVIRONMENT	
Grade I Listed Building	Distance: 998m - Church Of St Nicholas
	No. of Grade I Listed Buildings within Site Boundary (if any): 0
Grade II* Listed Building	Distance: 813m - Fulbeck Manor
	No. of Grade II* Listed Buildings within Site Boundary (if any): 0
Grade II Listed Building	Distance: 543m - Old Farmhouse
	No. of Grade II Listed Buildings within Site Boundary (if any): 0
Scheduled Monument	Distance: 934m - Fulbeck village cross
	% Overlap with Site Boundary (if any):

Conservation Area	Distance: 589m - Fulbeck Conservation Area
	% Overlap with Site Boundary (if any):
Registered Park and Garden	Distance: 1460m - Caythorpe Court
	% Overlap with Site Boundary (if any):
LANDSCAPE	
Tree Preservation Order (TPO)	Distance: 37m - 55- Fulbeck
, ,	No. of TPO's within Site Boundary (if any): 4
Flood Zone 2	Distance: 578
	% Overlap with Site Boundary (if any):
Flood Zone 3	Distance: 578
	% Overlap with Site Boundary (if any):
LAND, SOIL, AND WATER RESOURCES	
Agricultural Land Classification – Grade I	% Overlap with Site Boundary (if any): No Overlap with Grade 1 Agricultural Land
Agricultural Land Classification – Grade II	% Overlap with Site Boundary (if any): 100% - Overlap with Grade 2 Agricultural Land
Agricultural Land Classification – Grade III	% Overlap with Site Boundary (if any): No Overlap with Grade 3 Agricultural Land
Mineral Safeguarding Area	% Overlap with Site Boundary (if any):
Mineral Consultation Area	% Overlap with Site Boundary (if any):
River	Distance: 6961m
	% Overlap with Site Boundary (if any):
Source Protection Zone	% Overlap with Site Boundary (if any): No overlap with Source Protection Zones
COMMUNITY WELLBEING	
Employment Site	Distance: 14039m - Roseland
	% Overlap with Site Boundary (if any):
Primary Service - Shop	Distance: 1559m
	No. of Shops within Site Boundary (if any): 0
Primary Service – Primary School	Distance: 1547m
	No. of Primary Schools within Site Boundary (if any): 0
Primary Service – Secondary School/College	Distance: 12795m
	No. of Secondary Schools/Colleges within Site Boundary (if any): 0
Primary Service – Surgery	Distance: 1332m
	No. of Surgeries within Site Boundary (if any): 0
Town Centre	Distance: 13652m - Grantham Town Centre
	% Overlap with Site Boundary (if any):
Open Space	Distance: 820m - Limetree Close
	% Overlap with Site Boundary (if any):
TRANSPORTATION	
Bus Route	Distance: 122m
Bus Stop	Distance: 911m
	No. of Bus Stops within Site Boundary (if any): 0
Train Station	Distance: 6307m
	No. of Train Stations within Site Boundary (if any): 0
Public Right of Way (PROW)	Distance: 212m - Sudthorpe

Notes:

* Distances from sites to constraints have been calculated from a single point at the centre of each site boundary

** % Overlaps and Point Counts have been generated using the full extent of the site boundary of each site

*** In cases where % Overlap is 0 this means the constraint is **adjacent** to the site. Sites with no overlaps will be left blank

Site Name Land north of South Heath Lane, Fulbeck



	λ Λ
Assessed Site	100 0 100 200 300 400 500 m
AIR QUALITY	100 0 100 200 000 1 00 000 III
Air Quality Management Area (AQMA)	Distance: 14100m - South Kesteven District Council No 6
	% Overlap with Site Boundary (if any):
BIODIVERSITY AND GEODIVERSITY	
Internationally Protected Site	Distance: The nearest internationally protected site is more than 15km away
	% Overlap with Site Boundary (if any):
Site of Special Scientific Interest (SSSI)	Distance:3775m - High Dyke
	% Overlap with Site Boundary (if any):
Local Geological Site	Distance: 6109m - Sudbrook Sand and Gravel Pit
	% Overlap with Site Boundary (if any):
Regionally Important Geological Site	Distance:
	% Overlap with Site Boundary (if any):
Local Wildlife Site	Distance: 1375m - Fulbeck Heath Road Verges
	% Overlap with Site Boundary (if any):
Local Nature Reserve	Distance: 12589m - Lollycocks Field
	% Overlap with Site Boundary (if any):
Ancient Woodland	Distance: 935m - No Name Associated
	% Overlap with Site Boundary (if any):
Priority Habitat	Distance: 184m - Deciduous woodland
	% Overlap with Site Boundary (if any):
HISTORIC ENVIRONMENT	
Grade I Listed Building	Distance: 561m - Church Of St Nicholas
S	No. of Grade I Listed Buildings within Site Boundary (if any): 0
Grade II* Listed Building	Distance: 463m - Fulbeck Manor
	No. of Grade II* Listed Buildings within Site Boundary (if any): 0
Grade II Listed Building	Distance: 330m - Washdyke Farm
_	No. of Grade II Listed Buildings within Site Boundary (if any): 0
Scheduled Monument	Distance: 511m - Fulbeck village cross
	% Overlap with Site Boundary (if any):

Conservation Area	Distance: 128m - Fulbeck Conservation Area
	% Overlap with Site Boundary (if any):
Registered Park and Garden	Distance: 1833m - Caythorpe Court
	% Overlap with Site Boundary (if any):
LANDSCAPE	(comp
Tree Preservation Order (TPO)	Distance: 335m - 333- Fulbeck Playing Field Lincoln Road
	No. of TPO's within Site Boundary (if any): 0
Flood Zone 2	Distance: 213
	% Overlap with Site Boundary (if any):
Flood Zone 3	Distance: 213
	% Overlap with Site Boundary (if any):
LAND, SOIL, AND WATER RESOURCES	
Agricultural Land Classification – Grade I	% Overlap with Site Boundary (if any): No Overlap with Grade 1 Agricultural Land
Agricultural Land Classification – Grade II	% Overlap with Site Boundary (if any): 100% - Overlap with Grade 2 Agricultural Land
Agricultural Land Classification – Grade III	% Overlap with Site Boundary (if any): No Overlap with Grade 3 Agricultural Land
Mineral Safeguarding Area	% Overlap with Site Boundary (if any):
Mineral Consultation Area	% Overlap with Site Boundary (if any):
River	Distance: 7839m
	% Overlap with Site Boundary (if any):
Source Protection Zone	% Overlap with Site Boundary (if any): No overlap with Source Protection Zones
COMMUNITY WELLBEING	
COMMUNITY WELLBEING Employment Site	Distance: 14900m - Roseland
	Distance: 14900m - Roseland % Overlap with Site Boundary (if any): Distance: 2459m
Employment Site	% Overlap with Site Boundary (if any):
Employment Site	% Overlap with Site Boundary (if any): Distance: 2459m
Employment Site Primary Service - Shop	% Overlap with Site Boundary (if any): Distance: 2459m No. of Shops within Site Boundary (if any): 0
Employment Site Primary Service - Shop	% Overlap with Site Boundary (if any): Distance: 2459m No. of Shops within Site Boundary (if any): 0 Distance: 2449m
Employment Site Primary Service - Shop Primary Service - Primary School	% Overlap with Site Boundary (if any): Distance: 2459m No. of Shops within Site Boundary (if any): 0 Distance: 2449m No. of Primary Schools within Site Boundary (if any): 0
Employment Site Primary Service - Shop Primary Service - Primary School	% Overlap with Site Boundary (if any): Distance: 2459m No. of Shops within Site Boundary (if any): 0 Distance: 2449m No. of Primary Schools within Site Boundary (if any): 0 Distance: 13626m
Employment Site Primary Service - Shop Primary Service - Primary School Primary Service - Secondary School/College	% Overlap with Site Boundary (if any): Distance: 2459m No. of Shops within Site Boundary (if any): 0 Distance: 2449m No. of Primary Schools within Site Boundary (if any): 0 Distance: 13626m No. of Secondary Schools/Colleges within Site Boundary (if any): 0
Employment Site Primary Service - Shop Primary Service - Primary School Primary Service - Secondary School/College	% Overlap with Site Boundary (if any): Distance: 2459m No. of Shops within Site Boundary (if any): 0 Distance: 2449m No. of Primary Schools within Site Boundary (if any): 0 Distance: 13626m No. of Secondary Schools/Colleges within Site Boundary (if any): 0 Distance: 2237m
Employment Site Primary Service - Shop Primary Service - Primary School Primary Service - Secondary School/College Primary Service - Surgery	% Overlap with Site Boundary (if any): Distance: 2459m No. of Shops within Site Boundary (if any): 0 Distance: 2449m No. of Primary Schools within Site Boundary (if any): 0 Distance: 13626m No. of Secondary Schools/Colleges within Site Boundary (if any): 0 Distance: 2237m No. of Surgeries within Site Boundary (if any): 0
Employment Site Primary Service - Shop Primary Service - Primary School Primary Service - Secondary School/College Primary Service - Surgery	% Overlap with Site Boundary (if any): Distance: 2459m No. of Shops within Site Boundary (if any): 0 Distance: 2449m No. of Primary Schools within Site Boundary (if any): 0 Distance: 13626m No. of Secondary Schools/Colleges within Site Boundary (if any): 0 Distance: 2237m No. of Surgeries within Site Boundary (if any): 0 Distance: 14478m - Grantham Town Centre
Employment Site Primary Service - Shop Primary Service - Primary School Primary Service - Secondary School/College Primary Service - Surgery Town Centre	% Overlap with Site Boundary (if any): Distance: 2459m No. of Shops within Site Boundary (if any): 0 Distance: 2449m No. of Primary Schools within Site Boundary (if any): 0 Distance: 13626m No. of Secondary Schools/Colleges within Site Boundary (if any): 0 Distance: 2237m No. of Surgeries within Site Boundary (if any): 0 Distance: 14478m - Grantham Town Centre % Overlap with Site Boundary (if any):
Employment Site Primary Service - Shop Primary Service - Primary School Primary Service - Secondary School/College Primary Service - Surgery Town Centre	% Overlap with Site Boundary (if any): Distance: 2459m No. of Shops within Site Boundary (if any): 0 Distance: 2449m No. of Primary Schools within Site Boundary (if any): 0 Distance: 13626m No. of Secondary Schools/Colleges within Site Boundary (if any): 0 Distance: 2237m No. of Surgeries within Site Boundary (if any): 0 Distance: 14478m - Grantham Town Centre % Overlap with Site Boundary (if any): Distance: 234m - Fulbeck Recreation Ground
Employment Site Primary Service - Shop Primary Service - Primary School Primary Service - Secondary School/College Primary Service - Surgery Town Centre Open Space	% Overlap with Site Boundary (if any): Distance: 2459m No. of Shops within Site Boundary (if any): 0 Distance: 2449m No. of Primary Schools within Site Boundary (if any): 0 Distance: 13626m No. of Secondary Schools/Colleges within Site Boundary (if any): 0 Distance: 2237m No. of Surgeries within Site Boundary (if any): 0 Distance: 14478m - Grantham Town Centre % Overlap with Site Boundary (if any): Distance: 234m - Fulbeck Recreation Ground
Employment Site Primary Service - Shop Primary Service - Primary School Primary Service - Secondary School/College Primary Service - Surgery Town Centre Open Space TRANSPORTATION	% Overlap with Site Boundary (if any): Distance: 2459m No. of Shops within Site Boundary (if any): 0 Distance: 2449m No. of Primary Schools within Site Boundary (if any): 0 Distance: 13626m No. of Secondary Schools/Colleges within Site Boundary (if any): 0 Distance: 2237m No. of Surgeries within Site Boundary (if any): 0 Distance: 14478m - Grantham Town Centre % Overlap with Site Boundary (if any): Distance: 234m - Fulbeck Recreation Ground % Overlap with Site Boundary (if any):
Employment Site Primary Service - Shop Primary Service - Primary School Primary Service - Secondary School/College Primary Service - Surgery Town Centre Open Space TRANSPORTATION Bus Route	% Overlap with Site Boundary (if any): Distance: 2459m No. of Shops within Site Boundary (if any): 0 Distance: 2449m No. of Primary Schools within Site Boundary (if any): 0 Distance: 13626m No. of Secondary Schools/Colleges within Site Boundary (if any): 0 Distance: 2237m No. of Surgeries within Site Boundary (if any): 0 Distance: 14478m - Grantham Town Centre % Overlap with Site Boundary (if any): Distance: 234m - Fulbeck Recreation Ground % Overlap with Site Boundary (if any):
Employment Site Primary Service - Shop Primary Service - Primary School Primary Service - Secondary School/College Primary Service - Surgery Town Centre Open Space TRANSPORTATION Bus Route	% Overlap with Site Boundary (if any): Distance: 2459m No. of Shops within Site Boundary (if any): 0 Distance: 2449m No. of Primary Schools within Site Boundary (if any): 0 Distance: 13626m No. of Secondary Schools/Colleges within Site Boundary (if any): 0 Distance: 2237m No. of Surgeries within Site Boundary (if any): 0 Distance: 14478m - Grantham Town Centre % Overlap with Site Boundary (if any): Distance: 234m - Fulbeck Recreation Ground % Overlap with Site Boundary (if any): Distance: 317m Distance: 412m
Employment Site Primary Service - Shop Primary Service - Primary School Primary Service - Secondary School/College Primary Service - Surgery Town Centre Open Space TRANSPORTATION Bus Route Bus Stop	% Overlap with Site Boundary (if any): Distance: 2459m No. of Shops within Site Boundary (if any): 0 Distance: 2449m No. of Primary Schools within Site Boundary (if any): 0 Distance: 13626m No. of Secondary Schools/Colleges within Site Boundary (if any): 0 Distance: 2237m No. of Surgeries within Site Boundary (if any): 0 Distance: 14478m - Grantham Town Centre % Overlap with Site Boundary (if any): Distance: 234m - Fulbeck Recreation Ground % Overlap with Site Boundary (if any): Distance: 317m Distance: 412m No. of Bus Stops within Site Boundary (if any): 0

Notes:

* Distances from sites to constraints have been calculated from a single point at the centre of each site boundary

** % Overlaps and Point Counts have been generated using the full extent of the site boundary of each site

*** In cases where % Overlap is 0 this means the constraint is **adjacent** to the site. Sites with no overlaps will be left blank

Site Name Land to the south of Baston Road, Greatford



	N N
Assessed Site Surrounding Site	100 0 100 200 300 400 500 m
AIR QUALITY	
Air Quality Management Area (AQMA)	Distance: The nearest AQMA site is more than 15km away
	% Overlap with Site Boundary (if any):
BIODIVERSITY AND GEODIVERSITY	
Internationally Protected Site	Distance: 5651m - Special Area of Conservation (SAC)
	% Overlap with Site Boundary (if any):
Site of Special Scientific Interest (SSSI)	Distance:1952m - Langtoft Gravel Pits
	% Overlap with Site Boundary (if any):
Local Geological Site	Distance: 5004m - Baston No. 2 Pit
	% Overlap with Site Boundary (if any):
Regionally Important Geological Site	Distance:
	% Overlap with Site Boundary (if any):
Local Wildlife Site	Distance: 40m - Greatford Road Verge, South
	% Overlap with Site Boundary (if any): 0
Local Nature Reserve	Distance: 7406m - Stanton's Pit
	% Overlap with Site Boundary (if any):
Ancient Woodland	Distance: 2644m - Braceborough Little Wood
	% Overlap with Site Boundary (if any):
Priority Habitat	Distance: 440m - Good quality semi-improved grassland
	% Overlap with Site Boundary (if any):
HISTORIC ENVIRONMENT	
Grade I Listed Building	Distance: 642m - Church Of St. Thomas A Becket
C	No. of Grade I Listed Buildings within Site Boundary (if any): 0
Grade II* Listed Building	Distance: 650m - Barn At Greatford Hall
Ğ	No. of Grade II* Listed Buildings within Site Boundary (if any): 0
Grade II Listed Building	Distance: 249m - Barn And Stables To The Old House
	No. of Grade II Listed Buildings within Site Boundary (if any): 0
Scheduled Monument	Distance: 160m - Settlement site at Greatford
	% Overlap with Site Boundary (if any):

Conservation Area	Distance: 127m - Greatford Conservation Area
OGISCIVATION AIGA	% Overlap with Site Boundary (if any):
Registered Park and Garden	Distance: 580m - Greatford Hall
	% Overlap with Site Boundary (if any):
LANDSCAPE	78 Overlap with Site Boundary (if any).
Tree Preservation Order (TPO)	Distance: 375m - 122-Greatford (Main Street)
Tree reservation order (11 0)	No. of TPO's within Site Boundary (if any): 0
	140. Of 11 O3 within Oile Boundary (if arry). O
Flood Zone 2	Distance: 258
1 1000 20110 2	% Overlap with Site Boundary (if any):
Flood Zone 3	Distance: 258
1 lood Zoffe 3	% Overlap with Site Boundary (if any):
LAND, SOIL, AND WATER RESOURCES	78 Overlap with Site Boundary (if any).
Agricultural Land Classification – Grade I	% Overlap with Site Boundary (if any): No Overlap with Grade 1 Agricultural Land
Agricultural Land Classification – Grade II	% Overlap with Site Boundary (if any): 100% - Overlap with Grade 2 Agricultural Land
Agricultural Land Classification – Grade III	% Overlap with Site Boundary (if any): No Overlap with Grade 2 Agricultural Land
Mineral Safeguarding Area	% Overlap with Site Boundary (if any): Sand and Gravel Minerals Safeguarding Area
iviirierai Saleguardirig Area	(100% Overlap)
Mineral Consultation Area	% Overlap with Site Boundary (if any): 100
River	Distance: 345m
	% Overlap with Site Boundary (if any):
Source Protection Zone	% Overlap with Site Boundary (if any): No overlap with Source Protection Zones
COMMUNITY WELLBEING	
Employment Site	Distance: 4049m - SKLP281
	% Overlap with Site Boundary (if any):
Primary Service - Shop	Distance: 2865m
	No. of Shops within Site Boundary (if any): 0
Primary Service – Primary School	Distance: 2864m
	No. of Primary Schools within Site Boundary (if any): 0
Primary Service – Secondary School/College	Distance: 6376m
	No. of Secondary Schools/Colleges within Site Boundary (if any): 0
Primary Service – Surgery	Distance: 4784m
	No. of Surgeries within Site Boundary (if any): 0
Town Centre	Distance: 4972m - Deepings Town Centre
	% Overlap with Site Boundary (if any):
Open Space	Distance: 453m - Greatford Recreation Ground
	% Overlap with Site Boundary (if any):
TRANSPORTATION	
Bus Route	Distance: 2510m
Bus Stop	Distance: 561m
	No. of Bus Stops within Site Boundary (if any): 0
Train Station	Distance: 8241m
	No. of Train Stations within Site Boundary (if any): 0
Public Right of Way (PROW)	Distance: 54m - South of Greatford Council Houses NE

Notes:

* Distances from sites to constraints have been calculated from a single point at the centre of each site boundary

** % Overlaps and Point Counts have been generated using the full extent of the site boundary of each site

^{***} In cases where % Overlap is 0 this means the constraint is **adjacent** to the site. Sites with no overlaps will be left blank

Site Name Manor Farm Grain Stores



\	
Assessed Site Surrounding Site	100 0 100 200 300 400 500 m
AIR QUALITY	
Air Quality Management Area (AQMA)	Distance: The nearest AQMA site is more than 15km away
	% Overlap with Site Boundary (if any):
BIODIVERSITY AND GEODIVERSITY	
Internationally Protected Site	Distance: 6098m - Special Area of Conservation (SAC)
	% Overlap with Site Boundary (if any):
Site of Special Scientific Interest (SSSI)	Distance:2345m - Langtoft Gravel Pits
	% Overlap with Site Boundary (if any):
Local Geological Site	Distance: 5513m - Baston No. 2 Pit
	% Overlap with Site Boundary (if any):
Regionally Important Geological Site	Distance:
	% Overlap with Site Boundary (if any):
Local Wildlife Site	Distance: 465m - Greatford Road Verge, South
	% Overlap with Site Boundary (if any):
Local Nature Reserve	Distance: 7206m - Stanton's Pit
	% Overlap with Site Boundary (if any):
Ancient Woodland	Distance: 2344m - Braceborough Little Wood
	% Overlap with Site Boundary (if any):
Priority Habitat	Distance: 196m - Deciduous woodland
	% Overlap with Site Boundary (if any):
HISTORIC ENVIRONMENT	
Grade I Listed Building	Distance: 281m - Church Of St. Thomas A Becket
	No. of Grade I Listed Buildings within Site Boundary (if any): 0
Grade II* Listed Building	Distance: 229m - Barn At Greatford Hall
	No. of Grade II* Listed Buildings within Site Boundary (if any): 0
Grade II Listed Building	Distance: 77m - Barn To Manor House
-	No. of Grade II Listed Buildings within Site Boundary (if any): 0
Scheduled Monument	Distance: 0m - Settlement site at Greatford
	% Overlap with Site Boundary (if any): 20

Conservation Area	Distance: 74m - Greatford Conservation Area
Conservation Area	% Overlap with Site Boundary (if any): 7
Registered Park and Garden	Distance: 69m - Greatford Hall
registered Fark and Garden	% Overlap with Site Boundary (if any):
LANDSCAPE	78 Overlap with one boundary (if any).
Tree Preservation Order (TPO)	Distance: 147m - 289- Greatford Rose Cottage
TIEST TESETVALION ONCE (TFO)	No. of TPO's within Site Boundary (if any): 0
	The of the arrange Boardary (in arry).
Flood Zone 2	Distance: 41
	% Overlap with Site Boundary (if any): 11
Flood Zone 3	Distance: 41
	% Overlap with Site Boundary (if any): 6
LAND, SOIL, AND WATER RESOURCES	
Agricultural Land Classification – Grade I	% Overlap with Site Boundary (if any): No Overlap with Grade 1 Agricultural Land
Agricultural Land Classification – Grade II	% Overlap with Site Boundary (if any): No Overlap with Grade 2 Agricultural Land
Agricultural Land Classification – Grade III	% Overlap with Site Boundary (if any): 100% - Overlap with Grade 3 Agricultural Land
Mineral Safeguarding Area	% Overlap with Site Boundary (if any): Sand and Gravel Minerals Safeguarding Area
	(100% Overlap)
Mineral Consultation Area	% Overlap with Site Boundary (if any):
River	Distance: 161m
	% Overlap with Site Boundary (if any):
Source Protection Zone	% Overlap with Site Boundary (if any): No overlap with Source Protection Zones
COMMUNITY WELLBEING	
Employment Site	Distance: 4494m - SKLP281
	% Overlap with Site Boundary (if any):
Primary Service - Shop	Distance: 3163m
	Biotarios. 616611
·	No. of Shops within Site Boundary (if any): 0
Primary Service – Primary School	
	No. of Shops within Site Boundary (if any): 0
	No. of Shops within Site Boundary (if any): 0 Distance: 3376m
Primary Service – Primary School	No. of Shops within Site Boundary (if any): 0 Distance: 3376m No. of Primary Schools within Site Boundary (if any): 0
Primary Service – Primary School	No. of Shops within Site Boundary (if any): 0 Distance: 3376m No. of Primary Schools within Site Boundary (if any): 0 Distance: 6599m
Primary Service – Primary School Primary Service – Secondary School/College	No. of Shops within Site Boundary (if any): 0 Distance: 3376m No. of Primary Schools within Site Boundary (if any): 0 Distance: 6599m No. of Secondary Schools/Colleges within Site Boundary (if any): 0
Primary Service – Primary School Primary Service – Secondary School/College	No. of Shops within Site Boundary (if any): 0 Distance: 3376m No. of Primary Schools within Site Boundary (if any): 0 Distance: 6599m No. of Secondary Schools/Colleges within Site Boundary (if any): 0 Distance: 5219m
Primary Service – Primary School Primary Service – Secondary School/College Primary Service – Surgery	No. of Shops within Site Boundary (if any): 0 Distance: 3376m No. of Primary Schools within Site Boundary (if any): 0 Distance: 6599m No. of Secondary Schools/Colleges within Site Boundary (if any): 0 Distance: 5219m No. of Surgeries within Site Boundary (if any): 0
Primary Service – Primary School Primary Service – Secondary School/College Primary Service – Surgery	No. of Shops within Site Boundary (if any): 0 Distance: 3376m No. of Primary Schools within Site Boundary (if any): 0 Distance: 6599m No. of Secondary Schools/Colleges within Site Boundary (if any): 0 Distance: 5219m No. of Surgeries within Site Boundary (if any): 0 Distance: 5350m - Deepings Town Centre
Primary Service – Primary School Primary Service – Secondary School/College Primary Service – Surgery Town Centre Open Space	No. of Shops within Site Boundary (if any): 0 Distance: 3376m No. of Primary Schools within Site Boundary (if any): 0 Distance: 6599m No. of Secondary Schools/Colleges within Site Boundary (if any): 0 Distance: 5219m No. of Surgeries within Site Boundary (if any): 0 Distance: 5350m - Deepings Town Centre % Overlap with Site Boundary (if any):
Primary Service – Primary School Primary Service – Secondary School/College Primary Service – Surgery Town Centre	No. of Shops within Site Boundary (if any): 0 Distance: 3376m No. of Primary Schools within Site Boundary (if any): 0 Distance: 6599m No. of Secondary Schools/Colleges within Site Boundary (if any): 0 Distance: 5219m No. of Surgeries within Site Boundary (if any): 0 Distance: 5350m - Deepings Town Centre % Overlap with Site Boundary (if any): Distance: 183m - Greatford Recreation Ground % Overlap with Site Boundary (if any):
Primary Service – Primary School Primary Service – Secondary School/College Primary Service – Surgery Town Centre Open Space TRANSPORTATION Bus Route	No. of Shops within Site Boundary (if any): 0 Distance: 3376m No. of Primary Schools within Site Boundary (if any): 0 Distance: 6599m No. of Secondary Schools/Colleges within Site Boundary (if any): 0 Distance: 5219m No. of Surgeries within Site Boundary (if any): 0 Distance: 5350m - Deepings Town Centre % Overlap with Site Boundary (if any): Distance: 183m - Greatford Recreation Ground % Overlap with Site Boundary (if any):
Primary Service – Primary School Primary Service – Secondary School/College Primary Service – Surgery Town Centre Open Space TRANSPORTATION	No. of Shops within Site Boundary (if any): 0 Distance: 3376m No. of Primary Schools within Site Boundary (if any): 0 Distance: 6599m No. of Secondary Schools/Colleges within Site Boundary (if any): 0 Distance: 5219m No. of Surgeries within Site Boundary (if any): 0 Distance: 5350m - Deepings Town Centre % Overlap with Site Boundary (if any): Distance: 183m - Greatford Recreation Ground % Overlap with Site Boundary (if any): Distance: 3011m Distance: 154m
Primary Service – Primary School Primary Service – Secondary School/College Primary Service – Surgery Town Centre Open Space TRANSPORTATION Bus Route Bus Stop	No. of Shops within Site Boundary (if any): 0 Distance: 3376m No. of Primary Schools within Site Boundary (if any): 0 Distance: 6599m No. of Secondary Schools/Colleges within Site Boundary (if any): 0 Distance: 5219m No. of Surgeries within Site Boundary (if any): 0 Distance: 5350m - Deepings Town Centre % Overlap with Site Boundary (if any): Distance: 183m - Greatford Recreation Ground % Overlap with Site Boundary (if any): Distance: 3011m Distance: 154m No. of Bus Stops within Site Boundary (if any): 0
Primary Service – Primary School Primary Service – Secondary School/College Primary Service – Surgery Town Centre Open Space TRANSPORTATION Bus Route	No. of Shops within Site Boundary (if any): 0 Distance: 3376m No. of Primary Schools within Site Boundary (if any): 0 Distance: 6599m No. of Secondary Schools/Colleges within Site Boundary (if any): 0 Distance: 5219m No. of Surgeries within Site Boundary (if any): 0 Distance: 5350m - Deepings Town Centre % Overlap with Site Boundary (if any): Distance: 183m - Greatford Recreation Ground % Overlap with Site Boundary (if any): Distance: 3011m Distance: 154m No. of Bus Stops within Site Boundary (if any): 0 Distance: 7747m
Primary Service – Primary School Primary Service – Secondary School/College Primary Service – Surgery Town Centre Open Space TRANSPORTATION Bus Route Bus Stop	No. of Shops within Site Boundary (if any): 0 Distance: 3376m No. of Primary Schools within Site Boundary (if any): 0 Distance: 6599m No. of Secondary Schools/Colleges within Site Boundary (if any): 0 Distance: 5219m No. of Surgeries within Site Boundary (if any): 0 Distance: 5350m - Deepings Town Centre % Overlap with Site Boundary (if any): Distance: 183m - Greatford Recreation Ground % Overlap with Site Boundary (if any): Distance: 3011m Distance: 154m No. of Bus Stops within Site Boundary (if any): 0

Notes:

* Distances from sites to constraints have been calculated from a single point at the centre of each site boundary

** % Overlaps and Point Counts have been generated using the full extent of the site boundary of each site

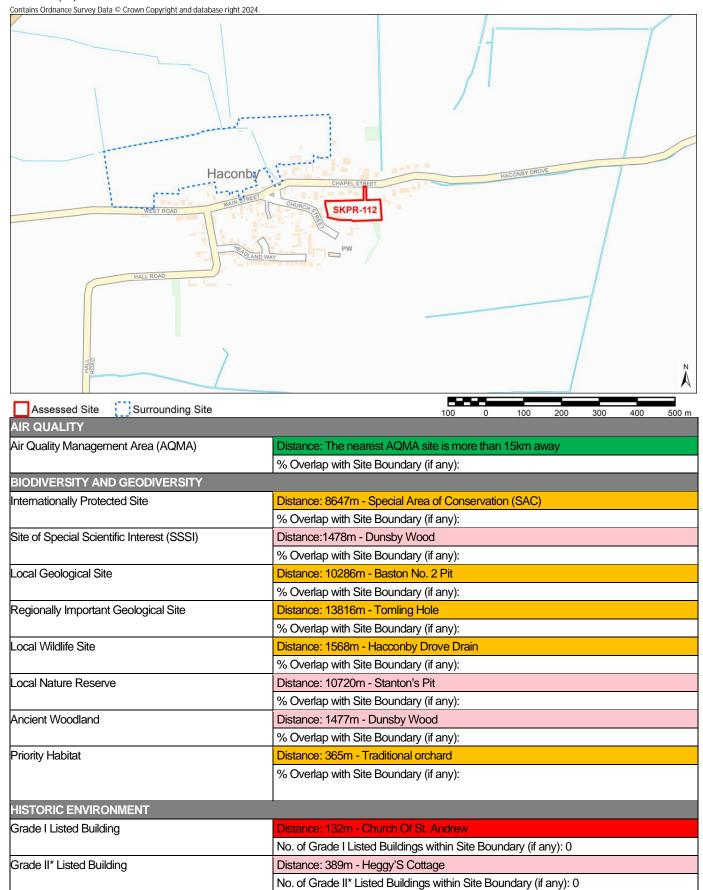
^{***} In cases where % Overlap is 0 this means the constraint is **adjacent** to the site. Sites with no overlaps will be left blank

Site Name Land at Chapel Street, Haconby

Site Area (ha) 0.81

Grade II Listed Building

Scheduled Monument



Distance: 50m - Manor House

Distance: 1485m - Dunsby village cross
% Overlap with Site Boundary (if any):

No. of Grade II Listed Buildings within Site Boundary (if any): 0

Conservation Area	Distance: 1213m - Dunsby Conservation Area
	% Overlap with Site Boundary (if any):
Registered Park and Garden	Distance: 6269m - Grimsthorpe Castle
	% Overlap with Site Boundary (if any):
LANDSCAPE	
Tree Preservation Order (TPO)	Distance: 1267m - 106- Dunsby
	No. of TPO's within Site Boundary (if any): 0
	D: 400
Flood Zone 2	Distance: 426
	% Overlap with Site Boundary (if any):
Flood Zone 3	Distance: 430
	% Overlap with Site Boundary (if any):
LAND, SOIL, AND WATER RESOURCES	
Agricultural Land Classification – Grade I	% Overlap with Site Boundary (if any): No Overlap with Grade 1 Agricultural Land
Agricultural Land Classification – Grade II	% Overlap with Site Boundary (if any): 100% - Overlap with Grade 2 Agricultural Land
Agricultural Land Classification – Grade III	% Overlap with Site Boundary (if any): No Overlap with Grade 3 Agricultural Land
Mineral Safeguarding Area	% Overlap with Site Boundary (if any):
Mineral Consultation Area	% Overlap with Site Boundary (if any):
River	Distance: 641m
	% Overlap with Site Boundary (if any):
Source Protection Zone	% Overlap with Site Boundary (if any): Direct overlap with Source Protection Zones 2/2c and/or 3
COMMUNITY WELLBEING	
Employment Site	Distance: 4863m - SKLP277
	% Overlap with Site Boundary (if any):
Primary Service - Shop	Distance: 1830m
	No. of Shops within Site Boundary (if any): 0
Primary Service – Primary School	Distance: 1578m
	No. of Primary Schools within Site Boundary (if any): 0
Primary Service – Secondary School/College	Distance: 4643m
, ,	No. of Secondary Schools/Colleges within Site Boundary (if any): 0
1	
Primary Service – Surgery	Distance: 4584m
Primary Service – Surgery	Distance: 4584m No. of Surgeries within Site Boundary (if any): 0
Primary Service – Surgery Town Centre	
	No. of Surgeries within Site Boundary (if any): 0
	No. of Surgeries within Site Boundary (if any): 0 Distance: 5004m - Bourne Town Centre
Town Centre	No. of Surgeries within Site Boundary (if any): 0 Distance: 5004m - Bourne Town Centre % Overlap with Site Boundary (if any):
Town Centre	No. of Surgeries within Site Boundary (if any): 0 Distance: 5004m - Bourne Town Centre % Overlap with Site Boundary (if any): Distance: 89m - Parish Church
Town Centre Open Space	No. of Surgeries within Site Boundary (if any): 0 Distance: 5004m - Bourne Town Centre % Overlap with Site Boundary (if any): Distance: 89m - Parish Church
Town Centre Open Space TRANSPORTATION	No. of Surgeries within Site Boundary (if any): 0 Distance: 5004m - Bourne Town Centre % Overlap with Site Boundary (if any): Distance: 89m - Parish Church % Overlap with Site Boundary (if any):
Town Centre Open Space TRANSPORTATION Bus Route	No. of Surgeries within Site Boundary (if any): 0 Distance: 5004m - Bourne Town Centre % Overlap with Site Boundary (if any): Distance: 89m - Parish Church % Overlap with Site Boundary (if any): Distance: 392m
Town Centre Open Space TRANSPORTATION Bus Route	No. of Surgeries within Site Boundary (if any): 0 Distance: 5004m - Bourne Town Centre % Overlap with Site Boundary (if any): Distance: 89m - Parish Church % Overlap with Site Boundary (if any): Distance: 392m Distance: 384m
Town Centre Open Space TRANSPORTATION Bus Route Bus Stop	No. of Surgeries within Site Boundary (if any): 0 Distance: 5004m - Bourne Town Centre % Overlap with Site Boundary (if any): Distance: 89m - Parish Church % Overlap with Site Boundary (if any): Distance: 392m Distance: 384m No. of Bus Stops within Site Boundary (if any): 0

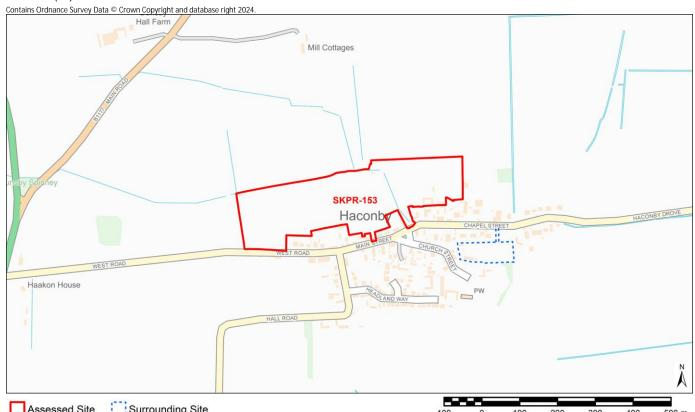
Notes:

* Distances from sites to constraints have been calculated from a single point at the centre of each site boundary

** % Overlaps and Point Counts have been generated using the full extent of the site boundary of each site

*** In cases where % Overlap is 0 this means the constraint is **adjacent** to the site. Sites with no overlaps will be left blank

Site Name Land off North of Haconby



	Α.
Assessed Site Surrounding Site	100 0 100 200 300 400 500 m
AIR QUALITY	
Air Quality Management Area (AQMA)	Distance: The nearest AQMA site is more than 15km away
	% Overlap with Site Boundary (if any):
BIODIVERSITY AND GEODIVERSITY	
Internationally Protected Site	Distance: 8640m - Special Area of Conservation (SAC)
	% Overlap with Site Boundary (if any):
Site of Special Scientific Interest (SSSI)	Distance:1086m - Dunsby Wood
	% Overlap with Site Boundary (if any):
Local Geological Site	Distance: 10518m - Baston No. 2 Pit
	% Overlap with Site Boundary (if any):
Regionally Important Geological Site	Distance: 13442m - Tomling Hole
	% Overlap with Site Boundary (if any):
Local Wildlife Site	Distance: 1919m - Hacconby Drove Drain
	% Overlap with Site Boundary (if any):
Local Nature Reserve	Distance: 10594m - Stanton's Pit
	% Overlap with Site Boundary (if any):
Ancient Woodland	Distance: 1085m - Dunsby Wood
	% Overlap with Site Boundary (if any):
Priority Habitat	Distance: 309m - Traditional orchard
	% Overlap with Site Boundary (if any):
HISTORIC ENVIRONMENT	
Grade I Listed Building	Distance: 404m - Church Of St. Andrew
	No. of Grade I Listed Buildings within Site Boundary (if any): 0
Grade II* Listed Building	Distance: 299m - Heggy'S Cottage
	No. of Grade II* Listed Buildings within Site Boundary (if any): 0
Grade II Listed Building	Distance: 160m - Farmbuilding To West Of Number 3 Chapel Lane
	No. of Grade II Listed Buildings within Site Boundary (if any): 0
Scheduled Monument	Distance: 1362m - Dunsby village cross
	% Overlap with Site Boundary (if any):

Public Right of Way (PROW)	Distance: 19m - Haconby TF 12 NW
	No. of Train Stations within Site Boundary (if any): 0
Train Station	Distance: 14266m
	No. of Bus Stops within Site Boundary (if any): 0
Bus Stop	Distance: 161m
Bus Route	Distance: 150m
TRANSPORTATION	
	% Overlap with Site Boundary (if any):
Open Space	Distance: 326m - Cemetery Extension
	% Overlap with Site Boundary (if any):
Town Centre	Distance: 5070m - Bourne Town Centre
, g ,	No. of Surgeries within Site Boundary (if any): 0
Primary Service – Surgery	Distance: 4645m
,,,	No. of Secondary Schools/Colleges within Site Boundary (if any): 0
Primary Service – Secondary School/College	Distance: 4741m
	No. of Primary Schools within Site Boundary (if any): 0
Primary Service – Primary School	Distance: 1584m
,	No. of Shops within Site Boundary (if any): 0
Primary Service - Shop	Distance: 1724m
	% Overlap with Site Boundary (if any):
Employment Site	Distance: 5031m - SKLP277
COMMUNITY WELLBEING	
Source Protection Zone	% Overlap with Site Boundary (if any): Direct overlap with Source Protection Zones 2/20 and/or 3
	% Overlap with Site Boundary (if any):
River	Distance: 1030m
Mineral Consultation Area	% Overlap with Site Boundary (if any):
Mineral Safeguarding Area	% Overlap with Site Boundary (if any):
Agricultural Land Classification – Grade III	% Overlap with Site Boundary (if any): 67% - Overlap with Grade 3 Agricultural Land
Agricultural Land Classification – Grade II	% Overlap with Site Boundary (if any): 33% - Overlap with Grade 2 Agricultural Land
Agricultural Land Classification – Grade I	% Overlap with Site Boundary (if any): No Overlap with Grade 1 Agricultural Land
LAND, SOIL, AND WATER RESOURCES	
	% Overlap with Site Boundary (if any):
Flood Zone 3	Distance: 473
	% Overlap with Site Boundary (if any):
Flood Zone 2	Distance: 468
	1
(-)	No. of TPO's within Site Boundary (if any): 0
Tree Preservation Order (TPO)	Distance: 1167m - 106- Dunsby
LANDSCAPE	
	% Overlap with Site Boundary (if any):
Registered Park and Garden	% Overlap with Site Boundary (if any): Distance: 5989m - Grimsthorpe Castle
	1% Overlan with Site Bolingary (it any).

Notes:

* Distances from sites to constraints have been calculated from a single point at the centre of each site boundary

** % Overlaps and Point Counts have been generated using the full extent of the site boundary of each site

*** In cases where % Overlap is 0 this means the constraint is **adjacent** to the site. Sites with no overlaps will be left blank

Site Name Hanthorpe Farmyard, Stainfield Road



Assessed Site Surrounding Site	100 0 100 200 300 400 500 m
AIR QUALITY	
Air Quality Management Area (AQMA)	Distance: The nearest AQMA site is more than 15km away
	% Overlap with Site Boundary (if any):
BIODIVERSITY AND GEODIVERSITY	
Internationally Protected Site	Distance: 6322m - Special Area of Conservation (SAC)
	% Overlap with Site Boundary (if any):
Site of Special Scientific Interest (SSSI)	Distance:1526m - Dunsby Wood
	% Overlap with Site Boundary (if any):
Local Geological Site	Distance: 8380m - Stanton's Pit
	% Overlap with Site Boundary (if any):
Regionally Important Geological Site	Distance: 11719m - Tomling Hole
	% Overlap with Site Boundary (if any):
Local Wildlife Site	Distance: 573m - Hanthorpe Road Verges
	% Overlap with Site Boundary (if any):
Local Nature Reserve	Distance: 8380m - Stanton's Pit
	% Overlap with Site Boundary (if any):
Ancient Woodland	Distance: 965m - Bourne/Fox/Pillow Woods
	% Overlap with Site Boundary (if any):
Priority Habitat	Distance: 307m - Good quality semi-improved grassland
	% Overlap with Site Boundary (if any):
HISTORIC ENVIRONMENT	
Grade I Listed Building	Distance: 1332m - Church Of St John The Baptist
	No. of Grade I Listed Buildings within Site Boundary (if any): 0
Grade II* Listed Building	Distance: 2167m - Heggy'S Cottage
	No. of Grade II* Listed Buildings within Site Boundary (if any): 0
Grade II Listed Building	Distance: 147m - Harby House
	No. of Grade II Listed Buildings within Site Boundary (if any): 0
Scheduled Monument	Distance: 2707m - Car Dyke, S of Dyke
	% Overlap with Site Boundary (if any):

Conservation Area	Distance: 718m - Morton Conservation Area
	% Overlap with Site Boundary (if any):
Registered Park and Garden	Distance: 3739m - Grimsthorpe Castle
	% Overlap with Site Boundary (if any):
LANDSCAPE	
Tree Preservation Order (TPO)	Distance: 161m - 146- Morton
, ,	No. of TPO's within Site Boundary (if any): 0
Flood Zone 2	Distance: 617
	% Overlap with Site Boundary (if any):
Flood Zone 3	Distance: 620
	% Overlap with Site Boundary (if any):
LAND, SOIL, AND WATER RESOURCES	
Agricultural Land Classification – Grade I	% Overlap with Site Boundary (if any): No Overlap with Grade 1 Agricultural Land
Agricultural Land Classification – Grade II	% Overlap with Site Boundary (if any): No Overlap with Grade 2 Agricultural Land
Agricultural Land Classification – Grade III	% Overlap with Site Boundary (if any): 100% - Overlap with Grade 3 Agricultural Land
Mineral Safeguarding Area	% Overlap with Site Boundary (if any):
Mineral Consultation Area	% Overlap with Site Boundary (if any):
River	Distance: 2508m
	% Overlap with Site Boundary (if any):
Source Protection Zone	% Overlap with Site Boundary (if any): Direct overlap with Source Protection Zones 2/2c and/or 3
COMMUNITY WELLBEING	
Employment Site	Distance: 4346m - SKLP277
	% Overlap with Site Boundary (if any):
Primary Service - Shop	Distance: 807m
	No. of Shops within Site Boundary (if any): 0
Primary Service – Primary School	Distance: 1535m
	No. of Primary Schools within Site Boundary (if any): 0
Primary Service – Secondary School/College	Distance: 3699m
	No. of Secondary Schools/Colleges within Site Boundary (if any): 0
Primary Service – Surgery	Distance: 3399m
	No. of Surgeries within Site Boundary (if any): 0
Town Centre	Distance: 3793m - Bourne Town Centre
	% Overlap with Site Boundary (if any):
Open Space	Distance: 515m - The Crescent Recreation Ground
	% Overlap with Site Boundary (if any):
TRANSPORTATION	
Bus Route	Distance: 43m
Bus Stop	Distance: 140m
	No. of Bus Stops within Site Boundary (if any): 0
Train Station	Distance: Train station further than 15kmm
	No. of Train Stations within Site Boundary (if any): 0
Public Right of Way (PROW)	Distance: 53m - Fp joining Stainfield Road with Folkingham Road

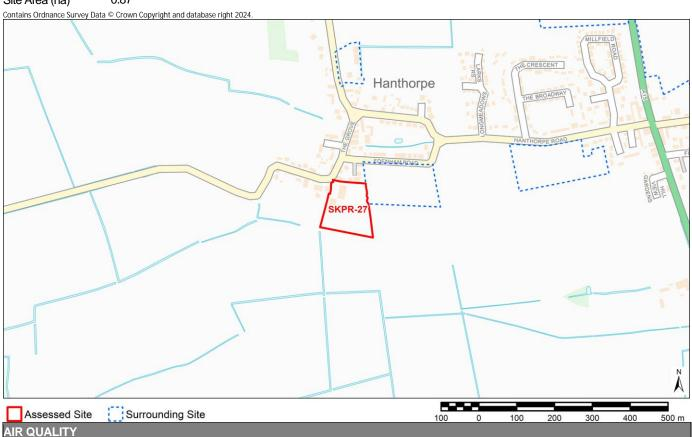
Notes:

* Distances from sites to constraints have been calculated from a single point at the centre of each site boundary

** % Overlaps and Point Counts have been generated using the full extent of the site boundary of each site

*** In cases where % Overlap is 0 this means the constraint is **adjacent** to the site. Sites with no overlaps will be left blank

Site Name Brackens Farmyard, Hanthorpe



Assessed Site Surrounding Site	100 0 100 200 300 400 500 m
AIR QUALITY	
Air Quality Management Area (AQMA)	Distance: The nearest AQMA site is more than 15km away
	% Overlap with Site Boundary (if any):
BIODIVERSITY AND GEODIVERSITY	
Internationally Protected Site	Distance: 6111m - Special Area of Conservation (SAC)
	% Overlap with Site Boundary (if any):
Site of Special Scientific Interest (SSSI)	Distance:1907m - Dunsby Wood
	% Overlap with Site Boundary (if any):
Local Geological Site	Distance: 8063m - Stanton's Pit
	% Overlap with Site Boundary (if any):
Regionally Important Geological Site	Distance: 11782m - Tomling Hole
	% Overlap with Site Boundary (if any):
Local Wildlife Site	Distance: 511m - Hanthorpe Road Verges
	% Overlap with Site Boundary (if any):
Local Nature Reserve	Distance: 8063m - Stanton's Pit
	% Overlap with Site Boundary (if any):
Ancient Woodland	Distance: 597m - Bourne/Fox/Pillow Woods
	% Overlap with Site Boundary (if any):
Priority Habitat	Distance: 119m - Good quality semi-improved grassland
	% Overlap with Site Boundary (if any):
HISTORIC ENVIRONMENT	
Grade I Listed Building	Distance: 1356m - Church Of St John The Baptist
	No. of Grade I Listed Buildings within Site Boundary (if any): 0
Grade II* Listed Building	Distance: 2385m - Heggy'S Cottage
	No. of Grade II* Listed Buildings within Site Boundary (if any): 0
Grade II Listed Building	Distance: 196m - Grove House
	No. of Grade II Listed Buildings within Site Boundary (if any): 0
Scheduled Monument	Distance: 2460m - Car Dyke, S of Dyke
	% Overlap with Site Boundary (if any):

Conservation Area	Distance: 732m - Morton Conservation Area
	% Overlap with Site Boundary (if any):
Registered Park and Garden	Distance: 3630m - Grimsthorpe Castle
	% Overlap with Site Boundary (if any):
LANDSCAPE	
Tree Preservation Order (TPO)	Distance: 169m - 146- Morton
	No. of TPO's within Site Boundary (if any): 0
Flood Zone 2	Distance: 634
	% Overlap with Site Boundary (if any):
Flood Zone 3	Distance: 637
	% Overlap with Site Boundary (if any):
LAND, SOIL, AND WATER RESOURCES	
Agricultural Land Classification – Grade I	% Overlap with Site Boundary (if any): No Overlap with Grade 1 Agricultural Land
Agricultural Land Classification – Grade II	% Overlap with Site Boundary (if any): No Overlap with Grade 2 Agricultural Land
Agricultural Land Classification – Grade III	% Overlap with Site Boundary (if any): 100% - Overlap with Grade 3 Agricultural Land
Mineral Safeguarding Area	% Overlap with Site Boundary (if any):
Mineral Consultation Area	% Overlap with Site Boundary (if any):
River	Distance: 2435m
	% Overlap with Site Boundary (if any):
Source Protection Zone	% Overlap with Site Boundary (if any): Direct overlap with Source Protection Zones 2/20 and/or 3
COMMUNITY WELLBEING	
Employment Site	Distance: 4024m - SKLP236
	% Overlap with Site Boundary (if any):
Primary Service - Shop	Distance: 818m
	No. of Shops within Site Boundary (if any): 0
Primary Service – Primary School	Distance: 1546m
	No. of Primary Schools within Site Boundary (if any): 0
Primary Service – Secondary School/College	Distance: 3359m
	No. of Secondary Schools/Colleges within Site Boundary (if any): 0
Primary Service – Surgery	Distance: 3042m
	No. of Surgeries within Site Boundary (if any): 0
Town Centre	Distance: 3430m - Bourne Town Centre
	% Overlap with Site Boundary (if any):
Open Space	Distance: 673m - The Crescent Recreation Ground
	% Overlap with Site Boundary (if any):
TRANSPORTATION	
Bus Route	Distance: 229m
Bus Stop	Distance: 245m
	No. of Bus Stops within Site Boundary (if any): 0
Train Station	Distance: Train station further than 15kmm
	No. of Train Stations within Site Boundary (if any): 0
Public Right of Way (PROW)	Distance: 54m - Fp off Clipseygate Lane South of Hanthorpe joining Fp 16 going i

Notes:

* Distances from sites to constraints have been calculated from a single point at the centre of each site boundary

** % Overlaps and Point Counts have been generated using the full extent of the site boundary of each site

*** In cases where % Overlap is 0 this means the constraint is **adjacent** to the site. Sites with no overlaps will be left blank

Site Name Land to the south of Main Street, Hougham



	A
Assessed Site	100 0 100 200 300 400 500 m
AIR QUALITY	
Air Quality Management Area (AQMA)	Distance: 8139m - South Kesteven District Council No 6
	% Overlap with Site Boundary (if any):
BIODIVERSITY AND GEODIVERSITY	
Internationally Protected Site	Distance: The nearest internationally protected site is more than 15km away
	% Overlap with Site Boundary (if any):
Site of Special Scientific Interest (SSSI)	Distance:4836m - Allington Meadows
	% Overlap with Site Boundary (if any):
Local Geological Site	Distance: 7796m - Sudbrook Sand and Gravel Pit
	% Overlap with Site Boundary (if any):
Regionally Important Geological Site	Distance: 13392m - Harlaxton No 4 (Hungerton) Quarry
	% Overlap with Site Boundary (if any):
Local Wildlife Site	Distance: 1172m - Marston Grassland and Marsh
	% Overlap with Site Boundary (if any):
Local Nature Reserve	Distance: 13260m - Devon Park Pastures
	% Overlap with Site Boundary (if any):
Ancient Woodland	Distance: 5670m - Minnetts Wood
	% Overlap with Site Boundary (if any):
Priority Habitat	Distance: 116m - Traditional orchard
	% Overlap with Site Boundary (if any):
HISTORIC ENVIRONMENT	
Grade I Listed Building	Distance: 564m - Church Of All Saints
	No. of Grade I Listed Buildings within Site Boundary (if any): 0
Grade II* Listed Building	Distance: 430m - Hougham Manor House
	No. of Grade II* Listed Buildings within Site Boundary (if any): 0
Grade II Listed Building	Distance: 599m - Old Rectory
	No. of Grade II Listed Buildings within Site Boundary (if any): 0
Scheduled Monument	Distance: 636m - Churchyard cross, St Mary's churchyard
	% Overlap with Site Boundary (if any):

Conservation Area	Distance: 3286m - Hough-On-The-Hill Conservation Area
	% Overlap with Site Boundary (if any):
Registered Park and Garden	Distance: 623m - Marston Hall
	% Overlap with Site Boundary (if any):
LANDSCAPE	
Tree Preservation Order (TPO)	Distance: 595m - 242- Marston
·	No. of TPO's within Site Boundary (if any): 0
Flood Zone 2	Distance: 42
	% Overlap with Site Boundary (if any): 1
Flood Zone 3	Distance: 89
	% Overlap with Site Boundary (if any): 1
LAND, SOIL, AND WATER RESOURCES	
Agricultural Land Classification – Grade I	% Overlap with Site Boundary (if any): No Overlap with Grade 1 Agricultural Land
Agricultural Land Classification – Grade II	% Overlap with Site Boundary (if any): No Overlap with Grade 2 Agricultural Land
Agricultural Land Classification – Grade III	% Overlap with Site Boundary (if any): 100% - Overlap with Grade 3 Agricultural Land
Mineral Safeguarding Area	% Overlap with Site Boundary (if any):
Mineral Consultation Area	% Overlap with Site Boundary (if any):
River	Distance: 285m
	% Overlap with Site Boundary (if any):
Source Protection Zone	% Overlap with Site Boundary (if any): No overlap with Source Protection Zones
COMMUNITY WELLBEING	
Employment Site	Distance: 6848m - Roseland
1 1, 1 1 1 1	% Overlap with Site Boundary (if any):
Primary Service - Shop	Distance: 671m
·	No. of Shops within Site Boundary (if any): 0
Primary Service – Primary School	Distance: 708m
	No. of Primary Schools within Site Boundary (if any): 0
Primary Service – Secondary School/College	Distance: 7571m
	No. of Secondary Schools/Colleges within Site Boundary (if any): 0
Primary Service – Surgery	Distance: 5965m
	No. of Surgeries within Site Boundary (if any): 0
Town Centre	Distance: 8393m - Grantham Town Centre
	% Overlap with Site Boundary (if any):
Open Space	Distance: 211m - Main Street
	% Overlap with Site Boundary (if any):
TRANSPORTATION	
Bus Route	Distance: 39m
Bus Stop	Distance: 319m
·	No. of Bus Stops within Site Boundary (if any): 0
Train Station	Distance: 9207m
	No. of Train Stations within Site Boundary (if any): 0
Public Right of Way (PROW)	Distance: 188m - Fp off Frinkley Lane towards railway
Public Right of Way (PROW)	Distance: 188m - Fp off Frinkley Lane towards railway

Notes:

* Distances from sites to constraints have been calculated from a single point at the centre of each site boundary

** % Overlaps and Point Counts have been generated using the full extent of the site boundary of each site

*** In cases where % Overlap is 0 this means the constraint is **adjacent** to the site. Sites with no overlaps will be left blank

Site Name Land West of Old Post Lane, North Witham



Assessed Site	100 0 100 200 300 400 500 m
AIR QUALITY	
Air Quality Management Area (AQMA)	Distance: 12977m - South Kesteven District Council No 6
	% Overlap with Site Boundary (if any):
BIODIVERSITY AND GEODIVERSITY	
Internationally Protected Site	Distance: 10773m - Special Area of Conservation (SAC)
	% Overlap with Site Boundary (if any):
Site of Special Scientific Interest (SSSI)	Distance:3933m - Cribb's Lodge Meadows
	% Overlap with Site Boundary (if any):
Local Geological Site	Distance: 2765m - South Witham Quarry
	% Overlap with Site Boundary (if any):
Regionally Important Geological Site	Distance: 1708m - Colsterworth No 2 Quarry Extension, Crossway Farm, Stainby
	% Overlap with Site Boundary (if any):
Local Wildlife Site	Distance: 223m - North Witham Road Verges, West
	% Overlap with Site Boundary (if any):
Local Nature Reserve	Distance: 11782m - Stanton's Pit
	% Overlap with Site Boundary (if any):
Ancient Woodland	Distance: 1818m - Twyford Forest
	% Overlap with Site Boundary (if any):
Priority Habitat	Distance: 284m - Deciduous woodland
	% Overlap with Site Boundary (if any):
HISTORIC ENVIRONMENT	
Grade I Listed Building	Distance: 271m - Church Of St Mary
	No. of Grade I Listed Buildings within Site Boundary (if any): 0
Grade II* Listed Building	Distance: 2484m - Chapel Cottage
	No. of Grade II* Listed Buildings within Site Boundary (if any): 0
Grade II Listed Building	Distance: 154m - Old Rectory
	No. of Grade II Listed Buildings within Site Boundary (if any): 0
Scheduled Monument	Distance: 253m - Churchyard cross, St Mary's churchyard
	% Overlap with Site Boundary (if any):

Conservation Area	Distance: 2260m - Woolthorpe By Colsterworth Conservation Area
	% Overlap with Site Boundary (if any):
Registered Park and Garden	Distance: 3474m - Easton Park
	% Overlap with Site Boundary (if any):
LANDSCAPE	
Tree Preservation Order (TPO)	Distance: 47m - 243- North Witham
, ,	No. of TPO's within Site Boundary (if any): 0
Flood Zone 2	Distance: 297
	% Overlap with Site Boundary (if any):
Flood Zone 3	Distance: 301
	% Overlap with Site Boundary (if any):
LAND, SOIL, AND WATER RESOURCES	
Agricultural Land Classification – Grade I	% Overlap with Site Boundary (if any): No Overlap with Grade 1 Agricultural Land
Agricultural Land Classification – Grade II	% Overlap with Site Boundary (if any): No Overlap with Grade 2 Agricultural Land
Agricultural Land Classification – Grade III	% Overlap with Site Boundary (if any): 100% - Overlap with Grade 3 Agricultural Land
Mineral Safeguarding Area	% Overlap with Site Boundary (if any): Limestone Mineral Safeguarding Area (100% Overlap)
Mineral Consultation Area	% Overlap with Site Boundary (if any):
River	Distance: 304m
	% Overlap with Site Boundary (if any):
Source Protection Zone	% Overlap with Site Boundary (if any): No overlap with Source Protection Zones
COMMUNITY WELLBEING	
Employment Site	Distance: 10629m - SKLP323
	% Overlap with Site Boundary (if any):
Primary Service - Shop	Distance: 2190m
	No. of Shops within Site Boundary (if any): 0
Primary Service – Primary School	Distance: 2268m
	No. of Primary Schools within Site Boundary (if any): 0
Primary Service – Secondary School/College	Distance: 8069m
	No. of Secondary Schools/Colleges within Site Boundary (if any): 0
Primary Service – Surgery	Distance: 2245m
	No. of Surgeries within Site Boundary (if any): 0
Town Centre	Distance: 13495m - Grantham Town Centre
	% Overlap with Site Boundary (if any):
Open Space	Distance: 24m - North Witham Recreation Ground % Overlap with Site Boundary (if any): 1
TRANSPORTATION	% Overlap with Site boundary (if any). I
Bus Route	Distance: 34m
Bus Stop	Distance: 87m
Duo Otop	No. of Bus Stops within Site Boundary (if any): 0
Train Station	Distance: 12005m
Train Station	No. of Train Stations within Site Boundary (if any): 0
Public Right of Way (PROW)	Distance: 41m - Fp linking FP 5 with North Witham
IPLIDIC RIGHT OF WAY (PROW)	

Notes:

* Distances from sites to constraints have been calculated from a single point at the centre of each site boundary

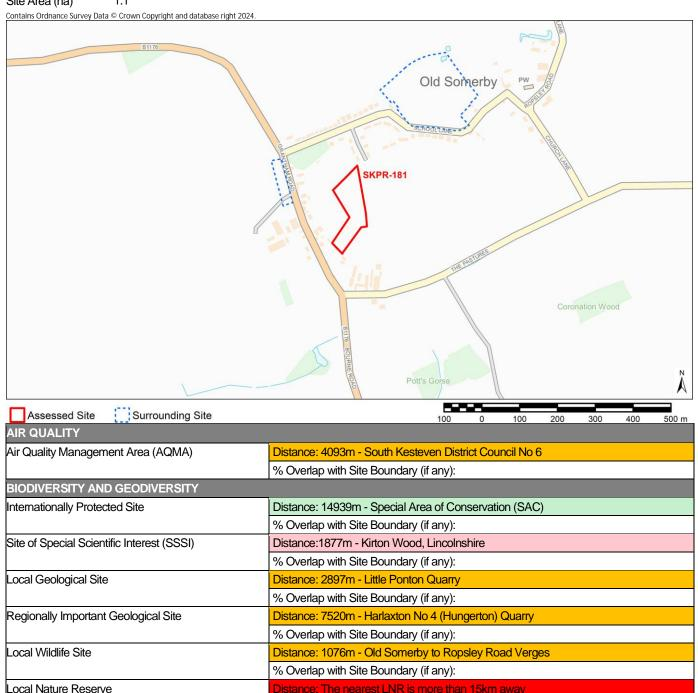
** % Overlaps and Point Counts have been generated using the full extent of the site boundary of each site

^{***} In cases where % Overlap is 0 this means the constraint is **adjacent** to the site. Sites with no overlaps will be left blank

Site Name Old Somerby - Site 3

Site Area (ha) 1.1

Ancient Woodland



	% Overlap with Site Boundary (if any):
Priority Habitat	Distance: 329m - Good quality semi-improved grassland
	% Overlap with Site Boundary (if any):
HISTORIC ENVIRONMENT	
Grade I Listed Building	Distance: 3042m - Church Of St. Andrew
	No. of Grade I Listed Buildings within Site Boundary (if any): 0
Grade II* Listed Building	Distance: 567m - Church Of St Mary Magdalene
	No. of Grade II* Listed Buildings within Site Boundary (if any): 0
Grade II Listed Building	Distance: 140m - The Old Farm House
	No. of Grade II Listed Buildings within Site Boundary (if any): 0
Scheduled Monument	Distance: 3141m - Norman manor house (12th century)
	% Overlap with Site Boundary (if any):

% Overlap with Site Boundary (if any):

Distance: 1079m - Ropsley Rise Wood

Conservation Area	Distance: 3178m - Ropsley Conservation Area
	% Overlap with Site Boundary (if any):
Registered Park and Garden	Distance: 4428m - Belton House
	% Overlap with Site Boundary (if any):
LANDSCAPE	
Tree Preservation Order (TPO)	Distance: 137m - 187- Old Somerby
	No. of TPO's within Site Boundary (if any): 0
Flood Zone 2	Distance: 390
	% Overlap with Site Boundary (if any):
Flood Zone 3	Distance: 390
	% Overlap with Site Boundary (if any):
LAND, SOIL, AND WATER RESOURCES	
Agricultural Land Classification – Grade I	% Overlap with Site Boundary (if any): No Overlap with Grade 1 Agricultural Land
Agricultural Land Classification – Grade II	% Overlap with Site Boundary (if any): No Overlap with Grade 2 Agricultural Land
Agricultural Land Classification – Grade III	% Overlap with Site Boundary (if any): 100% - Overlap with Grade 3 Agricultural Land
Mineral Safeguarding Area	% Overlap with Site Boundary (if any): Limestone Mineral Safeguarding Area (100% Overlap)
Mineral Consultation Area	% Overlap with Site Boundary (if any):
River	Distance: 3041m
	% Overlap with Site Boundary (if any):
Source Protection Zone	% Overlap with Site Boundary (if any): Direct overlap with Source Protection Zones 2/2c and/or 3
COMMUNITY WELLBEING	
Employment Site	Distance: 3970m - SKLP323
	% Overlap with Site Boundary (if any):
Primary Service - Shop	Distance: 4178m
	No. of Shops within Site Boundary (if any): 0
Primary Service – Primary School	Distance: 3128m
	No. of Primary Schools within Site Boundary (if any): 0
Primary Service – Secondary School/College	Distance: 4449m
	No. of Secondary Schools/Colleges within Site Boundary (if any): 0
Primary Service – Surgery	Distance: 4182m
	No. of Surgeries within Site Boundary (if any): 0
Town Centre	Distance: 4670m - Grantham Town Centre
	% Overlap with Site Boundary (if any):
Open Space	Distance: 0m - Pasture
	% Overlap with Site Boundary (if any): 98
TRANSPORTATION	
Bus Route	Distance: 132m
Bus Stop	Distance: 136m
	No. of Bus Stops within Site Boundary (if any): 0
Train Station	Distance: 4907m
	No. of Train Stations within Site Boundary (if any): 0
Public Right of Way (PROW)	Distance: 67m - Old Somerby

Notes:

* Distances from sites to constraints have been calculated from a single point at the centre of each site boundary ** % Overlaps and Point Counts have been generated using the full extent of the site boundary of each site

^{***} In cases where % Overlap is 0 this means the constraint is **adjacent** to the site. Sites with no overlaps will be left blank

Site Name Old Somerby - Site 2/2A



	THE PASSAGES
Assessed Site Surrounding Site	100 0 100 200 300 400 500 m
AIR QUALITY	100 0 100 200 300 400 300 III
Air Quality Management Area (AQMA)	Distance: 4216m - South Kesteven District Council No 6
	% Overlap with Site Boundary (if any):
BIODIVERSITY AND GEODIVERSITY	
Internationally Protected Site	Distance: The nearest internationally protected site is more than 15km away
	% Overlap with Site Boundary (if any):
Site of Special Scientific Interest (SSSI)	Distance:1778m - Kirton Wood, Lincolnshire
	% Overlap with Site Boundary (if any):
Local Geological Site	Distance: 3205m - Little Ponton Quarry
	% Overlap with Site Boundary (if any):
Regionally Important Geological Site	Distance: 7833m - Harlaxton No 4 (Hungerton) Quarry
	% Overlap with Site Boundary (if any):
Local Wildlife Site	Distance: 711m - Old Somerby to Ropsley Road Verges
	% Overlap with Site Boundary (if any):
Local Nature Reserve	Distance: The nearest LNR is more than 15km away
	% Overlap with Site Boundary (if any):
Ancient Woodland	Distance: 712m - Ropsley Rise Wood
	% Overlap with Site Boundary (if any):
Priority Habitat	Distance: 265m - Lowland calcareous grassland
	% Overlap with Site Boundary (if any):
HISTORIC ENVIRONMENT	
Grade I Listed Building	Distance: 3052m - Church Of St Peter
3	No. of Grade I Listed Buildings within Site Boundary (if any): 0
Grade II* Listed Building	Distance: 255m - Church Of St Mary Magdalene
Julian II Julian Julian Ig	No. of Grade II* Listed Buildings within Site Boundary (if any): 0
Grade II Listed Building	Distance: 199m - The Old Rectory
Ĭ	No. of Grade II Listed Buildings within Site Boundary (if any): 0
Scheduled Monument	Distance: 3373m - Norman manor house (12th century)
	% Overlap with Site Boundary (if any):

Conservation Area	Distance: 2924m - Ropsley Conservation Area
CONSTRUCTIVITIES	% Overlap with Site Boundary (if any):
Registered Park and Garden	Distance: 4279m - Belton House
	% Overlap with Site Boundary (if any):
LANDSCAPE	, coronal time concerning (i. a. y).
Tree Preservation Order (TPO)	Distance: 168m - 265- Old Somerby
,	No. of TPO's within Site Boundary (if any): 0
Flood Zone 2	Distance: 341
	% Overlap with Site Boundary (if any):
Flood Zone 3	Distance: 341
	% Overlap with Site Boundary (if any):
LAND, SOIL, AND WATER RESOURCES	
Agricultural Land Classification – Grade I	% Overlap with Site Boundary (if any): No Overlap with Grade 1 Agricultural Land
Agricultural Land Classification – Grade II	% Overlap with Site Boundary (if any): No Overlap with Grade 2 Agricultural Land
Agricultural Land Classification – Grade III	% Overlap with Site Boundary (if any): 100% - Overlap with Grade 3 Agricultural Land
Mineral Safeguarding Area	% Overlap with Site Boundary (if any): Limestone Mineral Safeguarding Area (100% Overlap)
Mineral Consultation Area	% Overlap with Site Boundary (if any):
River	Distance: 3234m
	% Overlap with Site Boundary (if any):
Source Protection Zone	% Overlap with Site Boundary (if any): Direct overlap with Source Protection Zones 2/2c and/or 3
COMMUNITY WELLBEING	
Employment Site	Distance: 4234m - SKLP323
	% Overlap with Site Boundary (if any):
Primary Service - Shop	Distance: 4111m
	No. of Shops within Site Boundary (if any): 0
Primary Service – Primary School	Distance: 2861m
	No. of Primary Schools within Site Boundary (if any): 0
Primary Service – Secondary School/College	Distance: 4445m
	No. of Secondary Schools/Colleges within Site Boundary (if any): 0
Primary Service – Surgery	Distance: 4112m
	No. of Surgeries within Site Boundary (if any): 0
Town Centre	Distance: 4764m - Grantham Town Centre
	% Overlap with Site Boundary (if any):
Open Space	Distance: 208m - Parish Church
	% Overlap with Site Boundary (if any):
TRANSPORTATION	
Bus Route	Distance: 59m
Bus Stop	Distance: 477m
	No. of Bus Stops within Site Boundary (if any): 0
Train Station	Distance: 5026m
Public Right of Way (PROW)	No. of Train Stations within Site Boundary (if any): 0 Distance: 110m - Old Somerby

Notes:

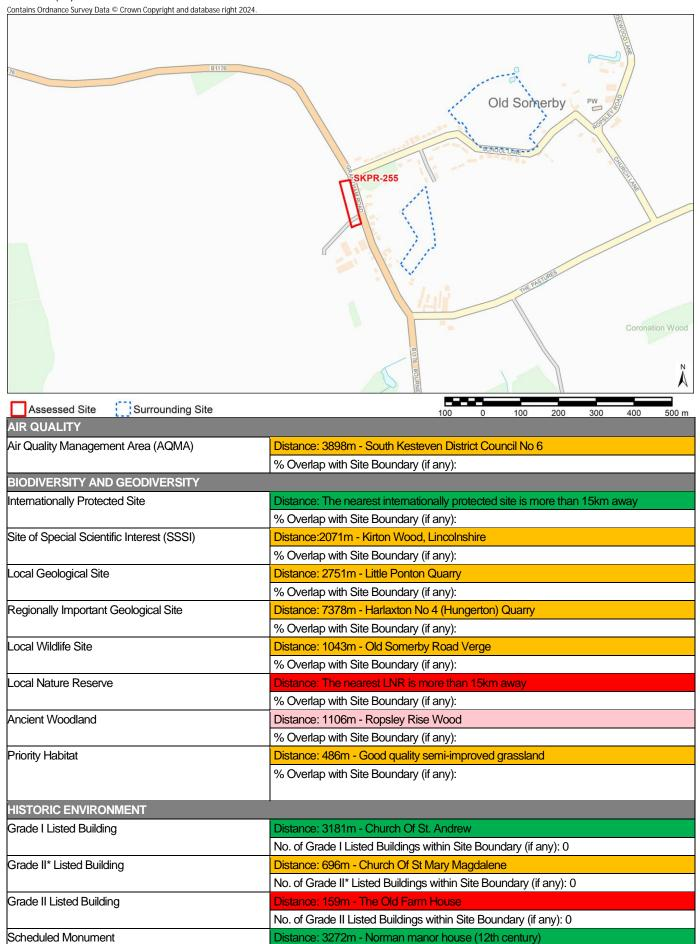
* Distances from sites to constraints have been calculated from a single point at the centre of each site boundary

** % Overlaps and Point Counts have been generated using the full extent of the site boundary of each site

^{***} In cases where % Overlap is 0 this means the constraint is **adjacent** to the site. Sites with no overlaps will be left blank

Site Name Old Somerby - Site 1

Site Area (ha) 0.52



% Overlap with Site Boundary (if any):

Conservation Area Distance: 3345m - Ropsley Conservation Area % Overlap with Site Boundary (if any): Registered Park and Garden Distance: 4278m - Belton House % Overlap with Site Boundary (if any):	
Registered Park and Garden Distance: 4278m - Belton House	
170 Contain that the Dearlasty (it airy).	
LANDSCAPE	
Tree Preservation Order (TPO) Distance: 54m - 187- Old Somerby	
No. of TPO's within Site Boundary (if any): 0	
Flood Zone 2 Distance: 575	
% Overlap with Site Boundary (if any):	
Flood Zone 3 Distance: 575	
% Overlap with Site Boundary (if any):	
LAND, SOIL, AND WATER RESOURCES	
Agricultural Land Classification – Grade I	ade 1 Agricultural Land
Agricultural Land Classification – Grade II	
Agricultural Land Classification – Grade III % Overlap with Site Boundary (if any): 100% - Overlap with	
Mineral Safeguarding Area	Safeguarding Area (100%
Overlap)	
Mineral Consultation Area We Overlap with Site Boundary (if any):	
River Distance: 3114m	
% Overlap with Site Boundary (if any):	
Source Protection Zone % Overlap with Site Boundary (if any): Direct overlap with Sand/or 3	Source Protection Zones 2/2c
COMMUNITY WELLBEING	
Employment Site Distance: 3802m - SKLP323	
% Overlap with Site Boundary (if any):	
Primary Service - Shop Distance: 4004m	
No. of Shops within Site Boundary (if any): 0	
Primary Service – Primary School Distance: 3290m	
No. of Primary Schools within Site Boundary (if any): 0	
Primary Service – Secondary School/College Distance: 4262m	
No. of Secondary Schools/Colleges within Site Boundary (i	if any): 0
Primary Service – Surgery Distance: 4008m	
No. of Surgeries within Site Boundary (if any): 0	
Town Centre Distance: 4475m - Grantham Town Centre	
% Overlap with Site Boundary (if any):	
Open Space Distance: 109m - Pasture	
% Overlap with Site Boundary (if any):	
TRANSPORTATION	
Bus Route Distance: 5m	
Bus Stop Distance: 103m	
No. of Bus Stops within Site Boundary (if any): 0	
Train Station Distance: 4712m	
No. of Train Stations within Site Boundary (if any): 0	
Public Right of Way (PROW) Distance: 58m - NE of Woodnook to Old Somerby	

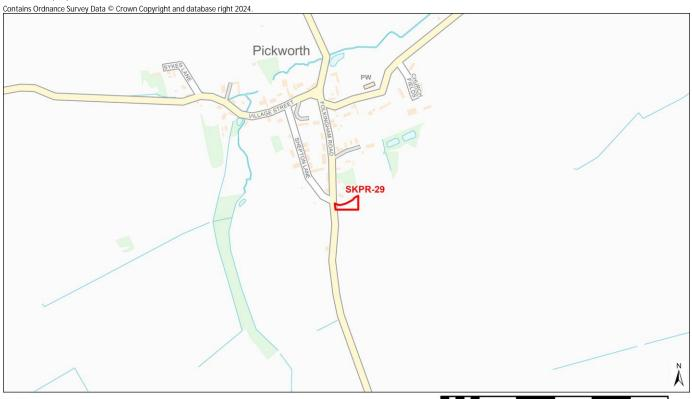
Notes:

* Distances from sites to constraints have been calculated from a single point at the centre of each site boundary

** % Overlaps and Point Counts have been generated using the full extent of the site boundary of each site

^{***} In cases where % Overlap is 0 this means the constraint is **adjacent** to the site. Sites with no overlaps will be left blank

Site Name Land South of Pickworth



Assessed Site	100 0 100 200 300 400 5
AIR QUALITY	
Air Quality Management Area (AQMA)	Distance: 12334m - South Kesteven District Council No 6
	% Overlap with Site Boundary (if any):
BIODIVERSITY AND GEODIVERSITY	
Internationally Protected Site	Distance: 12837m - Special Area of Conservation (SAC)
	% Overlap with Site Boundary (if any):
Site of Special Scientific Interest (SSSI)	Distance:1125m - Sapperton & Pickworth Woods
	% Overlap with Site Boundary (if any):
Local Geological Site	Distance: 4918m - Ropsley Quarry
	% Overlap with Site Boundary (if any):
Regionally Important Geological Site	Distance: 10489m - Tomling Hole
	% Overlap with Site Boundary (if any):
Local Wildlife Site	Distance: 837m - Pickworth Wood Road Verges
	% Overlap with Site Boundary (if any):
Local Nature Reserve	Distance: 11436m - Mareham Pastures
	% Overlap with Site Boundary (if any):
Ancient Woodland	Distance: 1125m - Pickworth Wood
	% Overlap with Site Boundary (if any):
Priority Habitat	Distance: 279m - Deciduous woodland
	% Overlap with Site Boundary (if any):
HISTORIC ENVIRONMENT	
Grade I Listed Building	Distance: 319m - Church Of St Andrew
	No. of Grade I Listed Buildings within Site Boundary (if any): 0
Grade II* Listed Building	Distance: 2854m - The Greyhound
	No. of Grade II* Listed Buildings within Site Boundary (if any): 0
Grade II Listed Building	Distance: 103m - Rectory Cottage
	No. of Grade II Listed Buildings within Site Boundary (if any): 0
Scheduled Monument	Distance: 2184m - Shrunken medieval village
	% Overlap with Site Boundary (if any):

Distance: 2509m - Folkingham Conservation Area
% Overlap with Site Boundary (if any):
Distance: 6389m - Aswarby Park
% Overlap with Site Boundary (if any):
Distance: 31m - 292- Pickworth Ash Grove
No. of TPO's within Site Boundary (if any): 0
Distance: 554
% Overlap with Site Boundary (if any):
Distance: 554
% Overlap with Site Boundary (if any):
% Overlap with Site Boundary (if any): No Overlap with Grade 1 Agricultural Land
% Overlap with Site Boundary (if any): No Overlap with Grade 2 Agricultural Land
% Overlap with Site Boundary (if any): 100% - Overlap with Grade 3 Agricultural Land
% Overlap with Site Boundary (if any):
% Overlap with Site Boundary (if any):
Distance: 2503m
% Overlap with Site Boundary (if any):
% Overlap with Site Boundary (if any): Direct overlap with Source Protection Zones 2/2c and/or 3
Distance: 12275m - SKLP323
% Overlap with Site Boundary (if any):
Distance: 2822m
No. of Shops within Site Boundary (if any): 0
Distance: 4066m
No. of Primary Schools within Site Boundary (if any): 0
Distance: 9686m
No. of Secondary Schools/Colleges within Site Boundary (if any): 0
Distance: 7441m
No. of Surgeries within Site Boundary (if any): 0
Distance: 12797m - Grantham Town Centre
% Overlap with Site Boundary (if any):
Distance: 289m - Parish Church
Distance: 289m - Parish Church
Distance: 289m - Parish Church
Distance: 289m - Parish Church % Overlap with Site Boundary (if any):
Distance: 289m - Parish Church % Overlap with Site Boundary (if any): Distance: 47m Distance: 303m
Distance: 289m - Parish Church % Overlap with Site Boundary (if any): Distance: 47m Distance: 303m No. of Bus Stops within Site Boundary (if any): 0
Distance: 289m - Parish Church % Overlap with Site Boundary (if any): Distance: 47m Distance: 303m

Notes:

* Distances from sites to constraints have been calculated from a single point at the centre of each site boundary

** % Overlaps and Point Counts have been generated using the full extent of the site boundary of each site

*** In cases where % Overlap is 0 this means the constraint is **adjacent** to the site. Sites with no overlaps will be left blank

Site Name Land At Millthorpe Drove



Assessed Site	100 0 100 200 300 400 500 m
AIR QUALITY	
Air Quality Management Area (AQMA)	Distance: The nearest AQMA site is more than 15km away
	% Overlap with Site Boundary (if any):
BIODIVERSITY AND GEODIVERSITY	
Internationally Protected Site	Distance: 13481m - Special Area of Conservation (SAC)
	% Overlap with Site Boundary (if any):
Site of Special Scientific Interest (SSSI)	Distance:5283m - Horbling Fen
	% Overlap with Site Boundary (if any):
Local Geological Site	Distance: 12693m - Ropsley Quarry
	% Overlap with Site Boundary (if any):
Regionally Important Geological Site	Distance:
	% Overlap with Site Boundary (if any):
Local Wildlife Site	Distance: 1766m - Millthorpe Drove Drain
	% Overlap with Site Boundary (if any):
Local Nature Reserve	Distance: 14341m - Mareham Pastures
	% Overlap with Site Boundary (if any):
Ancient Woodland	Distance: 5338m - Dunsby Wood
	% Overlap with Site Boundary (if any):
Priority Habitat	Distance: 1018m - Deciduous woodland
	% Overlap with Site Boundary (if any):
HISTORIC ENVIRONMENT	
Grade I Listed Building	Distance: 2340m - Church Of St Andrew
	No. of Grade I Listed Buildings within Site Boundary (if any): 0
Grade II* Listed Building	Distance: 1748m - Church Of St. Andrew
	No. of Grade II* Listed Buildings within Site Boundary (if any): 0
Grade II Listed Building	Distance: 718m - Milepost
-	No. of Grade II Listed Buildings within Site Boundary (if any): 0
Scheduled Monument	Distance: 1785m - Sempringham Priory (site of)
	% Overlap with Site Boundary (if any):

Conservation Area	Distance: 2958m - Billingborough Conservation Area
555.7446.17.454	% Overlap with Site Boundary (if any):
Registered Park and Garden	Distance: 10126m - Aswarby Park
	% Overlap with Site Boundary (if any):
LANDSCAPE	7 77
Tree Preservation Order (TPO)	Distance: 493m - 254- Millthorpe B1177
, ,	No. of TPO's within Site Boundary (if any): 0
Flood Zone 2	Distance: 0
	% Overlap with Site Boundary (if any): 100
Flood Zone 3	Distance: 0
	% Overlap with Site Boundary (if any): 100
LAND, SOIL, AND WATER RESOURCES	
Agricultural Land Classification – Grade I	% Overlap with Site Boundary (if any): No Overlap with Grade 1 Agricultural Land
Agricultural Land Classification – Grade II	% Overlap with Site Boundary (if any): 100% - Overlap with Grade 2 Agricultural Land
Agricultural Land Classification – Grade III	% Overlap with Site Boundary (if any): No Overlap with Grade 3 Agricultural Land
Mineral Safeguarding Area	% Overlap with Site Boundary (if any):
Mineral Consultation Area	% Overlap with Site Boundary (if any):
River	Distance: 134m
	% Overlap with Site Boundary (if any):
Source Protection Zone	% Overlap with Site Boundary (if any): Direct overlap with Source Protection Zones 2/2c and/or 3
COMMUNITY WELLBEING	
Employment Site	Distance: 10439m - SKLP277
	% Overlap with Site Boundary (if any):
Primary Service - Shop	Distance: 3048m
	No. of Shops within Site Boundary (if any): 0
Primary Service – Primary School	Distance: 1134m
	No. of Primary Schools within Site Boundary (if any): 0
Primary Service – Secondary School/College	Distance: 10305m
	No. of Secondary Schools/Colleges within Site Boundary (if any): 0
Primary Service – Surgery	Distance: 3287m
	No. of Surgeries within Site Boundary (if any): 0
Town Centre	Distance: 10672m - Bourne Town Centre
	% Overlap with Site Boundary (if any):
Open Space	Distance: 890m - High Street Recreation Ground
	% Overlap with Site Boundary (if any):
TRANSPORTATION	
Bus Route	Distance: 503m
Bus Stop	Distance: 493m
	No. of Bus Stops within Site Boundary (if any): 0
Train Station	Distance: 12937m
	No. of Train Stations within Site Boundary (if any): 0
Public Right of Way (PROW)	Distance: 140m - Fp parallel to Millsthorpe Road

Notes:

* Distances from sites to constraints have been calculated from a single point at the centre of each site boundary

** % Overlaps and Point Counts have been generated using the full extent of the site boundary of each site

*** In cases where % Overlap is 0 this means the constraint is **adjacent** to the site. Sites with no overlaps will be left blank

Site Name Pointon Farm Yard, Pointon



Assessed Site Surrounding Site	100 0 100 200 300 400 500 m
AIR QUALITY	
Air Quality Management Area (AQMA)	Distance: The nearest AQMA site is more than 15km away
	% Overlap with Site Boundary (if any):
BIODIVERSITY AND GEODIVERSITY	
Internationally Protected Site	Distance: 14083m - Special Area of Conservation (SAC)
	% Overlap with Site Boundary (if any):
Site of Special Scientific Interest (SSSI)	Distance:4709m - Horbling Fen
	% Overlap with Site Boundary (if any):
Local Geological Site	Distance: 12052m - Ropsley Quarry
	% Overlap with Site Boundary (if any):
Regionally Important Geological Site	Distance:
	% Overlap with Site Boundary (if any):
Local Wildlife Site	Distance: 2018m - North Drain, Billingborough Drove
	% Overlap with Site Boundary (if any):
Local Nature Reserve	Distance: 13322m - Mareham Pastures
	% Overlap with Site Boundary (if any):
Ancient Woodland	Distance: 5879m - Temple Wood
	% Overlap with Site Boundary (if any):
Priority Habitat	Distance: 926m - Deciduous woodland
	% Overlap with Site Boundary (if any):
HISTORIC ENVIRONMENT	
Grade I Listed Building	Distance: 1394m - Church Of St Andrew
	No. of Grade I Listed Buildings within Site Boundary (if any): 0
Grade II* Listed Building	Distance: 2386m - The Old Hall
	No. of Grade II* Listed Buildings within Site Boundary (if any): 0
Grade II Listed Building	Distance: 279m - Green Oaks
	No. of Grade II Listed Buildings within Site Boundary (if any): 0
Scheduled Monument	Distance: 898m - Sempringham Priory (site of)
	% Overlap with Site Boundary (if any):

Conservation Area	Distance: 1970m - Billingborough Conservation Area
	% Overlap with Site Boundary (if any):
Registered Park and Garden	Distance: 9149m - Aswarby Park
	% Overlap with Site Boundary (if any):
LANDSCAPE	
Tree Preservation Order (TPO)	Distance: 1029m - 254- Millthorpe B1177
	No. of TPO's within Site Boundary (if any): 0
Flood Zone 2	Distance: 451
	% Overlap with Site Boundary (if any):
Flood Zone 3	Distance: 511
	% Overlap with Site Boundary (if any):
LAND, SOIL, AND WATER RESOURCES	
Agricultural Land Classification – Grade I	% Overlap with Site Boundary (if any): No Overlap with Grade 1 Agricultural Land
Agricultural Land Classification – Grade II	% Overlap with Site Boundary (if any): 100% - Overlap with Grade 2 Agricultural Land
Agricultural Land Classification – Grade III	% Overlap with Site Boundary (if any): No Overlap with Grade 3 Agricultural Land
Mineral Safeguarding Area	% Overlap with Site Boundary (if any):
Mineral Consultation Area	% Overlap with Site Boundary (if any):
River	Distance: 651m
	% Overlap with Site Boundary (if any):
Source Protection Zone	% Overlap with Site Boundary (if any): Direct overlap with Source Protection Zones 2/2c and/or 3
COMMUNITY WELLBEING	
Employment Site	Distance: 11400m - SKLP277
	% Overlap with Site Boundary (if any):
Primary Service - Shop	Distance: 2055m
	No. of Shops within Site Boundary (if any): 0
Primary Service – Primary School	Distance: 263m
	No. of Primary Schools within Site Boundary (if any): 0
Primary Service – Secondary School/College	Distance: 11231m
	No. of Secondary Schools/Colleges within Site Boundary (if any): 0
Primary Service – Surgery	Distance: 2304m
	No. of Surgeries within Site Boundary (if any): 0
Town Centre	Distance: 11582m - Bourne Town Centre
	% Overlap with Site Boundary (if any):
Open Space	Distance: 128m - High Street Recreation Ground
	% Overlap with Site Boundary (if any):
TRANSPORTATION	
Bus Route	Distance: 52m
Bus Stop	Distance: 82m
	No. of Bus Stops within Site Boundary (if any): 0
Train Station	Distance: 12043m
	No. of Train Stations within Site Boundary (if any): 0
Public Right of Way (PROW)	Distance: 56m - Fp linking Pinfold Lane and High Street

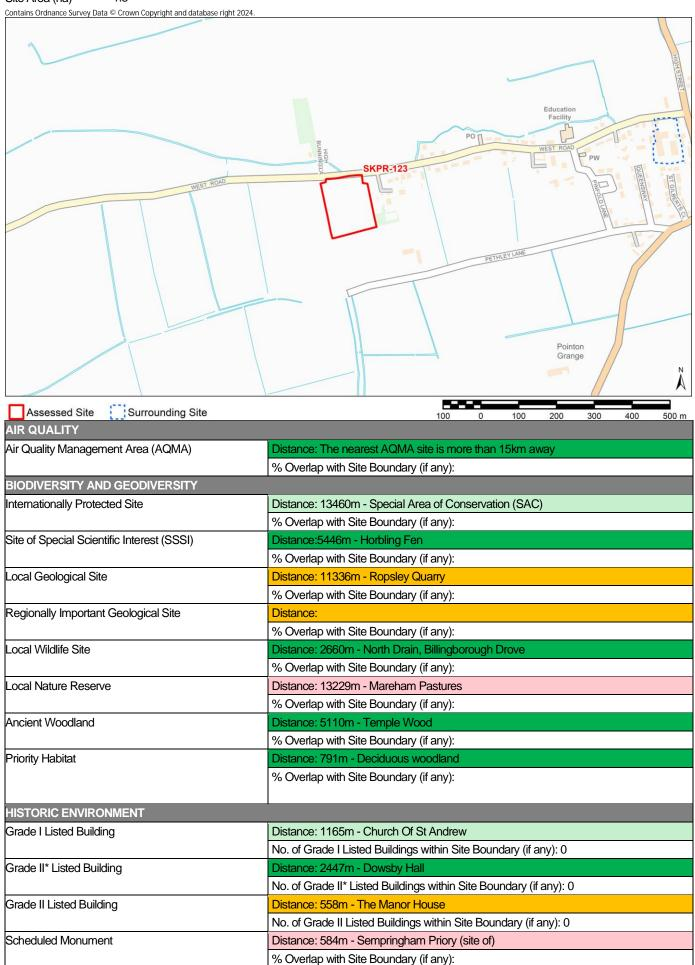
Notes:

* Distances from sites to constraints have been calculated from a single point at the centre of each site boundary

** % Overlaps and Point Counts have been generated using the full extent of the site boundary of each site

*** In cases where % Overlap is 0 this means the constraint is **adjacent** to the site. Sites with no overlaps will be left blank

Site Name Land to the south of West Road, Pointon



Conservation Area Distance: 2307m - Billingborough Conservation Area % Overlap with Site Boundary (if any): LANDSCAPE Tree Preservation Order (TPO) Distance: 1048m - 254- Millithorpe B1177 No. of TPO's within Site Boundary (if any): 0 Provided Park and Classification - Grade II % Overlap with Site Boundary (if any):
Registered Park and Garden Distance: 8859m - Aswarby Park
% Overlap with Site Boundary (if any): LANDSCAPE Tree Preservation Order (TPO) Distance: 1048m - 254- Millthorpe B1177 No. of TPO's within Site Boundary (if any): 0 Flood Zone 2 Distance: 768 % Overlap with Site Boundary (if any): Distance: 772 % Overlap with Site Boundary (if any): LAND, SOIL, AND WATER RESOURCES Agricultural Land Classification - Grade I Agricultural Land Classification - Grade II % Overlap with Site Boundary (if any): No Overlap with Grade 1 Agricultural Land Agricultural Land Classification - Grade II % Overlap with Site Boundary (if any): No Overlap with Grade 2 Agricultural Land Agricultural Land Classification - Grade III % Overlap with Site Boundary (if any): 100% - Overlap with Grade 3 Agricultural Land Mineral Safeguarding Area Mineral Consultation Area Distance: 1070m % Overlap with Site Boundary (if any): Direct overlap with Source Protection Zones 2/2c and/or 3
Tree Preservation Order (TPO) Distance: 1048m - 254- Millthorpe B1177 No. of TPO's within Site Boundary (if any): 0 Flood Zone 2 Distance: 768 % Overlap with Site Boundary (if any): Distance: 772 % Overlap with Site Boundary (if any): LAND, SOIL, AND WATER RESOURCES Agricultural Land Classification – Grade I Agricultural Land Classification – Grade II Agricultural Land Classification – Grade III Mineral Cassification – Grade III Mineral Safeguarding Area Mineral Consultation Area Distance: 1070m % Overlap with Site Boundary (if any): Distance: 1070m % Overlap with Site Boundary (if any): Direct overlap with Source Protection Zones 2/2c and/or 3
No. of TPO's within Site Boundary (if any): 0 Flood Zone 2 Distance: 768 % Overlap with Site Boundary (if any): Flood Zone 3 Distance: 772 % Overlap with Site Boundary (if any): LAND, SOIL, AND WATER RESOURCES Agricultural Land Classification – Grade I Agricultural Land Classification – Grade II Moverlap with Site Boundary (if any): No Overlap with Grade 1 Agricultural Land Agricultural Land Classification – Grade II Moverlap with Site Boundary (if any): No Overlap with Grade 2 Agricultural Land Agricultural Land Classification – Grade III Moverlap with Site Boundary (if any): 100% - Overlap with Grade 3 Agricultural Land Mineral Safeguarding Area Mineral Consultation Area Distance: 1070m % Overlap with Site Boundary (if any): Source Protection Zone % Overlap with Site Boundary (if any): Direct overlap with Source Protection Zones 2/2cc and/or 3
Flood Zone 2 Distance: 768 % Overlap with Site Boundary (if any): Distance: 772 % Overlap with Site Boundary (if any): LAND, SOIL, AND WATER RESOURCES Agricultural Land Classification – Grade I Agricultural Land Classification – Grade II Agricultural Land Classification – Grade II Agricultural Land Classification – Grade II Agricultural Land Classification – Grade III Agricultural Land Classification – Grade II Agricultural Land Class
% Overlap with Site Boundary (if any): Distance: 772 % Overlap with Site Boundary (if any): LAND, SOIL, AND WATER RESOURCES Agricultural Land Classification – Grade I Agricultural Land Classification – Grade II Agricultural Land Classification – Grade II Agricultural Land Classification – Grade II Agricultural Land Classification – Grade III Mineral Safeguarding Area Mineral Safeguarding Area Mineral Consultation Area Distance: 1070m % Overlap with Site Boundary (if any): Distance: 1070m % Overlap with Site Boundary (if any): Distance: 1070m % Overlap with Site Boundary (if any): Source Protection Zone % Overlap with Site Boundary (if any): Direct overlap with Source Protection Zones 2/2d and/or 3
% Overlap with Site Boundary (if any): Distance: 772 % Overlap with Site Boundary (if any): LAND, SOIL, AND WATER RESOURCES Agricultural Land Classification – Grade I Agricultural Land Classification – Grade II Agricultural Land Classification – Grade II Agricultural Land Classification – Grade II Agricultural Land Classification – Grade III Mineral Safeguarding Area Mineral Safeguarding Area Mineral Consultation Area Distance: 1070m % Overlap with Site Boundary (if any): Distance: 1070m % Overlap with Site Boundary (if any): Distance: 1070m % Overlap with Site Boundary (if any): Source Protection Zone % Overlap with Site Boundary (if any): Direct overlap with Source Protection Zones 2/2d and/or 3
Flood Zone 3 Distance: 772 % Overlap with Site Boundary (if any): LAND, SOIL, AND WATER RESOURCES Agricultural Land Classification – Grade I Agricultural Land Classification – Grade II Agricultural Land Classification – Grade III Agricultural Land Classification – Grade III Agricultural Land Classification – Grade III Mineral Safeguarding Area Mineral Consultation Area Distance: 1070m Coverlap with Site Boundary (if any): Direct overlap with Source Protection Zones 2/2cd and/or 3
% Overlap with Site Boundary (if any): LAND, SOIL, AND WATER RESOURCES Agricultural Land Classification – Grade I % Overlap with Site Boundary (if any): No Overlap with Grade 1 Agricultural Land Agricultural Land Classification – Grade II % Overlap with Site Boundary (if any): No Overlap with Grade 2 Agricultural Land Agricultural Land Classification – Grade III % Overlap with Site Boundary (if any): 100% - Overlap with Grade 3 Agricultural Land Mineral Safeguarding Area % Overlap with Site Boundary (if any): Mineral Consultation Area % Overlap with Site Boundary (if any): Pistance: 1070m Coverlap with Site Boundary (if any): Direct overlap with Source Protection Zones 2/2c and/or 3
Agricultural Land Classification – Grade I % Overlap with Site Boundary (if any): No Overlap with Grade 1 Agricultural Land Agricultural Land Classification – Grade II % Overlap with Site Boundary (if any): No Overlap with Grade 2 Agricultural Land Agricultural Land Classification – Grade III % Overlap with Site Boundary (if any): 100% - Overlap with Grade 3 Agricultural Land Mineral Safeguarding Area % Overlap with Site Boundary (if any): Mineral Consultation Area % Overlap with Site Boundary (if any): Distance: 1070m % Overlap with Site Boundary (if any): Source Protection Zone % Overlap with Site Boundary (if any): Direct overlap with Source Protection Zones 2/20 and/or 3
Agricultural Land Classification – Grade I Agricultural Land Classification – Grade II Agricultural Land Classification – Grade II Agricultural Land Classification – Grade III Agricultural Land (if any): 100% - Overlap with Grade 2 Agricultural Land Agricultural Land Classification – Grade III Agricultural Land Classification – Grade III Agricultural Land (if any): 100% - Overlap with Grade 2 Agricultural Land Agricultural Land (if any): 100% - Overlap with Grade 2 Agricultural Land Agricultural Land (if any): 100% - Overlap with Grade 3 Agricultural Land Agricultural Land (if any): 100% - Overlap with Grade 3 Agricultural Land Agricultural Land (if any): 100% - Overlap with Grade 3 Agricultural Land Agricultural Land (if any): 100% - Overlap with Grade 3 Agricultural Land Agricultural Land (if any): 100% - Overlap with Grade 3 Agricultural Land Agricultural Land (if any): 100% - Overlap with Grade 3 Agricultural Land Agricultural Land (if any): 100% - Overlap with Grade 3 Agricultural Land Agricultural Land (if any): 100% - Overlap with Grade 3 Agricultural Land Agricultural Land (if any): 100% - Overlap with Grade 3 Agricultural Land Agricultural Land (if any): 100% - Overlap with Grade 3 Agricultural Land Agricultural Land (if any): 100% - Overlap with Grade 3 Agricultural Land Agricultural Land (if any): 100% - Overlap with Grade 3 Agricultural Land Agricultural Land (if any): 100% - Overlap with Grade 3 Agricultural Land Agricultural Land (if any): 100% - Overlap with Grade 3 Agricultural
Agricultural Land Classification – Grade II Agricultural Land Classification – Grade III Moverlap with Site Boundary (if any): No Overlap with Grade 2 Agricultural Land Mineral Safeguarding Area Mineral Consultation Area Mineral Consultation Area Distance: 1070m Overlap with Site Boundary (if any): Overlap with Site Boundary (if any): Mineral Consultation Area Distance: 1070m Overlap with Site Boundary (if any): Overlap with Site Boundary (if any):
Agricultural Land Classification – Grade III Mineral Safeguarding Area Mineral Consultation Area Moverlap with Site Boundary (if any): Moverlap with Site Boundary (if any): Moverlap with Site Boundary (if any): Moverlap with Site Boundary (if any): Direct overlap with Source Protection Zones 2/20 and/or 3
Mineral Safeguarding Area % Overlap with Site Boundary (if any): % Overlap with Site Boundary (if any): River Distance: 1070m % Overlap with Site Boundary (if any): Source Protection Zone % Overlap with Site Boundary (if any): Overlap with Site Boundary (if any): Direct overlap with Source Protection Zones 2/20 and/or 3
Mineral Consultation Area % Overlap with Site Boundary (if any): River Distance: 1070m % Overlap with Site Boundary (if any): Source Protection Zone % Overlap with Site Boundary (if any): Direct overlap with Source Protection Zones 2/20 and/or 3
River Distance: 1070m % Overlap with Site Boundary (if any): Source Protection Zone % Overlap with Site Boundary (if any): Direct overlap with Source Protection Zones 2/20 and/or 3
% Overlap with Site Boundary (if any): Source Protection Zone % Overlap with Site Boundary (if any): Direct overlap with Source Protection Zones 2/20 and/or 3
% Overlap with Site Boundary (if any): Source Protection Zone % Overlap with Site Boundary (if any): Direct overlap with Source Protection Zones 2/20 and/or 3
Source Protection Zone % Overlap with Site Boundary (if any): Direct overlap with Source Protection Zones 2/20 and/or 3
and/or 3
COMMUNITY WELLBEING
Employment Site Distance: 11216m - SKLP277
% Overlap with Site Boundary (if any):
Primary Service - Shop Distance: 2388m
No. of Shops within Site Boundary (if any): 0
Primary Service – Primary School Distance: 610m
No. of Primary Schools within Site Boundary (if any): 0
Primary Service – Secondary School/College Distance: 10978m
No. of Secondary Schools/Colleges within Site Boundary (if any): 0
Primary Service – Surgery Distance: 2650m
No. of Surgeries within Site Boundary (if any): 0
Town Centre Distance: 11299m - Bourne Town Centre
% Overlap with Site Boundary (if any):
Open Space Distance: 615m - Pointon Primary School
% Overlap with Site Boundary (if any):
TRANSPORTATION
Bus Route Distance: 84m
Bus Stop Distance: 911m
No. of Bus Stops within Site Boundary (if any): 0
The of Due Otope within one Doundary (If any).
Train Station Distance: 12440m

Notes:

* Distances from sites to constraints have been calculated from a single point at the centre of each site boundary

** % Overlaps and Point Counts have been generated using the full extent of the site boundary of each site

*** In cases where % Overlap is 0 this means the constraint is **adjacent** to the site. Sites with no overlaps will be left blank

Site Name Land off Fen Road, Pointon



Assessed Site Surrounding Site	100 0 100 200 300 400 500 m
AIR QUALITY	
Air Quality Management Area (AQMA)	Distance: The nearest AQMA site is more than 15km away
	% Overlap with Site Boundary (if any):
BIODIVERSITY AND GEODIVERSITY	
Internationally Protected Site	Distance: 14060m - Special Area of Conservation (SAC)
	% Overlap with Site Boundary (if any):
Site of Special Scientific Interest (SSSI)	Distance:4693m - Horbling Fen
	% Overlap with Site Boundary (if any):
Local Geological Site	Distance: 12487m - Ropsley Quarry
	% Overlap with Site Boundary (if any):
Regionally Important Geological Site	Distance:
	% Overlap with Site Boundary (if any):
Local Wildlife Site	Distance: 2021m - Millthorpe Drove Drain
	% Overlap with Site Boundary (if any):
Local Nature Reserve	Distance: 13719m - Mareham Pastures
	% Overlap with Site Boundary (if any):
Ancient Woodland	Distance: 5970m - Dunsby Wood
	% Overlap with Site Boundary (if any):
Priority Habitat	Distance: 603m - Deciduous woodland
	% Overlap with Site Boundary (if any):
HISTORIC ENVIRONMENT	
Grade I Listed Building	Distance: 1852m - Church Of St Andrew
-	No. of Grade I Listed Buildings within Site Boundary (if any): 0
Grade II* Listed Building	Distance: 2425m - Church Of St. Andrew
_	No. of Grade II* Listed Buildings within Site Boundary (if any): 0
Grade II Listed Building	Distance: 667m - Green Oaks
-	No. of Grade II Listed Buildings within Site Boundary (if any): 0
Scheduled Monument	Distance: 1353m - Sempringham Priory (site of)
	% Overlap with Site Boundary (if any):

Conservation Area	Distance: 2282m - Billingborough Conservation Area
	% Overlap with Site Boundary (if any):
Registered Park and Garden	Distance: 9591m - Aswarby Park
	% Overlap with Site Boundary (if any):
LANDSCAPE	
Tree Preservation Order (TPO)	Distance: 907m - 254- Millthorpe B1177
	No. of TPO's within Site Boundary (if any): 0
Flood Zone 2	Distance: 20
	% Overlap with Site Boundary (if any): 29
Flood Zone 3	Distance: 157
	% Overlap with Site Boundary (if any):
LAND, SOIL, AND WATER RESOURCES	
Agricultural Land Classification – Grade I	% Overlap with Site Boundary (if any): No Overlap with Grade 1 Agricultural Land
Agricultural Land Classification – Grade II	% Overlap with Site Boundary (if any): 100% - Overlap with Grade 2 Agricultural Land
Agricultural Land Classification – Grade III	% Overlap with Site Boundary (if any): No Overlap with Grade 3 Agricultural Land
Mineral Safeguarding Area	% Overlap with Site Boundary (if any):
Mineral Consultation Area	% Overlap with Site Boundary (if any):
River	Distance: 400m
	% Overlap with Site Boundary (if any):
Source Protection Zone	% Overlap with Site Boundary (if any): Direct overlap with Source Protection Zones 2/2c and/or 3
COMMUNITY WELLBEING	
Employment Site	Distance: 11129m - SKLP277
	% Overlap with Site Boundary (if any):
Primary Service - Shop	Distance: 2373m
	No. of Shops within Site Boundary (if any): 0
Primary Service – Primary School	Distance: 687m
	No. of Primary Schools within Site Boundary (if any): 0
Primary Service – Secondary School/College	Distance: 10993m
	No. of Secondary Schools/Colleges within Site Boundary (if any): 0
Primary Service – Surgery	Distance: 2607m
	No. of Surgeries within Site Boundary (if any): 0
Town Centre	Distance: 11358m - Bourne Town Centre
	% Overlap with Site Boundary (if any):
Open Space	Distance: 236m - High Street Recreation Ground
	% Overlap with Site Boundary (if any):
TRANSPORTATION	
Bus Route	Distance: 277m
Bus Stop	Distance: 302m
	No. of Bus Stops within Site Boundary (if any): 0
Train Station	Distance: 12251m
	No. of Train Stations within Site Boundary (if any): 0
Public Right of Way (PROW)	Distance: 162m - Fp parallel to Fen Road then joining Meadow Lane

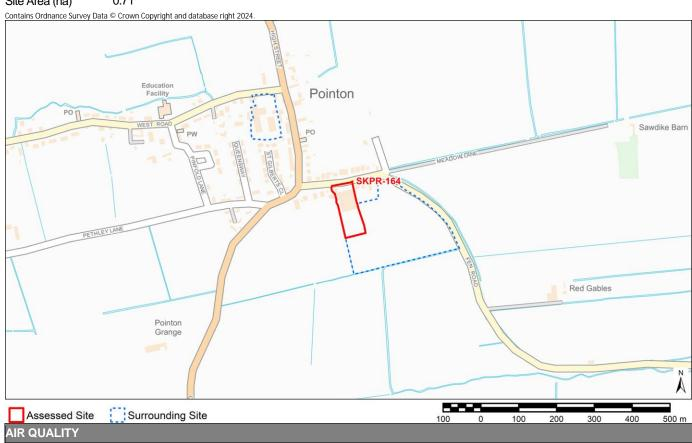
Notes:

* Distances from sites to constraints have been calculated from a single point at the centre of each site boundary

** % Overlaps and Point Counts have been generated using the full extent of the site boundary of each site

*** In cases where % Overlap is 0 this means the constraint is **adjacent** to the site. Sites with no overlaps will be left blank

Site Name Land South of Fen Road, Pointon



Assessed Site Surrounding Site	100 0 100 200 300 400 500 m
AIR QUALITY	
Air Quality Management Area (AQMA)	Distance: The nearest AQMA site is more than 15km away
	% Overlap with Site Boundary (if any):
BIODIVERSITY AND GEODIVERSITY	
Internationally Protected Site	Distance: 14024m - Special Area of Conservation (SAC)
	% Overlap with Site Boundary (if any):
Site of Special Scientific Interest (SSSI)	Distance:4735m - Horbling Fen
	% Overlap with Site Boundary (if any):
Local Geological Site	Distance: 12347m - Ropsley Quarry
	% Overlap with Site Boundary (if any):
Regionally Important Geological Site	Distance:
	% Overlap with Site Boundary (if any):
Local Wildlife Site	Distance: 2142m - North Drain, Billingborough Drove
	% Overlap with Site Boundary (if any):
Local Nature Reserve	Distance: 13624m - Mareham Pastures
	% Overlap with Site Boundary (if any):
Ancient Woodland	Distance: 5926m - Temple Wood
	% Overlap with Site Boundary (if any):
Priority Habitat	Distance: 720m - Deciduous woodland
	% Overlap with Site Boundary (if any):
HISTORIC ENVIRONMENT	
Grade I Listed Building	Distance: 1722m - Church Of St Andrew
	No. of Grade I Listed Buildings within Site Boundary (if any): 0
Grade II* Listed Building	Distance: 2447m - Church Of St. Andrew
	No. of Grade II* Listed Buildings within Site Boundary (if any): 0
Grade II Listed Building	Distance: 528m - Green Oaks
	No. of Grade II Listed Buildings within Site Boundary (if any): 0
Scheduled Monument	Distance: 1216m - Sempringham Priory (site of)
	% Overlap with Site Boundary (if any):

Conservation Area	Distance: 2215m - Billingborough Conservation Area
	% Overlap with Site Boundary (if any):
Registered Park and Garden	Distance: 9473m - Aswarby Park
	% Overlap with Site Boundary (if any):
LANDSCAPE	
Tree Preservation Order (TPO)	Distance: 880m - 254- Millthorpe B1177
	No. of TPO's within Site Boundary (if any): 0
Flood Zone 2	Distance: 147
	% Overlap with Site Boundary (if any):
Flood Zone 3	Distance: 294
	% Overlap with Site Boundary (if any):
LAND, SOIL, AND WATER RESOURCES	
Agricultural Land Classification – Grade I	% Overlap with Site Boundary (if any): No Overlap with Grade 1 Agricultural Land
Agricultural Land Classification – Grade II	% Overlap with Site Boundary (if any): 100% - Overlap with Grade 2 Agricultural Land
Agricultural Land Classification – Grade III	% Overlap with Site Boundary (if any): No Overlap with Grade 3 Agricultural Land
Mineral Safeguarding Area	% Overlap with Site Boundary (if any):
Mineral Consultation Area	% Overlap with Site Boundary (if any):
River	Distance: 406m
	% Overlap with Site Boundary (if any):
Source Protection Zone	% Overlap with Site Boundary (if any): Direct overlap with Source Protection Zones 2/2c and/or 3
COMMUNITY WELLBEING	
Employment Site	Distance: 11173m - SKLP277
	% Overlap with Site Boundary (if any):
Primary Service - Shop	Distance: 2305m
	No. of Shops within Site Boundary (if any): 0
Primary Service – Primary School	Distance: 548m
	No. of Primary Schools within Site Boundary (if any): 0
Primary Service – Secondary School/College	Distance: 11025m
	No. of Secondary Schools/Colleges within Site Boundary (if any): 0
Primary Service – Surgery	Distance: 2544m
	No. of Surgeries within Site Boundary (if any): 0
Town Centre	Distance: 11385m - Bourne Town Centre
	% Overlap with Site Boundary (if any):
Open Space	Distance: 153m - High Street Recreation Ground
	% Overlap with Site Boundary (if any):
TRANSPORTATION	
Bus Route	Distance: 137m
Bus Stop	Distance: 162m
	No. of Bus Stops within Site Boundary (if any): 0
Train Station	Distance: 12226m
	No. of Train Stations within Site Boundary (if any): 0
Public Right of Way (PROW)	Distance: 138m - Fp parallel to Millsthorpe Road

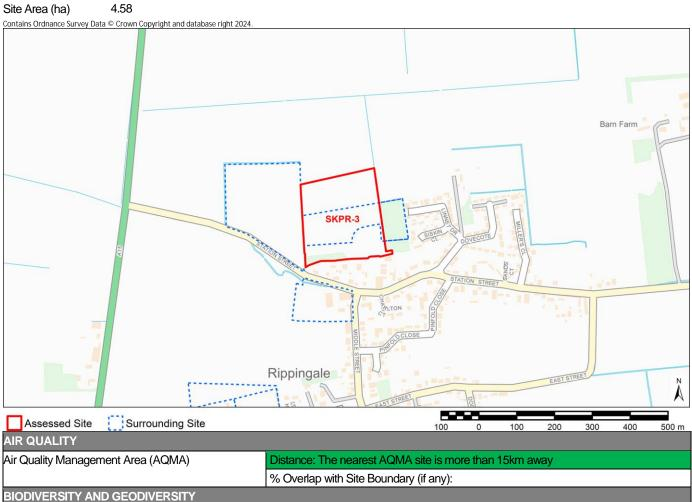
Notes:

* Distances from sites to constraints have been calculated from a single point at the centre of each site boundary

** % Overlaps and Point Counts have been generated using the full extent of the site boundary of each site

*** In cases where % Overlap is 0 this means the constraint is **adjacent** to the site. Sites with no overlaps will be left blank

Site Name Rear of 87 Station Street



Assessed Site Surrounding Site	100 0 100 200 300 400 500
AIR QUALITY	
Air Quality Management Area (AQMA)	Distance: The nearest AQMA site is more than 15km away
	% Overlap with Site Boundary (if any):
BIODIVERSITY AND GEODIVERSITY	
Internationally Protected Site	Distance: 10122m - Special Area of Conservation (SAC)
	% Overlap with Site Boundary (if any):
Site of Special Scientific Interest (SSSI)	Distance:2062m - Dunsby Wood
	% Overlap with Site Boundary (if any):
Local Geological Site	Distance: 12277m - Creeton Quarry
	% Overlap with Site Boundary (if any):
Regionally Important Geological Site	Distance: 13081m - Tomling Hole
_	% Overlap with Site Boundary (if any):
Local Wildlife Site	Distance: 2501m - Ringstone Wood
	% Overlap with Site Boundary (if any):
Local Nature Reserve	Distance: 12641m - Stanton's Pit
	% Overlap with Site Boundary (if any):
Ancient Woodland	Distance: 2063m - Dunsby Wood
	% Overlap with Site Boundary (if any):
Priority Habitat	Distance: 755m - Deciduous woodland
	% Overlap with Site Boundary (if any):
HISTORIC ENVIRONMENT	
Grade I Listed Building	Distance: 502m - Church Of St Andrew
	No. of Grade I Listed Buildings within Site Boundary (if any): 0
Grade II* Listed Building	Distance: 1602m - Dowsby Hall
<u></u>	No. of Grade II* Listed Buildings within Site Boundary (if any): 0
Grade II Listed Building	Distance: 232m - Whiterose Farmhouse
	No. of Grade II Listed Buildings within Site Boundary (if any): 0
Scheduled Monument	Distance: 493m - Rippingale village cross
	% Overlap with Site Boundary (if any):

Conservation Area	Distance: 1416m - Dunsby Conservation Area
	% Overlap with Site Boundary (if any):
Registered Park and Garden	Distance: 7071m - Grimsthorpe Castle
	% Overlap with Site Boundary (if any):
LANDSCAPE	
Tree Preservation Order (TPO)	Distance: 458m - 25-Rippingale (Mill Hill House)
	No. of TPO's within Site Boundary (if any): 0
Flood Zone 2	Distance: 903
	% Overlap with Site Boundary (if any):
Flood Zone 3	Distance: 903
	% Overlap with Site Boundary (if any):
LAND, SOIL, AND WATER RESOURCES	
Agricultural Land Classification – Grade I	% Overlap with Site Boundary (if any): No Overlap with Grade 1 Agricultural Land
Agricultural Land Classification – Grade II	% Overlap with Site Boundary (if any): No Overlap with Grade 2 Agricultural Land
Agricultural Land Classification – Grade III	% Overlap with Site Boundary (if any): 100% - Overlap with Grade 3 Agricultural Land
Mineral Safeguarding Area	% Overlap with Site Boundary (if any):
Mineral Consultation Area	% Overlap with Site Boundary (if any):
River	Distance: 1376m
	% Overlap with Site Boundary (if any):
Source Protection Zone	% Overlap with Site Boundary (if any): Direct overlap with Source Protection Zones 2/2c and/or 3
COMMUNITY WELLBEING	
Employment Site	Distance: 7882m - SKLP277
	% Overlap with Site Boundary (if any):
Primary Service - Shop	Distance: 4309m
,	No. of Shops within Site Boundary (if any): 0
Primary Service – Primary School	Distance: 3936m
,	No. of Primary Schools within Site Boundary (if any): 0
Primary Service – Secondary School/College	Distance: 7537m
	No. of Secondary Schools/Colleges within Site Boundary (if any): 0
Primary Service – Surgery	Distance: 6209m
, , ,	No. of Surgeries within Site Boundary (if any): 0
Town Centre	Distance: 7816m - Bourne Town Centre
	% Overlap with Site Boundary (if any):
Open Space	Distance: 186m - Station Street Allotments
	% Overlap with Site Boundary (if any):
TRANSPORTATION	
Bus Route	Distance: 174m
Bus Stop	Distance: 287m
	No. of Bus Stops within Site Boundary (if any): 0
Train Station	Distance: Train station further than 15kmm
	No. of Train Stations within Site Boundary (if any): 0
Public Right of Way (PROW)	Distance: 311m - Fp South of Graby

Notes:

* Distances from sites to constraints have been calculated from a single point at the centre of each site boundary

** % Overlaps and Point Counts have been generated using the full extent of the site boundary of each site

*** In cases where % Overlap is 0 this means the constraint is **adjacent** to the site. Sites with no overlaps will be left blank

Site Name Land off Doctors Lane



	A STATE OF THE STA
Assessed Site Surrounding Site	100 0 100 200 300 400 500 m
AIR QUALITY	
Air Quality Management Area (AQMA)	Distance: The nearest AQMA site is more than 15km away
	% Overlap with Site Boundary (if any):
BIODIVERSITY AND GEODIVERSITY	
Internationally Protected Site	Distance: 9834m - Special Area of Conservation (SAC)
	% Overlap with Site Boundary (if any):
Site of Special Scientific Interest (SSSI)	Distance:1588m - Dunsby Wood
	% Overlap with Site Boundary (if any):
Local Geological Site	Distance: 12167m - Stanton's Pit
	% Overlap with Site Boundary (if any):
Regionally Important Geological Site	Distance: 13408m - Tomling Hole
	% Overlap with Site Boundary (if any):
Local Wildlife Site	Distance: 2270m - Ringstone Wood
	% Overlap with Site Boundary (if any):
Local Nature Reserve	Distance: 12167m - Stanton's Pit
	% Overlap with Site Boundary (if any):
Ancient Woodland	Distance: 1588m - Dunsby Wood
	% Overlap with Site Boundary (if any):
Priority Habitat	Distance: 759m - Traditional orchard
	% Overlap with Site Boundary (if any):
HISTORIC ENVIRONMENT	
Grade I Listed Building	Distance: 554m - Church Of St Andrew
-	No. of Grade I Listed Buildings within Site Boundary (if any): 0
Grade II* Listed Building	Distance: 1970m - Dowsby Hall
	No. of Grade II* Listed Buildings within Site Boundary (if any): 0
Grade II Listed Building	Distance: 498m - Cross
-	No. of Grade II Listed Buildings within Site Boundary (if any): 0
Scheduled Monument	Distance: 493m - Rippingale village cross
	% Overlap with Site Boundary (if any):

Registered Park and Garden Destance: 497m - 207- Rippingdale Green No. of TPO's within Site Boundary (if any): 0 Distance: 497m - 207- Rippingdale Green No. of TPO's within Site Boundary (if any): 0 Distance: 18 % Overlap with Site Boundary (if any): 0 Distance: 18 % Overlap with Site Boundary (if any): 0 Distance: 18 % Overlap with Site Boundary (if any): 31 Distance: 21 % Overlap with Site Boundary (if any): 20 LAND, SOIL, AND WATER RESOURCES Agricultural Land Classification - Grade I % Overlap with Site Boundary (if any): No Overlap with Grade 1 Agricultural Land Agricultural Land Classification - Grade II % Overlap with Site Boundary (if any): No Overlap with Grade 3 Agricultural Land Agricultural Land Classification - Grade III % Overlap with Site Boundary (if any): No Overlap with Grade 3 Agricultural Land Agricultural Land Classification - Grade III % Overlap with Site Boundary (if any): No Overlap with Grade 3 Agricultural Land Agricultural Land Classification Area Wineral Consultation Area Wo Overlap with Site Boundary (if any): No Overlap with Site Boundary (if any): Direct overlap with Source Protection Zone COMMUNITY WELLBEING Employment Site Distance: 7026m - SKLP277 % Overlap with Site Boundary (if any): 0 Destance: 5500m No. of Surgenies within Site Boundary (if any): 0 Destance: 5500m No. of Surgenies within Site Boundary (if any): 0 Distance: 6610m No. of Surgenies within Site Boundary (if any): 0 Distance: 6610m No. of Surgenies within Site Boundary (if any): 0 Distance: 6610m No. of Surgenies within Site Boundary (if any): 0 Distance: 6610m No. of Surgenies within Site Boundary (if any): 0 Distance: 6610m No. of Surgenies within Site Boundary (if any): 0 Distance: 6610m No. of Surgenies within Site Boundary (if any): 0 Distance: 6610m No. of Surgenies within Site Boundary (if any): 0 Distance: 6610m No. of Surgenies within Site Boundary (if any): 0 Dis	Conservation Area	Distance: 494m - Dunsby Conservation Area
Registered Park and Garden Destance (1935 - Girmsthorpe Castle) % Overlap with Site Boundary (if any):	05.00.7440.77404	
We Overlap with Site Boundary (if any):	Registered Park and Garden	
Tree Preservation Order (TPO) Distance: 497/m - 207- Rippingdale Green No. of TPO's within Site Boundary (if any): 0 Distance: 18 % Overlap with Site Boundary (if any): 31 Distance: 21 % Overlap with Site Boundary (if any): 25 LAND, SOIL, AND WATER RESOURCES Agricultural Land Classification – Grade I Agricultural Land Classification – Grade II Agricultural Land Classification – Grade II Agricultural Classification – Grade II Mineral Saleguarding Area % Overlap with Site Boundary (if any): No Overlap with Grade 3 Agricultural Land Mineral Saleguarding Area % Overlap with Site Boundary (if any): No Overlap with Grade 3 Agricultural Land Mineral Consultation Area % Overlap with Site Boundary (if any): Distance: 936/m % Overlap with Site Boundary (if any): Source Protection Zone Distance: 936/m % Overlap with Site Boundary (if any): Direct overlap with Source Protection Zones 2/2c and/or 3 COMMUNITY WELLBEING Employment Site Distance: 976/m Distance: 976/m No. of Shops within Site Boundary (if any): 0 Distance: 955/m No. of Shops within Site Boundary (if any): 0 Distance: 955/m No. of Shops within Site Boundary (if any): 0 Distance: 976/m No. of Shops within Site Boundary (if any): 0 Distance: 976/m No. of Shops within Site Boundary (if any): 0 Distance: 976/m No. of Surgerse within Site Boundary (if any): 0 Distance: 976/m No. of Surgerse within Site Boundary (if any): 0 Distance: 976/m No. of Surgerse within Site Boundary (if any): 0 Distance: 976/m No. of Surgerse within Site Boundary (if any): 0 Distance: 976/m No. of Surgerse within Site Boundary (if any): 0 Distance: 976/m No. of Surgerse within Site Boundary (if any): 0 Distance: 976/m No. of Surgerse within Site Boundary (if any): 0 Distance: 976/m No. of Surgerse within Site Boundary (if any): 0 Distance: 976/m No. of Surgerse within Site Boundary (if any): 0 Distance: 976/m No. of Surgerse within Site Boundary (if any): 0 Distance: 976/m No. of Train Stations within Site Boundary (if any): 0		·
Tree Preservation Order (TPO) Distance: 497m - 207- Rippingdale Green No. of TPO's within Site Boundary (if any): 0 Flood Zone 2 Distance: 18 % Overlap with Site Boundary (if any): 31 Distance: 21 % Overlap with Site Boundary (if any): 29 LAND, SOIL, AND WATER RESOURCES Agricultural Land Classification — Grade I % Overlap with Site Boundary (if any): No Overlap with Grade 1 Agricultural Land Classification — Grade II % Overlap with Site Boundary (if any): No Overlap with Grade 1 Agricultural Land Classification — Grade III % Overlap with Site Boundary (if any): No Overlap with Grade 3 Agricultural Land Agricultural Land Classification — Grade III % Overlap with Site Boundary (if any): No Overlap with Grade 3 Agricultural Land Mineral Safeguarding Area % Overlap with Site Boundary (if any): River Distance: 936m % Overlap with Site Boundary (if any): Direct overlap with Source Protection Zone 2/2c and/or 3 COMMUNITY WELLBEING Employment Site Distance: 7026m - SKLP277 % Overlap with Site Boundary (if any): Direct overlap with Source Protection Zones 2/2c and/or 3 Primary Service - Shop Distance: 9550m No. of Shops within Site Boundary (if any): 0 Distance: 9550m No. of Primary Schools within Site Boundary (if any): 0 Distance: 67279m No. of Secondary SchoolsColleges within Site Boundary (if any): 0 Distance: 67279m No. of Secondary SchoolsColleges within Site Boundary (if any): 0 Distance: 67279m No. of Secondary (SchoolsColleges within Site Boundary (if any): 0 Distance: 6737m - Bourne Town Centre % Overlap with Site Boundary (if any): 0 Distance: 6737m - Bourne Town Centre % Overlap with Site Boundary (if any): 0 Distance: 6737m No. of Bus Stope within Site Boundary (if any): 0 Distance: 6737m No. of Boundary (if any): 0 Dist	LANDSCAPE	To company (a sury)
No. of TPO's within Site Boundary (if any): 0		Distance: 497m - 207- Rippingdale Green
Flood Zone 2 Distance: 18 6 Overlap with Site Boundary (if any): 31 Distance: 21 XOverlap with Site Boundary (if any): 29 LAND, SOIL, AND WATER RESOURCES Agricultural Land Classification — Grade I	,	
Section Sect		
Distance: 21 % Overlap with Site Boundary (if any): 29 LAND, SOIL, AND WATER RESOURCES Agricultural Land Classification – Grade I % Overlap with Site Boundary (if any): No Overlap with Grade 1 Agricultural Land Agricultural Land Classification – Grade II % Overlap with Site Boundary (if any): No Overlap with Grade 2 Agricultural Land Agricultural Land Classification – Grade III % Overlap with Site Boundary (if any): No Overlap with Grade 3 Agricultural Land Agricultural Land Classification – Grade III % Overlap with Site Boundary (if any): % Overlap with Grade 3 Agricultural Land Mineral Safeguarding Area % Overlap with Site Boundary (if any): % Overlap with Site Boundary (if any): % Overlap with Site Boundary (if any): Source Protection Zone % Overlap with Site Boundary (if any): Source Protection Zone ### Overlap with Site Boundary (if any): ### Distance: 936m - SkLP277 % Overlap with Site Boundary (if any): ### Distance: 7026m - SkLP277 % Overlap with Site Boundary (if any): ### Distance: 3550m No. of Secondary Schools within Site Boundary (if any): 0 ### Distance: 6729m No. of Secondary Schools/Colleges within Site Boundary (if any): 0 ### Distance: 7037m - Bourne Town Centre ### Distance: 451m - Pinfold Close Recreation Ground Tennis ### Overlap with Site Boundary (if any): 0 ### Distance: 513m ### Distance: 513m ### Distance: 4580m No. of Train Station within Site Boundary (if any): 0 ### Distance: 4580m No. of Train Station within Site Boundary (if any): 0	Flood Zone 2	Distance: 18
Distance: 21 % Overlap with Site Boundary (if any): 29 LAND, SOIL, AND WATER RESOURCES Agricultural Land Classification – Grade I Agricultural Land Classification – Grade II Agricultural Land Classification – Grade III Agricultural Land Classif		% Overlap with Site Boundary (if any): 31
Agricultural Land Classification – Grade I Agricultural Land Classification – Grade II Agricultural Land Classification – Grade II Agricultural Land Classification – Grade III Agricultural Land Chassification – Grade III Agricultural Land Chassif	Flood Zone 3	
Agricultural Land Classification – Grade I Agricultural Land Classification – Grade II Agricultural Land Classification – Grade II Agricultural Land Classification – Grade III Agricultural Land Chassification – Grade III Agricultural Land III Agricultural Land III Agricultural Land III Agri		% Overlap with Site Boundary (if any): 29
Agricultural Land Classification – Grade II Agricultural Land Classification – Grade III % Overlap with Site Boundary (if any): No Overlap with Grade 2 Agricultural Land Mineral Safeguarding Area % Overlap with Site Boundary (if any): Mineral Consultation Area % Overlap with Site Boundary (if any): Distance: 936m % Overlap with Site Boundary (if any): Distance: 936m % Overlap with Site Boundary (if any): Source Protection Zone Distance: 936m % Overlap with Site Boundary (if any): Overlap with Site Boundary (if any): Direct overlap with Source Protection Zones 2/2c and/or 3 COMMUNITY WELLBEING Employment Site Distance: 7026m - SKLP277 % Overlap with Site Boundary (if any): Distance: 3550m No. of Shops within Site Boundary (if any): 0 Distance: 3550m No. of Primary Service – Primary School Primary Service – Secondary School/College Distance: 6729m No. of Secondary School/Scolleges within Site Boundary (if any): 0 Distance: 6610m No. of Surgeries within Site Boundary (if any): 0 Distance: 7037m - Bourne Town Centre % Overlap with Site Boundary (if any): 0 Distance: 451m - Prifold Close Recreation Ground Tennis % Overlap with Site Boundary (if any): 0 Distance: 513m Bus Stop No. of Bus Stops within Site Boundary (if any): 0 Distance: 14862m No. of Train Station Verlap Stations within Site Boundary (if any): 0	LAND, SOIL, AND WATER RESOURCES	
Agricultural Land Classification – Grade III Mineral Safeguarding Area Mineral Consultation Area So Overlap with Site Boundary (if any): No Overlap with Site Boundary (if any): Source Protection Zone Source Protection Zone Wordap with Site Boundary (if any): Source Protection Zone Source Protection Zone Source Protection Zone Wordap with Site Boundary (if any): Direct overlap with Source Protection Zones 2/2c and/or 3 COMMUNITY WELLBEING Employment Site Distance: 7026m - SKLP277 % Overlap with Site Boundary (if any): Primary Service - Shop Distance: 3571m No. of Shops within Site Boundary (if any): 0 Primary Service – Primary School Primary Service – Secondary School/College Distance: 6729m No. of Primary Schools within Site Boundary (if any): 0 Primary Service – Surgery Distance: 6610m No. of Surgeries within Site Boundary (if any): 0 Distance: 7037m - Bourne Town Centre % Overlap with Site Boundary (if any): 0 Distance: 451m - Pinfold Close Recreation Ground Tennis % Overlap with Site Boundary (if any): TRANSPORTATION Bus Route Distance: 502m No. of Bus Stops within Site Boundary (if any): 0 Distance: 1458m No. of Bus Stops within Site Boundary (if any): 0 Distance: 1458m No. of Bus Stops within Site Boundary (if any): 0 Distance: 1458m No. of Bus Stops within Site Boundary (if any): 0 Distance: 1458m No. of Train Station within Site Boundary (if any): 0	Agricultural Land Classification – Grade I	% Overlap with Site Boundary (if any): No Overlap with Grade 1 Agricultural Land
Mineral Safeguarding Area % Overlap with Site Boundary (if any): Distance: 936m	Agricultural Land Classification – Grade II	% Overlap with Site Boundary (if any): 100% - Overlap with Grade 2 Agricultural Land
Mineral Consultation Area Source Protection Zone Source Protection Zone Z/2c and/or 3 Source Protection Zone Z/2c and/or 3 Source Protection Zone Z/2c and/or 3 Source Z/2c and/or	Agricultural Land Classification – Grade III	% Overlap with Site Boundary (if any): No Overlap with Grade 3 Agricultural Land
River Distance: 936m % Overlap with Site Boundary (if any): Source Protection Zone % Overlap with Site Boundary (if any): Direct overlap with Source Protection Zones 2/2c and/or 3 COMMUNITY WELLBEING Employment Site Distance: 7026m - SKLP277 % Overlap with Site Boundary (if any): Primary Service - Shop Distance: 357/m No. of Shops within Site Boundary (if any): 0 Primary Service - Primary School Primary Service - Secondary School/College No. of Frimary Schools within Site Boundary (if any): 0 Primary Service - Surgery Distance: 6610m No. of Surgeries within Site Boundary (if any): 0 Town Centre Distance: 7037m - Bourne Town Centre % Overlap with Site Boundary (if any): Depace Distance: 451m - Pinfold Close Recreation Ground Tennis % Overlap with Site Boundary (if any): TRANSPORTATION Bus Route Distance: 513m No. of Frain Station Wo. of Train Stations within Site Boundary (if any): 0 Distance: 14882m No. of Train Stations within Site Boundary (if any): 0	Mineral Safeguarding Area	% Overlap with Site Boundary (if any):
% Overlap with Site Boundary (if any): Source Protection Zone % Overlap with Site Boundary (if any): Direct overlap with Source Protection Zones 2/2c and/or 3 COMMUNITY WELLBEING Employment Site Distance: 7026m - SKLP277 % Overlap with Site Boundary (if any): Primary Service - Shop Distance: 3574m No. of Shops within Site Boundary (if any): 0 Primary Service - Primary School Primary Service - Secondary School/College Distance: 6729m No. of Secondary Schools/Colleges within Site Boundary (if any): 0 Primary Service - Surgery Distance: 6610m No. of Surgeries within Site Boundary (if any): 0 Town Centre Distance: 7037m - Bourne Town Centre % Overlap with Site Boundary (if any): Distance: 451m - Pinfold Close Recreation Ground Tennis % Overlap with Site Boundary (if any): TRANSPORTATION Bus Route Distance: 513m Distance: 502m No. of Train Station Distance: 1482m No. of Train Stations within Site Boundary (if any): 0	Mineral Consultation Area	% Overlap with Site Boundary (if any):
% Overlap with Site Boundary (if any): Source Protection Zone % Overlap with Site Boundary (if any): Direct overlap with Source Protection Zones 2/2c and/or 3 COMMUNITY WELLBEING Employment Site Distance: 7026m - SKLP277 % Overlap with Site Boundary (if any): Primary Service - Shop Distance: 3574m No. of Shops within Site Boundary (if any): 0 Primary Service - Primary School Primary Service - Secondary School/College Distance: 6729m No. of Secondary Schools/Colleges within Site Boundary (if any): 0 Primary Service - Surgery Distance: 6610m No. of Surgeries within Site Boundary (if any): 0 Town Centre Distance: 7037m - Bourne Town Centre % Overlap with Site Boundary (if any): Distance: 451m - Pinfold Close Recreation Ground Tennis % Overlap with Site Boundary (if any): TRANSPORTATION Bus Route Distance: 513m Distance: 502m No. of Train Station Distance: 1482m No. of Train Stations within Site Boundary (if any): 0		
Source Protection Zone % Overlap with Site Boundary (if any): Direct overlap with Source Protection Zones 2/2c and/or 3 COMMUNITY WELLBEING Employment Site Distance: 7026m - SKLP277 % Overlap with Site Boundary (if any): Primary Service - Shop Distance: 3574m No. of Shops within Site Boundary (if any): 0 Primary Service — Primary School Primary Service — Secondary School/College Distance: 6729m No. of Secondary Schools/Colleges within Site Boundary (if any): 0 Primary Service — Surgery Distance: 6610m No. of Surgeries within Site Boundary (if any): 0 Town Centre Distance: 7037m - Bourne Town Centre % Overlap with Site Boundary (if any): Open Space Distance: 451m - Pinfold Close Recreation Ground Tennis % Overlap with Site Boundary (if any): TRANSPORTATION Bus Route Distance: 513m No. of Bus Stops within Site Boundary (if any): 0 Distance: 502m No. of Bus Stops within Site Boundary (if any): 0 Distance: 14882m No. of Train Stations within Site Boundary (if any): 0	River	Distance: 936m
COMMUNITY WELLBEING Employment Site Distance: 7026m - SKLP277 % Overlap with Site Boundary (if any): Primary Service - Shop Distance: 3571m No. of Shops within Site Boundary (if any): 0 Primary Service - Primary School Primary Service - Secondary School/College Distance: 3550m No. of Primary Schools within Site Boundary (if any): 0 Primary Service - Secondary School/College Distance: 6729m No. of Secondary Schools/Colleges within Site Boundary (if any): 0 Primary Service - Surgery Distance: 6610m No. of Surgeries within Site Boundary (if any): 0 Town Centre Distance: 7037m - Bourne Town Centre % Overlap with Site Boundary (if any): Open Space Distance: 451m - Pinfold Close Recreation Ground Tennis % Overlap with Site Boundary (if any): TRANSPORTATION Bus Route Distance: 513m Bus Stop Distance: 502m No. of Bus Stops within Site Boundary (if any): 0 Train Station Distance: 14882m No. of Train Stations within Site Boundary (if any): 0		% Overlap with Site Boundary (if any):
Employment Site Distance: 7026m - SKLP277	Source Protection Zone	
Employment Site Distance: 7026m - SKLP277	COMMUNITY WELLBEING	
% Overlap with Site Boundary (if any): Primary Service - Shop Distance: 3571m No. of Shops within Site Boundary (if any): 0 Primary Service - Primary School Distance: 3550m No. of Primary Schools within Site Boundary (if any): 0 Primary Service - Secondary School/College Distance: 6729m No. of Secondary Schools/Colleges within Site Boundary (if any): 0 Primary Service - Surgery Distance: 6610m No. of Surgeries within Site Boundary (if any): 0 Town Centre Distance: 7037m - Bourne Town Centre % Overlap with Site Boundary (if any): 0 Open Space Distance: 451m - Pinfold Close Recreation Ground Tennis % Overlap with Site Boundary (if any): 1 TRANSPORTATION Bus Route Distance: 513m Bus Stop Distance: 502m No. of Bus Stops within Site Boundary (if any): 0 Train Station Distance: 14882m No. of Train Stations within Site Boundary (if any): 0	Employment Site	Distance: 7026m - SKLP277
No. of Shops within Site Boundary (if any): 0 Primary Service – Primary School Primary Service – Secondary School/College Distance: 3550m No. of Primary Schools within Site Boundary (if any): 0 Primary Service – Secondary School/College No. of Secondary Schools/Colleges within Site Boundary (if any): 0 Primary Service – Surgery Distance: 6610m No. of Surgeries within Site Boundary (if any): 0 Town Centre Distance: 7037m - Bourne Town Centre % Overlap with Site Boundary (if any): Open Space Distance: 451m - Pinfold Close Recreation Ground Tennis % Overlap with Site Boundary (if any): TRANSPORTATION Bus Route Distance: 513m Bus Stop Distance: 502m No. of Bus Stops within Site Boundary (if any): 0 Train Station Distance: 14882m No. of Train Stations within Site Boundary (if any): 0		% Overlap with Site Boundary (if any):
Primary Service – Primary School No. of Primary Schools within Site Boundary (if any): 0 Primary Service – Secondary School/College Distance: 6729m No. of Secondary Schools/Colleges within Site Boundary (if any): 0 Primary Service – Surgery Distance: 6610m No. of Surgeries within Site Boundary (if any): 0 Town Centre Distance: 7037m - Bourne Town Centre % Overlap with Site Boundary (if any): Open Space Distance: 451m - Pinfold Close Recreation Ground Tennis % Overlap with Site Boundary (if any): TRANSPORTATION Bus Route Distance: 513m Bus Stop Distance: 502m No. of Bus Stops within Site Boundary (if any): 0 Train Station Distance: 14882m No. of Train Stations within Site Boundary (if any): 0	Primary Service - Shop	Distance: 3571m
No. of Primary Schools within Site Boundary (if any): 0 Primary Service – Secondary School/College No. of Secondary Schools/Colleges within Site Boundary (if any): 0 Primary Service – Surgery Distance: 6610m No. of Surgeries within Site Boundary (if any): 0 Town Centre Distance: 7037m - Bourne Town Centre % Overlap with Site Boundary (if any): Open Space Distance: 451m - Pinfold Close Recreation Ground Tennis % Overlap with Site Boundary (if any): TRANSPORTATION Bus Route Distance: 513m Bus Stop Distance: 502m No. of Bus Stops within Site Boundary (if any): 0 Train Station Distance: 14882m No. of Train Stations within Site Boundary (if any): 0		No. of Shops within Site Boundary (if any): 0
Primary Service – Secondary School/College Distance: 6729m No. of Secondary Schools/Colleges within Site Boundary (if any): 0 Distance: 6610m No. of Surgeries within Site Boundary (if any): 0 Town Centre Distance: 7037m - Bourne Town Centre % Overlap with Site Boundary (if any): Open Space Distance: 451m - Pinfold Close Recreation Ground Tennis % Overlap with Site Boundary (if any): TRANSPORTATION Bus Route Distance: 513m Bus Stop Distance: 502m No. of Bus Stops within Site Boundary (if any): 0 Train Station Distance: 14882m No. of Train Stations within Site Boundary (if any): 0	Primary Service – Primary School	Distance: 3550m
No. of Secondary Schools/Colleges within Site Boundary (if any): 0 Distance: 6610m No. of Surgeries within Site Boundary (if any): 0 Town Centre Distance: 7037m - Bourne Town Centre % Overlap with Site Boundary (if any): Open Space Distance: 451m - Pinfold Close Recreation Ground Tennis % Overlap with Site Boundary (if any): TRANSPORTATION Bus Route Distance: 513m Bus Stop Distance: 502m No. of Bus Stops within Site Boundary (if any): 0 Train Station Distance: 14882m No. of Train Stations within Site Boundary (if any): 0		No. of Primary Schools within Site Boundary (if any): 0
Primary Service – Surgery Distance: 6610m No. of Surgeries within Site Boundary (if any): 0 Town Centre Distance: 7037m - Bourne Town Centre % Overlap with Site Boundary (if any): Open Space Distance: 451m - Pinfold Close Recreation Ground Tennis % Overlap with Site Boundary (if any): TRANSPORTATION Bus Route Distance: 513m Bus Stop Distance: 502m No. of Bus Stops within Site Boundary (if any): 0 Train Station Distance: 14882m No. of Train Stations within Site Boundary (if any): 0	Primary Service – Secondary School/College	Distance: 6729m
No. of Surgeries within Site Boundary (if any): 0 Distance: 7037m - Bourne Town Centre % Overlap with Site Boundary (if any): Open Space Distance: 451m - Pinfold Close Recreation Ground Tennis % Overlap with Site Boundary (if any): TRANSPORTATION Bus Route Distance: 513m Distance: 502m No. of Bus Stops within Site Boundary (if any): 0 Train Station Distance: 14882m No. of Train Stations within Site Boundary (if any): 0		No. of Secondary Schools/Colleges within Site Boundary (if any): 0
Town Centre Distance: 7037m - Bourne Town Centre % Overlap with Site Boundary (if any): Distance: 451m - Pinfold Close Recreation Ground Tennis % Overlap with Site Boundary (if any): TRANSPORTATION Bus Route Distance: 513m Distance: 502m No. of Bus Stops within Site Boundary (if any): 0 Train Station Distance: 14882m No. of Train Stations within Site Boundary (if any): 0	Primary Service – Surgery	Distance: 6610m
% Overlap with Site Boundary (if any): Open Space Distance: 451m - Pinfold Close Recreation Ground Tennis % Overlap with Site Boundary (if any): TRANSPORTATION Bus Route Distance: 513m Bus Stop Distance: 502m No. of Bus Stops within Site Boundary (if any): 0 Train Station Distance: 14882m No. of Train Stations within Site Boundary (if any): 0		No. of Surgeries within Site Boundary (if any): 0
Open Space Distance: 451m - Pinfold Close Recreation Ground Tennis % Overlap with Site Boundary (if any): TRANSPORTATION Bus Route Distance: 513m Distance: 502m No. of Bus Stops within Site Boundary (if any): 0 Train Station Distance: 14882m No. of Train Stations within Site Boundary (if any): 0	Town Centre	Distance: 7037m - Bourne Town Centre
% Overlap with Site Boundary (if any): TRANSPORTATION Bus Route Distance: 513m Bus Stop Distance: 502m No. of Bus Stops within Site Boundary (if any): 0 Train Station Distance: 14882m No. of Train Stations within Site Boundary (if any): 0		% Overlap with Site Boundary (if any):
TRANSPORTATION Bus Route Distance: 513m Distance: 502m No. of Bus Stops within Site Boundary (if any): 0 Train Station Distance: 14882m No. of Train Stations within Site Boundary (if any): 0	Open Space	Distance: 451m - Pinfold Close Recreation Ground Tennis
Bus Route Distance: 513m Bus Stop Distance: 502m No. of Bus Stops within Site Boundary (if any): 0 Train Station Distance: 14882m No. of Train Stations within Site Boundary (if any): 0		% Overlap with Site Boundary (if any):
Bus Stop Distance: 502m No. of Bus Stops within Site Boundary (if any): 0 Train Station Distance: 14882m No. of Train Stations within Site Boundary (if any): 0	TRANSPORTATION	
No. of Bus Stops within Site Boundary (if any): 0 Train Station Distance: 14882m No. of Train Stations within Site Boundary (if any): 0	Bus Route	Distance: 513m
Train Station Distance: 14882m No. of Train Stations within Site Boundary (if any): 0	Bus Stop	Distance: 502m
No. of Train Stations within Site Boundary (if any): 0		No. of Bus Stops within Site Boundary (if any): 0
	Train Station	Distance: 14882m
		No. of Train Stations within Site Boundary (if any): 0
	Public Right of Way (PROW)	Distance: 121m - Fp along Doctors Lane from Dunsby to Rippingale

Notes:

* Distances from sites to constraints have been calculated from a single point at the centre of each site boundary

** % Overlaps and Point Counts have been generated using the full extent of the site boundary of each site

*** In cases where % Overlap is 0 this means the constraint is **adjacent** to the site. Sites with no overlaps will be left blank

Site Name Land to the West of Brambling Walk Rippingale



Assessed Site Surrounding Site	100 0 100 200 300 400 500 m
AIR QUALITY	
Air Quality Management Area (AQMA)	Distance: The nearest AQMA site is more than 15km away
	% Overlap with Site Boundary (if any):
BIODIVERSITY AND GEODIVERSITY	
Internationally Protected Site	Distance: 10206m - Special Area of Conservation (SAC)
	% Overlap with Site Boundary (if any):
Site of Special Scientific Interest (SSSI)	Distance:2105m - Dunsby Wood
	% Overlap with Site Boundary (if any):
Local Geological Site	Distance: 12381m - Creeton Quarry
	% Overlap with Site Boundary (if any):
Regionally Important Geological Site	Distance: 13214m - Tomling Hole
	% Overlap with Site Boundary (if any):
Local Wildlife Site	Distance: 2578m - Ringstone Wood
	% Overlap with Site Boundary (if any):
Local Nature Reserve	Distance: 12701m - Stanton's Pit
	% Overlap with Site Boundary (if any):
Ancient Woodland	Distance: 2105m - Dunsby Wood
	% Overlap with Site Boundary (if any):
Priority Habitat	Distance: 857m - Deciduous woodland
	% Overlap with Site Boundary (if any):
HISTORIC ENVIRONMENT	
Grade I Listed Building	Distance: 519m - Church Of St Andrew
	No. of Grade I Listed Buildings within Site Boundary (if any): 0
Grade II* Listed Building	Distance: 1501m - Dowsby Hall
	No. of Grade II* Listed Buildings within Site Boundary (if any): 0
Grade II Listed Building	Distance: 252m - Whiterose Farmhouse
	No. of Grade II Listed Buildings within Site Boundary (if any): 0
Scheduled Monument	Distance: 490m - Rippingale village cross
	% Overlap with Site Boundary (if any):

Conservation Area	Distance: 1347m - Dunsby Conservation Area
o. i.o. rauoti / uoa	% Overlap with Site Boundary (if any):
Registered Park and Garden	Distance: 7171m - Grimsthorpe Castle
	% Overlap with Site Boundary (if any):
LANDSCAPE	
Tree Preservation Order (TPO)	Distance: 336m - 25-Rippingale (Mill Hill House)
·	No. of TPO's within Site Boundary (if any): 0
Flood Zone 2	Distance: 844
	% Overlap with Site Boundary (if any):
Flood Zone 3	Distance: 861
	% Overlap with Site Boundary (if any):
LAND, SOIL, AND WATER RESOURCES	
Agricultural Land Classification – Grade I	% Overlap with Site Boundary (if any): No Overlap with Grade 1 Agricultural Land
Agricultural Land Classification – Grade II	% Overlap with Site Boundary (if any): No Overlap with Grade 2 Agricultural Land
Agricultural Land Classification – Grade III	% Overlap with Site Boundary (if any): 100% - Overlap with Grade 3 Agricultural Land
Mineral Safeguarding Area	% Overlap with Site Boundary (if any):
Mineral Consultation Area	% Overlap with Site Boundary (if any):
River	Distance: 1242m
	% Overlap with Site Boundary (if any):
Source Protection Zone	% Overlap with Site Boundary (if any): Direct overlap with Source Protection Zones 2/2c and/or 3
COMMUNITY WELLBEING	
Employment Site	Distance: 7858m - SKLP277
	% Overlap with Site Boundary (if any):
Primary Service - Shop	Distance: 4315m
	No. of Shops within Site Boundary (if any): 0
Primary Service – Primary School	Distance: 3888m
,	No. of Primary Schools within Site Boundary (if any): 0
Primary Service – Secondary School/College	Distance: 7529m
, ,	No. of Secondary Schools/Colleges within Site Boundary (if any): 0
Primary Service – Surgery	Distance: 6172m
, , ,	No. of Surgeries within Site Boundary (if any): 0
Town Centre	Distance: 7816m - Bourne Town Centre
	% Overlap with Site Boundary (if any):
Open Space	Distance: 309m - Pinfold Close Recreation Ground Tennis
	% Overlap with Site Boundary (if any):
TRANSPORTATION	
Bus Route	Distance: 130m
Bus Stop	Distance: 178m
<u> </u>	No. of Bus Stops within Site Boundary (if any): 0
Train Station	Distance: Train station further than 15kmm
Train Station	No. of Train Stations within Site Boundary (if any): 0

Notes:

* Distances from sites to constraints have been calculated from a single point at the centre of each site boundary

** % Overlaps and Point Counts have been generated using the full extent of the site boundary of each site

*** In cases where % Overlap is 0 this means the constraint is **adjacent** to the site. Sites with no overlaps will be left blank

Site Name White Rose Farmyard



Assessed Site Surrounding Site	100 0 100 200 300 400 500 m
AIR QUALITY	
Air Quality Management Area (AQMA)	Distance: The nearest AQMA site is more than 15km away
	% Overlap with Site Boundary (if any):
BIODIVERSITY AND GEODIVERSITY	
Internationally Protected Site	Distance: 9917m - Special Area of Conservation (SAC)
	% Overlap with Site Boundary (if any):
Site of Special Scientific Interest (SSSI)	Distance:1834m - Dunsby Wood
	% Overlap with Site Boundary (if any):
Local Geological Site	Distance: 12099m - Creeton Quarry
	% Overlap with Site Boundary (if any):
Regionally Important Geological Site	Distance: 12990m - Tomling Hole
	% Overlap with Site Boundary (if any):
Local Wildlife Site	Distance: 2290m - Ringstone Wood
	% Overlap with Site Boundary (if any):
Local Nature Reserve	Distance: 12419m - Stanton's Pit
	% Overlap with Site Boundary (if any):
Ancient Woodland	Distance: 1835m - Dunsby Wood
	% Overlap with Site Boundary (if any):
Priority Habitat	Distance: 900m - Deciduous woodland
	% Overlap with Site Boundary (if any):
HISTORIC ENVIRONMENT	
Grade I Listed Building	Distance: 282m - Church Of St Andrew
	No. of Grade I Listed Buildings within Site Boundary (if any): 0
Grade II* Listed Building	Distance: 1788m - Dowsby Hall
	No. of Grade II* Listed Buildings within Site Boundary (if any): 0
Grade II Listed Building	Distance: 78m - Whiterose Farmhouse
	No. of Grade II Listed Buildings within Site Boundary (if any): 2
Scheduled Monument	Distance: 290m - Rippingale village cross
	% Overlap with Site Boundary (if any):

Conservation Area	Distance: 1261m - Dunsby Conservation Area
	% Overlap with Site Boundary (if any):
Registered Park and Garden	Distance: 6885m - Grimsthorpe Castle
	% Overlap with Site Boundary (if any):
LANDSCAPE	
Tree Preservation Order (TPO)	Distance: 262m - 207- Rippingdale Green
	No. of TPO's within Site Boundary (if any): 0
Flood Zone 2	Distance: 708
	% Overlap with Site Boundary (if any):
Flood Zone 3	Distance: 708
	% Overlap with Site Boundary (if any):
LAND, SOIL, AND WATER RESOURCES	
Agricultural Land Classification – Grade I	% Overlap with Site Boundary (if any): No Overlap with Grade 1 Agricultural Land
Agricultural Land Classification – Grade II	% Overlap with Site Boundary (if any): No Overlap with Grade 2 Agricultural Land
Agricultural Land Classification – Grade III	% Overlap with Site Boundary (if any): 100% - Overlap with Grade 3 Agricultural Land
Mineral Safeguarding Area	% Overlap with Site Boundary (if any):
Mineral Consultation Area	% Overlap with Site Boundary (if any):
River	Distance: 1406m
	% Overlap with Site Boundary (if any):
Source Protection Zone	% Overlap with Site Boundary (if any): Direct overlap with Source Protection Zones 2/2c
	and/or 3
COMMUNITY WELLBEING	
Employment Site	Distance: 7670m - SKLP277
	% Overlap with Site Boundary (if any):
Primary Service - Shop	Distance: 4083m
	No. of Shops within Site Boundary (if any): 0
Primary Service – Primary School	Distance: 4135m
	No. of Primary Schools within Site Boundary (if any): 0
Primary Service – Secondary School/College	Distance: 7317m
	No. of Secondary Schools/Colleges within Site Boundary (if any): 0
Primary Service – Surgery	Distance: 6438m
	No. of Surgeries within Site Boundary (if any): 0
Town Centre	Distance: 7592m - Bourne Town Centre
	% Overlap with Site Boundary (if any):
Open Space	Distance: 182m - Station Street Allotments
	% Overlap with Site Boundary (if any):
TRANSPORTATION	1
Bus Route	Distance: 47m
Bus Stop	Distance: 305m
<u>-</u> -	No. of Bus Stops within Site Boundary (if any): 0
Train Station	Distance: Train station further than 15kmm
	No. of Train Stations within Site Boundary (if any): 0
Public Right of Way (PROW)	Distance: 322m - FP off East Street Northwards
i ubiic night of vvay (FROVV)	DISTAINCE, SZZITI - I F UII LAST STEEL NOTHWAIUS

Notes:

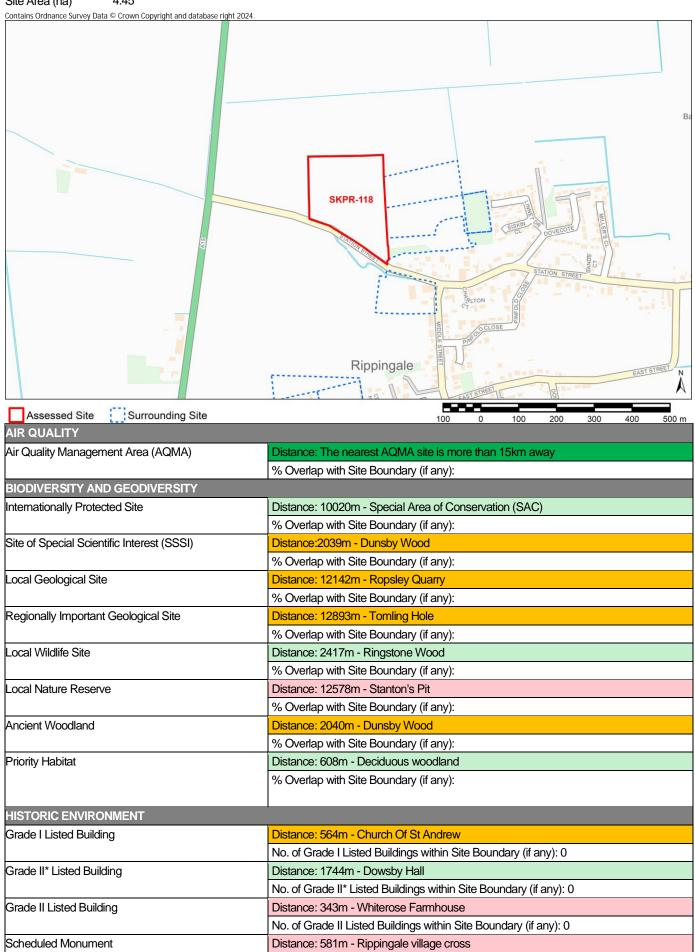
* Distances from sites to constraints have been calculated from a single point at the centre of each site boundary

** % Overlaps and Point Counts have been generated using the full extent of the site boundary of each site

*** In cases where % Overlap is 0 this means the constraint is **adjacent** to the site. Sites with no overlaps will be left blank

Site Name Land North of Station Street (formerly Nunnalees field)

Site Area (ha) 4.45



% Overlap with Site Boundary (if any):

Conservation Area	Distance: 1551m - Dunsby Conservation Area
	% Overlap with Site Boundary (if any):
Registered Park and Garden	Distance: 6945m - Grimsthorpe Castle
	% Overlap with Site Boundary (if any):
LANDSCAPE	
Tree Preservation Order (TPO)	Distance: 554m - 207- Rippingdale Green
	No. of TPO's within Site Boundary (if any): 0
Flood Zone 2	Distance: 996
	% Overlap with Site Boundary (if any):
Flood Zone 3	Distance: 996
	% Overlap with Site Boundary (if any):
LAND, SOIL, AND WATER RESOURCES	
Agricultural Land Classification – Grade I	% Overlap with Site Boundary (if any): No Overlap with Grade 1 Agricultural Land
Agricultural Land Classification – Grade II	% Overlap with Site Boundary (if any): No Overlap with Grade 2 Agricultural Land
Agricultural Land Classification – Grade III	% Overlap with Site Boundary (if any): 100% - Overlap with Grade 3 Agricultural Land
Mineral Safeguarding Area	% Overlap with Site Boundary (if any):
Mineral Consultation Area	% Overlap with Site Boundary (if any):
River	Distance: 1576m
	% Overlap with Site Boundary (if any):
Source Protection Zone	% Overlap with Site Boundary (if any): Direct overlap with Source Protection Zones 2/2c and/or 3
COMMUNITY WELLBEING	
Employment Site	Distance: 7945m - SKLP277
	% Overlap with Site Boundary (if any):
Primary Service - Shop	Distance: 4332m
	No. of Shops within Site Boundary (if any): 0
Primary Service – Primary School	Distance: 3991m
,	No. of Primary Schools within Site Boundary (if any): 0
Primary Service – Secondary School/College	Distance: 7579m
, ,	No. of Secondary Schools/Colleges within Site Boundary (if any): 0
Primary Service – Surgery	Distance: 6245m
3 7	No. of Surgeries within Site Boundary (if any): 0
Town Centre	Distance: 7845m - Bourne Town Centre
	% Overlap with Site Boundary (if any):
Open Space	Distance: 68m - Station Street Allotments
21 2 21 222	% Overlap with Site Boundary (if any): 5
TRANSPORTATION	
Bus Route	Distance: 106m
Bus Stop	Distance: 480m
	No. of Bus Stops within Site Boundary (if any): 0
	1140. Of Bab Clope Will in Ollo Boardary (if arry).
Train Station	
Train Station	Distance: Train station further than 15kmm No. of Train Stations within Site Boundary (if any): 0

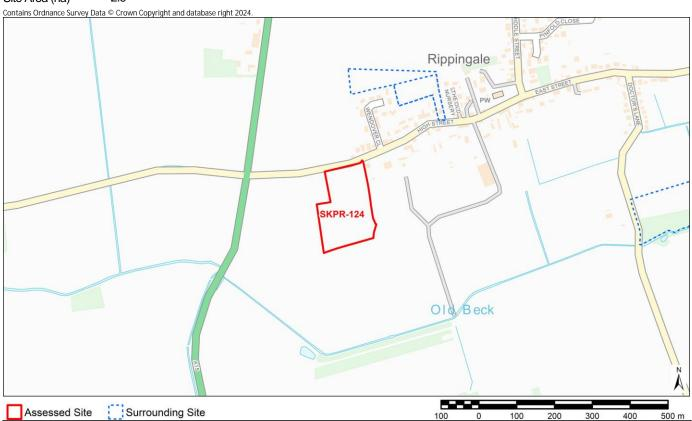
Notes:

* Distances from sites to constraints have been calculated from a single point at the centre of each site boundary

** % Overlaps and Point Counts have been generated using the full extent of the site boundary of each site

*** In cases where % Overlap is 0 this means the constraint is **adjacent** to the site. Sites with no overlaps will be left blank

Site Name Land south of High Street, Rippingale



Assessed Site Surrounding Site	100 0 100 200 300 400 500 m
AIR QUALITY	100 0 100 200 300 400 300 HI
Air Quality Management Area (AQMA)	Distance: The nearest AQMA site is more than 15km away
	% Overlap with Site Boundary (if any):
BIODIVERSITY AND GEODIVERSITY	
Internationally Protected Site	Distance: 9244m - Special Area of Conservation (SAC)
	% Overlap with Site Boundary (if any):
Site of Special Scientific Interest (SSSI)	Distance:1177m - Dunsby Wood
	% Overlap with Site Boundary (if any):
Local Geological Site	Distance: 11464m - Creeton Quarry
	% Overlap with Site Boundary (if any):
Regionally Important Geological Site	Distance: 12552m - Tomling Hole
	% Overlap with Site Boundary (if any):
Local Wildlife Site	Distance: 1613m - Ringstone Wood
	% Overlap with Site Boundary (if any):
Local Nature Reserve	Distance: 11738m - Stanton's Pit
	% Overlap with Site Boundary (if any):
Ancient Woodland	Distance: 1178m - Dunsby Wood
	% Overlap with Site Boundary (if any):
Priority Habitat	Distance: 1170m - Deciduous woodland
	% Overlap with Site Boundary (if any):
HISTORIC ENVIRONMENT	
Grade I Listed Building	Distance: 501m - Church Of St Andrew
	No. of Grade I Listed Buildings within Site Boundary (if any): 0
Grade II* Listed Building	Distance: 2452m - Dowsby Hall
	No. of Grade II* Listed Buildings within Site Boundary (if any): 0
Grade II Listed Building	Distance: 162m - Ringstone House
	No. of Grade II Listed Buildings within Site Boundary (if any): 0
Scheduled Monument	Distance: 561m - Rippingale village cross
	% Overlap with Site Boundary (if any):

Conservation Area	Distance: 1116m - Dunsby Conservation Area
	% Overlap with Site Boundary (if any):
Registered Park and Garden	Distance: 6240m - Grimsthorpe Castle
	% Overlap with Site Boundary (if any):
LANDSCAPE	
Tree Preservation Order (TPO)	Distance: 95m - 308- Rippingdale Rectory High Street
	No. of TPO's within Site Boundary (if any): 0
Flood Zone 2	Distance: 289
	% Overlap with Site Boundary (if any):
Flood Zone 3	Distance: 289
	% Overlap with Site Boundary (if any):
LAND, SOIL, AND WATER RESOURCES	
Agricultural Land Classification – Grade I	% Overlap with Site Boundary (if any): No Overlap with Grade 1 Agricultural Land
Agricultural Land Classification – Grade II	% Overlap with Site Boundary (if any): 100% - Overlap with Grade 2 Agricultural Land
Agricultural Land Classification – Grade III	% Overlap with Site Boundary (if any): No Overlap with Grade 3 Agricultural Land
Mineral Safeguarding Area	% Overlap with Site Boundary (if any):
Mineral Consultation Area	% Overlap with Site Boundary (if any):
River	Distance: 1779m
	% Overlap with Site Boundary (if any):
Source Protection Zone	% Overlap with Site Boundary (if any): Direct overlap with Source Protection Zones 2/2c and/or 3
COMMUNITY WELLBEING	
Employment Site	Distance: 7166m - SKLP277
	% Overlap with Site Boundary (if any):
Primary Service - Shop	Distance: 3498m
	No. of Shops within Site Boundary (if any): 0
Primary Service – Primary School	Distance: 3603m
	No. of Primary Schools within Site Boundary (if any): 0
Primary Service – Secondary School/College	Distance: 6764m
	No. of Secondary Schools/Colleges within Site Boundary (if any): 0
Primary Service – Surgery	Distance: 6589m
	No. of Surgeries within Site Boundary (if any): 0
Town Centre	Distance: 7013m - Bourne Town Centre
	% Overlap with Site Boundary (if any):
Open Space	Distance: 46m - New Cemetery
	% Overlap with Site Boundary (if any): 0
TRANSPORTATION	
Bus Route	Distance: 262m
Bus Stop	Distance: 540m
	No. of Bus Stops within Site Boundary (if any): 0
Train Station	Distance: Train station further than 15kmm
	No. of Train Stations within Site Boundary (if any): 0
Public Right of Way (PROW)	Distance: 652m - Rippingale TF 12 NW

Notes:

* Distances from sites to constraints have been calculated from a single point at the centre of each site boundary

** % Overlaps and Point Counts have been generated using the full extent of the site boundary of each site

*** In cases where % Overlap is 0 this means the constraint is **adjacent** to the site. Sites with no overlaps will be left blank

Site Name Land at 16 High Street, Rippingdale (Larger)



Assessed Site Surrounding Site	100 0 100 200 300 400 500
AIR QUALITY	
Air Quality Management Area (AQMA)	Distance: The nearest AQMA site is more than 15km away
	% Overlap with Site Boundary (if any):
BIODIVERSITY AND GEODIVERSITY	
Internationally Protected Site	Distance: 9582m - Special Area of Conservation (SAC)
	% Overlap with Site Boundary (if any):
Site of Special Scientific Interest (SSSI)	Distance:1528m - Dunsby Wood
	% Overlap with Site Boundary (if any):
Local Geological Site	Distance: 11771m - Creeton Quarry
	% Overlap with Site Boundary (if any):
Regionally Important Geological Site	Distance: 12734m - Tomling Hole
	% Overlap with Site Boundary (if any):
Local Wildlife Site	Distance: 1955m - Ringstone Wood
	% Overlap with Site Boundary (if any):
Local Nature Reserve	Distance: 12092m - Stanton's Pit
	% Overlap with Site Boundary (if any):
Ancient Woodland	Distance: 1528m - Dunsby Wood
	% Overlap with Site Boundary (if any):
Priority Habitat	Distance: 1052m - Deciduous woodland
	% Overlap with Site Boundary (if any):
HISTORIC ENVIRONMENT	
Grade I Listed Building	Distance: 261m - Church Of St Andrew
	No. of Grade I Listed Buildings within Site Boundary (if any): 0
Grade II* Listed Building	Distance: 2121m - Dowsby Hall
Ŭ	No. of Grade II* Listed Buildings within Site Boundary (if any): 0
Grade II Listed Building	Distance: 215m - Ringstone House
-	No. of Grade II Listed Buildings within Site Boundary (if any): 0
Scheduled Monument	Distance: 330m - Rippingale village cross
	% Overlap with Site Boundary (if any):

Conservation Area	Distance: 1231m - Dunsby Conservation Area
	% Overlap with Site Boundary (if any):
Registered Park and Garden	Distance: 6554m - Grimsthorpe Castle
	% Overlap with Site Boundary (if any):
LANDSCAPE	
Tree Preservation Order (TPO)	Distance: 101m - 26-Rippingale, No 2
	No. of TPO's within Site Boundary (if any): 0
Flood Zone 2	Distance: 550
	% Overlap with Site Boundary (if any):
Flood Zone 3	Distance: 556
	% Overlap with Site Boundary (if any):
LAND, SOIL, AND WATER RESOURCES	
Agricultural Land Classification – Grade I	% Overlap with Site Boundary (if any): No Overlap with Grade 1 Agricultural Land
Agricultural Land Classification – Grade II	% Overlap with Site Boundary (if any): 15% - Overlap with Grade 2 Agricultural Land
Agricultural Land Classification – Grade III	% Overlap with Site Boundary (if any): 85% - Overlap with Grade 3 Agricultural Land
Mineral Safeguarding Area	% Overlap with Site Boundary (if any):
Mineral Consultation Area	% Overlap with Site Boundary (if any):
River	Distance: 1618m
	% Overlap with Site Boundary (if any):
Source Protection Zone	% Overlap with Site Boundary (if any): Direct overlap with Source Protection Zones 2/2c and/or 3
COMMUNITY WELLBEING	
Employment Site	Distance: 7458m - SKLP277
	% Overlap with Site Boundary (if any):
Primary Service - Shop	Distance: 3823m
	No. of Shops within Site Boundary (if any): 0
Primary Service – Primary School	Distance: 3904m
	No. of Primary Schools within Site Boundary (if any): 0
Primary Service – Secondary School/College	Distance: 7077m
	No. of Secondary Schools/Colleges within Site Boundary (if any): 0
Primary Service – Surgery	Distance: 6749m
	No. of Surgeries within Site Boundary (if any): 0
Town Centre	Distance: 7337m - Bourne Town Centre
	% Overlap with Site Boundary (if any):
Open Space	Distance: 236m - Parish Church
	% Overlap with Site Boundary (if any):
TRANSPORTATION	
Bus Route	Distance: 376m
Bus Stop	Distance: 317m
	No. of Bus Stops within Site Boundary (if any): 0
Train Station	Distance: Train station further than 15kmm
	No. of Train Stations within Site Boundary (if any): 0
Public Right of Way (PROW)	Distance: 429m - Rippingale TF 12 NW

Notes:

* Distances from sites to constraints have been calculated from a single point at the centre of each site boundary

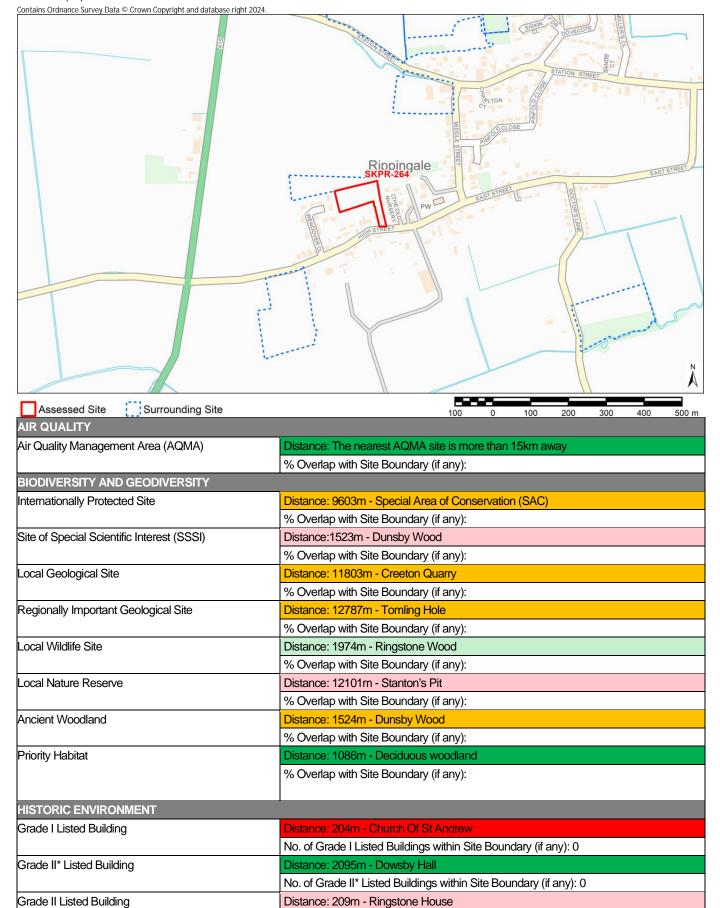
** % Overlaps and Point Counts have been generated using the full extent of the site boundary of each site

*** In cases where % Overlap is 0 this means the constraint is **adjacent** to the site. Sites with no overlaps will be left blank

Site Name Land at 16 High Street, Rippingdale

Site Area (ha) 0.71

Scheduled Monument



No. of Grade II Listed Buildings within Site Boundary (if any): 0

Distance: 273m - Rippingale village cross % Overlap with Site Boundary (if any):

Train Station	Distance: Train station further than 15kmm No. of Train Stations within Site Boundary (if any): 0 Distance: 374m - Rippingale TF 12 NW
Train Station	
	No. of Bus Stops within Site Boundary (if any): 0
Bus Stop	Distance: 259m
Bus Route	Distance: 366m
TRANSPORTATION	Di 4 con
	% Overlap with Site Boundary (if any):
Open Space	Distance: 179m - Parish Church
	% Overlap with Site Boundary (if any):
Town Centre	Distance: 7317m - Bourne Town Centre
	No. of Surgeries within Site Boundary (if any): 0
Primary Service – Surgery	Distance: 6749m
	No. of Secondary Schools/Colleges within Site Boundary (if any): 0
Primary Service – Secondary School/College	Distance: 7053m
	No. of Primary Schools within Site Boundary (if any): 0
Primary Service – Primary School	Distance: 3877m
	No. of Shops within Site Boundary (if any): 0
Primary Service - Shop	Distance: 3803m
	% Overlap with Site Boundary (if any):
Employment Site	Distance: 7427m - SKLP277
COMMUNITY WELLBEING	
	and/or 3
Source Protection Zone	% Overlap with Site Boundary (if any): % Overlap with Site Boundary (if any): Direct overlap with Source Protection Zones 2/2c
1 (170)	% Overlap with Site Boundary (if any):
River	Distance: 1562m
Mineral Consultation Area	% Overlap with Site Boundary (if any):
Mineral Safeguarding Area	% Overlap with Site Boundary (if any):
Agricultural Land Classification – Grade III	% Overlap with Site Boundary (if any): 71% - Overlap with Grade 3 Agricultural Land
Agricultural Land Classification – Grade II	% Overlap with Site Boundary (if any): 29% - Overlap with Grade 2 Agricultural Land
Agricultural Land Classification – Grade I	% Overlap with Site Boundary (if any): No Overlap with Grade 1 Agricultural Land
LAND, SOIL, AND WATER RESOURCES	
	% Overlap with Site Boundary (if any):
Flood Zone 3	Distance: 518
	% Overlap with Site Boundary (if any):
Flood Zone 2	Distance: 512
	1.15. 5 5 5 Maint Site Boardary (ii drij). 6
	No. of TPO's within Site Boundary (if any): 0
Tree Preservation Order (TPO)	Distance: 124m - 26-Rippingale, No 2
LANDSCAPE	70 Crondp with one boundary (ii diriy).
Registered Park and Garden	% Overlap with Site Boundary (if any):
Pagistared Park and Cardon	% Overlap with Site Boundary (if any): Distance: 6585m - Grimsthorpe Castle
Conservation Area	Distance: 1180m - Dunsby Conservation Area

Notes:

* Distances from sites to constraints have been calculated from a single point at the centre of each site boundary

** % Overlaps and Point Counts have been generated using the full extent of the site boundary of each site

*** In cases where % Overlap is 0 this means the constraint is **adjacent** to the site. Sites with no overlaps will be left blank

Site Name Land off Brambling Walk, Rippingale, Bourne



Assessed Site Surrounding Site	100 0 100 200 300 400 500 m
AIR QUALITY	
Air Quality Management Area (AQMA)	Distance: The nearest AQMA site is more than 15km away
	% Overlap with Site Boundary (if any):
BIODIVERSITY AND GEODIVERSITY	
Internationally Protected Site	Distance: 10135m - Special Area of Conservation (SAC)
	% Overlap with Site Boundary (if any):
Site of Special Scientific Interest (SSSI)	Distance:2062m - Dunsby Wood
	% Overlap with Site Boundary (if any):
Local Geological Site	Distance: 12297m - Creeton Quarry
	% Overlap with Site Boundary (if any):
Regionally Important Geological Site	Distance: 13113m - Tomling Hole
	% Overlap with Site Boundary (if any):
Local Wildlife Site	Distance: 2511m - Ringstone Wood
	% Overlap with Site Boundary (if any):
Local Nature Reserve	Distance: 12646m - Stanton's Pit
	% Overlap with Site Boundary (if any):
Ancient Woodland	Distance: 2062m - Dunsby Wood
	% Overlap with Site Boundary (if any):
Priority Habitat	Distance: 788m - Deciduous woodland
	% Overlap with Site Boundary (if any):
HISTORIC ENVIRONMENT	
Grade I Listed Building	Distance: 491m - Church Of St Andrew
	No. of Grade I Listed Buildings within Site Boundary (if any): 0
Grade II* Listed Building	Distance: 1583m - Dowsby Hall
	No. of Grade II* Listed Buildings within Site Boundary (if any): 0
Grade II Listed Building	Distance: 218m - Whiterose Farmhouse
	No. of Grade II Listed Buildings within Site Boundary (if any): 0
Scheduled Monument	Distance: 477m - Rippingale village cross
	% Overlap with Site Boundary (if any):

Conservation Area	Distance: 1387m - Dunsby Conservation Area
	% Overlap with Site Boundary (if any):
Registered Park and Garden	Distance: 7089m - Grimsthorpe Castle
	% Overlap with Site Boundary (if any):
LANDSCAPE	
Tree Preservation Order (TPO)	Distance: 421m - 25-Rippingale (Mill Hill House)
	No. of TPO's within Site Boundary (if any): 0
Flood Zone 2	Distance: 883
	% Overlap with Site Boundary (if any):
Flood Zone 3	Distance: 883
	% Overlap with Site Boundary (if any):
LAND, SOIL, AND WATER RESOURCES	
Agricultural Land Classification – Grade I	% Overlap with Site Boundary (if any): No Overlap with Grade 1 Agricultural Land
Agricultural Land Classification – Grade II	% Overlap with Site Boundary (if any): No Overlap with Grade 2 Agricultural Land
Agricultural Land Classification – Grade III	% Overlap with Site Boundary (if any): 100% - Overlap with Grade 3 Agricultural Land
Mineral Safeguarding Area	% Overlap with Site Boundary (if any):
Mineral Consultation Area	% Overlap with Site Boundary (if any):
River	Distance: 1339m
	% Overlap with Site Boundary (if any):
Source Protection Zone	% Overlap with Site Boundary (if any): Direct overlap with Source Protection Zones 2/2c and/or 3
COMMUNITY WELLBEING	
Employment Site	Distance: 7864m - SKLP277
Employment Site	
	Distance: 7864m - SKLP277 % Overlap with Site Boundary (if any): Distance: 4299m
Employment Site Primary Service - Shop	% Overlap with Site Boundary (if any): Distance: 4299m
Primary Service - Shop	% Overlap with Site Boundary (if any):
	% Overlap with Site Boundary (if any): Distance: 4299m No. of Shops within Site Boundary (if any): 0 Distance: 3934m
Primary Service - Shop Primary Service – Primary School	% Overlap with Site Boundary (if any): Distance: 4299m No. of Shops within Site Boundary (if any): 0
Primary Service - Shop	% Overlap with Site Boundary (if any): Distance: 4299m No. of Shops within Site Boundary (if any): 0 Distance: 3934m No. of Primary Schools within Site Boundary (if any): 0 Distance: 7523m
Primary Service - Shop Primary Service - Primary School Primary Service - Secondary School/College	% Overlap with Site Boundary (if any): Distance: 4299m No. of Shops within Site Boundary (if any): 0 Distance: 3934m No. of Primary Schools within Site Boundary (if any): 0 Distance: 7523m No. of Secondary Schools/Colleges within Site Boundary (if any): 0
Primary Service - Shop Primary Service – Primary School	% Overlap with Site Boundary (if any): Distance: 4299m No. of Shops within Site Boundary (if any): 0 Distance: 3934m No. of Primary Schools within Site Boundary (if any): 0 Distance: 7523m No. of Secondary Schools/Colleges within Site Boundary (if any): 0 Distance: 6210m
Primary Service - Shop Primary Service - Primary School Primary Service - Secondary School/College Primary Service - Surgery	% Overlap with Site Boundary (if any): Distance: 4299m No. of Shops within Site Boundary (if any): 0 Distance: 3934m No. of Primary Schools within Site Boundary (if any): 0 Distance: 7523m No. of Secondary Schools/Colleges within Site Boundary (if any): 0 Distance: 6210m No. of Surgeries within Site Boundary (if any): 0
Primary Service - Shop Primary Service - Primary School Primary Service - Secondary School/College	% Overlap with Site Boundary (if any): Distance: 4299m No. of Shops within Site Boundary (if any): 0 Distance: 3934m No. of Primary Schools within Site Boundary (if any): 0 Distance: 7523m No. of Secondary Schools/Colleges within Site Boundary (if any): 0 Distance: 6210m No. of Surgeries within Site Boundary (if any): 0 Distance: 7804m - Bourne Town Centre
Primary Service - Shop Primary Service - Primary School Primary Service - Secondary School/College Primary Service - Surgery Town Centre	% Overlap with Site Boundary (if any): Distance: 4299m No. of Shops within Site Boundary (if any): 0 Distance: 3934m No. of Primary Schools within Site Boundary (if any): 0 Distance: 7523m No. of Secondary Schools/Colleges within Site Boundary (if any): 0 Distance: 6210m No. of Surgeries within Site Boundary (if any): 0 Distance: 7804m - Bourne Town Centre % Overlap with Site Boundary (if any):
Primary Service - Shop Primary Service - Primary School Primary Service - Secondary School/College Primary Service - Surgery	% Overlap with Site Boundary (if any): Distance: 4299m No. of Shops within Site Boundary (if any): 0 Distance: 3934m No. of Primary Schools within Site Boundary (if any): 0 Distance: 7523m No. of Secondary Schools/Colleges within Site Boundary (if any): 0 Distance: 6210m No. of Surgeries within Site Boundary (if any): 0 Distance: 7804m - Bourne Town Centre % Overlap with Site Boundary (if any): Distance: 216m - Station Street Allotments
Primary Service - Shop Primary Service - Primary School Primary Service - Secondary School/College Primary Service - Surgery Town Centre Open Space	% Overlap with Site Boundary (if any): Distance: 4299m No. of Shops within Site Boundary (if any): 0 Distance: 3934m No. of Primary Schools within Site Boundary (if any): 0 Distance: 7523m No. of Secondary Schools/Colleges within Site Boundary (if any): 0 Distance: 6210m No. of Surgeries within Site Boundary (if any): 0 Distance: 7804m - Bourne Town Centre % Overlap with Site Boundary (if any):
Primary Service - Shop Primary Service - Primary School Primary Service - Secondary School/College Primary Service - Surgery Town Centre	% Overlap with Site Boundary (if any): Distance: 4299m No. of Shops within Site Boundary (if any): 0 Distance: 3934m No. of Primary Schools within Site Boundary (if any): 0 Distance: 7523m No. of Secondary Schools/Colleges within Site Boundary (if any): 0 Distance: 6210m No. of Surgeries within Site Boundary (if any): 0 Distance: 7804m - Bourne Town Centre % Overlap with Site Boundary (if any): Distance: 216m - Station Street Allotments
Primary Service - Shop Primary Service - Primary School Primary Service - Secondary School/College Primary Service - Surgery Town Centre Open Space TRANSPORTATION Bus Route	% Overlap with Site Boundary (if any): Distance: 4299m No. of Shops within Site Boundary (if any): 0 Distance: 3934m No. of Primary Schools within Site Boundary (if any): 0 Distance: 7523m No. of Secondary Schools/Colleges within Site Boundary (if any): 0 Distance: 6210m No. of Surgeries within Site Boundary (if any): 0 Distance: 7804m - Bourne Town Centre % Overlap with Site Boundary (if any): Distance: 216m - Station Street Allotments % Overlap with Site Boundary (if any):
Primary Service - Shop Primary Service - Primary School Primary Service - Secondary School/College Primary Service - Surgery Town Centre Open Space TRANSPORTATION	% Overlap with Site Boundary (if any): Distance: 4299m No. of Shops within Site Boundary (if any): 0 Distance: 3934m No. of Primary Schools within Site Boundary (if any): 0 Distance: 7523m No. of Secondary Schools/Colleges within Site Boundary (if any): 0 Distance: 6210m No. of Surgeries within Site Boundary (if any): 0 Distance: 7804m - Bourne Town Centre % Overlap with Site Boundary (if any): Distance: 216m - Station Street Allotments % Overlap with Site Boundary (if any): Distance: 160m Distance: 251m
Primary Service - Shop Primary Service - Primary School Primary Service - Secondary School/College Primary Service - Surgery Town Centre Open Space TRANSPORTATION Bus Route Bus Stop	% Overlap with Site Boundary (if any): Distance: 4299m No. of Shops within Site Boundary (if any): 0 Distance: 3934m No. of Primary Schools within Site Boundary (if any): 0 Distance: 7523m No. of Secondary Schools/Colleges within Site Boundary (if any): 0 Distance: 6210m No. of Surgeries within Site Boundary (if any): 0 Distance: 7804m - Bourne Town Centre % Overlap with Site Boundary (if any): Distance: 216m - Station Street Allotments % Overlap with Site Boundary (if any): Distance: 160m Distance: 251m No. of Bus Stops within Site Boundary (if any): 0
Primary Service - Shop Primary Service - Primary School Primary Service - Secondary School/College Primary Service - Surgery Town Centre Open Space TRANSPORTATION Bus Route	% Overlap with Site Boundary (if any): Distance: 4299m No. of Shops within Site Boundary (if any): 0 Distance: 3934m No. of Primary Schools within Site Boundary (if any): 0 Distance: 7523m No. of Secondary Schools/Colleges within Site Boundary (if any): 0 Distance: 6210m No. of Surgeries within Site Boundary (if any): 0 Distance: 7804m - Bourne Town Centre % Overlap with Site Boundary (if any): Distance: 216m - Station Street Allotments % Overlap with Site Boundary (if any): Distance: 160m Distance: 251m No. of Bus Stops within Site Boundary (if any): 0 Distance: Train station further than 15kmm
Primary Service - Shop Primary Service - Primary School Primary Service - Secondary School/College Primary Service - Surgery Town Centre Open Space TRANSPORTATION Bus Route Bus Stop	% Overlap with Site Boundary (if any): Distance: 4299m No. of Shops within Site Boundary (if any): 0 Distance: 3934m No. of Primary Schools within Site Boundary (if any): 0 Distance: 7523m No. of Secondary Schools/Colleges within Site Boundary (if any): 0 Distance: 6210m No. of Surgeries within Site Boundary (if any): 0 Distance: 7804m - Bourne Town Centre % Overlap with Site Boundary (if any): Distance: 216m - Station Street Allotments % Overlap with Site Boundary (if any): Distance: 160m Distance: 251m No. of Bus Stops within Site Boundary (if any): 0

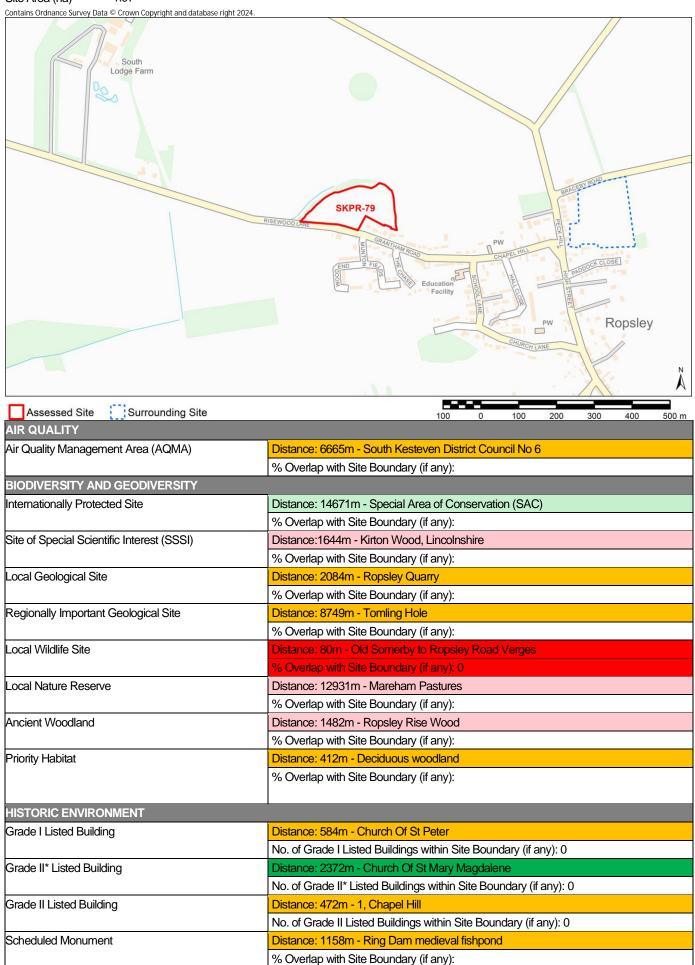
Notes:

* Distances from sites to constraints have been calculated from a single point at the centre of each site boundary

** % Overlaps and Point Counts have been generated using the full extent of the site boundary of each site

*** In cases where % Overlap is 0 this means the constraint is **adjacent** to the site. Sites with no overlaps will be left blank

Site Name Land at Ropsley



lo :	D: 4 005 D 1 0 6 4	
Conservation Area	Distance: 365m - Ropsley Conservation Area	
De viete ve d Devle en d Oevele v	% Overlap with Site Boundary (if any):	
Registered Park and Garden	Distance: 5365m - Belton House	
1.411000405	% Overlap with Site Boundary (if any):	
LANDSCAPE	Div. one TDO one	
Tree Preservation Order (TPO)	Distance: 208m - TPO-393	
	No. of TPO's within Site Boundary (if any): 0	
- · · - ·		
Flood Zone 2	Distance: 887	
	% Overlap with Site Boundary (if any):	
Flood Zone 3	Distance: 887	
	% Overlap with Site Boundary (if any):	
LAND, SOIL, AND WATER RESOURCES		
Agricultural Land Classification – Grade I	% Overlap with Site Boundary (if any): No Overlap with Grade 1 Agricultural Land	
Agricultural Land Classification – Grade II	% Overlap with Site Boundary (if any): No Overlap with Grade 2 Agricultural Land	
Agricultural Land Classification – Grade III	% Overlap with Site Boundary (if any): 100% - Overlap with Grade 3 Agricultural Land	
Mineral Safeguarding Area	% Overlap with Site Boundary (if any): Limestone Mineral Safeguarding Area (100% Overlap)	
Mineral Consultation Area	% Overlap with Site Boundary (if any):	
River	Distance: 3198m	
	% Overlap with Site Boundary (if any):	
Source Protection Zone	% Overlap with Site Boundary (if any): Direct overlap with Source Protection Zones 2/20 and/or 3	
COMMUNITY WELLBEING		
Employment Site	Distance: 6856m - SKLP323	
	% Overlap with Site Boundary (if any):	
Primary Service - Shop	Distance: 5988m	
	No. of Shops within Site Boundary (if any): 0	
Primary Service – Primary School	Distance: 333m	
	No. of Primary Schools within Site Boundary (if any): 0	
Primary Service – Secondary School/College	Distance: 6535m	
	No. of Secondary Schools/Colleges within Site Boundary (if any): 0	
Primary Service – Surgery	Distance: 5976m	
	No. of Surgeries within Site Boundary (if any): 0	
Town Centre	Distance: 7097m - Grantham Town Centre	
	% Overlap with Site Boundary (if any):	
Open Space	Distance: 157m	
	% Overlap with Site Boundary (if any):	
TRANSPORTATION		
Bus Route	Distance: 56m	
Bus Stop	Distance: 73m	
	No. of Bus Stops within Site Boundary (if any): 0	
Train Station	Distance: 7449m	
	No. of Train Stations within Site Boundary (if any): 0	
Public Right of Way (PROW)	Distance: 4m - Diverted to new route LCC Legal Event Order 16.07.09	

Notes:

* Distances from sites to constraints have been calculated from a single point at the centre of each site boundary

** % Overlaps and Point Counts have been generated using the full extent of the site boundary of each site

^{***} In cases where % Overlap is 0 this means the constraint is **adjacent** to the site. Sites with no overlaps will be left blank

Site Name Land off Braceby Road, Ropsley



						A
Assessed Site Surrounding Site	100	0 100	200	300	400	500 m
AIR QUALITY	100	0 100	200	500	400	000 111
Air Quality Management Area (AQMA)	Distance: 7321m - South Kesteven District	Council No	6			
	% Overlap with Site Boundary (if any):					
BIODIVERSITY AND GEODIVERSITY						
Internationally Protected Site	Distance: 14463m - Special Area of Conse	ervation (SA	C)			
	% Overlap with Site Boundary (if any):					
Site of Special Scientific Interest (SSSI)	Distance:1979m - Kirton Wood, Lincolnshir	re				
	% Overlap with Site Boundary (if any):					
Local Geological Site	Distance: 1805m - Ropsley Quarry					
	% Overlap with Site Boundary (if any):					
Regionally Important Geological Site	Distance: 8895m - Tomling Hole					
	% Overlap with Site Boundary (if any):					
Local Wildlife Site	Distance: 285m - Ropsley Heath Road Ver	rges				
	% Overlap with Site Boundary (if any):					
Local Nature Reserve	Distance: 12540m - Mareham Pastures					
	% Overlap with Site Boundary (if any):					
Ancient Woodland	Distance: 1977m - Kirton Wood					
	% Overlap with Site Boundary (if any):					
Priority Habitat	Distance: 484m - Deciduous woodland					
	% Overlap with Site Boundary (if any):					
HISTORIC ENVIRONMENT						
Grade I Listed Building	Distance: 346m - Church Of St Peter					
	No. of Grade I Listed Buildings within Site B	Boundary (if	any): 0			
Grade II* Listed Building	Distance: 2355m - Church Of St Maragret					
	No. of Grade II* Listed Buildings within Site	Boundary	(if any): 0)		
Grade II Listed Building	Distance: 222m - 1, Chapel Hill					
	No. of Grade II Listed Buildings within Site B	Boundary (i	fany): 0			
Scheduled Monument	Distance: 763m - Ring Dam medieval fishp	ond				
	% Overlap with Site Boundary (if any):					

Conservation Area	Distance: 97m - Ropsley Conservation Area
	% Overlap with Site Boundary (if any): 0
Registered Park and Garden	Distance: 5648m - Culverthorpe Hall
	% Overlap with Site Boundary (if any):
LANDSCAPE	
Tree Preservation Order (TPO)	Distance: 175m - 65-Ropsley
	No. of TPO's within Site Boundary (if any): 0
Flood Zone 2	Distance: 476
	% Overlap with Site Boundary (if any):
Flood Zone 3	Distance: 476
	% Overlap with Site Boundary (if any):
LAND, SOIL, AND WATER RESOURCES	
Agricultural Land Classification – Grade I	% Overlap with Site Boundary (if any): No Overlap with Grade 1 Agricultural Land
Agricultural Land Classification – Grade II	% Overlap with Site Boundary (if any): No Overlap with Grade 2 Agricultural Land
Agricultural Land Classification – Grade III	% Overlap with Site Boundary (if any): 100% - Overlap with Grade 3 Agricultural Land
Mineral Safeguarding Area	% Overlap with Site Boundary (if any): Limestone Mineral Safeguarding Area (100% Overlap)
Mineral Consultation Area	% Overlap with Site Boundary (if any):
River	Distance: 2616m
IVIVEI	% Overlap with Site Boundary (if any):
Source Protection Zone	
Source Protection Zone	% Overlap with Site Boundary (if any): Direct overlap with Source Protection Zones 2/2c and/or 3
COMMUNITY WELLBEING	
Employment Site	Distance: 7493m - SKLP323
	% Overlap with Site Boundary (if any):
Primary Service - Shop	Distance: 6610m
	No. of Shops within Site Boundary (if any): 0
Primary Service – Primary School	Distance: 411m
	No. of Primary Schools within Site Boundary (if any): 0
Primary Service – Secondary School/College	Distance: 7172m
	No. of Secondary Schools/Colleges within Site Boundary (if any): 0
Primary Service – Surgery	Distance: 6596m
	No. of Surgeries within Site Boundary (if any): 0
Town Centre	Distance: 7749m - Grantham Town Centre
	% Overlap with Site Boundary (if any):
Open Space	Distance: 103m - Ropsley Recreation Ground
	% Overlap with Site Boundary (if any):
TRANSPORTATION	
Bus Route	Distance: 188m
Bus Stop	Distance: 142m
	No. of Bus Stops within Site Boundary (if any): 0
Train Station	Distance: 8104m
	No. of Train Stations within Site Boundary (if any): 0
Public Right of Way (PROW)	Distance: 69m - East of Ropsley

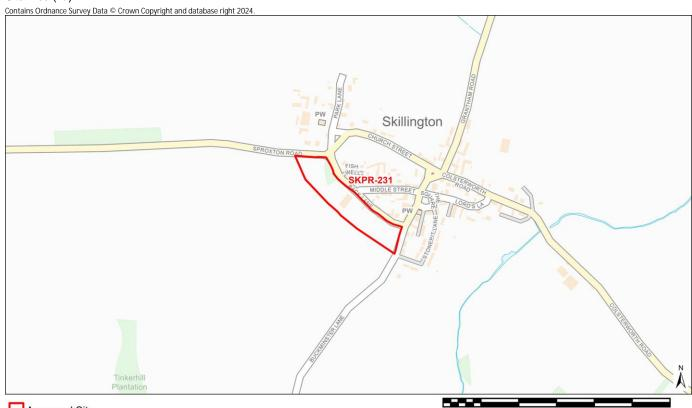
Notes:

* Distances from sites to constraints have been calculated from a single point at the centre of each site boundary

** % Overlaps and Point Counts have been generated using the full extent of the site boundary of each site

^{***} In cases where % Overlap is 0 this means the constraint is **adjacent** to the site. Sites with no overlaps will be left blank

Site Name Land to the west of Skillington



Assessed Site	100 0 100 200 300 400 500 m
AIR QUALITY	100 0 100 200 000 400 000 111
Air Quality Management Area (AQMA)	Distance: 9508m - South Kesteven District Council No 6
	% Overlap with Site Boundary (if any):
BIODIVERSITY AND GEODIVERSITY	
Internationally Protected Site	Distance: 14543m - Special Area of Conservation (SAC)
	% Overlap with Site Boundary (if any):
Site of Special Scientific Interest (SSSI)	Distance:2587m - King Lud's Entrenchment & The Drift
	% Overlap with Site Boundary (if any):
Local Geological Site	Distance: 5745m - Great Ponton Quarry
	% Overlap with Site Boundary (if any):
Regionally Important Geological Site	Distance: 2737m - Colsterworth No 2 Quarry Extension, Crossway Farm, Stainby
	% Overlap with Site Boundary (if any):
Local Wildlife Site	Distance: 790m - Skillington Road Verges
	% Overlap with Site Boundary (if any):
Local Nature Reserve	Distance: The nearest LNR is more than 15km away
	% Overlap with Site Boundary (if any):
Ancient Woodland	Distance: 4449m - Cockle Holt
	% Overlap with Site Boundary (if any):
Priority Habitat	Distance: 380m - No main habitat but additional habitats present
	% Overlap with Site Boundary (if any):
HISTORIC ENVIRONMENT	
Grade I Listed Building	Distance: 223m - Church Of St James
	No. of Grade I Listed Buildings within Site Boundary (if any): 0
Grade II* Listed Building	Distance: 2954m - Chapel Cottage
	No. of Grade II* Listed Buildings within Site Boundary (if any): 0
Grade II Listed Building	Distance: 168m - Village Cross
	No. of Grade II Listed Buildings within Site Boundary (if any): 0
Scheduled Monument	Distance: 2065m - Medieval monastic grange with building platforms and dovecote at Saltby

	% Overlap with Site Boundary (if any):
Conservation Area	Distance: 31m - Skillington Conservation Area
Conservation / trea	% Overlap with Site Boundary (if any): 0
Registered Park and Garden	Distance: 2547m - Stoke Rochford Hall
registered Fairt and Saideri	% Overlap with Site Boundary (if any):
LANDSCAPE	70 Overlap Will Old Boardary (Irally).
Tree Preservation Order (TPO)	Distance: 53m - 281- Skillington Back Lane
Tree reservation order (11 o)	No. of TPO's within Site Boundary (if any): 0
	110. 01 11 0 0 Within Oile Bearidary (in arry).
Flood Zone 2	Distance: 397
1 1000 20110 2	% Overlap with Site Boundary (if any):
Flood Zone 3	Distance: 2976
1 1000 20116 3	% Overlap with Site Boundary (if any):
LAND, SOIL, AND WATER RESOURCES	70 Overlap with Oite Boundary (if arry).
Agricultural Land Classification – Grade I	% Overlap with Site Boundary (if any): No Overlap with Grade 1 Agricultural Land
Agricultural Land Classification – Grade II	% Overlap with Site Boundary (if any): No Overlap with Grade 1 Agricultural Land
Agricultural Land Classification – Grade III	% Overlap with Site Boundary (if any): 100% - Overlap with Grade 3 Agricultural Land
Mineral Safeguarding Area	% Overlap with Site Boundary (if any): Limestone Mineral Safeguarding Area (100%
ivilineral Saleguarding Area	Overlap)
Mineral Consultation Area	% Overlap with Site Boundary (if any): 100
River	Distance: 2958m
	% Overlap with Site Boundary (if any):
Source Protection Zone	% Overlap with Site Boundary (if any): No overlap with Source Protection Zones
COMMUNITY WELLBEING	
Employment Site	Distance: 7079m - SKLP323
	% Overlap with Site Boundary (if any):
Primary Service - Shop	Distance: 3679m
	No. of Shops within Site Boundary (if any): 0
Primary Service – Primary School	Distance: 3911m
	No. of Primary Schools within Site Boundary (if any): 0
Primary Service – Secondary School/College	Distance: 8596m
	No. of Secondary Schools/Colleges within Site Boundary (if any): 0
Primary Service – Surgery	Distance: 3836m
, , , , ,	No. of Surgeries within Site Boundary (if any): 0
Town Centre	Distance: 9926m - Grantham Town Centre
	% Overlap with Site Boundary (if any):
Open Space	Distance: 147m - Triangular Open Space At Road Junction
-	% Overlap with Site Boundary (if any):
TRANSPORTATION	
Bus Route	Distance: 269m
Bus Stop	Distance: 242m
	No. of Bus Stops within Site Boundary (if any): 0
Train Station	Distance: 9672m
Public Right of Way (PROW)	Distance: 160m - Skillington
Primary Service – Surgery Town Centre Open Space TRANSPORTATION Bus Route Bus Stop Train Station	No. of Secondary Schools/Colleges within Site Boundary (if any): 0 Distance: 3836m No. of Surgeries within Site Boundary (if any): 0 Distance: 9926m - Grantham Town Centre % Overlap with Site Boundary (if any): Distance: 147m - Triangular Open Space At Road Junction % Overlap with Site Boundary (if any): Distance: 269m Distance: 242m No. of Bus Stops within Site Boundary (if any): 0 Distance: 9672m No. of Train Stations within Site Boundary (if any): 0

Notes:

* Distances from sites to constraints have been calculated from a single point at the centre of each site boundary

 $^{^{\}star\star}$ % Overlaps and Point Counts have been generated using the full extent of the site boundary of each site

^{***} In cases where % Overlap is 0 this means the constraint is **adjacent** to the site. Sites with no overlaps will be left blank

Site Name Land South west of the High Street /B1176



Assessed Site Surrounding Site	100 0 100 200 300 400 500 m
AIR QUALITY	
Air Quality Management Area (AQMA)	Distance: The nearest AQMA site is more than 15km away
	% Overlap with Site Boundary (if any):
BIODIVERSITY AND GEODIVERSITY	
Internationally Protected Site	Distance: 2528m - Special Area of Conservation (SAC)
	% Overlap with Site Boundary (if any):
Site of Special Scientific Interest (SSSI)	Distance:801m - Swinstead Valley
	% Overlap with Site Boundary (if any):
Local Geological Site	Distance: 2252m - Creeton Quarry
	% Overlap with Site Boundary (if any):
Regionally Important Geological Site	Distance: 5819m - Tomling Hole
	% Overlap with Site Boundary (if any):
Local Wildlife Site	Distance: 711m - Swinstead, Forstedd Hill Road Verges
	% Overlap with Site Boundary (if any):
Local Nature Reserve	Distance: 5468m - Stanton's Pit
	% Overlap with Site Boundary (if any):
Ancient Woodland	Distance: 1021m - Bitchneaves Wood
	% Overlap with Site Boundary (if any):
Priority Habitat	Distance: 204m - Traditional orchard
	% Overlap with Site Boundary (if any):
HISTORIC ENVIRONMENT	
Grade I Listed Building	Distance: 283m - Church Of St. Mary
	No. of Grade I Listed Buildings within Site Boundary (if any): 0
Grade II* Listed Building	Distance: 2260m - Church Of St Nicholas
	No. of Grade II* Listed Buildings within Site Boundary (if any): 0
Grade II Listed Building	Distance: 83m - No. 29 And 31 And Workshop
_	No. of Grade II Listed Buildings within Site Boundary (if any): 0
Scheduled Monument	Distance: 238m - Swinstead village cross
	% Overlap with Site Boundary (if any):

Conservation Area	Distance: 27m - Swinstead Conservation Area
0.000.000.000	% Overlap with Site Boundary (if any): 2
Registered Park and Garden	Distance: 1302m - Grimsthorpe Castle
	% Overlap with Site Boundary (if any):
LANDSCAPE	(i.e., y)
Tree Preservation Order (TPO)	Distance: 85m - 212- Swinstead
	No. of TPO's within Site Boundary (if any): 0
Flood Zone 2	Distance: 846
	% Overlap with Site Boundary (if any):
Flood Zone 3	Distance: 849
	% Overlap with Site Boundary (if any):
LAND, SOIL, AND WATER RESOURCES	
Agricultural Land Classification – Grade I	% Overlap with Site Boundary (if any): No Overlap with Grade 1 Agricultural Land
Agricultural Land Classification – Grade II	% Overlap with Site Boundary (if any): No Overlap with Grade 2 Agricultural Land
Agricultural Land Classification – Grade III	% Overlap with Site Boundary (if any): 100% - Overlap with Grade 3 Agricultural Land
Mineral Safeguarding Area	% Overlap with Site Boundary (if any): Limestone Mineral Safeguarding Area (100% Overlap)
Mineral Consultation Area	% Overlap with Site Boundary (if any):
River	Distance: 854m
	% Overlap with Site Boundary (if any):
Source Protection Zone	% Overlap with Site Boundary (if any): Direct overlap with Source Protection Zones 2/2c and/or 3
COMMUNITY WELLBEING	
Employment Site	Distance: 7330m - SKLP236
	% Overlap with Site Boundary (if any):
Primary Service - Shop	Distance: 3134m
	No. of Shops within Site Boundary (if any): 0
Primary Service – Primary School	Distance: 3060m
	No. of Primary Schools within Site Boundary (if any): 0
Primary Service – Secondary School/College	Distance: 2603m
	No. of Secondary Schools/Colleges within Site Boundary (if any): 0
Primary Service – Surgery	Distance: 2521m
	No. of Surgeries within Site Boundary (if any): 0
Town Centre	Distance: 8048m - Bourne Town Centre
	% Overlap with Site Boundary (if any):
Open Space	Distance: 135m
	% Overlap with Site Boundary (if any):
TRANSPORTATION	
Bus Route	Distance: 80m
Bus Stop	Distance: 243m
	No. of Bus Stops within Site Boundary (if any): 0
Train Station	Distance: Train station further than 15kmm
	No. of Train Stations within Site Boundary (if any): 0
Public Right of Way (PROW)	Distance: 132m - Fp West of Swinstead joining Fp8

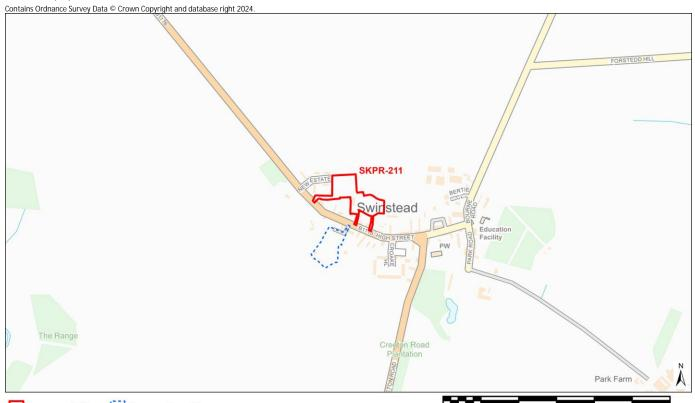
Notes:

* Distances from sites to constraints have been calculated from a single point at the centre of each site boundary

** % Overlaps and Point Counts have been generated using the full extent of the site boundary of each site

^{***} In cases where % Overlap is 0 this means the constraint is **adjacent** to the site. Sites with no overlaps will be left blank

Site Name Land North of the High Street /B1176



Assessed Site Surrounding Site	100 0 100 200 300 400 50	00 m
AIR QUALITY	100 0 100 200 100 00	
Air Quality Management Area (AQMA)	Distance: The nearest AQMA site is more than 15km away	
	% Overlap with Site Boundary (if any):	
BIODIVERSITY AND GEODIVERSITY		
Internationally Protected Site	Distance: 2589m - Special Area of Conservation (SAC)	
	% Overlap with Site Boundary (if any):	
Site of Special Scientific Interest (SSSI)	Distance:874m - Swinstead Valley	
	% Overlap with Site Boundary (if any):	
Local Geological Site	Distance: 2395m - Creeton Quarry	
	% Overlap with Site Boundary (if any):	
Regionally Important Geological Site	Distance: 5793m - Tomling Hole	
	% Overlap with Site Boundary (if any):	
Local Wildlife Site	Distance: 578m - Swinstead, Forstedd Hill Road Verges	
	% Overlap with Site Boundary (if any):	
Local Nature Reserve	Distance: 5572m - Stanton's Pit	
	% Overlap with Site Boundary (if any):	
Ancient Woodland	Distance: 922m - Bitchneaves Wood	
	% Overlap with Site Boundary (if any):	
Priority Habitat	Distance: 176m - Traditional orchard	
	% Overlap with Site Boundary (if any):	
HISTORIC ENVIRONMENT		
Grade I Listed Building	Distance: 264m - Church Of St. Mary	
	No. of Grade I Listed Buildings within Site Boundary (if any): 0	
Grade II* Listed Building	Distance: 2319m - Church Of St Nicholas	
	No. of Grade II* Listed Buildings within Site Boundary (if any): 0	
Grade II Listed Building	Distance: 56m - 42, High Street	
	No. of Grade II Listed Buildings within Site Boundary (if any): 0	
Scheduled Monument	Distance: 205m - Swinstead village cross	
	% Overlap with Site Boundary (if any):	

Conservation Area	Distance: 10m - Swinstead Conservation Area
	% Overlap with Site Boundary (if any): 16
Registered Park and Garden	Distance: 1214m - Grimsthorpe Castle
	% Overlap with Site Boundary (if any):
LANDSCAPE	(a supplementally (a supplemen
Tree Preservation Order (TPO)	Distance: 139m - 212- Swinstead
	No. of TPO's within Site Boundary (if any): 0
	7 77
Flood Zone 2	Distance: 939
	% Overlap with Site Boundary (if any):
Flood Zone 3	Distance: 941
	% Overlap with Site Boundary (if any):
LAND, SOIL, AND WATER RESOURCES	
Agricultural Land Classification – Grade I	% Overlap with Site Boundary (if any): No Overlap with Grade 1 Agricultural Land
Agricultural Land Classification – Grade II	% Overlap with Site Boundary (if any): No Overlap with Grade 2 Agricultural Land
Agricultural Land Classification – Grade III	% Overlap with Site Boundary (if any): 100% - Overlap with Grade 3 Agricultural Land
Mineral Safeguarding Area	% Overlap with Site Boundary (if any): Limestone Mineral Safeguarding Area (100% Overlap)
Mineral Consultation Area	% Overlap with Site Boundary (if any):
River	Distance: 948m
	% Overlap with Site Boundary (if any):
Source Protection Zone	% Overlap with Site Boundary (if any): Direct overlap with Source Protection Zones 2/2c and/or 3
COMMUNITY WELLBEING	
Employment Site	Distance: 7321m - SKLP236
	% Overlap with Site Boundary (if any):
Primary Service - Shop	Distance: 3062m
	No. of Shops within Site Boundary (if any): 0
Primary Service – Primary School	Distance: 2993m
	No. of Primary Schools within Site Boundary (if any): 0
Primary Service – Secondary School/College	Distance: 2532m
	No. of Secondary Schools/Colleges within Site Boundary (if any): 0
Primary Service – Surgery	Distance: 2445m
	No. of Surgeries within Site Boundary (if any): 0
Town Centre	Distance: 8023m - Bourne Town Centre
	% Overlap with Site Boundary (if any):
Open Space	Distance: 158m
	% Overlap with Site Boundary (if any):
TRANSPORTATION	
Bus Route	Distance: 67m
Bus Stop	Distance: 210m
	No. of Bus Stops within Site Boundary (if any): 0
Train Station	Distance: Train station further than 15kmm
	No. of Train Stations within Site Boundary (if any): 0
Public Right of Way (PROW)	Distance: 160m - Fp West of Swinstead joining Fp8

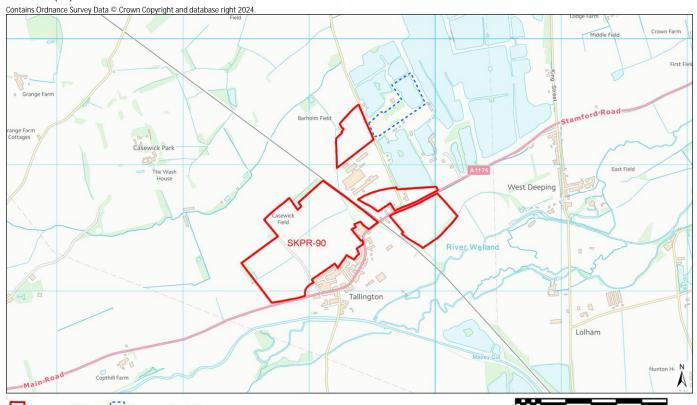
Notes:

* Distances from sites to constraints have been calculated from a single point at the centre of each site boundary

** % Overlaps and Point Counts have been generated using the full extent of the site boundary of each site

^{***} In cases where % Overlap is 0 this means the constraint is **adjacent** to the site. Sites with no overlaps will be left blank

Site Name Land to the North of tallington



Distance: The nearest AOMA site is more than 15km away % Overlap with Site Boundary (if any): Distance: 3961m - Special Area of Conservation (SAC) % Overlap with Site Boundary (if any): Distance: 3961m - Special Area of Conservation (SAC) % Overlap with Site Boundary (if any): Distance: 791m - Langtoff Gravel Pits % Overlap with Site Boundary (if any): Distance: 7511m - Baston No. 2 Pit % Overlap with Site Boundary (if any): Distance: 750m - Tallington Lakes % Overlap with Site Boundary (if any): Distance: 550m - Tallington Lakes % Overlap with Site Boundary (if any): Distance: 9819m - Grimeshaw Wood % Overlap with Site Boundary (if any): Distance: 2580m - Uffington New Wood % Overlap with Site Boundary (if any): Distance: 321m - Deciduous woodland % Overlap with Site Boundary (if any): Distance: 321m - Deciduous woodland % Overlap with Site Boundary (if any): Distance: 321m - Deciduous woodland % Overlap with Site Boundary (if any): Distance: 321m - Deciduous woodland % Overlap with Site Boundary (if any): Distance: 674m - Church Of St. Lawrence No. of Grade I Listed Building within Site Boundary (if any): 0 Distance: 2017m - The Manor House No. of Grade II* Listed Buildings within Site Boundary (if any): 0 Distance: 182m - Barn And Waggon Hovel To Manor Farmhouse No. of Grade II Listed Buildings within Site Boundary (if any): 0	Assessed Site Surrounding Site	200 0 200 400 600 800 1,000 m
% Overlap with Site Boundary (if any): ### Distance: 3961m - Special Area of Conservation (SAC) ### Overlap with Site Boundary (if any): ### Distance: 3961m - Special Area of Conservation (SAC) ### Overlap with Site Boundary (if any): ### Distance: 7511m - Langtoft Gravel Pits ### Overlap with Site Boundary (if any): ### Distance: 7511m - Baston No. 2 Pit ### Overlap with Site Boundary (if any): ### Distance: ### Overlap with Site Boundary (if any): ### Distance: ### Overlap with Site Boundary (if any): ### Distance: 550m - Tallington Lakes ### Overlap with Site Boundary (if any): ### Distance: 9819m - Grimeshaw Wood ### Overlap with Site Boundary (if any): ### Distance: 2580m - Uffington New Wood ### Overlap with Site Boundary (if any): ### Distance: 321m - Deciduous woodland ### Overlap with Site Boundary (if any): ### Distance: 321m - Deciduous woodland ### Overlap with Site Boundary (if any): ### Distance: 674m - Church Of St. Lawrence No. of Grade I Listed Building within Site Boundary (if any): 0 ### Distance: 2017m - The Manor House No. of Grade II* Listed Buildings within Site Boundary (if any): 0 ### Distance: 2017m - The Manor House No. of Grade II* Listed Buildings within Site Boundary (if any): 0 #### Distance: 182m - Bam And Waggon Hovel To Manor Farmhouse No. of Grade II* Listed Buildings within Site Boundary (if any): 0	AIR QUALITY	
Ancient Woodland Priority Habitat Priority Hab	Air Quality Management Area (AQMA)	Distance: The nearest AQMA site is more than 15km away
Internationally Protected Site Distance: 3961m - Special Area of Conservation (SAC) % Overlap with Site Boundary (if any): Distance:2791m - Langtoft Gravel Pits % Overlap with Site Boundary (if any): Distance:7511m - Baston No. 2 Pit % Overlap with Site Boundary (if any): Distance: 7511m - Baston No. 2 Pit % Overlap with Site Boundary (if any): Distance: % Overlap with Site Boundary (if any): Distance: % Overlap with Site Boundary (if any): Distance: 9819m - Grimeshaw Wood % Overlap with Site Boundary (if any): Distance: 9819m - Grimeshaw Wood % Overlap with Site Boundary (if any): Distance: 321m - Deciduous woodland Priority Habitat Distance: 321m - Deciduous woodland % Overlap with Site Boundary (if any): Distance: 321m - Deciduous woodland % Overlap with Site Boundary (if any): Deciduous woodland (1% Overlap) Distance: 321m - Deciduous woodland % Overlap with Site Boundary (if any): Deciduous woodland (if any): Oracle I Listed Building Distance: 674m - Church Of St. Lawrence No. of Grade II Listed Buildings within Site Boundary (if any): O Distance: 2017m - The Manor House No. of Grade II Listed Buildings within Site Boundary (if any): O Distance: 182m - Barn And Waggon Hovel To Manor Farmhouse No. of Grade II Listed Buildings within Site Boundary (if any): O		% Overlap with Site Boundary (if any):
% Overlap with Site Boundary (if any): Distance: 2791m - Langtoft Gravel Pits % Overlap with Site Boundary (if any): Distance: 7511m - Baston No. 2 Pit % Overlap with Site Boundary (if any): Distance: 7511m - Baston No. 2 Pit % Overlap with Site Boundary (if any): Distance: Regionally Important Geological Site Distance: % Overlap with Site Boundary (if any): Distance: % Overlap with Site Boundary (if any): Distance: 550m - Tallington Lakes % Overlap with Site Boundary (if any): Distance: 9819m - Grimeshaw Wood % Overlap with Site Boundary (if any): Oriority Habitat Distance: 2580m - Uffington New Wood % Overlap with Site Boundary (if any): Distance: 321m - Deciduous woodland % Overlap with Site Boundary (if any): Distance: 321m - Deciduous woodland % Overlap with Site Boundary (if any): Distance: 321m - Church Of St. Lawrence No. of Grade I Listed Building within Site Boundary (if any): 0 Distance: 2017m - The Manor House No. of Grade II Listed Buildings within Site Boundary (if any): 0 Grade II Listed Building within Site Boundary (if any): 0 Distance: 182m - Barn And Waggon Hovel To Manor Farmhouse No. of Grade II Listed Buildings within Site Boundary (if any): 0	BIODIVERSITY AND GEODIVERSITY	
Distance: 2791m - Langtoft Gravel Pits % Overlap with Site Boundary (if any): Distance: 7511m - Baston No. 2 Pit % Overlap with Site Boundary (if any): Distance: 7511m - Baston No. 2 Pit % Overlap with Site Boundary (if any): Distance: % Overlap with Site Boundary (if any): Distance: % Overlap with Site Boundary (if any): Distance: 550m - Tallington Lakes % Overlap with Site Boundary (if any): Distance: 9819m - Grimeshaw Wood % Overlap with Site Boundary (if any): Distance: 2580m - Uffington New Wood % Overlap with Site Boundary (if any): Distance: 321m - Deciduous woodland % Overlap with Site Boundary (if any): Distance: 321m - Deciduous woodland % Overlap with Site Boundary (if any): Distance: 321m - Deciduous woodland % Overlap with Site Boundary (if any): Distance: 321m - Deciduous woodland % Overlap with Site Boundary (if any): Distance: 321m - Deciduous woodland % Overlap with Site Boundary (if any): Deciduous woodland (if overlap) #ISTORIC ENVIRONMENT Distance: 674m - Church Of St. Lawrence No. of Grade I Listed Buildings within Site Boundary (if any): 0 Distance: 2017m - The Manor House No. of Grade II* Listed Buildings within Site Boundary (if any): 0 Grade II Listed Building Distance: 182m - Barn And Waggon Hovel To Manor Farmhouse No. of Grade II Listed Buildings within Site Boundary (if any): 0	Internationally Protected Site	Distance: 3961m - Special Area of Conservation (SAC)
% Overlap with Site Boundary (if any): Distance: 7511m - Baston No. 2 Pit % Overlap with Site Boundary (if any): Regionally Important Geological Site Distance: % Overlap with Site Boundary (if any): Distance: % Overlap with Site Boundary (if any): Distance: 550m - Tallington Lakes % Overlap with Site Boundary (if any): 2 Distance: 9819m - Grimeshaw Wood % Overlap with Site Boundary (if any): Distance: 2580m - Uffington New Wood % Overlap with Site Boundary (if any): Distance: 321m - Deciduous woodland % Overlap with Site Boundary (if any): Distance: 321m - Deciduous woodland % Overlap with Site Boundary (if any): Deciduous woodland (1% Overlap) ###################################		% Overlap with Site Boundary (if any):
Distance: 7511m - Baston No. 2 Pit % Overlap with Site Boundary (if any): Distance: % Overlap with Site Boundary (if any): Distance: % Overlap with Site Boundary (if any): Distance: 550m - Tallington Lakes % Overlap with Site Boundary (if any): 2 Distance: 9819m - Grimeshaw Wood % Overlap with Site Boundary (if any): Ancient Woodland Distance: 2580m - Uffington New Wood % Overlap with Site Boundary (if any): Distance: 2580m - Uffington New Wood % Overlap with Site Boundary (if any): Distance: 321m - Deciduous woodland % Overlap with Site Boundary (if any): Deciduous woodland % Overlap with Site Boundary (if any): Deciduous woodland % Overlap with Site Boundary (if any): Deciduous woodland (1% Overlap) ###################################	Site of Special Scientific Interest (SSSI)	Distance:2791m - Langtoft Gravel Pits
Wegionally Important Geological Site Distance: Wegionally Important Geological Site Distance: Woverlap with Site Boundary (if any): Distance: Soom - Tallington Lakes Woverlap with Site Boundary (if any): Distance: Soom - Tallington Lakes Wood Woverlap with Site Boundary (if any): Distance: Soom - Uffineshaw Wood Woverlap with Site Boundary (if any): Distance: Soom - Uffington New Wood Woverlap with Site Boundary (if any): Distance: Soom - Uffington New Wood Woverlap with Site Boundary (if any): Distance: Soom - Uffington New Wood Woverlap with Site Boundary (if any): Distance: Soom - Uffington New Wood Woverlap with Site Boundary (if any): Distance: Soom - Uffington New Wood Woverlap with Site Boundary (if any): Distance: Soom - Uffington New Wood Woverlap with Site Boundary (if any): Distance: Soom - Uffington New Wood Woverlap with Site Boundary (if any): Distance: Soom - Uffington New Wood Woverlap with Site Boundary (if any): Distance: Soom - Uffington New Wood Woverlap with Site Boundary (if any): Distance: Soom - Uffington New Wood Wood Woverlap with Site Boundary (if any): Distance: Soom - Uffington New Wood Woo		% Overlap with Site Boundary (if any):
Regionally Important Geological Site Distance: % Overlap with Site Boundary (if any): Distance: 550m - Tallington Lakes % Overlap with Site Boundary (if any): 2 Distance: 9819m - Grimeshaw Wood % Overlap with Site Boundary (if any): Ancient Woodland Distance: 2580m - Uffington New Wood % Overlap with Site Boundary (if any): Distance: 2580m - Uffington New Wood % Overlap with Site Boundary (if any): Distance: 321m - Deciduous woodland % Overlap with Site Boundary (if any): Deciduous woodland (1% Overlap) #ISTORIC ENVIRONMENT Grade I Listed Building Distance: 674m - Church Of St. Lawrence No. of Grade I Listed Buildings within Site Boundary (if any): 0 Grade II* Listed Building Distance: 2017m - The Manor House No. of Grade II* Listed Buildings within Site Boundary (if any): 0 Grade II Listed Building Distance: 182m - Bam And Waggon Hovel To Manor Farmhouse No. of Grade II Listed Buildings within Site Boundary (if any): 0	Local Geological Site	Distance: 7511m - Baston No. 2 Pit
% Overlap with Site Boundary (if any): Distance: 550m - Tallington Lakes % Overlap with Site Boundary (if any): 2 Distance: 9819m - Grimeshaw Wood % Overlap with Site Boundary (if any): Ancient Woodland Distance: 2580m - Uffington New Wood % Overlap with Site Boundary (if any): Distance: 321m - Deciduous woodland % Overlap with Site Boundary (if any): Distance: 321m - Deciduous woodland % Overlap with Site Boundary (if any): Deciduous woodland % Overlap with Site Boundary (if any): Deciduous woodland (1% Overlap) ### Distance: 674m - Church Of St. Lawrence No. of Grade I Listed Building Distance: 2017m - The Manor House No. of Grade II* Listed Buildings within Site Boundary (if any): 0 Grade II Listed Building Distance: 182m - Barn And Waggon Hovel To Manor Farmhouse No. of Grade II Listed Buildings within Site Boundary (if any): 0		% Overlap with Site Boundary (if any):
Distance: 550m - Tallington Lakes % Overlap with Site Boundary (if any): 2 Distance: 9819m - Grimeshaw Wood % Overlap with Site Boundary (if any): Distance: 2580m - Uffington New Wood % Overlap with Site Boundary (if any): Distance: 2580m - Uffington New Wood % Overlap with Site Boundary (if any): Distance: 321m - Deciduous woodland % Overlap with Site Boundary (if any): Deciduous woodland (1% Overlap) Distance: 321m - Deciduous woodland % Overlap with Site Boundary (if any): Deciduous woodland (1% Overlap) Distance: 674m - Church Of St. Lawrence No. of Grade I Listed Buildings within Site Boundary (if any): 0 Distance: 2017m - The Manor House No. of Grade II* Listed Buildings within Site Boundary (if any): 0 Distance: 182m - Barn And Waggon Hovel To Manor Farmhouse No. of Grade II Listed Buildings within Site Boundary (if any): 0	Regionally Important Geological Site	Distance:
Soverlap with Site Boundary (if any): 2		% Overlap with Site Boundary (if any):
Distance: 9819m - Grimeshaw Wood % Overlap with Site Boundary (if any): Distance: 2580m - Uffington New Wood % Overlap with Site Boundary (if any): Distance: 321m - Deciduous woodland % Overlap with Site Boundary (if any): Distance: 321m - Deciduous woodland % Overlap with Site Boundary (if any): Deciduous woodland (1% Overlap) ### Distance: 674m - Church Of St. Lawrence No. of Grade I Listed Buildings within Site Boundary (if any): 0 ### Distance: 2017m - The Manor House No. of Grade II* Listed Buildings within Site Boundary (if any): 0 ### Distance: 182m - Barn And Waggon Hovel To Manor Farmhouse No. of Grade II Listed Buildings within Site Boundary (if any): 0	Local Wildlife Site	5
% Overlap with Site Boundary (if any): Distance: 2580m - Uffington New Wood % Overlap with Site Boundary (if any): Distance: 321m - Deciduous woodland % Overlap with Site Boundary (if any): Deciduous woodland (1% Overlap) HISTORIC ENVIRONMENT Grade I Listed Building Distance: 674m - Church Of St. Lawrence No. of Grade I Listed Buildings within Site Boundary (if any): 0 Grade II* Listed Building Distance: 2017m - The Manor House No. of Grade II* Listed Buildings within Site Boundary (if any): 0 Grade II Listed Building Distance: 182m - Barn And Waggon Hovel To Manor Farmhouse No. of Grade II Listed Buildings within Site Boundary (if any): 0		% Overlap with Site Boundary (if any): 2
Ancient Woodland Distance: 2580m - Uffington New Wood % Overlap with Site Boundary (if any): Distance: 321m - Deciduous woodland % Overlap with Site Boundary (if any): Deciduous woodland (1% Overlap) HISTORIC ENVIRONMENT Grade I Listed Building Distance: 674m - Church Of St. Lawrence No. of Grade I Listed Buildings within Site Boundary (if any): 0 Grade II* Listed Building Distance: 2017m - The Manor House No. of Grade II* Listed Buildings within Site Boundary (if any): 0 Grade II Listed Building Distance: 182m - Barn And Waggon Hovel To Manor Farmhouse No. of Grade II Listed Buildings within Site Boundary (if any): 0	Local Nature Reserve	
% Overlap with Site Boundary (if any): Distance: 321m - Deciduous woodland % Overlap with Site Boundary (if any): Deciduous woodland (1% Overlap) HISTORIC ENVIRONMENT Grade I Listed Building Distance: 674m - Church Of St. Lawrence No. of Grade I Listed Buildings within Site Boundary (if any): 0 Grade II* Listed Building Distance: 2017m - The Manor House No. of Grade II* Listed Buildings within Site Boundary (if any): 0 Grade II Listed Buildings within Site Boundary (if any): 0 Distance: 182m - Barn And Waggon Hovel To Manor Farmhouse No. of Grade II Listed Buildings within Site Boundary (if any): 0		% Overlap with Site Boundary (if any):
Priority Habitat Distance: 321m - Deciduous woodland % Overlap with Site Boundary (if any): Deciduous woodland (1% Overlap) Distance: 674m - Church Of St. Lawrence No. of Grade I Listed Buildings within Site Boundary (if any): 0 Distance: 2017m - The Manor House No. of Grade II* Listed Buildings within Site Boundary (if any): 0 Distance: 182m - Barn And Waggon Hovel To Manor Farmhouse No. of Grade II Listed Buildings within Site Boundary (if any): 0	Ancient Woodland	
% Overlap with Site Boundary (if any): Deciduous woodland (1% Overlap) ### AllSTORIC ENVIRONMENT Grade I Listed Building Distance: 674m - Church Of St. Lawrence No. of Grade I Listed Buildings within Site Boundary (if any): 0 ### Distance: 2017m - The Manor House No. of Grade II* Listed Buildings within Site Boundary (if any): 0 ### Distance: 182m - Barn And Waggon Hovel To Manor Farmhouse No. of Grade II Listed Buildings within Site Boundary (if any): 0		
HISTORIC ENVIRONMENT Grade I Listed Building Distance: 674m - Church Of St. Lawrence No. of Grade I Listed Buildings within Site Boundary (if any): 0 Distance: 2017m - The Manor House No. of Grade II* Listed Buildings within Site Boundary (if any): 0 Grade II Listed Buildings within Site Boundary (if any): 0 Distance: 182m - Barn And Waggon Hovel To Manor Farmhouse No. of Grade II Listed Buildings within Site Boundary (if any): 0	Priority Habitat	
Grade I Listed Building Distance: 674m - Church Of St. Lawrence No. of Grade I Listed Buildings within Site Boundary (if any): 0 Distance: 2017m - The Manor House No. of Grade II* Listed Buildings within Site Boundary (if any): 0 Grade II Listed Building Distance: 182m - Barn And Waggon Hovel To Manor Farmhouse No. of Grade II Listed Buildings within Site Boundary (if any): 0		% Overlap with Site Boundary (if any): Deciduous woodland (1% Overlap)
No. of Grade I Listed Buildings within Site Boundary (if any): 0 Grade II* Listed Building Distance: 2017m - The Manor House No. of Grade II* Listed Buildings within Site Boundary (if any): 0 Grade II Listed Buildings Distance: 182m - Barn And Waggon Hovel To Manor Farmhouse No. of Grade II Listed Buildings within Site Boundary (if any): 0	HISTORIC ENVIRONMENT	
Grade II* Listed Building Distance: 2017m - The Manor House No. of Grade II* Listed Buildings within Site Boundary (if any): 0 Grade II Listed Building Distance: 182m - Barn And Waggon Hovel To Manor Farmhouse No. of Grade II Listed Buildings within Site Boundary (if any): 0	Grade I Listed Building	Distance: 674m - Church Of St. Lawrence
No. of Grade II* Listed Buildings within Site Boundary (if any): 0 Brade II Listed Building Distance: 182m - Barn And Waggon Hovel To Manor Farmhouse No. of Grade II Listed Buildings within Site Boundary (if any): 0		No. of Grade I Listed Buildings within Site Boundary (if any): 0
Grade II Listed Building Distance: 182m - Barn And Waggon Hovel To Manor Farmhouse No. of Grade II Listed Buildings within Site Boundary (if any): 0	Grade II* Listed Building	Distance: 2017m - The Manor House
No. of Grade II Listed Buildings within Site Boundary (if any): 0		No. of Grade II* Listed Buildings within Site Boundary (if any): 0
• 11 11	Grade II Listed Building	
Scheduled Monument Distance: 1388m - Settlement site E of Uffington and Barnack Station		<u> </u>
	Scheduled Monument	Distance: 1388m - Settlement site E of Uffington and Barnack Station
% Overlap with Site Boundary (if any):		% Overlap with Site Boundary (if any):

Conservation Area	Distance: 1438m - Casewick Hall Conservation Area
Conservation Area	% Overlap with Site Boundary (if any):
Registered Park and Garden	Distance: 2756m - Greatford Hall
Trogistorou Fairt and Gardon	% Overlap with Site Boundary (if any):
LANDSCAPE	70 Cronap Mariono Boardady (ir dry).
Tree Preservation Order (TPO)	Distance: 348m - 34- Tallington
	No. of TPO's within Site Boundary (if any): 0
Flood Zone 2	Distance: 400
	% Overlap with Site Boundary (if any): 3
Flood Zone 3	Distance: 400
	% Overlap with Site Boundary (if any): 3
LAND, SOIL, AND WATER RESOURCES	
Agricultural Land Classification – Grade I	% Overlap with Site Boundary (if any): No Overlap with Grade 1 Agricultural Land
Agricultural Land Classification – Grade II	% Overlap with Site Boundary (if any): 95% - Overlap with Grade 2 Agricultural Land
Agricultural Land Classification – Grade III	% Overlap with Site Boundary (if any): 1% - Overlap with Grade 3 Agricultural Land
Mineral Safeguarding Area	% Overlap with Site Boundary (if any): Sand and Gravel Minerals Safeguarding Area (58% Overlap)
Mineral Consultation Area	% Overlap with Site Boundary (if any): 8
River	Distance: 714m
	% Overlap with Site Boundary (if any):
Source Protection Zone	% Overlap with Site Boundary (if any): Direct Overlap with Source Protection Zone 1
COMMUNITY WELLBEING	
Employment Site	Distance: 4724m - SKLP281
	% Overlap with Site Boundary (if any):
Primary Service - Shop	Distance: 504m
	No. of Shops within Site Boundary (if any): 1
Primary Service – Primary School	Distance: 3085m
	Distance: 3085m No. of Primary Schools within Site Boundary (if any): 0
Primary Service – Primary School Primary Service – Secondary School/College	Distance: 3085m No. of Primary Schools within Site Boundary (if any): 0 Distance: 5795m
	Distance: 3085m No. of Primary Schools within Site Boundary (if any): 0
	Distance: 3085m No. of Primary Schools within Site Boundary (if any): 0 Distance: 5795m No. of Secondary Schools/Colleges within Site Boundary (if any): 0 Distance: 5249m
Primary Service – Secondary School/College Primary Service – Surgery	Distance: 3085m No. of Primary Schools within Site Boundary (if any): 0 Distance: 5795m No. of Secondary Schools/Colleges within Site Boundary (if any): 0 Distance: 5249m No. of Surgeries within Site Boundary (if any): 0
Primary Service – Secondary School/College	Distance: 3085m No. of Primary Schools within Site Boundary (if any): 0 Distance: 5795m No. of Secondary Schools/Colleges within Site Boundary (if any): 0 Distance: 5249m No. of Surgeries within Site Boundary (if any): 0 Distance: 4808m - Deepings Town Centre
Primary Service – Secondary School/College Primary Service – Surgery Town Centre	Distance: 3085m No. of Primary Schools within Site Boundary (if any): 0 Distance: 5795m No. of Secondary Schools/Colleges within Site Boundary (if any): 0 Distance: 5249m No. of Surgeries within Site Boundary (if any): 0 Distance: 4808m - Deepings Town Centre % Overlap with Site Boundary (if any):
Primary Service – Secondary School/College Primary Service – Surgery	Distance: 3085m No. of Primary Schools within Site Boundary (if any): 0 Distance: 5795m No. of Secondary Schools/Colleges within Site Boundary (if any): 0 Distance: 5249m No. of Surgeries within Site Boundary (if any): 0 Distance: 4808m - Deepings Town Centre % Overlap with Site Boundary (if any): Distance: 394m
Primary Service – Secondary School/College Primary Service – Surgery Town Centre Open Space	Distance: 3085m No. of Primary Schools within Site Boundary (if any): 0 Distance: 5795m No. of Secondary Schools/Colleges within Site Boundary (if any): 0 Distance: 5249m No. of Surgeries within Site Boundary (if any): 0 Distance: 4808m - Deepings Town Centre % Overlap with Site Boundary (if any):
Primary Service – Secondary School/College Primary Service – Surgery Town Centre Open Space TRANSPORTATION	Distance: 3085m No. of Primary Schools within Site Boundary (if any): 0 Distance: 5795m No. of Secondary Schools/Colleges within Site Boundary (if any): 0 Distance: 5249m No. of Surgeries within Site Boundary (if any): 0 Distance: 4808m - Deepings Town Centre % Overlap with Site Boundary (if any): Distance: 394m % Overlap with Site Boundary (if any):
Primary Service – Secondary School/College Primary Service – Surgery Town Centre Open Space TRANSPORTATION Bus Route	Distance: 3085m No. of Primary Schools within Site Boundary (if any): 0 Distance: 5795m No. of Secondary Schools/Colleges within Site Boundary (if any): 0 Distance: 5249m No. of Surgeries within Site Boundary (if any): 0 Distance: 4808m - Deepings Town Centre % Overlap with Site Boundary (if any): Distance: 394m % Overlap with Site Boundary (if any):
Primary Service – Secondary School/College Primary Service – Surgery Town Centre Open Space TRANSPORTATION	Distance: 3085m No. of Primary Schools within Site Boundary (if any): 0 Distance: 5795m No. of Secondary Schools/Colleges within Site Boundary (if any): 0 Distance: 5249m No. of Surgeries within Site Boundary (if any): 0 Distance: 4808m - Deepings Town Centre % Overlap with Site Boundary (if any): Distance: 394m % Overlap with Site Boundary (if any): Distance: 257m Distance: 375m
Primary Service – Secondary School/College Primary Service – Surgery Town Centre Open Space TRANSPORTATION Bus Route Bus Stop	Distance: 3085m No. of Primary Schools within Site Boundary (if any): 0 Distance: 5795m No. of Secondary Schools/Colleges within Site Boundary (if any): 0 Distance: 5249m No. of Surgeries within Site Boundary (if any): 0 Distance: 4808m - Deepings Town Centre % Overlap with Site Boundary (if any): Distance: 394m % Overlap with Site Boundary (if any): Distance: 257m Distance: 375m No. of Bus Stops within Site Boundary (if any): 0
Primary Service – Secondary School/College Primary Service – Surgery Town Centre Open Space TRANSPORTATION Bus Route	Distance: 3085m No. of Primary Schools within Site Boundary (if any): 0 Distance: 5795m No. of Secondary Schools/Colleges within Site Boundary (if any): 0 Distance: 5249m No. of Surgeries within Site Boundary (if any): 0 Distance: 4808m - Deepings Town Centre % Overlap with Site Boundary (if any): Distance: 394m % Overlap with Site Boundary (if any): Distance: 257m Distance: 375m No. of Bus Stops within Site Boundary (if any): 0 Distance: 6574m
Primary Service – Secondary School/College Primary Service – Surgery Town Centre Open Space TRANSPORTATION Bus Route Bus Stop	Distance: 3085m No. of Primary Schools within Site Boundary (if any): 0 Distance: 5795m No. of Secondary Schools/Colleges within Site Boundary (if any): 0 Distance: 5249m No. of Surgeries within Site Boundary (if any): 0 Distance: 4808m - Deepings Town Centre % Overlap with Site Boundary (if any): Distance: 394m % Overlap with Site Boundary (if any): Distance: 257m Distance: 375m No. of Bus Stops within Site Boundary (if any): 0

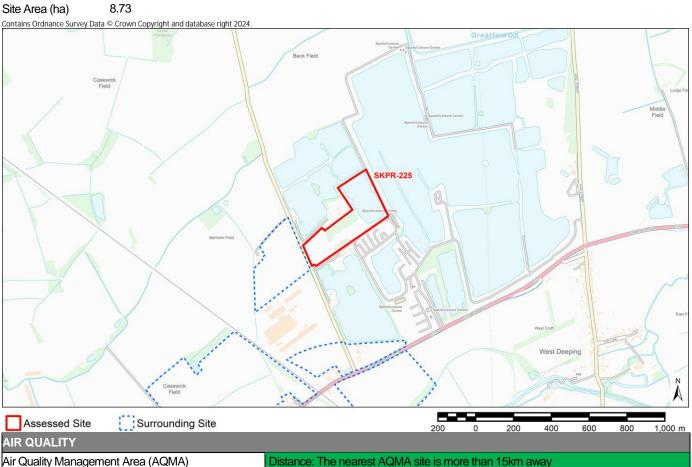
Notes:

* Distances from sites to constraints have been calculated from a single point at the centre of each site boundary

** % Overlaps and Point Counts have been generated using the full extent of the site boundary of each site

^{***} In cases where % Overlap is 0 this means the constraint is **adjacent** to the site. Sites with no overlaps will be left blank

Site Name Land East of Barholm Road



Assessed Site Surrounding Site	200 0 200 400 600 800 1,000 r
AIR QUALITY	
Air Quality Management Area (AQMA)	Distance: The nearest AQMA site is more than 15km away
	% Overlap with Site Boundary (if any):
BIODIVERSITY AND GEODIVERSITY	
Internationally Protected Site	Distance: 5018m - Special Area of Conservation (SAC)
	% Overlap with Site Boundary (if any):
Site of Special Scientific Interest (SSSI)	Distance:1781m - Langtoft Gravel Pits
	% Overlap with Site Boundary (if any):
Local Geological Site	Distance: 6459m - Baston No. 2 Pit
	% Overlap with Site Boundary (if any):
Regionally Important Geological Site	Distance:
	% Overlap with Site Boundary (if any):
Local Wildlife Site	Distance: 0m - Tallington Lakes
	% Overlap with Site Boundary (if any): 100
Local Nature Reserve	Distance: 9549m - Stanton's Pit
	% Overlap with Site Boundary (if any):
Ancient Woodland	Distance: 2716m - Uffington New Wood
	% Overlap with Site Boundary (if any):
Priority Habitat	Distance: 584m - Deciduous woodland
	% Overlap with Site Boundary (if any):
HISTORIC ENVIRONMENT	
Grade I Listed Building	Distance: 1457m - Church Of St Andrew
	No. of Grade I Listed Buildings within Site Boundary (if any): 0
Grade II* Listed Building	Distance: 1503m - The Old Hall
	No. of Grade II* Listed Buildings within Site Boundary (if any): 0
Grade II Listed Building	Distance: 926m - Parish Boundary Marker With West Deeping Parish
	No. of Grade II Listed Buildings within Site Boundary (if any): 0
Scheduled Monument	Distance: 940m - Causewayed camp
	% Overlap with Site Boundary (if any):

Conservation Area	Distance: 1259m - West Deeping Conservation Area
	% Overlap with Site Boundary (if any):
Registered Park and Garden	Distance: 2042m - Greatford Hall
ŭ	% Overlap with Site Boundary (if any):
LANDSCAPE	
Tree Preservation Order (TPO)	Distance: 1250m - 125-Casewick Park
, ,	No. of TPO's within Site Boundary (if any): 0
Flood Zone 2	Distance: 280
	% Overlap with Site Boundary (if any):
Flood Zone 3	Distance: 280
	% Overlap with Site Boundary (if any):
LAND, SOIL, AND WATER RESOURCES	
Agricultural Land Classification – Grade I	% Overlap with Site Boundary (if any): No Overlap with Grade 1 Agricultural Land
Agricultural Land Classification – Grade II	% Overlap with Site Boundary (if any): 4% - Overlap with Grade 2 Agricultural Land
Agricultural Land Classification – Grade III	% Overlap with Site Boundary (if any): No Overlap with Grade 3 Agricultural Land
Mineral Safeguarding Area	% Overlap with Site Boundary (if any):
Mineral Consultation Area	% Overlap with Site Boundary (if any): 100
River	Distance: 839m
	% Overlap with Site Boundary (if any):
Source Protection Zone	% Overlap with Site Boundary (if any): Direct Overlap with Source Protection Zone 1
COMMUNITY WELLBEING	
Employment Site	Distance: 3865m - SKLP281
	% Overlap with Site Boundary (if any):
Primary Service - Shop	Distance: 756m
	No. of Shops within Site Boundary (if any): 0
Primary Service – Primary School	Distance: 3811m
	No. of Primary Schools within Site Boundary (if any): 0
Primary Service – Secondary School/College	Distance: 5619m
	No. of Secondary Schools/Colleges within Site Boundary (if any): 0
Primary Service – Surgery	Distance: 4434m
	No. of Surgeries within Site Boundary (if any): 0
Town Centre	Distance: 4130m - Deepings Town Centre
	% Overlap with Site Boundary (if any):
Open Space	Distance: 1290m
	% Overlap with Site Boundary (if any):
TRANSPORTATION	
Bus Route	Distance: 749m
Bus Stop	Distance: 1236m
	No. of Bus Stops within Site Boundary (if any): 0
Train Station	Distance: 7351m
	No. of Train Stations within Site Boundary (if any): 0
	Distance: 322m - Off Fp9 east from Rabbi Cottage

Notes:

* Distances from sites to constraints have been calculated from a single point at the centre of each site boundary

** % Overlaps and Point Counts have been generated using the full extent of the site boundary of each site

*** In cases where % Overlap is 0 this means the constraint is **adjacent** to the site. Sites with no overlaps will be left blank

Site Name Twenty Farm



Assessed Site	100	0	100	200	300	400	500 m
AIR QUALITY							
Air Quality Management Area (AQMA)	Distance: The nearest AQMA site is a	more than	15km a	way			
	% Overlap with Site Boundary (if any	r):					
BIODIVERSITY AND GEODIVERSITY							
Internationally Protected Site	Distance: 3162m - Special Area of Co	onservatio	n (SAC)				
	% Overlap with Site Boundary (if any	·):					
Site of Special Scientific Interest (SSSI)	Distance:3060m - Baston and Thurlb	y Fens					
	% Overlap with Site Boundary (if any	·):					
Local Geological Site	Distance: 5589m - Baston No. 2 Pit						
	% Overlap with Site Boundary (if any	'):					
Regionally Important Geological Site	Distance:						
	% Overlap with Site Boundary (if any	,					
Local Wildlife Site	Distance: 1321m - River Glen Corrido	or					
	% Overlap with Site Boundary (if any	·):					
Local Nature Reserve	Distance: 9921m - Vernatts						
	% Overlap with Site Boundary (if any	-					
Ancient Woodland	Distance: 5750m - Math/Elsea Wood	ls					
	% Overlap with Site Boundary (if any	-					
Priority Habitat	Distance: 914m - Coastal and floodp	lain grazin	g marsh				
	% Overlap with Site Boundary (if any	r):					
HISTORIC ENVIRONMENT							
Grade I Listed Building	Distance: 5857m - Parish Church Of	St Peter A	and St Pa	aul			
	No. of Grade I Listed Buildings within	Site Bour	ndary (if a	any): 0			
Grade II* Listed Building	Distance: 5963m - Red Hall						
	No. of Grade II* Listed Buildings with	in Site Bou	undary (i	f any): 0			
Grade II Listed Building	Distance: 3991m - Engine House At	Engine Fa	ırm				
	No. of Grade II Listed Buildings within	n Site Boul	ndary (if	any): 0			
Scheduled Monument	Distance: 4590m - Settlement S of Ba	ank House	е				
	% Overlap with Site Boundary (if any	'):					

Conservation Area	Distance: 5467m - Bourne Conservation Area
	% Overlap with Site Boundary (if any):
Registered Park and Garden	Distance: 9468m - Ayscoughfee Hall
	% Overlap with Site Boundary (if any):
LANDSCAPE	
Tree Preservation Order (TPO)	Distance: 84m - 275- Twenty Farm
	No. of TPO's within Site Boundary (if any): 2
Flood Zone 2	Distance: 0
	% Overlap with Site Boundary (if any): 90
Flood Zone 3	Distance: 0
	% Overlap with Site Boundary (if any): 90
LAND, SOIL, AND WATER RESOURCES	
Agricultural Land Classification – Grade I	% Overlap with Site Boundary (if any): No Overlap with Grade 1 Agricultural Land
Agricultural Land Classification – Grade II	% Overlap with Site Boundary (if any): 100% - Overlap with Grade 2 Agricultural Land
Agricultural Land Classification – Grade III	% Overlap with Site Boundary (if any): No Overlap with Grade 3 Agricultural Land
Mineral Safeguarding Area	% Overlap with Site Boundary (if any):
Mineral Consultation Area	% Overlap with Site Boundary (if any):
River	Distance: 1301m
	% Overlap with Site Boundary (if any):
Source Protection Zone	% Overlap with Site Boundary (if any): No overlap with Source Protection Zones
COMMUNITY WELLBEING	
Employment Site	Distance: 4421m - SKLP277
	% Overlap with Site Boundary (if any):
Primary Service - Shop	Distance: 5386m
,	No. of Shops within Site Boundary (if any): 0
Primary Service – Primary School	Distance: 5501m
,	No. of Primary Schools within Site Boundary (if any): 0
Primary Service – Secondary School/College	Distance: 5440m
	No. of Secondary Schools/Colleges within Site Boundary (if any): 0
Primary Service – Surgery	Distance: 5883m
, , ,	No. of Surgeries within Site Boundary (if any): 0
Town Centre	Distance: 5760m - Bourne Town Centre
	% Overlap with Site Boundary (if any):
Open Space	Distance: 3067m - Bourne Sports Club
	% Overlap with Site Boundary (if any):
TRANSPORTATION	
Bus Route	Distance: 135m
Bus Stop	Distance: 169m
·	No. of Bus Stops within Site Boundary (if any): 0
Train Station	Distance: 9127m
	No. of Train Stations within Site Boundary (if any): 0
Public Right of Way (PROW)	Distance: 1345m - No name associated
	

Notes:

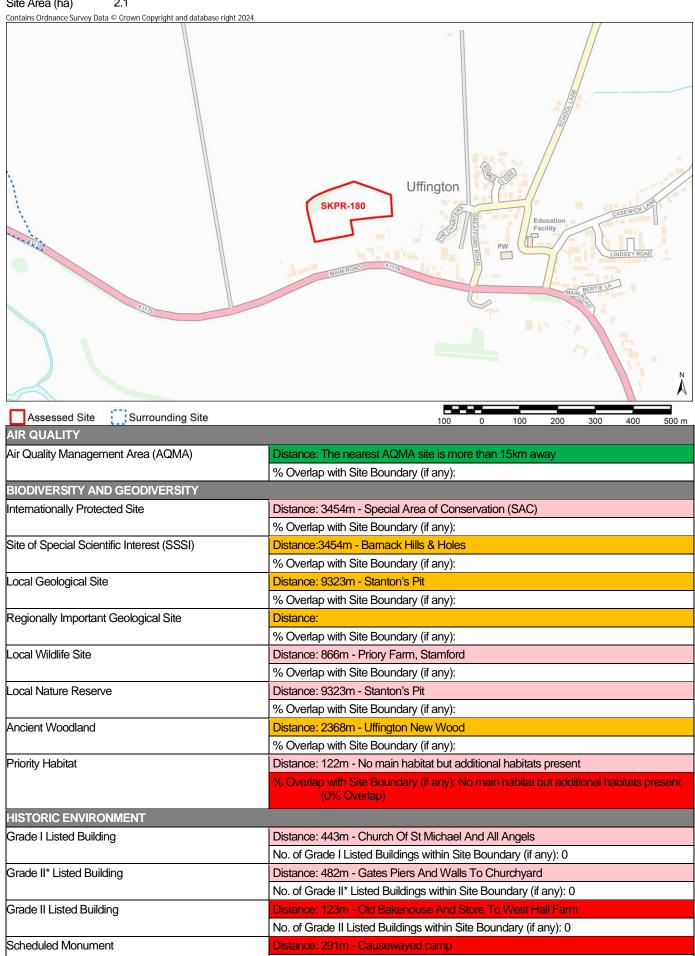
* Distances from sites to constraints have been calculated from a single point at the centre of each site boundary

** % Overlaps and Point Counts have been generated using the full extent of the site boundary of each site

*** In cases where % Overlap is 0 this means the constraint is **adjacent** to the site. Sites with no overlaps will be left blank

Site Name Land to the north of West Hall Farm, Uffington

Site Area (ha) 2.1



% Overlap with Site Boundary (if any):

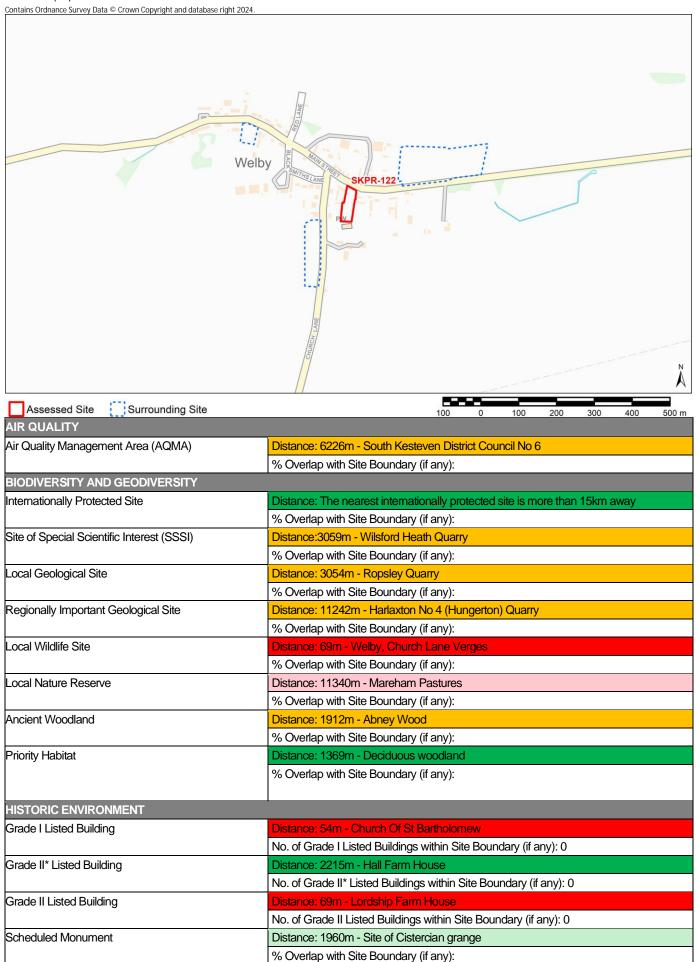
Conservation Area	Distance: 0m - Uffington Conservation Area
	% Overlap with Site Boundary (if any): 100
Registered Park and Garden	Distance: 163m - Uffington Park
	% Overlap with Site Boundary (if any):
LANDSCAPE	
Tree Preservation Order (TPO)	Distance: 29m - 91-Uffington
	No. of TPO's within Site Boundary (if any): 12
Flood Zone 2	Distance: 654
	% Overlap with Site Boundary (if any):
Flood Zone 3	Distance: 656
	% Overlap with Site Boundary (if any):
LAND, SOIL, AND WATER RESOURCES	
Agricultural Land Classification – Grade I	% Overlap with Site Boundary (if any): No Overlap with Grade 1 Agricultural Land
Agricultural Land Classification – Grade II	% Overlap with Site Boundary (if any): No Overlap with Grade 2 Agricultural Land
Agricultural Land Classification – Grade III	% Overlap with Site Boundary (if any): 100% - Overlap with Grade 3 Agricultural Land
Mineral Safeguarding Area	% Overlap with Site Boundary (if any): Limestone Mineral Safeguarding Area (7% Overlap)
Mineral Consultation Area	% Overlap with Site Boundary (if any):
River	Distance: 654m
1 175	% Overlap with Site Boundary (if any):
Source Protection Zone	% Overlap with Site Boundary (if any): Direct Overlap with Source Protection Zone 1
Course Frederick Zone	70 evenup man ene beamaan (many). Birot evenup man estrete tretestion beamanne
COMMUNITY WELLBEING	
Employment Site	Distance: 1612m - SKLP322
	% Overlap with Site Boundary (if any):
Primary Service - Shop	Distance: 1596m
	No. of Shops within Site Boundary (if any): 0
Primary Service – Primary School	Distance: 505m
	No. of Primary Schools within Site Boundary (if any): 0
Primary Service – Secondary School/College	Distance: 2254m
	No. of Secondary Schools/Colleges within Site Boundary (if any): 0
Primary Service – Surgery	Distance: 2037m
	No. of Surgeries within Site Boundary (if any): 0
Town Centre	Distance: 2528m - Stamford Town Centre
	% Overlap with Site Boundary (if any):
Open Space	Distance: 414m - Parish Church
	% Overlap with Site Boundary (if any):
TRANSPORTATION	
Bus Route	Distance: 211m
Bus Stop	Distance: 634m
	No. of Bus Stops within Site Boundary (if any): 0
Train Station	Distance: 3058m
Train Station	Distance. 303011
ITAII Station	No. of Train Stations within Site Boundary (if any): 0

Notes:

* Distances from sites to constraints have been calculated from a single point at the centre of each site boundary ** % Overlaps and Point Counts have been generated using the full extent of the site boundary of each site

^{***} In cases where % Overlap is 0 this means the constraint is **adjacent** to the site. Sites with no overlaps will be left blank

Site Name Land to the south of Main Street, Welby



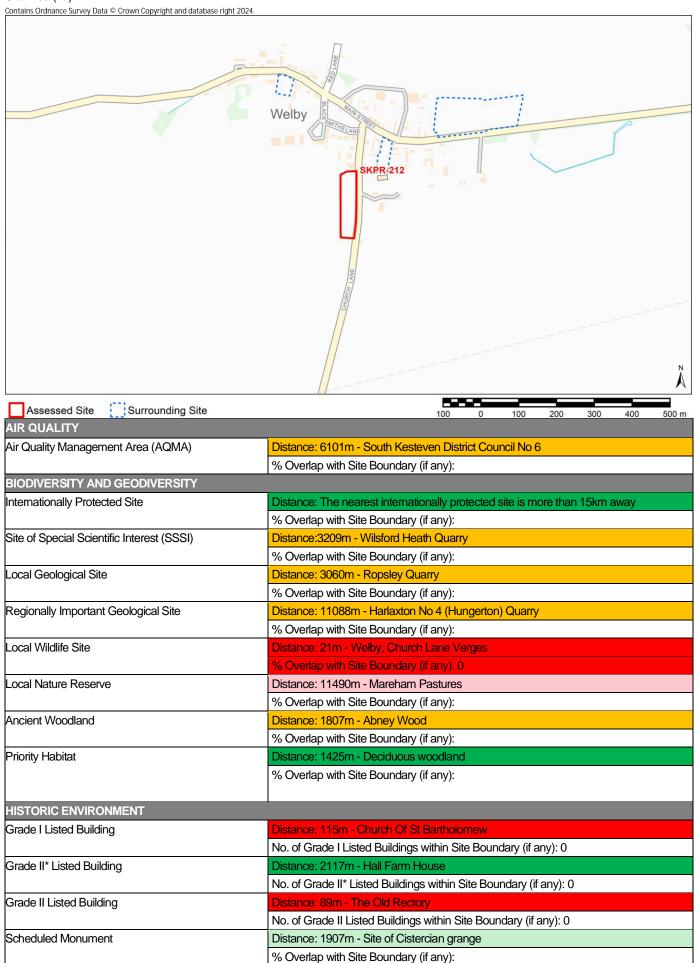
Conservation Area	Distance: 1977m - Londonthorpe Conservation Area
	% Overlap with Site Boundary (if any):
Registered Park and Garden	Distance: 2413m - Belton House
	% Overlap with Site Boundary (if any):
LANDSCAPE	
Tree Preservation Order (TPO)	Distance: 41m - 81-Welby
	No. of TPO's within Site Boundary (if any): 3
Flood Zone 2	Distance: 596
	% Overlap with Site Boundary (if any):
Flood Zone 3	Distance: 4032
	% Overlap with Site Boundary (if any):
LAND, SOIL, AND WATER RESOURCES	
Agricultural Land Classification – Grade I	% Overlap with Site Boundary (if any): No Overlap with Grade 1 Agricultural Land
Agricultural Land Classification – Grade II	% Overlap with Site Boundary (if any): No Overlap with Grade 2 Agricultural Land
Agricultural Land Classification – Grade III	% Overlap with Site Boundary (if any): 100% - Overlap with Grade 3 Agricultural Land
Mineral Safeguarding Area	% Overlap with Site Boundary (if any): Limestone Mineral Safeguarding Area (100% Overlap)
Mineral Consultation Area	% Overlap with Site Boundary (if any):
River	Distance: 4028m
	% Overlap with Site Boundary (if any):
Source Protection Zone	% Overlap with Site Boundary (if any): Direct overlap with Source Protection Zones 2/2c and/or 3
COMMUNITY WELLBEING	
Employment Site	Distance: 7263m - SKLP323
	% Overlap with Site Boundary (if any):
Primary Service - Shop	Distance: 4515m
	No. of Shops within Site Boundary (if any): 0
Primary Service – Primary School	Distance: 4164m
	No. of Primary Schools within Site Boundary (if any): 0
Primary Service – Secondary School/College	Distance: 5363m
	No. of Secondary Schools/Colleges within Site Boundary (if any): 0
Primary Service – Surgery	Distance: 4555m
	No. of Surgeries within Site Boundary (if any): 0
Town Centre	Distance: 6342m - Grantham Town Centre
	% Overlap with Site Boundary (if any):
Open Space	Distance: 43m - Welby Parish Church
	% Overlap with Site Boundary (if any): 0
TRANSPORTATION	
Bus Route	Distance: 101m
Bus Stop	Distance: 96m
	No. of Bus Stops within Site Boundary (if any): 0
Train Station	Distance: 6198m
	No. of Train Stations within Site Boundary (if any): 0
Public Right of Way (PROW)	Distance: 231m - Bridleway North of Welby

Notes:

* Distances from sites to constraints have been calculated from a single point at the centre of each site boundary ** % Overlaps and Point Counts have been generated using the full extent of the site boundary of each site

^{***} In cases where % Overlap is 0 this means the constraint is **adjacent** to the site. Sites with no overlaps will be left blank

Site Name Church Lane, Welby



Conservation Area	Distance: 1869m - Londonthorpe Conservation Area
Conservation Area	% Overlap with Site Boundary (if any):
Registered Park and Garden	Distance: 2347m - Belton House
r togistorou i antaria Garasii	% Overlap with Site Boundary (if any):
LANDSCAPE	70 Cronap Militario Dournary (il arry).
Tree Preservation Order (TPO)	Distance: 197m - 81-Welby
	No. of TPO's within Site Boundary (if any): 0
Flood Zone 2	Distance: 702
	% Overlap with Site Boundary (if any):
Flood Zone 3	Distance: 3913
	% Overlap with Site Boundary (if any):
LAND, SOIL, AND WATER RESOURCES	
Agricultural Land Classification – Grade I	% Overlap with Site Boundary (if any): No Overlap with Grade 1 Agricultural Land
Agricultural Land Classification – Grade II	% Overlap with Site Boundary (if any): No Overlap with Grade 2 Agricultural Land
Agricultural Land Classification – Grade III	% Overlap with Site Boundary (if any): 100% - Overlap with Grade 3 Agricultural Land
Mineral Safeguarding Area	% Overlap with Site Boundary (if any): Limestone Mineral Safeguarding Area (100% Overlap)
Mineral Consultation Area	% Overlap with Site Boundary (if any):
River	Distance: 3907m
	% Overlap with Site Boundary (if any):
Source Protection Zone	% Overlap with Site Boundary (if any): Direct overlap with Source Protection Zones 2/2c and/or 3
COMMUNITY WELLBEING	
Employment Site	Distance: 7112m - SKLP323
	% Overlap with Site Boundary (if any):
Primary Service - Shop	Distance: 4399m
	No. of Shops within Site Boundary (if any): 0
Primary Service – Primary School	Distance: 4083m
	No. of Primary Schools within Site Boundary (if any): 0
Primary Service – Secondary School/College	Distance: 5231m
	No. of Secondary Schools/Colleges within Site Boundary (if any): 0
Primary Service – Surgery	Distance: 4425m
	No. of Surgeries within Site Boundary (if any): 0
Town Centre	Distance: 6205m - Grantham Town Centre
	% Overlap with Site Boundary (if any):
Open Space	Distance: 48m - Private Cricket Ground
	% Overlap with Site Boundary (if any):
TRANSPORTATION	
Bus Route	Distance: 255m
Bus Stop	Distance: 249m
	No. of Bus Stops within Site Boundary (if any): 0
Train Station	Distance: 6337m
	No. of Train Stations within Site Boundary (if any): 0
Public Right of Way (PROW)	Distance: 305m - Bridleway North of Welby

Notes:

* Distances from sites to constraints have been calculated from a single point at the centre of each site boundary

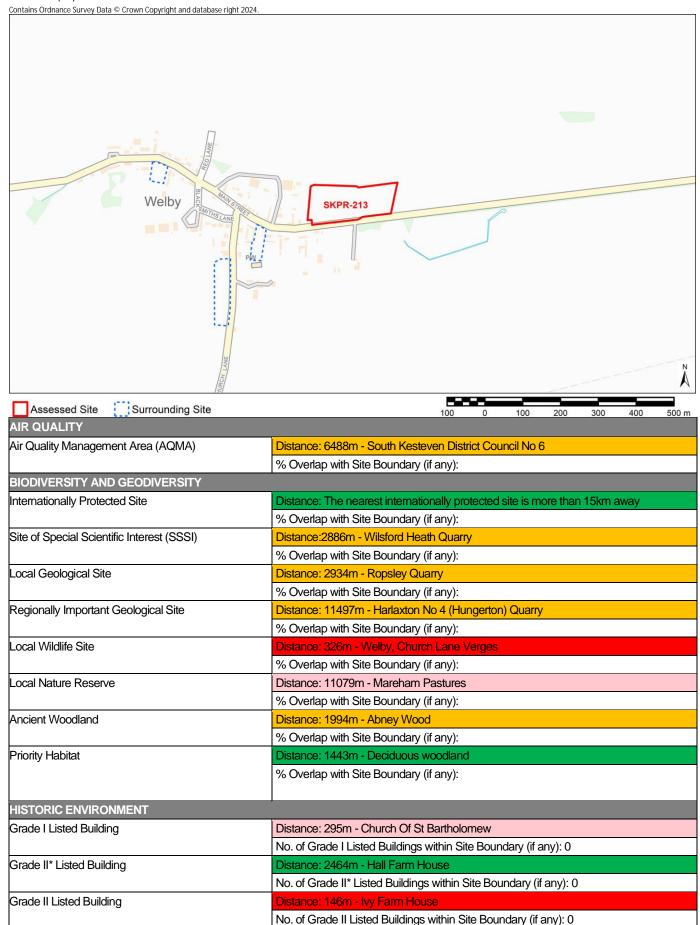
** % Overlaps and Point Counts have been generated using the full extent of the site boundary of each site

^{***} In cases where % Overlap is 0 this means the constraint is **adjacent** to the site. Sites with no overlaps will be left blank

Site Name Land North of Main Street, Welby

Site Area (ha) 2

Scheduled Monument



Distance: 1945m - Site of Cistercian grange % Overlap with Site Boundary (if any):

Conservation Area	Distance: 2232m - Londonthorpe Conservation Area
Conservation Area	% Overlap with Site Boundary (if any):
Registered Park and Garden	Distance: 2635m - Belton House
registored rank and Cardon	% Overlap with Site Boundary (if any):
LANDSCAPE	70 CVOIDED WITH CITE BOULDARY (ILICATIVY).
Tree Preservation Order (TPO)	Distance: 234m - 81-Welby
	No. of TPO's within Site Boundary (if any): 0
Flood Zone 2	Distance: 370
	% Overlap with Site Boundary (if any):
Flood Zone 3	Distance: 4291
	% Overlap with Site Boundary (if any):
LAND, SOIL, AND WATER RESOURCES	
Agricultural Land Classification – Grade I	% Overlap with Site Boundary (if any): No Overlap with Grade 1 Agricultural Land
Agricultural Land Classification – Grade II	% Overlap with Site Boundary (if any): No Overlap with Grade 2 Agricultural Land
Agricultural Land Classification – Grade III	% Overlap with Site Boundary (if any): 100% - Overlap with Grade 3 Agricultural Land
Mineral Safeguarding Area	% Overlap with Site Boundary (if any): Limestone Mineral Safeguarding Area (100% Overlap)
Mineral Consultation Area	% Overlap with Site Boundary (if any):
River	Distance: 4288m
	% Overlap with Site Boundary (if any):
Source Protection Zone	% Overlap with Site Boundary (if any): Direct overlap with Source Protection Zones 2/2c and/or 3
COMMUNITY WELLBEING	
Employment Site	Distance: 7522m - SKLP323
	% Overlap with Site Boundary (if any):
Primary Service - Shop	Distance: 4774m
	No. of Shops within Site Boundary (if any): 0
Primary Service – Primary School	Distance: 4187m
	No. of Primary Schools within Site Boundary (if any): 0
Primary Service – Secondary School/College	Distance: 5627m
	No. of Secondary Schools/Colleges within Site Boundary (if any): 0
Primary Service – Surgery	Distance: 4818m
	No. of Surgeries within Site Boundary (if any): 0
Town Centre	Distance: 6606m - Grantham Town Centre
	% Overlap with Site Boundary (if any):
Open Space	Distance: 262m - Welby Parish Church
	% Overlap with Site Boundary (if any):
TRANSPORTATION	
Bus Route	Distance: 28m
Bus Stop	Distance: 169m
	No. of Bus Stops within Site Boundary (if any): 0
Train Station	Distance: 6060m
	No. of Train Stations within Site Boundary (if any): 0
Public Right of Way (PROW)	Distance: 393m - Bridleway North of Welby

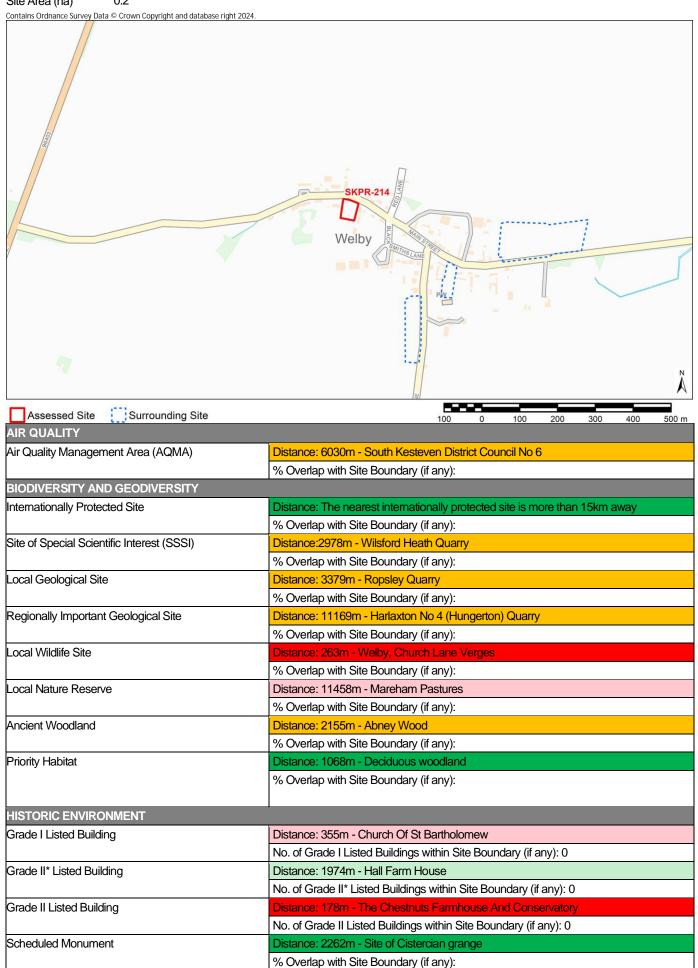
Notes:

* Distances from sites to constraints have been calculated from a single point at the centre of each site boundary

** % Overlaps and Point Counts have been generated using the full extent of the site boundary of each site

^{***} In cases where % Overlap is 0 this means the constraint is **adjacent** to the site. Sites with no overlaps will be left blank

Site Name Land West of Wagon & Horses, Welby



Conservation Area	Distance: 1757m - Londonthorpe Conservation Area
CONSCIVATION AIEA	% Overlap with Site Boundary (if any):
Registered Park and Garden	Distance: 2125m - Belton House
	% Overlap with Site Boundary (if any):
LANDSCAPE	70 Overlag man one Boardary (in arry).
Tree Preservation Order (TPO)	Distance: 79m - 332- Welby 227 Main Street
	No. of TPO's within Site Boundary (if any): 0
Flood Zone 2	Distance: 878
	% Overlap with Site Boundary (if any):
Flood Zone 3	Distance: 3824
	% Overlap with Site Boundary (if any):
LAND, SOIL, AND WATER RESOURCES	
Agricultural Land Classification – Grade I	% Overlap with Site Boundary (if any): No Overlap with Grade 1 Agricultural Land
Agricultural Land Classification – Grade II	% Overlap with Site Boundary (if any): No Overlap with Grade 2 Agricultural Land
Agricultural Land Classification – Grade III	% Overlap with Site Boundary (if any): 100% - Overlap with Grade 3 Agricultural Land
Mineral Safeguarding Area	% Overlap with Site Boundary (if any): Limestone Mineral Safeguarding Area (100% Overlap)
Mineral Consultation Area	% Overlap with Site Boundary (if any):
River	Distance: 3825m
	% Overlap with Site Boundary (if any):
Source Protection Zone	% Overlap with Site Boundary (if any): Direct overlap with Source Protection Zones 2/2c and/or 3
COMMUNITY WELLBEING	
Employment Site	Distance: 7171m - SKLP323
	% Overlap with Site Boundary (if any):
Primary Service - Shop	Distance: 4302m
	No. of Shops within Site Boundary (if any): 0
Primary Service – Primary School	Distance: 4157m
	No. of Primary Schools within Site Boundary (if any): 0
Primary Service – Secondary School/College	Distance: 5188m
	No. of Secondary Schools/Colleges within Site Boundary (if any): 0
Primary Service – Surgery	Distance: 4374m
	No. of Surgeries within Site Boundary (if any): 0
Town Centre	Distance: 6181m - Grantham Town Centre
	% Overlap with Site Boundary (if any):
Open Space	Distance: 164m - At Road Junction
	% Overlap with Site Boundary (if any):
TRANSPORTATION	
Bus Route	Distance: 29m
Bus Stop	Distance: 115m
	No. of Bus Stops within Site Boundary (if any): 0
Train Station	Distance: 6055m
	No. of Train Stations within Site Boundary (if any): 0
Public Right of Way (PROW)	Distance: 111m - Bridleway North of Welby

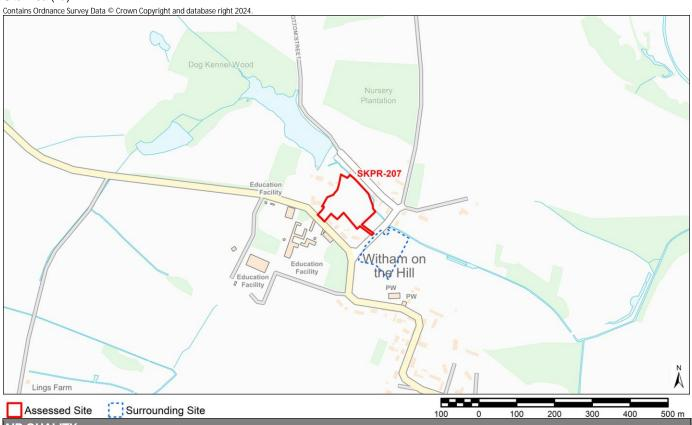
Notes:

* Distances from sites to constraints have been calculated from a single point at the centre of each site boundary

** % Overlaps and Point Counts have been generated using the full extent of the site boundary of each site

^{***} In cases where % Overlap is 0 this means the constraint is **adjacent** to the site. Sites with no overlaps will be left blank

Site Name Land off Elm Ave, Witham on the Hill



Assessed Site Surrounding Site	100 0 100 200 300 400 500 m
AIR QUALITY	
Air Quality Management Area (AQMA)	Distance: The nearest AQMA site is more than 15km away
	% Overlap with Site Boundary (if any):
BIODIVERSITY AND GEODIVERSITY	
Internationally Protected Site	Distance: 4124m - Special Area of Conservation (SAC)
	% Overlap with Site Boundary (if any):
Site of Special Scientific Interest (SSSI)	Distance:3131m - Grimsthorpe Park
	% Overlap with Site Boundary (if any):
Local Geological Site	Distance: 1344m - Stanton's Pit
	% Overlap with Site Boundary (if any):
Regionally Important Geological Site	Distance: 12310m - Tomling Hole
	% Overlap with Site Boundary (if any):
Local Wildlife Site	Distance: 760m - East Glen Valley
	% Overlap with Site Boundary (if any):
Local Nature Reserve	Distance: 1344m - Stanton's Pit
	% Overlap with Site Boundary (if any):
Ancient Woodland	Distance: 1440m - Dobbins/Pells/Home Woods
	% Overlap with Site Boundary (if any):
Priority Habitat	Distance: 99m - Deciduous woodland
	% Overlap with Site Boundary (if any):
HISTORIC ENVIRONMENT	
Grade I Listed Building	Distance: 271m - Church Of St Andrew
	No. of Grade I Listed Buildings within Site Boundary (if any): 0
Grade II* Listed Building	Distance: 4052m - Church Of St Mary
	No. of Grade II* Listed Buildings within Site Boundary (if any): 0
Grade II Listed Building	Distance: 116m - Phoenix House
	No. of Grade II Listed Buildings within Site Boundary (if any): 0
Scheduled Monument	Distance: 1545m - Careby Wood camp
	% Overlap with Site Boundary (if any):

Conservation Area	Distance: 0m - Witham On The Hill Conservation Area
	% Overlap with Site Boundary (if any): 100
Registered Park and Garden	Distance: 2433m - Grimsthorpe Castle
	% Overlap with Site Boundary (if any):
LANDSCAPE	
Tree Preservation Order (TPO)	Distance: 267m - 35-Witham on the Hill
, ,	No. of TPO's within Site Boundary (if any): 0
Flood Zone 2	Distance: 46
	% Overlap with Site Boundary (if any): 5
Flood Zone 3	Distance: 48
	% Overlap with Site Boundary (if any): 1
LAND, SOIL, AND WATER RESOURCES	
Agricultural Land Classification – Grade I	% Overlap with Site Boundary (if any): No Overlap with Grade 1 Agricultural Land
Agricultural Land Classification – Grade II	% Overlap with Site Boundary (if any): No Overlap with Grade 2 Agricultural Land
Agricultural Land Classification – Grade III	% Overlap with Site Boundary (if any): 100% - Overlap with Grade 3 Agricultural Land
Mineral Safeguarding Area	% Overlap with Site Boundary (if any): Sand and Gravel Minerals Safeguarding Area (100% Overlap)
Mineral Consultation Area	% Overlap with Site Boundary (if any):
River	Distance: 912m
	% Overlap with Site Boundary (if any):
Source Protection Zone	% Overlap with Site Boundary (if any): Direct overlap with Source Protection Zones 2/2c
	and/or 3
COMMUNITY WELLBEING	
Employment Site	Distance: 4219m - SKLP236
	% Overlap with Site Boundary (if any):
Primary Service - Shop	Distance: 2088m
	No. of Shops within Site Boundary (if any): 0
Primary Service – Primary School	Distance: 4334m
	No. of Primary Schools within Site Boundary (if any): 0
Primary Service – Secondary School/College	Distance: 5333m
	No. of Secondary Schools/Colleges within Site Boundary (if any): 0
Primary Service – Surgery	Distance: 5369m
	No. of Surgeries within Site Boundary (if any): 0
Town Centre	Distance: 5310m - Bourne Town Centre
	% Overlap with Site Boundary (if any):
Open Space	Distance: 139m - Private School
	% Overlap with Site Boundary (if any):
TRANSPORTATION	
Bus Route	Distance: 1241m
Bus Stop	Distance: 229m
	No. of Bus Stops within Site Boundary (if any): 0
Train Station	Distance: 10432m
	No. of Train Stations within Site Boundary (if any): 0
Public Right of Way (PROW)	Distance: 48m - Witham-on-the-Hill TF01NE

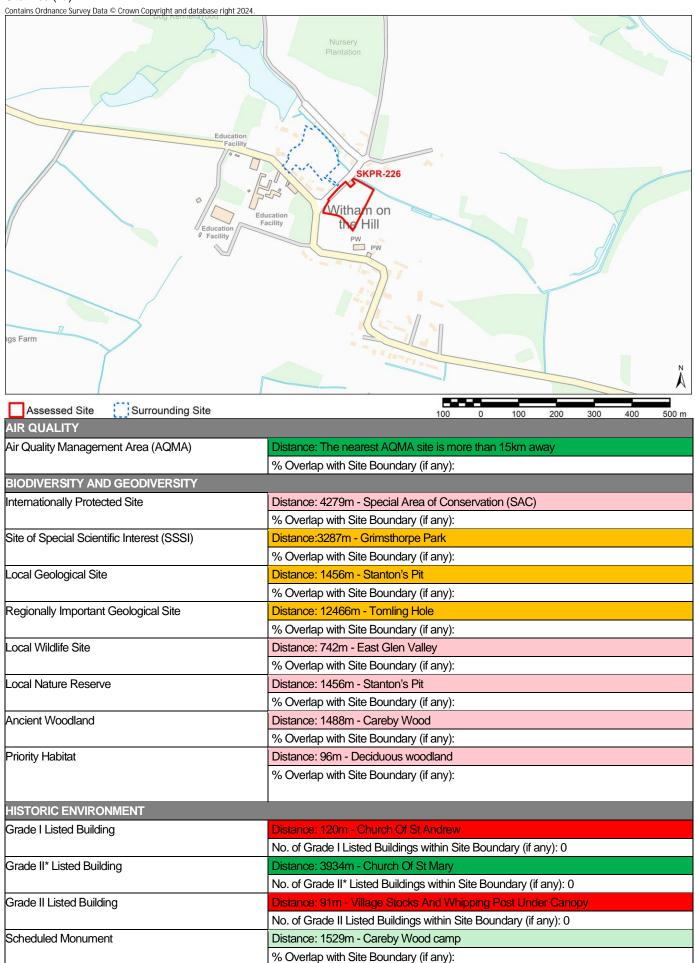
Notes:

* Distances from sites to constraints have been calculated from a single point at the centre of each site boundary

** % Overlaps and Point Counts have been generated using the full extent of the site boundary of each site

^{***} In cases where % Overlap is 0 this means the constraint is **adjacent** to the site. Sites with no overlaps will be left blank

Site Name Land at Bottom Street, Witham on the Hill



Conservation Area	Distance: 0m - Witham On The Hill Conservation Area
	% Overlap with Site Boundary (if any): 100
Registered Park and Garden	Distance: 2584m - Grimsthorpe Castle
	% Overlap with Site Boundary (if any):
LANDSCAPE	
Tree Preservation Order (TPO)	Distance: 160m - 35-Witham on the Hill
	No. of TPO's within Site Boundary (if any): 0
Flood Zone 2	Distance: 55
	% Overlap with Site Boundary (if any): 2
Flood Zone 3	Distance: 55
	% Overlap with Site Boundary (if any): 2
LAND, SOIL, AND WATER RESOURCES	
Agricultural Land Classification – Grade I	% Overlap with Site Boundary (if any): No Overlap with Grade 1 Agricultural Land
Agricultural Land Classification – Grade II	% Overlap with Site Boundary (if any): No Overlap with Grade 2 Agricultural Land
Agricultural Land Classification – Grade III	% Overlap with Site Boundary (if any): 100% - Overlap with Grade 3 Agricultural Land
Mineral Safeguarding Area	% Overlap with Site Boundary (if any): Sand and Gravel Minerals Safeguarding Area (100% Overlap)
Mineral Consultation Area	% Overlap with Site Boundary (if any):
River	Distance: 888m
	% Overlap with Site Boundary (if any):
Source Protection Zone	% Overlap with Site Boundary (if any): Direct overlap with Source Protection Zones 2/2c and/or 3
COMMUNITY WELLBEING	
Employment Site	Distance: 4233m - SKLP236
	% Overlap with Site Boundary (if any):
Primary Service - Shop	Distance: 1951m
	No. of Shops within Site Boundary (if any): 0
Primary Service – Primary School	Distance: 4251m
	No. of Primary Schools within Site Boundary (if any): 0
Primary Service – Secondary School/College	Distance: 5321m
	No. of Secondary Schools/Colleges within Site Boundary (if any): 0
Primary Service – Surgery	Distance: 5379m
	No. of Surgeries within Site Boundary (if any): 0
Town Centre	Distance: 5318m - Bourne Town Centre
	% Overlap with Site Boundary (if any):
Open Space	Distance: 44m - Village Green
	% Overlap with Site Boundary (if any): 0
TRANSPORTATION	
Bus Route	Distance: 1146m
Bus Stop	Distance: 139m
	No. of Bus Stops within Site Boundary (if any): 0
Train Station	Distance: 10331m
	No. of Train Stations within Site Boundary (if any): 0
Public Right of Way (PROW)	Distance: 22m - Witham on the Hill

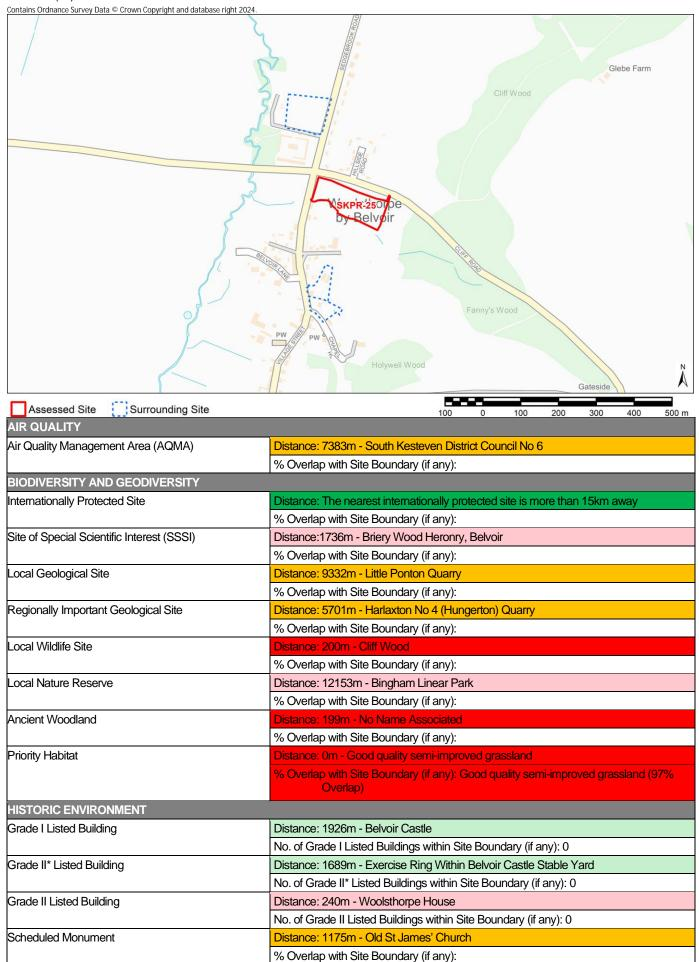
Notes:

* Distances from sites to constraints have been calculated from a single point at the centre of each site boundary

** % Overlaps and Point Counts have been generated using the full extent of the site boundary of each site

^{***} In cases where % Overlap is 0 this means the constraint is **adjacent** to the site. Sites with no overlaps will be left blank

Site Name Land on the south side of Cliff Road, Woolsthorpe



Conservation Area	Distance: 41m - Woolsthorpe By Belvoir Conservation Area
	% Overlap with Site Boundary (if any): 0
Registered Park and Garden	Distance: 91m - Belvoir Castle
	% Overlap with Site Boundary (if any):
LANDSCAPE	
Tree Preservation Order (TPO)	Distance: 3847m - 144-Sedgebrook (Sedgemede)
	No. of TPO's within Site Boundary (if any): 0
Flood Zone 2	Distance: 219
	% Overlap with Site Boundary (if any):
Flood Zone 3	Distance: 237
	% Overlap with Site Boundary (if any):
LAND, SOIL, AND WATER RESOURCES	
Agricultural Land Classification – Grade I	% Overlap with Site Boundary (if any): No Overlap with Grade 1 Agricultural Land
Agricultural Land Classification – Grade II	% Overlap with Site Boundary (if any): No Overlap with Grade 2 Agricultural Land
Agricultural Land Classification – Grade III	% Overlap with Site Boundary (if any): 100% - Overlap with Grade 3 Agricultural Land
Mineral Safeguarding Area	% Overlap with Site Boundary (if any):
Mineral Consultation Area	% Overlap with Site Boundary (if any):
River	Distance: 235m
	% Overlap with Site Boundary (if any):
Source Protection Zone	% Overlap with Site Boundary (if any): No overlap with Source Protection Zones
COMMUNITY WELLBEING	
Employment Site	Distance: 6684m - SKLP323
	% Overlap with Site Boundary (if any):
Primary Service - Shop	Distance: 204m
	No. of Shops within Site Boundary (if any): 0
Primary Service – Primary School	Distance: 3289m
	No. of Primary Schools within Site Boundary (if any): 0
Primary Service – Secondary School/College	Distance: 6311m
	No. of Secondary Schools/Colleges within Site Boundary (if any): 0
Primary Service – Surgery	Distance: 5102m
	No. of Surgeries within Site Boundary (if any): 0
Town Centre	Distance: 7385m - Grantham Town Centre
	% Overlap with Site Boundary (if any):
Open Space	Distance: 40m - Cricket Field
	Distance: 40m - Cricket Field % Overlap with Site Boundary (if any): 0
Open Space TRANSPORTATION	% Overlap with Site Boundary (if any): 0
TRANSPORTATION	% Overlap with Site Boundary (if any): 0 Distance: 34m Distance: 305m
TRANSPORTATION Bus Route	% Overlap with Site Boundary (if any): 0 Distance: 34m
TRANSPORTATION Bus Route	% Overlap with Site Boundary (if any): 0 Distance: 34m Distance: 305m
TRANSPORTATION Bus Route Bus Stop	% Overlap with Site Boundary (if any): 0 Distance: 34m Distance: 305m No. of Bus Stops within Site Boundary (if any): 0

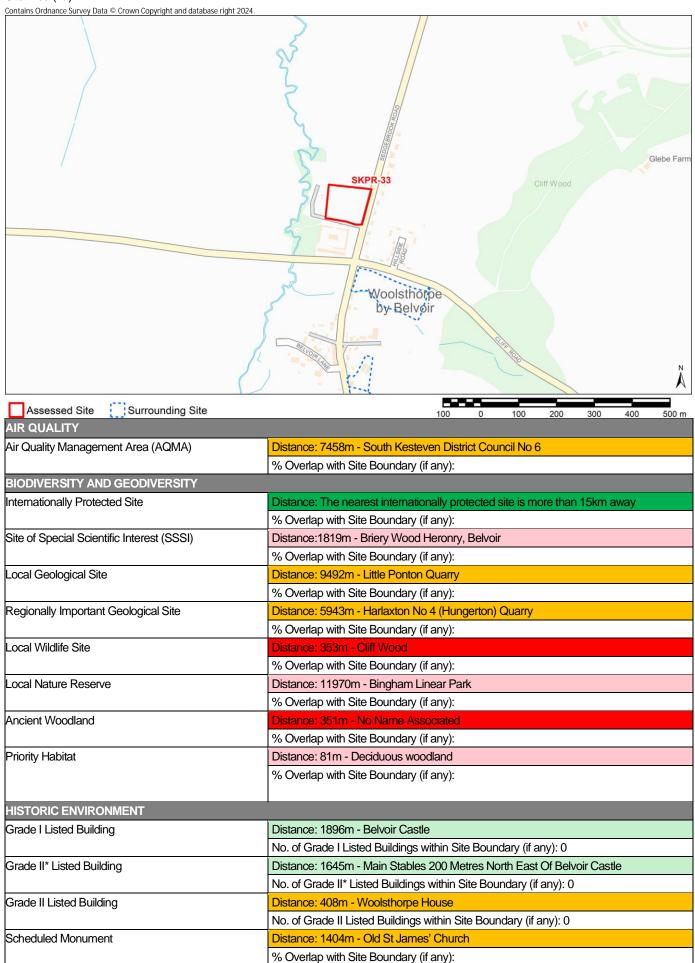
Notes:

* Distances from sites to constraints have been calculated from a single point at the centre of each site boundary

** % Overlaps and Point Counts have been generated using the full extent of the site boundary of each site

*** In cases where % Overlap is 0 this means the constraint is **adjacent** to the site. Sites with no overlaps will be left blank

Site Name Woolsthorpe: Area (A)



Conservation Area	Distance: 52m - Woolsthorpe By Belvoir Conservation Area
	% Overlap with Site Boundary (if any):
Registered Park and Garden	Distance: 199m - Belvoir Castle
	% Overlap with Site Boundary (if any):
LANDSCAPE	7. 77
Tree Preservation Order (TPO)	Distance: 3685m - 144-Sedgebrook (Sedgemede)
, ,	No. of TPO's within Site Boundary (if any): 0
Flood Zone 2	Distance: 94
	% Overlap with Site Boundary (if any):
Flood Zone 3	Distance: 97
	% Overlap with Site Boundary (if any):
LAND, SOIL, AND WATER RESOURCES	
Agricultural Land Classification – Grade I	% Overlap with Site Boundary (if any): No Overlap with Grade 1 Agricultural Land
Agricultural Land Classification – Grade II	% Overlap with Site Boundary (if any): 100% - Overlap with Grade 2 Agricultural Land
Agricultural Land Classification – Grade III	% Overlap with Site Boundary (if any): No Overlap with Grade 3 Agricultural Land
Mineral Safeguarding Area	% Overlap with Site Boundary (if any):
Mineral Consultation Area	% Overlap with Site Boundary (if any):
River	Distance: 85m
	% Overlap with Site Boundary (if any):
Source Protection Zone	% Overlap with Site Boundary (if any): No overlap with Source Protection Zones
COMMUNITY WELLBEING	
Employment Site	Distance: 6834m - SKLP323
	% Overlap with Site Boundary (if any):
Primary Service - Shop	Distance: 371m
	No. of Shops within Site Boundary (if any): 0
Primary Service – Primary School	Distance: 3516m
	No. of Primary Schools within Site Boundary (if any): 0
Primary Service – Secondary School/College	Distance: 6392m
	No. of Secondary Schools/Colleges within Site Boundary (if any): 0
Primary Service – Surgery	Distance: 5302m
	No. of Surgeries within Site Boundary (if any): 0
Town Centre	Distance: 7450m - Grantham Town Centre
	% Overlap with Site Boundary (if any):
Open Space	Distance: 222m - Village Street
	% Overlap with Site Boundary (if any):
TRANSPORTATION	
Bus Route	Distance: 184m
Bus Stop	Distance: 520m
	No. of Bus Stops within Site Boundary (if any): 0
Train Station	Distance: 5491m
	No. of Train Stations within Site Boundary (if any): 0
Public Right of Way (PROW)	Distance: 128m - NW of Woolsthorpe

Notes:

* Distances from sites to constraints have been calculated from a single point at the centre of each site boundary

** % Overlaps and Point Counts have been generated using the full extent of the site boundary of each site

*** In cases where % Overlap is 0 this means the constraint is **adjacent** to the site. Sites with no overlaps will be left blank

Site Name Woolsthorpe: Area (B)



Contage Wood								Ž
Assessed Site Surrounding Site		100	0	100	200	300	400	500 m
AIR QUALITY		100		100	200	500	400	300 111
Air Quality Management Area (AQMA)	Distance: 7504m - South Ke	steven Dist	rict Cou	ıncil No	6			
	% Overlap with Site Bounda	ry (if any):						
BIODIVERSITY AND GEODIVERSITY								
Internationally Protected Site	Distance: The nearest intern	ationally pro	otected	site is m	ore thar	ո 15km ։	away	
	% Overlap with Site Bounda	ry (if any):						
Site of Special Scientific Interest (SSSI)	Distance:1538m - Briery Wo	od Heronry	, Belvoi	r				
	% Overlap with Site Bounda	ry (if any):						
Local Geological Site	Distance: 9374m - Little Pon	ton Quarry						
	% Overlap with Site Bounda	ry (if any):						
Regionally Important Geological Site	Distance: 5626m - Harlaxtor	No 4 (Hun	gerton)	Quarry				
	% Overlap with Site Bounda	ry (if any):						
Local Wildlife Site	Distance: 334m - Cliff Wood							
	% Overlap with Site Bounda	ry (if any):						
Local Nature Reserve	Distance: 12148m - Binghar	n Linear Pa	rk					
	% Overlap with Site Bounda	ry (if any):						
Ancient Woodland	Distance: 333m - No Name	Associated						
	% Overlap with Site Bounda	ry (if any):						
Priority Habitat	Distance: 127m - No main h	abitat but ac	dditiona	l habitat	s preser	nt		
	% Overlap with Site Bounda	ry (if any):						
HISTORIC ENVIRONMENT								
Grade I Listed Building	Distance: 1801m - Belvoir C							
	No. of Grade I Listed Buildin							
Grade II* Listed Building	Distance: 1577m - Exercise							
	No. of Grade II* Listed Buildi		Site Bou	ındary (i	f any): 0)		
Grade II Listed Building	Distance: 104m - Woolsthon							
	No. of Grade II Listed Buildir			ndary (if	any): 0			
Scheduled Monument	Distance: 951m - Old St Jan							
	% Overlap with Site Bounda	ry (if any):						

Conservation Area	Distance: 0m - Woolsthorpe By Belvoir Conservation Area
	% Overlap with Site Boundary (if any): 46
Registered Park and Garden	Distance: 78m - Belvoir Castle
	% Overlap with Site Boundary (if any):
LANDSCAPE	
Tree Preservation Order (TPO)	Distance: 4078m - 144-Sedgebrook (Sedgemede)
	No. of TPO's within Site Boundary (if any): 0
Flood Zone 2	Distance: 215
	% Overlap with Site Boundary (if any):
Flood Zone 3	Distance: 251
	% Overlap with Site Boundary (if any):
LAND, SOIL, AND WATER RESOURCES	
Agricultural Land Classification – Grade I	% Overlap with Site Boundary (if any): No Overlap with Grade 1 Agricultural Land
Agricultural Land Classification – Grade II	% Overlap with Site Boundary (if any): No Overlap with Grade 2 Agricultural Land
Agricultural Land Classification – Grade III	% Overlap with Site Boundary (if any): 100% - Overlap with Grade 3 Agricultural Land
Mineral Safeguarding Area	% Overlap with Site Boundary (if any):
Mineral Consultation Area	% Overlap with Site Boundary (if any):
River	Distance: 254m
	% Overlap with Site Boundary (if any):
Source Protection Zone	% Overlap with Site Boundary (if any): No overlap with Source Protection Zones
COMMUNITY WELLBEING	
Employment Site	Distance: 6736m - SKLP323
	% Overlap with Site Boundary (if any):
Primary Service - Shop	Distance: 114m
	No. of Shops within Site Boundary (if any): 0
Primary Service – Primary School	Distance: 3250m
	No. of Primary Schools within Site Boundary (if any): 0
Primary Service – Secondary School/College	Distance: 6428m
	No. of Secondary Schools/Colleges within Site Boundary (if any): 0
Primary Service – Surgery	Distance: 5097m
	No. of Surgeries within Site Boundary (if any): 0
Town Centre	Distance: 7509m - Grantham Town Centre
	% Overlap with Site Boundary (if any):
Open Space	Distance: 10m - Recreation Ground
	% Overlap with Site Boundary (if any): 50
TRANSPORTATION	
Bus Route	Distance: 39m
Bus Stop	Distance: 74m
	No. of Bus Stops within Site Boundary (if any): 0
Train Station	Distance: 5909m
	No. of Train Stations within Site Boundary (if any): 0
Public Right of Way (PROW)	Distance: 118m - Woolsthopre by Belvoir

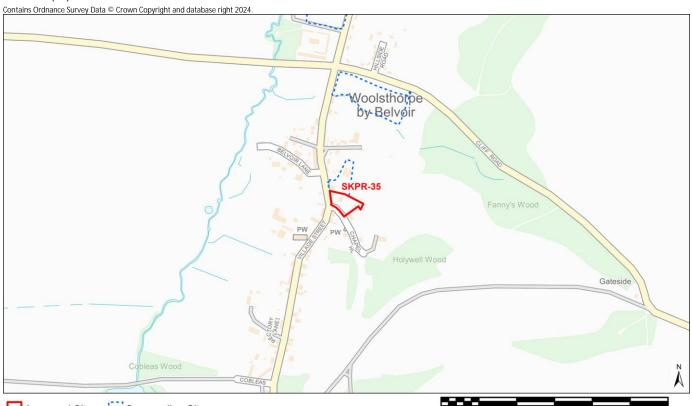
Notes:

* Distances from sites to constraints have been calculated from a single point at the centre of each site boundary

** % Overlaps and Point Counts have been generated using the full extent of the site boundary of each site

*** In cases where % Overlap is 0 this means the constraint is **adjacent** to the site. Sites with no overlaps will be left blank

Site Name WoolThorpe: Area (C)



	COBLEAS
Assessed Site Surrounding Site	100 0 100 200 300 400 500 m
AIR QUALITY	
Air Quality Management Area (AQMA)	Distance: 7513m - South Kesteven District Council No 6
	% Overlap with Site Boundary (if any):
BIODIVERSITY AND GEODIVERSITY	
Internationally Protected Site	Distance: The nearest internationally protected site is more than 15km away
	% Overlap with Site Boundary (if any):
Site of Special Scientific Interest (SSSI)	Distance:1505m - Briery Wood Heronry, Belvoir
	% Overlap with Site Boundary (if any):
Local Geological Site	Distance: 9362m - Little Ponton Quarry
	% Overlap with Site Boundary (if any):
Regionally Important Geological Site	Distance: 5586m - Harlaxton No 4 (Hungerton) Quarry
	% Overlap with Site Boundary (if any):
Local Wildlife Site	Distance: 369m - Cliff Wood
	% Overlap with Site Boundary (if any):
Local Nature Reserve	Distance: 12172m - Bingham Linear Park
	% Overlap with Site Boundary (if any):
Ancient Woodland	Distance: 368m - No Name Associated
	% Overlap with Site Boundary (if any):
Priority Habitat	Distance: 74m - No main habitat but additional habitats present
	% Overlap with Site Boundary (if any):
HISTORIC ENVIRONMENT	
Grade I Listed Building	Distance: 1795m - Belvoir Castle
	No. of Grade I Listed Buildings within Site Boundary (if any): 0
Grade II* Listed Building	Distance: 1576m - Exercise Ring Within Belvoir Castle Stable Yard
	No. of Grade II* Listed Buildings within Site Boundary (if any): 0
Grade II Listed Building	Distance: 85m - County Primary School And School Master'S House
	No. of Grade II Listed Buildings within Site Boundary (if any): 0
Scheduled Monument	Distance: 891m - Old St James' Church
	% Overlap with Site Boundary (if any):

Conservation Area	Distance: 0m - Woolsthorpe By Belvoir Conservation Area
	% Overlap with Site Boundary (if any): 91
Registered Park and Garden	Distance: 48m - Belvoir Castle
	% Overlap with Site Boundary (if any):
LANDSCAPE	
Tree Preservation Order (TPO)	Distance: 4132m - 144-Sedgebrook (Sedgemede)
	No. of TPO's within Site Boundary (if any): 0
Flood Zone 2	Distance: 226
	% Overlap with Site Boundary (if any):
Flood Zone 3	Distance: 273
	% Overlap with Site Boundary (if any):
LAND, SOIL, AND WATER RESOURCES	
Agricultural Land Classification – Grade I	% Overlap with Site Boundary (if any): No Overlap with Grade 1 Agricultural Land
Agricultural Land Classification – Grade II	% Overlap with Site Boundary (if any): No Overlap with Grade 2 Agricultural Land
Agricultural Land Classification – Grade III	% Overlap with Site Boundary (if any): 100% - Overlap with Grade 3 Agricultural Land
Mineral Safeguarding Area	% Overlap with Site Boundary (if any):
Mineral Consultation Area	% Overlap with Site Boundary (if any):
River	Distance: 284m
	% Overlap with Site Boundary (if any):
Source Protection Zone	% Overlap with Site Boundary (if any): No overlap with Source Protection Zones
COMMUNITY WELLBEING	
Employment Site	Distance: 6727m - SKLP323
	% Overlap with Site Boundary (if any):
Primary Service - Shop	Distance: 166m
	No. of Shops within Site Boundary (if any): 0
Primary Service – Primary School	Distance: 3219m
	No. of Primary Schools within Site Boundary (if any): 0
Primary Service – Secondary School/College	Distance: 6437m
	No. of Secondary Schools/Colleges within Site Boundary (if any): 0
Primary Service – Surgery	Distance: 5074m
	No. of Surgeries within Site Boundary (if any): 0
Town Centre	Distance: 7519m - Grantham Town Centre
	% Overlap with Site Boundary (if any):
Open Space	Distance: 21m - Recreation Ground
	% Overlap with Site Boundary (if any): 0
TRANSPORTATION	
Bus Route	Distance: 31m
Bus Stop	Distance: 37m
	No. of Bus Stops within Site Boundary (if any): 0
Train Station	Distance: 5965m
	No. of Train Stations within Site Boundary (if any): 0
Public Right of Way (PROW)	Distance: 173m - Woolsthopre by Belvoir

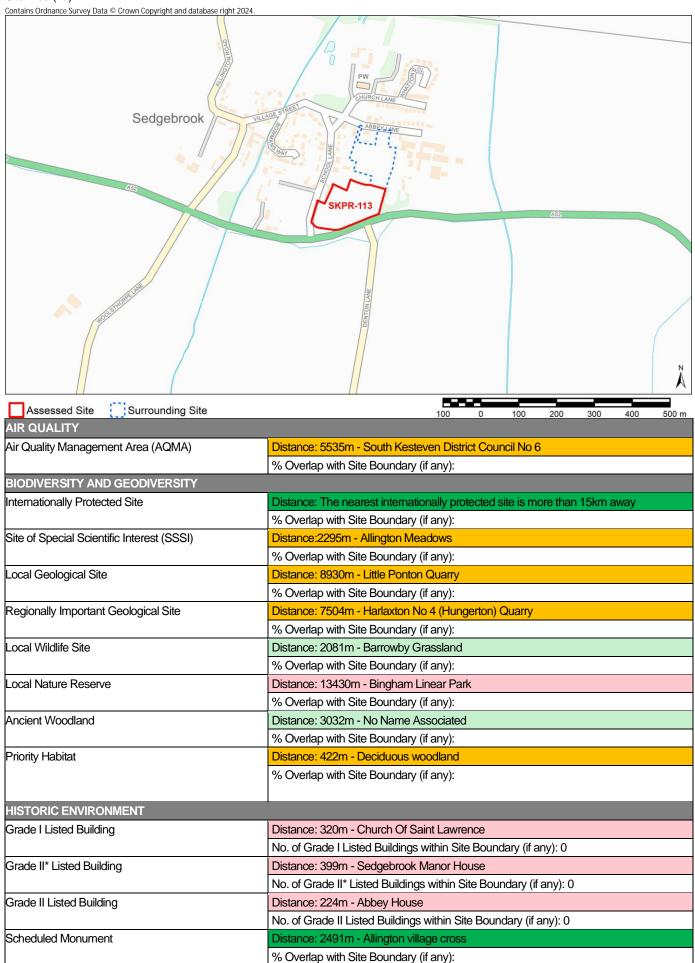
Notes:

* Distances from sites to constraints have been calculated from a single point at the centre of each site boundary

** % Overlaps and Point Counts have been generated using the full extent of the site boundary of each site

*** In cases where % Overlap is 0 this means the constraint is **adjacent** to the site. Sites with no overlaps will be left blank

Site Name Land East of School Lane, Sedgebrook



Conservation Area	Distance: 2315m - Allington Conservation Area
	% Overlap with Site Boundary (if any):
Registered Park and Garden	Distance: 3886m - Belvoir Castle
	% Overlap with Site Boundary (if any):
LANDSCAPE	
Tree Preservation Order (TPO)	Distance: 285m - 144-Sedgebrook (Sedgemede)
, ,	No. of TPO's within Site Boundary (if any): 0
Flood Zone 2	Distance: 260
	% Overlap with Site Boundary (if any):
Flood Zone 3	Distance: 260
	% Overlap with Site Boundary (if any):
LAND, SOIL, AND WATER RESOURCES	
Agricultural Land Classification – Grade I	% Overlap with Site Boundary (if any): No Overlap with Grade 1 Agricultural Land
Agricultural Land Classification – Grade II	% Overlap with Site Boundary (if any): No Overlap with Grade 2 Agricultural Land
Agricultural Land Classification – Grade III	% Overlap with Site Boundary (if any): 100% - Overlap with Grade 3 Agricultural Land
Mineral Safeguarding Area	% Overlap with Site Boundary (if any):
Mineral Consultation Area	% Overlap with Site Boundary (if any):
River	Distance: 285m
	% Overlap with Site Boundary (if any):
Source Protection Zone	% Overlap with Site Boundary (if any): No overlap with Source Protection Zones
COMMUNITY WELLBEING	
Employment Site	Distance: 4965m - Roseland
	% Overlap with Site Boundary (if any):
Primary Service - Shop	Distance: 2765m
	No. of Shops within Site Boundary (if any): 0
Primary Service – Primary School	Distance: 2509m
	No. of Primary Schools within Site Boundary (if any): 0
Primary Service – Secondary School/College	Distance: 4986m
	No. of Secondary Schools/Colleges within Site Boundary (if any): 0
Primary Service – Surgery	Distance: 5107m
	No. of Surgeries within Site Boundary (if any): 0
Town Centre	Distance: 5565m - Grantham Town Centre
	% Overlap with Site Boundary (if any):
Open Space	Distance: 210m - School Lane
	% Overlap with Site Boundary (if any):
TRANSPORTATION	
Bus Route	Distance: 1m
Bus Stop	Distance: 416m
	No. of Bus Stops within Site Boundary (if any): 0
Train Station	Distance: 4913m
	No. of Train Stations within Site Boundary (if any): 0

Notes:

* Distances from sites to constraints have been calculated from a single point at the centre of each site boundary

** % Overlaps and Point Counts have been generated using the full extent of the site boundary of each site

*** In cases where % Overlap is 0 this means the constraint is **adjacent** to the site. Sites with no overlaps will be left blank

Site Name Land South of Abbey Lane, Sedgebrook

Site Area (ha) 1.16 Contains Ordnance Survey Data © Crown Copyright and database right 20	24.
	0/
	100
ROOP	
	PW
	CHURCHLANE
Sedgebrook	DE STREET SKPR-114
	ABBEXTUE
	TO STATE OF THE ST
4// 1/1	
ASS	
	A52
//	
//	
L. Spiller	NE CONTRACTOR OF THE PROPERTY
A STEEL	SAN
(HOC)	N N
Assessed Site Surrounding Site	
AIR QUALITY	100 0 100 200 300 400 500 m
Air Quality Management Area (AQMA)	Distance: 5504m - South Kesteven District Council No 6
All Quality Management Alea (AQMA)	% Overlap with Site Boundary (if any):
BIODIVERSITY AND GEODIVERSITY	% Overlap with Site Boundary (if any).
	Distance. The area and internationally and to the international than Africa
Internationally Protected Site	Distance: The nearest internationally protected site is more than 15km away
0 (0	% Overlap with Site Boundary (if any):
Site of Special Scientific Interest (SSSI)	D' (OAEA AU) (BA I
	Distance:2151m - Allington Meadows
. ,	% Overlap with Site Boundary (if any):
Local Geological Site	% Overlap with Site Boundary (if any): Distance: 8945m - Little Ponton Quarry
. ,	% Overlap with Site Boundary (if any): Distance: 8945m - Little Ponton Quarry % Overlap with Site Boundary (if any):
. ,	% Overlap with Site Boundary (if any): Distance: 8945m - Little Ponton Quarry
Local Geological Site	% Overlap with Site Boundary (if any): Distance: 8945m - Little Ponton Quarry % Overlap with Site Boundary (if any):
Local Geological Site	% Overlap with Site Boundary (if any): Distance: 8945m - Little Ponton Quarry % Overlap with Site Boundary (if any): Distance: 7588m - Harlaxton No 4 (Hungerton) Quarry
Local Geological Site Regionally Important Geological Site	% Overlap with Site Boundary (if any): Distance: 8945m - Little Ponton Quarry % Overlap with Site Boundary (if any): Distance: 7588m - Harlaxton No 4 (Hungerton) Quarry % Overlap with Site Boundary (if any):
Local Geological Site Regionally Important Geological Site	% Overlap with Site Boundary (if any): Distance: 8945m - Little Ponton Quarry % Overlap with Site Boundary (if any): Distance: 7588m - Harlaxton No 4 (Hungerton) Quarry % Overlap with Site Boundary (if any): Distance: 2094m - Barrowby Grassland
Local Geological Site Regionally Important Geological Site Local Wildlife Site	% Overlap with Site Boundary (if any): Distance: 8945m - Little Ponton Quarry % Overlap with Site Boundary (if any): Distance: 7588m - Harlaxton No 4 (Hungerton) Quarry % Overlap with Site Boundary (if any): Distance: 2094m - Barrowby Grassland % Overlap with Site Boundary (if any): Distance: 13498m - Bingham Linear Park
Local Geological Site Regionally Important Geological Site Local Wildlife Site Local Nature Reserve	% Overlap with Site Boundary (if any): Distance: 8945m - Little Ponton Quarry % Overlap with Site Boundary (if any): Distance: 7588m - Harlaxton No 4 (Hungerton) Quarry % Overlap with Site Boundary (if any): Distance: 2094m - Barrowby Grassland % Overlap with Site Boundary (if any): Distance: 13498m - Bingham Linear Park % Overlap with Site Boundary (if any):
Local Geological Site Regionally Important Geological Site Local Wildlife Site	% Overlap with Site Boundary (if any): Distance: 8945m - Little Ponton Quarry % Overlap with Site Boundary (if any): Distance: 7588m - Harlaxton No 4 (Hungerton) Quarry % Overlap with Site Boundary (if any): Distance: 2094m - Barrowby Grassland % Overlap with Site Boundary (if any): Distance: 13498m - Bingham Linear Park % Overlap with Site Boundary (if any): Distance: 3133m - Harlaxton Clays Wood
Local Geological Site Regionally Important Geological Site Local Wildlife Site Local Nature Reserve Ancient Woodland	% Overlap with Site Boundary (if any): Distance: 8945m - Little Ponton Quarry % Overlap with Site Boundary (if any): Distance: 7588m - Harlaxton No 4 (Hungerton) Quarry % Overlap with Site Boundary (if any): Distance: 2094m - Barrowby Grassland % Overlap with Site Boundary (if any): Distance: 13498m - Bingham Linear Park % Overlap with Site Boundary (if any): Distance: 3133m - Harlaxton Clays Wood % Overlap with Site Boundary (if any):
Local Geological Site Regionally Important Geological Site Local Wildlife Site Local Nature Reserve	% Overlap with Site Boundary (if any): Distance: 8945m - Little Ponton Quarry % Overlap with Site Boundary (if any): Distance: 7588m - Harlaxton No 4 (Hungerton) Quarry % Overlap with Site Boundary (if any): Distance: 2094m - Barrowby Grassland % Overlap with Site Boundary (if any): Distance: 13498m - Bingham Linear Park % Overlap with Site Boundary (if any): Distance: 3133m - Harlaxton Clays Wood % Overlap with Site Boundary (if any): Distance: 327m - Deciduous woodland
Local Geological Site Regionally Important Geological Site Local Wildlife Site Local Nature Reserve Ancient Woodland	% Overlap with Site Boundary (if any): Distance: 8945m - Little Ponton Quarry % Overlap with Site Boundary (if any): Distance: 7588m - Harlaxton No 4 (Hungerton) Quarry % Overlap with Site Boundary (if any): Distance: 2094m - Barrowby Grassland % Overlap with Site Boundary (if any): Distance: 13498m - Bingham Linear Park % Overlap with Site Boundary (if any): Distance: 3133m - Harlaxton Clays Wood % Overlap with Site Boundary (if any):
Local Geological Site Regionally Important Geological Site Local Wildlife Site Local Nature Reserve Ancient Woodland Priority Habitat	% Overlap with Site Boundary (if any): Distance: 8945m - Little Ponton Quarry % Overlap with Site Boundary (if any): Distance: 7588m - Harlaxton No 4 (Hungerton) Quarry % Overlap with Site Boundary (if any): Distance: 2094m - Barrowby Grassland % Overlap with Site Boundary (if any): Distance: 13498m - Bingham Linear Park % Overlap with Site Boundary (if any): Distance: 3133m - Harlaxton Clays Wood % Overlap with Site Boundary (if any): Distance: 327m - Deciduous woodland
Local Geological Site Regionally Important Geological Site Local Wildlife Site Local Nature Reserve Ancient Woodland Priority Habitat HISTORIC ENVIRONMENT	% Overlap with Site Boundary (if any): Distance: 8945m - Little Ponton Quarry % Overlap with Site Boundary (if any): Distance: 7588m - Harlaxton No 4 (Hungerton) Quarry % Overlap with Site Boundary (if any): Distance: 2094m - Barrowby Grassland % Overlap with Site Boundary (if any): Distance: 13498m - Bingham Linear Park % Overlap with Site Boundary (if any): Distance: 3133m - Harlaxton Clays Wood % Overlap with Site Boundary (if any): Distance: 327m - Deciduous woodland % Overlap with Site Boundary (if any):
Local Geological Site Regionally Important Geological Site Local Wildlife Site Local Nature Reserve Ancient Woodland Priority Habitat	% Overlap with Site Boundary (if any): Distance: 8945m - Little Ponton Quarry % Overlap with Site Boundary (if any): Distance: 7588m - Harlaxton No 4 (Hungerton) Quarry % Overlap with Site Boundary (if any): Distance: 2094m - Barrowby Grassland % Overlap with Site Boundary (if any): Distance: 13498m - Bingham Linear Park % Overlap with Site Boundary (if any): Distance: 3133m - Harlaxton Clays Wood % Overlap with Site Boundary (if any): Distance: 327m - Deciduous woodland % Overlap with Site Boundary (if any):
Local Geological Site Regionally Important Geological Site Local Wildlife Site Local Nature Reserve Ancient Woodland Priority Habitat HISTORIC ENVIRONMENT Grade I Listed Building	% Overlap with Site Boundary (if any): Distance: 8945m - Little Ponton Quarry % Overlap with Site Boundary (if any): Distance: 7588m - Harlaxton No 4 (Hungerton) Quarry % Overlap with Site Boundary (if any): Distance: 2094m - Barrowby Grassland % Overlap with Site Boundary (if any): Distance: 13498m - Bingham Linear Park % Overlap with Site Boundary (if any): Distance: 3133m - Harlaxton Clays Wood % Overlap with Site Boundary (if any): Distance: 327m - Deciduous woodland % Overlap with Site Boundary (if any): Distance: 194m - Church Of Saint Lawrence No. of Grade I Listed Buildings within Site Boundary (if any): 0
Local Geological Site Regionally Important Geological Site Local Wildlife Site Local Nature Reserve Ancient Woodland Priority Habitat HISTORIC ENVIRONMENT Grade I Listed Building	% Overlap with Site Boundary (if any): Distance: 8945m - Little Ponton Quarry % Overlap with Site Boundary (if any): Distance: 7588m - Harlaxton No 4 (Hungerton) Quarry % Overlap with Site Boundary (if any): Distance: 2094m - Barrowby Grassland % Overlap with Site Boundary (if any): Distance: 13498m - Bingham Linear Park % Overlap with Site Boundary (if any): Distance: 3133m - Harlaxton Clays Wood % Overlap with Site Boundary (if any): Distance: 327m - Deciduous woodland % Overlap with Site Boundary (if any): Distance: 194m - Church Of Saint Lawrence No. of Grade I Listed Buildings within Site Boundary (if any): 0 Distance: 279m - Sedgebrook Manor House
Local Geological Site Regionally Important Geological Site Local Wildlife Site Local Nature Reserve Ancient Woodland Priority Habitat HISTORIC ENVIRONMENT Grade I Listed Building Grade II* Listed Building	% Overlap with Site Boundary (if any): Distance: 8945m - Little Ponton Quarry % Overlap with Site Boundary (if any): Distance: 7588m - Harlaxton No 4 (Hungerton) Quarry % Overlap with Site Boundary (if any): Distance: 2094m - Barrowby Grassland % Overlap with Site Boundary (if any): Distance: 13498m - Bingham Linear Park % Overlap with Site Boundary (if any): Distance: 3133m - Harlaxton Clays Wood % Overlap with Site Boundary (if any): Distance: 327m - Deciduous woodland % Overlap with Site Boundary (if any): Distance: 194m - Church Of Saint Lawrence No. of Grade I Listed Buildings within Site Boundary (if any): 0 Distance: 279m - Sedgebrook Manor House No. of Grade II* Listed Buildings within Site Boundary (if any): 0
Local Geological Site Regionally Important Geological Site Local Wildlife Site Local Nature Reserve Ancient Woodland Priority Habitat HISTORIC ENVIRONMENT	% Overlap with Site Boundary (if any): Distance: 8945m - Little Ponton Quarry % Overlap with Site Boundary (if any): Distance: 7588m - Harlaxton No 4 (Hungerton) Quarry % Overlap with Site Boundary (if any): Distance: 2094m - Barrowby Grassland % Overlap with Site Boundary (if any): Distance: 13498m - Bingham Linear Park % Overlap with Site Boundary (if any): Distance: 3133m - Harlaxton Clays Wood % Overlap with Site Boundary (if any): Distance: 327m - Deciduous woodland % Overlap with Site Boundary (if any): Distance: 194m - Church Of Saint Lawrence No. of Grade I Listed Buildings within Site Boundary (if any): 0 Distance: 279m - Sedgebrook Manor House No. of Grade II* Listed Buildings within Site Boundary (if any): 0 Distance: 84m - Abbey House
Local Geological Site Regionally Important Geological Site Local Wildlife Site Local Nature Reserve Ancient Woodland Priority Habitat HISTORIC ENVIRONMENT Grade I Listed Building Grade II* Listed Building	% Overlap with Site Boundary (if any): Distance: 8945m - Little Ponton Quarry % Overlap with Site Boundary (if any): Distance: 7588m - Harlaxton No 4 (Hungerton) Quarry % Overlap with Site Boundary (if any): Distance: 2094m - Barrowby Grassland % Overlap with Site Boundary (if any): Distance: 13498m - Bingham Linear Park % Overlap with Site Boundary (if any): Distance: 3133m - Harlaxton Clays Wood % Overlap with Site Boundary (if any): Distance: 327m - Deciduous woodland % Overlap with Site Boundary (if any): Distance: 194m - Church Of Saint Lawrence No. of Grade I Listed Buildings within Site Boundary (if any): 0 Distance: 279m - Sedgebrook Manor House No. of Grade II* Listed Buildings within Site Boundary (if any): 0 Distance: 84m - Abbey House No. of Grade II Listed Buildings within Site Boundary (if any): 0
Local Geological Site Regionally Important Geological Site Local Wildlife Site Local Nature Reserve Ancient Woodland Priority Habitat HISTORIC ENVIRONMENT Grade I Listed Building Grade II* Listed Building	% Overlap with Site Boundary (if any): Distance: 8945m - Little Ponton Quarry % Overlap with Site Boundary (if any): Distance: 7588m - Harlaxton No 4 (Hungerton) Quarry % Overlap with Site Boundary (if any): Distance: 2094m - Barrowby Grassland % Overlap with Site Boundary (if any): Distance: 13498m - Bingham Linear Park % Overlap with Site Boundary (if any): Distance: 3133m - Harlaxton Clays Wood % Overlap with Site Boundary (if any): Distance: 327m - Deciduous woodland % Overlap with Site Boundary (if any): Distance: 194m - Church Of Saint Lawrence No. of Grade I Listed Buildings within Site Boundary (if any): 0 Distance: 279m - Sedgebrook Manor House No. of Grade II* Listed Buildings within Site Boundary (if any): 0 Distance: 84m - Abbey House
Local Geological Site Regionally Important Geological Site Local Wildlife Site Local Nature Reserve Ancient Woodland Priority Habitat HISTORIC ENVIRONMENT Grade I Listed Building Grade II Listed Building Grade II Listed Building	% Overlap with Site Boundary (if any): Distance: 8945m - Little Ponton Quarry % Overlap with Site Boundary (if any): Distance: 7588m - Harlaxton No 4 (Hungerton) Quarry % Overlap with Site Boundary (if any): Distance: 2094m - Barrowby Grassland % Overlap with Site Boundary (if any): Distance: 13498m - Bingham Linear Park % Overlap with Site Boundary (if any): Distance: 3133m - Harlaxton Clays Wood % Overlap with Site Boundary (if any): Distance: 327m - Deciduous woodland % Overlap with Site Boundary (if any): Distance: 194m - Church Of Saint Lawrence No. of Grade I Listed Buildings within Site Boundary (if any): 0 Distance: 279m - Sedgebrook Manor House No. of Grade II* Listed Buildings within Site Boundary (if any): 0 Distance: 84m - Abbey House No. of Grade II Listed Buildings within Site Boundary (if any): 0

Conservation Area	Distance: 2189m - Allington Conservation Area
	% Overlap with Site Boundary (if any):
Registered Park and Garden	Distance: 4030m - Belvoir Castle
	% Overlap with Site Boundary (if any):
LANDSCAPE	
Tree Preservation Order (TPO)	Distance: 192m - 69-Sedgebrook
	No. of TPO's within Site Boundary (if any): 0
Flood Zone 2	Distance: 182
	% Overlap with Site Boundary (if any):
Flood Zone 3	Distance: 182
	% Overlap with Site Boundary (if any):
LAND, SOIL, AND WATER RESOURCES	
Agricultural Land Classification – Grade I	% Overlap with Site Boundary (if any): No Overlap with Grade 1 Agricultural Land
Agricultural Land Classification – Grade II	% Overlap with Site Boundary (if any): No Overlap with Grade 2 Agricultural Land
Agricultural Land Classification – Grade III	% Overlap with Site Boundary (if any): 100% - Overlap with Grade 3 Agricultural Land
Mineral Safeguarding Area	% Overlap with Site Boundary (if any):
Mineral Consultation Area	% Overlap with Site Boundary (if any):
River	Distance: 253m
	% Overlap with Site Boundary (if any):
Source Protection Zone	% Overlap with Site Boundary (if any): No overlap with Source Protection Zones
COMMUNITY WELLBEING	
Employment Site	
Employment Site	Distance: 4909m - Roseland
Employment Site	Distance: 4909m - Roseland % Overlap with Site Boundary (if any):
Employment Site Primary Service - Shop	
	% Overlap with Site Boundary (if any):
	% Overlap with Site Boundary (if any): Distance: 2777m
Primary Service - Shop	% Overlap with Site Boundary (if any): Distance: 2777m No. of Shops within Site Boundary (if any): 0
Primary Service - Shop	% Overlap with Site Boundary (if any): Distance: 2777m No. of Shops within Site Boundary (if any): 0 Distance: 2514m
Primary Service - Shop Primary Service – Primary School	% Overlap with Site Boundary (if any): Distance: 2777m No. of Shops within Site Boundary (if any): 0 Distance: 2514m No. of Primary Schools within Site Boundary (if any): 0
Primary Service - Shop Primary Service – Primary School	% Overlap with Site Boundary (if any): Distance: 2777m No. of Shops within Site Boundary (if any): 0 Distance: 2514m No. of Primary Schools within Site Boundary (if any): 0 Distance: 4988m
Primary Service - Shop Primary Service - Primary School Primary Service - Secondary School/College	% Overlap with Site Boundary (if any): Distance: 2777m No. of Shops within Site Boundary (if any): 0 Distance: 2514m No. of Primary Schools within Site Boundary (if any): 0 Distance: 4988m No. of Secondary Schools/Colleges within Site Boundary (if any): 0 Distance: 5127m No. of Surgeries within Site Boundary (if any): 0
Primary Service - Shop Primary Service - Primary School Primary Service - Secondary School/College	% Overlap with Site Boundary (if any): Distance: 2777m No. of Shops within Site Boundary (if any): 0 Distance: 2514m No. of Primary Schools within Site Boundary (if any): 0 Distance: 4988m No. of Secondary Schools/Colleges within Site Boundary (if any): 0 Distance: 5127m
Primary Service - Shop Primary Service - Primary School Primary Service - Secondary School/College Primary Service - Surgery	% Overlap with Site Boundary (if any): Distance: 2777m No. of Shops within Site Boundary (if any): 0 Distance: 2514m No. of Primary Schools within Site Boundary (if any): 0 Distance: 4988m No. of Secondary Schools/Colleges within Site Boundary (if any): 0 Distance: 5127m No. of Surgeries within Site Boundary (if any): 0
Primary Service - Shop Primary Service - Primary School Primary Service - Secondary School/College Primary Service - Surgery	% Overlap with Site Boundary (if any): Distance: 2777m No. of Shops within Site Boundary (if any): 0 Distance: 2514m No. of Primary Schools within Site Boundary (if any): 0 Distance: 4988m No. of Secondary Schools/Colleges within Site Boundary (if any): 0 Distance: 5127m No. of Surgeries within Site Boundary (if any): 0 Distance: 5537m - Grantham Town Centre % Overlap with Site Boundary (if any): Distance: 97m - Abbey Lane
Primary Service - Shop Primary Service - Primary School Primary Service - Secondary School/College Primary Service - Surgery Town Centre Open Space	% Overlap with Site Boundary (if any): Distance: 2777m No. of Shops within Site Boundary (if any): 0 Distance: 2514m No. of Primary Schools within Site Boundary (if any): 0 Distance: 4988m No. of Secondary Schools/Colleges within Site Boundary (if any): 0 Distance: 5127m No. of Surgeries within Site Boundary (if any): 0 Distance: 5537m - Grantham Town Centre % Overlap with Site Boundary (if any):
Primary Service - Shop Primary Service - Primary School Primary Service - Secondary School/College Primary Service - Surgery Town Centre	% Overlap with Site Boundary (if any): Distance: 2777m No. of Shops within Site Boundary (if any): 0 Distance: 2514m No. of Primary Schools within Site Boundary (if any): 0 Distance: 4988m No. of Secondary Schools/Colleges within Site Boundary (if any): 0 Distance: 5127m No. of Surgeries within Site Boundary (if any): 0 Distance: 5537m - Grantham Town Centre % Overlap with Site Boundary (if any): Distance: 97m - Abbey Lane % Overlap with Site Boundary (if any):
Primary Service - Shop Primary Service - Primary School Primary Service - Secondary School/College Primary Service - Surgery Town Centre Open Space TRANSPORTATION Bus Route	% Overlap with Site Boundary (if any): Distance: 2777m No. of Shops within Site Boundary (if any): 0 Distance: 2514m No. of Primary Schools within Site Boundary (if any): 0 Distance: 4988m No. of Secondary Schools/Colleges within Site Boundary (if any): 0 Distance: 5127m No. of Surgeries within Site Boundary (if any): 0 Distance: 5537m - Grantham Town Centre % Overlap with Site Boundary (if any): Distance: 97m - Abbey Lane % Overlap with Site Boundary (if any):
Primary Service - Shop Primary Service - Primary School Primary Service - Secondary School/College Primary Service - Surgery Town Centre Open Space TRANSPORTATION	% Overlap with Site Boundary (if any): Distance: 2777m No. of Shops within Site Boundary (if any): 0 Distance: 2514m No. of Primary Schools within Site Boundary (if any): 0 Distance: 4988m No. of Secondary Schools/Colleges within Site Boundary (if any): 0 Distance: 5127m No. of Surgeries within Site Boundary (if any): 0 Distance: 5537m - Grantham Town Centre % Overlap with Site Boundary (if any): Distance: 97m - Abbey Lane % Overlap with Site Boundary (if any): Distance: 119m Distance: 504m
Primary Service - Shop Primary Service - Primary School Primary Service - Secondary School/College Primary Service - Surgery Town Centre Open Space TRANSPORTATION Bus Route Bus Stop	% Overlap with Site Boundary (if any): Distance: 2777m No. of Shops within Site Boundary (if any): 0 Distance: 2514m No. of Primary Schools within Site Boundary (if any): 0 Distance: 4988m No. of Secondary Schools/Colleges within Site Boundary (if any): 0 Distance: 5127m No. of Surgeries within Site Boundary (if any): 0 Distance: 5537m - Grantham Town Centre % Overlap with Site Boundary (if any): Distance: 97m - Abbey Lane % Overlap with Site Boundary (if any): Distance: 119m Distance: 504m No. of Bus Stops within Site Boundary (if any): 0
Primary Service - Shop Primary Service - Primary School Primary Service - Secondary School/College Primary Service - Surgery Town Centre Open Space TRANSPORTATION Bus Route	% Overlap with Site Boundary (if any): Distance: 2777m No. of Shops within Site Boundary (if any): 0 Distance: 2514m No. of Primary Schools within Site Boundary (if any): 0 Distance: 4988m No. of Secondary Schools/Colleges within Site Boundary (if any): 0 Distance: 5127m No. of Surgeries within Site Boundary (if any): 0 Distance: 5537m - Grantham Town Centre % Overlap with Site Boundary (if any): Distance: 97m - Abbey Lane % Overlap with Site Boundary (if any): Distance: 119m Distance: 504m
Primary Service - Shop Primary Service - Primary School Primary Service - Secondary School/College Primary Service - Surgery Town Centre Open Space TRANSPORTATION Bus Route Bus Stop	% Overlap with Site Boundary (if any): Distance: 2777m No. of Shops within Site Boundary (if any): 0 Distance: 2514m No. of Primary Schools within Site Boundary (if any): 0 Distance: 4988m No. of Secondary Schools/Colleges within Site Boundary (if any): 0 Distance: 5127m No. of Surgeries within Site Boundary (if any): 0 Distance: 5537m - Grantham Town Centre % Overlap with Site Boundary (if any): Distance: 97m - Abbey Lane % Overlap with Site Boundary (if any): Distance: 119m Distance: 504m No. of Bus Stops within Site Boundary (if any): 0

Notes:

* Distances from sites to constraints have been calculated from a single point at the centre of each site boundary

** % Overlaps and Point Counts have been generated using the full extent of the site boundary of each site

*** In cases where % Overlap is 0 this means the constraint is **adjacent** to the site. Sites with no overlaps will be left blank

Site Name Land to the south of Church Farm, Wilsthorpe



Assessed Site	100 0 100 200 300 400 500 m
AIR QUALITY	
Air Quality Management Area (AQMA)	Distance: The nearest AQMA site is more than 15km away
	% Overlap with Site Boundary (if any):
BIODIVERSITY AND GEODIVERSITY	
Internationally Protected Site	Distance: 4270m - Special Area of Conservation (SAC)
	% Overlap with Site Boundary (if any):
Site of Special Scientific Interest (SSSI)	Distance:2412m - Dole Wood
	% Overlap with Site Boundary (if any):
Local Geological Site	Distance: 4062m - Baston No. 2 Pit
	% Overlap with Site Boundary (if any):
Regionally Important Geological Site	Distance:
	% Overlap with Site Boundary (if any):
Local Wildlife Site	Distance: 919m - Greatford Road Verges, North
	% Overlap with Site Boundary (if any):
Local Nature Reserve	Distance: 6531m - Stanton's Pit
	% Overlap with Site Boundary (if any):
Ancient Woodland	Distance: 2287m - Braceborough Great Wood
	% Overlap with Site Boundary (if any):
Priority Habitat	Distance: 55m - Deciduous woodland
	% Overlap with Site Boundary (if any):
HISTORIC ENVIRONMENT	
Grade I Listed Building	Distance: 1214m - Church Of St. Maragret
	No. of Grade I Listed Buildings within Site Boundary (if any): 0
Grade II* Listed Building	Distance: 204m - Church Of St. Faith
	No. of Grade II* Listed Buildings within Site Boundary (if any): 0
Grade II Listed Building	Distance: 263m - Pigeoncote At Church Farm
	No. of Grade II Listed Buildings within Site Boundary (if any): 0
Scheduled Monument	Distance: 1509m - Settlement site E of Greatford village
	% Overlap with Site Boundary (if any):

Conservation Area	Distance: 981m - Braceborough Conservation Area
	% Overlap with Site Boundary (if any):
Registered Park and Garden	Distance: 1836m - Greatford Hall
	% Overlap with Site Boundary (if any):
LANDSCAPE	
Tree Preservation Order (TPO)	Distance: 408m - 213- Wilsthorpe
	No. of TPO's within Site Boundary (if any): 0
Flood Zone 2	Distance: 114
	% Overlap with Site Boundary (if any):
Flood Zone 3	Distance: 125
	% Overlap with Site Boundary (if any):
LAND, SOIL, AND WATER RESOURCES	
Agricultural Land Classification – Grade I	% Overlap with Site Boundary (if any): No Overlap with Grade 1 Agricultural Land
Agricultural Land Classification – Grade II	% Overlap with Site Boundary (if any): 13% - Overlap with Grade 2 Agricultural Land
Agricultural Land Classification – Grade III	% Overlap with Site Boundary (if any): 87% - Overlap with Grade 3 Agricultural Land
Mineral Safeguarding Area	% Overlap with Site Boundary (if any): Sand and Gravel Minerals Safeguarding Area (100% Overlap)
Mineral Consultation Area	% Overlap with Site Boundary (if any):
River	Distance: 258m
	% Overlap with Site Boundary (if any):
Source Protection Zone	% Overlap with Site Boundary (if any): No overlap with Source Protection Zones
COMMUNITY WELLBEING	
Employment Site	Distance: 4504m - SKLP281
	% Overlap with Site Boundary (if any):
Employment Site Primary Service - Shop	% Overlap with Site Boundary (if any): Distance: 1887m
Primary Service - Shop	% Overlap with Site Boundary (if any): Distance: 1887m No. of Shops within Site Boundary (if any): 0
	% Overlap with Site Boundary (if any): Distance: 1887m No. of Shops within Site Boundary (if any): 0 Distance: 2343m
Primary Service - Shop Primary Service – Primary School	% Overlap with Site Boundary (if any): Distance: 1887m No. of Shops within Site Boundary (if any): 0 Distance: 2343m No. of Primary Schools within Site Boundary (if any): 0
Primary Service - Shop	% Overlap with Site Boundary (if any): Distance: 1887m No. of Shops within Site Boundary (if any): 0 Distance: 2343m No. of Primary Schools within Site Boundary (if any): 0 Distance: 6004m
Primary Service - Shop Primary Service - Primary School Primary Service - Secondary School/College	% Overlap with Site Boundary (if any): Distance: 1887m No. of Shops within Site Boundary (if any): 0 Distance: 2343m No. of Primary Schools within Site Boundary (if any): 0 Distance: 6004m No. of Secondary Schools/Colleges within Site Boundary (if any): 0
Primary Service - Shop Primary Service – Primary School	% Overlap with Site Boundary (if any): Distance: 1887m No. of Shops within Site Boundary (if any): 0 Distance: 2343m No. of Primary Schools within Site Boundary (if any): 0 Distance: 6004m No. of Secondary Schools/Colleges within Site Boundary (if any): 0 Distance: 5251m
Primary Service - Shop Primary Service - Primary School Primary Service - Secondary School/College Primary Service - Surgery	% Overlap with Site Boundary (if any): Distance: 1887m No. of Shops within Site Boundary (if any): 0 Distance: 2343m No. of Primary Schools within Site Boundary (if any): 0 Distance: 6004m No. of Secondary Schools/Colleges within Site Boundary (if any): 0 Distance: 5251m No. of Surgeries within Site Boundary (if any): 0
Primary Service - Shop Primary Service - Primary School Primary Service - Secondary School/College	% Overlap with Site Boundary (if any): Distance: 1887m No. of Shops within Site Boundary (if any): 0 Distance: 2343m No. of Primary Schools within Site Boundary (if any): 0 Distance: 6004m No. of Secondary Schools/Colleges within Site Boundary (if any): 0 Distance: 5251m No. of Surgeries within Site Boundary (if any): 0 Distance: 5695m - Deepings Town Centre
Primary Service - Shop Primary Service - Primary School Primary Service - Secondary School/College Primary Service - Surgery Town Centre	% Overlap with Site Boundary (if any): Distance: 1887m No. of Shops within Site Boundary (if any): 0 Distance: 2343m No. of Primary Schools within Site Boundary (if any): 0 Distance: 6004m No. of Secondary Schools/Colleges within Site Boundary (if any): 0 Distance: 5251m No. of Surgeries within Site Boundary (if any): 0 Distance: 5695m - Deepings Town Centre % Overlap with Site Boundary (if any):
Primary Service - Shop Primary Service - Primary School Primary Service - Secondary School/College Primary Service - Surgery	% Overlap with Site Boundary (if any): Distance: 1887m No. of Shops within Site Boundary (if any): 0 Distance: 2343m No. of Primary Schools within Site Boundary (if any): 0 Distance: 6004m No. of Secondary Schools/Colleges within Site Boundary (if any): 0 Distance: 5251m No. of Surgeries within Site Boundary (if any): 0 Distance: 5695m - Deepings Town Centre % Overlap with Site Boundary (if any): Distance: 1197m - Parish Church
Primary Service - Shop Primary Service - Primary School Primary Service - Secondary School/College Primary Service - Surgery Town Centre Open Space	% Overlap with Site Boundary (if any): Distance: 1887m No. of Shops within Site Boundary (if any): 0 Distance: 2343m No. of Primary Schools within Site Boundary (if any): 0 Distance: 6004m No. of Secondary Schools/Colleges within Site Boundary (if any): 0 Distance: 5251m No. of Surgeries within Site Boundary (if any): 0 Distance: 5695m - Deepings Town Centre % Overlap with Site Boundary (if any):
Primary Service - Shop Primary Service - Primary School Primary Service - Secondary School/College Primary Service - Surgery Town Centre Open Space TRANSPORTATION	% Overlap with Site Boundary (if any): Distance: 1887m No. of Shops within Site Boundary (if any): 0 Distance: 2343m No. of Primary Schools within Site Boundary (if any): 0 Distance: 6004m No. of Secondary Schools/Colleges within Site Boundary (if any): 0 Distance: 5251m No. of Surgeries within Site Boundary (if any): 0 Distance: 5695m - Deepings Town Centre % Overlap with Site Boundary (if any): Distance: 1197m - Parish Church % Overlap with Site Boundary (if any):
Primary Service - Shop Primary Service - Primary School Primary Service - Secondary School/College Primary Service - Surgery Town Centre Open Space TRANSPORTATION Bus Route	% Overlap with Site Boundary (if any): Distance: 1887m No. of Shops within Site Boundary (if any): 0 Distance: 2343m No. of Primary Schools within Site Boundary (if any): 0 Distance: 6004m No. of Secondary Schools/Colleges within Site Boundary (if any): 0 Distance: 5251m No. of Surgeries within Site Boundary (if any): 0 Distance: 5695m - Deepings Town Centre % Overlap with Site Boundary (if any): Distance: 1197m - Parish Church % Overlap with Site Boundary (if any):
Primary Service - Shop Primary Service - Primary School Primary Service - Secondary School/College Primary Service - Surgery Town Centre Open Space TRANSPORTATION	% Overlap with Site Boundary (if any): Distance: 1887m No. of Shops within Site Boundary (if any): 0 Distance: 2343m No. of Primary Schools within Site Boundary (if any): 0 Distance: 6004m No. of Secondary Schools/Colleges within Site Boundary (if any): 0 Distance: 5251m No. of Surgeries within Site Boundary (if any): 0 Distance: 5695m - Deepings Town Centre % Overlap with Site Boundary (if any): Distance: 1197m - Parish Church % Overlap with Site Boundary (if any): Distance: 1587m Distance: 453m
Primary Service - Shop Primary Service - Primary School Primary Service - Secondary School/College Primary Service - Surgery Town Centre Open Space TRANSPORTATION Bus Route Bus Stop	% Overlap with Site Boundary (if any): Distance: 1887m No. of Shops within Site Boundary (if any): 0 Distance: 2343m No. of Primary Schools within Site Boundary (if any): 0 Distance: 6004m No. of Secondary Schools/Colleges within Site Boundary (if any): 0 Distance: 5251m No. of Surgeries within Site Boundary (if any): 0 Distance: 5695m - Deepings Town Centre % Overlap with Site Boundary (if any): Distance: 1197m - Parish Church % Overlap with Site Boundary (if any): Distance: 1587m Distance: 453m No. of Bus Stops within Site Boundary (if any): 0
Primary Service - Shop Primary Service - Primary School Primary Service - Secondary School/College Primary Service - Surgery Town Centre Open Space TRANSPORTATION Bus Route	% Overlap with Site Boundary (if any): Distance: 1887m No. of Shops within Site Boundary (if any): 0 Distance: 2343m No. of Primary Schools within Site Boundary (if any): 0 Distance: 6004m No. of Secondary Schools/Colleges within Site Boundary (if any): 0 Distance: 5251m No. of Surgeries within Site Boundary (if any): 0 Distance: 5695m - Deepings Town Centre % Overlap with Site Boundary (if any): Distance: 1197m - Parish Church % Overlap with Site Boundary (if any): Distance: 453m No. of Bus Stops within Site Boundary (if any): 0 Distance: 9523m
Primary Service - Shop Primary Service - Primary School Primary Service - Secondary School/College Primary Service - Surgery Town Centre Open Space TRANSPORTATION Bus Route Bus Stop	% Overlap with Site Boundary (if any): Distance: 1887m No. of Shops within Site Boundary (if any): 0 Distance: 2343m No. of Primary Schools within Site Boundary (if any): 0 Distance: 6004m No. of Secondary Schools/Colleges within Site Boundary (if any): 0 Distance: 5251m No. of Surgeries within Site Boundary (if any): 0 Distance: 5695m - Deepings Town Centre % Overlap with Site Boundary (if any): Distance: 1197m - Parish Church % Overlap with Site Boundary (if any): Distance: 1587m Distance: 453m No. of Bus Stops within Site Boundary (if any): 0

Notes:

* Distances from sites to constraints have been calculated from a single point at the centre of each site boundary

** % Overlaps and Point Counts have been generated using the full extent of the site boundary of each site

^{***} In cases where % Overlap is 0 this means the constraint is **adjacent** to the site. Sites with no overlaps will be left blank

Site Name Land At Little Casterton Road



TO STAUGHTS OF THE	MASON DE MOUNTBER THE MOUNTBER THE MOUNTBER THE THE MOUNTBER THE MOUNT
Assessed Site Surrounding Site	100 0 100 200 300 400 500 m
AIR QUALITY	
Air Quality Management Area (AQMA)	Distance: The nearest AQMA site is more than 15km away
	% Overlap with Site Boundary (if any):
BIODIVERSITY AND GEODIVERSITY	
Internationally Protected Site	Distance: 6658m - Special Area of Conservation (SAC)
	% Overlap with Site Boundary (if any):
Site of Special Scientific Interest (SSSI)	Distance:1135m - Great Casterton Road Banks
	% Overlap with Site Boundary (if any):
Local Geological Site	Distance: 8806m - Stanton's Pit
	% Overlap with Site Boundary (if any):
Regionally Important Geological Site	Distance: 14139m - South Witham Quarry
	% Overlap with Site Boundary (if any):
Local Wildlife Site	Distance: 775m - Stamford Cemetery
	% Overlap with Site Boundary (if any):
Local Nature Reserve	Distance: 8806m - Stanton's Pit
	% Overlap with Site Boundary (if any):
Ancient Woodland	Distance: 2849m - No Name Associated
	% Overlap with Site Boundary (if any):
Priority Habitat	Distance: 377m - Deciduous woodland
	% Overlap with Site Boundary (if any):
HISTORIC ENVIRONMENT	
Grade I Listed Building	Distance: 1644m - Bastion
	No. of Grade I Listed Buildings within Site Boundary (if any): 0
Grade II* Listed Building	Distance: 1470m - Church Of All Saints
	No. of Grade II* Listed Buildings within Site Boundary (if any): 0
Grade II Listed Building	Distance: 1291m - Camp Hill House
	No. of Grade II Listed Buildings within Site Boundary (if any): 0
Scheduled Monument	Distance: 883m - Ermine Street, section S of Quarry Farm
	% Overlap with Site Boundary (if any):

Conservation Area	Distance: 1142m - Stamford Conservation Area
	% Overlap with Site Boundary (if any):
Registered Park and Garden	Distance: 2232m - Burghley House
	% Overlap with Site Boundary (if any):
LANDSCAPE	
Tree Preservation Order (TPO)	Distance: 827m - 161- Stamford Casterton Road
	No. of TPO's within Site Boundary (if any): 0
Flood Zone 2	Distance: 1344
	% Overlap with Site Boundary (if any):
Flood Zone 3	Distance: 1344
	% Overlap with Site Boundary (if any):
LAND, SOIL, AND WATER RESOURCES	
Agricultural Land Classification – Grade I	% Overlap with Site Boundary (if any): No Overlap with Grade 1 Agricultural Land
Agricultural Land Classification – Grade II	% Overlap with Site Boundary (if any): No Overlap with Grade 2 Agricultural Land
Agricultural Land Classification – Grade III	% Overlap with Site Boundary (if any): 100% - Overlap with Grade 3 Agricultural Land
Mineral Safeguarding Area	% Overlap with Site Boundary (if any):
Mineral Consultation Area	% Overlap with Site Boundary (if any):
River	Distance: 1520m
	% Overlap with Site Boundary (if any):
Source Protection Zone	% Overlap with Site Boundary (if any): Direct overlap with Source Protection Zones 2/2c and/or 3
COMMUNITY WELLBEING	
Employment Site	Distance: 1323m - SKLP131
	% Overlap with Site Boundary (if any):
Primary Service - Shop	Distance: 653m
	No. of Shops within Site Boundary (if any): 0
Primary Service – Primary School	Distance: 1117m
	No. of Primary Schools within Site Boundary (if any): 0
Primary Service – Secondary School/College	Distance: 1103m
	No. of Secondary Schools/Colleges within Site Boundary (if any): 0
Primary Service – Surgery	Distance: 1971m
	No. of Surgeries within Site Boundary (if any): 0
Town Centre	Distance: 1661m - Stamford Town Centre
	% Overlap with Site Boundary (if any):
Open Space	Distance: 516m - Haddon Road
	% Overlap with Site Boundary (if any):
TRANSPORTATION	
Bus Route	Distance: 1869m
Bus Stop	Distance: 704m
	No. of Bus Stops within Site Boundary (if any): 0
Train Station	Distance: 2137m
	No. of Train Stations within Site Boundary (if any): 0
Public Right of Way (PROW)	Distance: 642m - Fp Linking New Cross Road with Churchill Road North

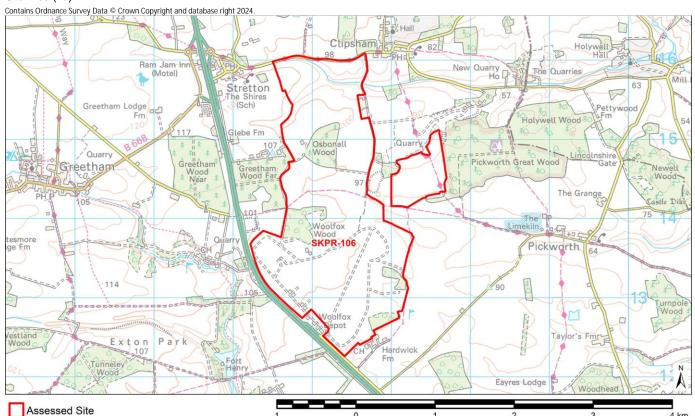
Notes:

* Distances from sites to constraints have been calculated from a single point at the centre of each site boundary

** % Overlaps and Point Counts have been generated using the full extent of the site boundary of each site

*** In cases where % Overlap is 0 this means the constraint is **adjacent** to the site. Sites with no overlaps will be left blank

Site Name Woolfox, near Clipsham



Vestland Wood Exton Park 107	Taylor's Fmr Fmr Eayres Lodge Woodhead
Assessed Site	1 0 1 2 3 4km
AIR QUALITY	
Air Quality Management Area (AQMA)	Distance: The nearest AQMA site is more than 15km away
	% Overlap with Site Boundary (if any):
BIODIVERSITY AND GEODIVERSITY	
Internationally Protected Site	Distance: 6282m - Special Protection Area (SPA)
	% Overlap with Site Boundary (if any):
Site of Special Scientific Interest (SSSI)	Distance:1411m - Clipsham Old Quarry and Pickworth Great Wood
	% Overlap with Site Boundary (if any): 0
Local Geological Site	Distance: 5306m - Thunderbolt Quarry, Castle Bytham
	% Overlap with Site Boundary (if any):
Regionally Important Geological Site	Distance: 6281m - South Witham Quarry
	% Overlap with Site Boundary (if any):
Local Wildlife Site	Distance: 2953m - Holywell Wood Road Verges
	% Overlap with Site Boundary (if any):
Local Nature Reserve	Distance: 7602m - Stanton's Pit
	% Overlap with Site Boundary (if any):
Ancient Woodland	Distance: 159m - Woolfox Wood
	% Overlap with Site Boundary (if any): 8.68
Priority Habitat	Distance: 150m - Deciduous woodland
	% Overlap with Site Boundary (if any): Deciduous woodland (8% Overlap), No main habitat but additional habitats present (0% Overlap)
HISTORIC ENVIRONMENT	
Grade I Listed Building	Distance: 3926m - Church Of St Mary
	No. of Grade I Listed Buildings within Site Boundary (if any): 0
Grade II* Listed Building	Distance: 2129m - Church Of St Nicholas
	No. of Grade II* Listed Buildings within Site Boundary (if any): 0
Grade II Listed Building	Distance: 1569m - Lodge Farmhouse And Barn
	No. of Grade II Listed Buildings within Site Boundary (if any): 0
Scheduled Monument	Distance: 2502m - Horn deserted medieval village and moated site
	% Overlap with Site Boundary (if any):

Distance: 4762m - Castle Bytham Conservation Area
% Overlap with Site Boundary (if any):
Distance: 1414m - Exton Park
% Overlap with Site Boundary (if any):
Distance: 4327m - 152- Castle Bytham, 189-Castle Bytham
No. of TPO's within Site Boundary (if any): 0
Distance: 1525
% Overlap with Site Boundary (if any): 1
Distance: 1538
% Overlap with Site Boundary (if any): 1
% Overlap with Site Boundary (if any): No Overlap with Grade 1 Agricultural Land
% Overlap with Site Boundary (if any): No Overlap with Grade 2 Agricultural Land
% Overlap with Site Boundary (if any): 98% - Overlap with Grade 3 Agricultural Land
% Overlap with Site Boundary (if any):
% Overlap with Site Boundary (if any):
Distance: 4649m
% Overlap with Site Boundary (if any):
% Overlap with Site Boundary (if any): Direct overlap with Source Protection Zones 2/2c and/or 3
Distance: 8027m - SKLP131
% Overlap with Site Boundary (if any):
Distance: 4741m
No. of Shops within Site Boundary (if any): 0
Distance: 6366m
No. of Primary Schools within Site Boundary (if any): 0
Distance: 8753m
No. of Secondary Schools/Colleges within Site Boundary (if any): 0
Distance: 4948m
No. of Surgeries within Site Boundary (if any): 0
Distance: 9525m - Stamford Town Centre
% Overlap with Site Boundary (if any):
Distance: 4609m
% Overlap with Site Boundary (if any):
Distance: 4376m
Distance: 4684m
No. of Bus Stops within Site Boundary (if any): 0
Distance: 9974m
No. of Tario Olations within Oile Develope (form) 0
No. of Train Stations within Site Boundary (if any): 0

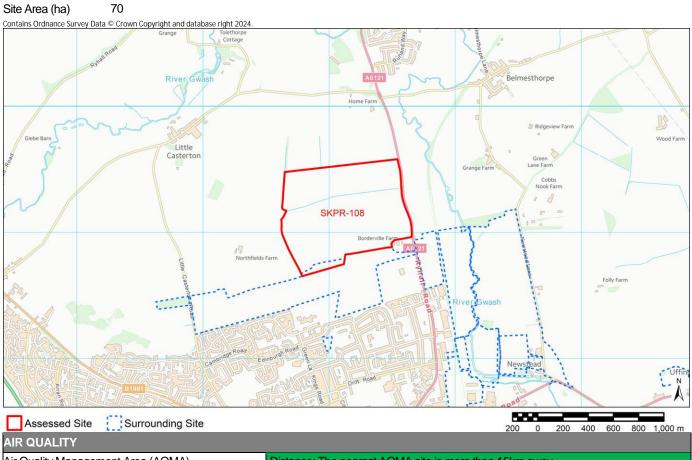
Notes:

* Distances from sites to constraints have been calculated from a single point at the centre of each site boundary

** % Overlaps and Point Counts have been generated using the full extent of the site boundary of each site

*** In cases where % Overlap is 0 this means the constraint is **adjacent** to the site. Sites with no overlaps will be left blank

Site Name Land west of Ryhall Road and to the north of STM1-H1, Stamford



Assessed Site Surrounding Site	200 0 200 400 600 800 1.000 m
AIR QUALITY	200 0 200 400 000 1,000 11
Air Quality Management Area (AQMA)	Distance: The nearest AQMA site is more than 15km away
	% Overlap with Site Boundary (if any):
BIODIVERSITY AND GEODIVERSITY	
Internationally Protected Site	Distance: 6080m - Special Area of Conservation (SAC)
	% Overlap with Site Boundary (if any):
Site of Special Scientific Interest (SSSI)	Distance:2130m - Tolethorpe Road Verges
	% Overlap with Site Boundary (if any):
Local Geological Site	Distance: 7876m - Stanton's Pit
	% Overlap with Site Boundary (if any):
Regionally Important Geological Site	Distance: 14572m - South Witham Quarry
	% Overlap with Site Boundary (if any):
Local Wildlife Site	Distance: 1457m - Stamford Cemetery
	% Overlap with Site Boundary (if any):
Local Nature Reserve	Distance: 7876m - Stanton's Pit
	% Overlap with Site Boundary (if any):
Ancient Woodland	Distance: 3016m - Tolethorpe Oaks
	% Overlap with Site Boundary (if any):
Priority Habitat	Distance: 704m - Deciduous woodland
	% Overlap with Site Boundary (if any):
HISTORIC ENVIRONMENT	
Grade I Listed Building	Distance: 1744m - Church Of St John
	No. of Grade I Listed Buildings within Site Boundary (if any): 0
Grade II* Listed Building	Distance: 1497m - Tolethorpe Hall
	No. of Grade II* Listed Buildings within Site Boundary (if any): 0
Grade II Listed Building	Distance: 1214m - Belmesthorpe Grange
	No. of Grade II Listed Buildings within Site Boundary (if any): 0
Scheduled Monument	Distance: 1758m - Whitefriars Gate
	% Overlap with Site Boundary (if any):
•	

Conservation Area	Distance: 1179m - Stamford Northfields Conservation Area
Solicol validity float	% Overlap with Site Boundary (if any):
Registered Park and Garden	Distance: 2135m - Uffington Park
	% Overlap with Site Boundary (if any):
LANDSCAPE	
Tree Preservation Order (TPO)	Distance: 960m - 319- Stamford Mirrlees Blackstone Playing Field
	No. of TPO's within Site Boundary (if any): 0
Flood Zone 2	Distance: 624
	% Overlap with Site Boundary (if any):
Flood Zone 3	Distance: 732
	% Overlap with Site Boundary (if any):
LAND, SOIL, AND WATER RESOURCES	
Agricultural Land Classification – Grade I	% Overlap with Site Boundary (if any): No Overlap with Grade 1 Agricultural Land
Agricultural Land Classification – Grade II	% Overlap with Site Boundary (if any): 29% - Overlap with Grade 2 Agricultural Land
Agricultural Land Classification – Grade III	% Overlap with Site Boundary (if any): 71% - Overlap with Grade 3 Agricultural Land
Mineral Safeguarding Area	% Overlap with Site Boundary (if any): Limestone Mineral Safeguarding Area (2% Overlap)
Mineral Consultation Area	% Overlap with Site Boundary (if any):
River	Distance: 938m
IXIVE	% Overlap with Site Boundary (if any):
Source Protection Zone	% Overlap with Site Boundary (if any): Direct overlap with Source Protection Zones 2/2c
Dource Frotesaion Zone	and/or 3
COMMUNITY WELLBEING	
Employment Site	Distance: 1338m - SKLP322
	% Overlap with Site Boundary (if any):
Primary Service - Shop	Distance: 986m
	No. of Shops within Site Boundary (if any): 0
Primary Service – Primary School	Distance: 936m
	No. of Primary Schools within Site Boundary (if any): 0
Primary Service – Secondary School/College	Distance: 899m
	No. of Secondary Schools/Colleges within Site Boundary (if any): 0
Primary Service – Surgery	Distance: 1672m
	No. of Surgeries within Site Boundary (if any): 0
Town Centre	Distance: 1836m - Stamford Town Centre
	% Overlap with Site Boundary (if any):
Open Space	Distance: 626m - Queen Eleanor High School
	% Overlap with Site Boundary (if any):
TRANSPORTATION	
Bus Route	Distance: 479m
Bus Stop	Distance: 968m
	No. of Bus Stops within Site Boundary (if any): 0
Train Station	Distance: 2516m
	No. of Train Stations within Site Boundary (if any): 0
Public Right of Way (PROW)	Distance: 332m - Fp East side of Queen Eleanor School North

Notes:

* Distances from sites to constraints have been calculated from a single point at the centre of each site boundary ** % Overlaps and Point Counts have been generated using the full extent of the site boundary of each site

^{***} In cases where % Overlap is 0 this means the constraint is **adjacent** to the site. Sites with no overlaps will be left blank

