Site Name Extension to Northfields Industrial Estate

Site Area (ha) 14

Site Area (ha) 14 Contains Ordnance Survey Data © Crown Copyright and database right 2024.	Skine's Meadow  Skines Meadow Farm  TOWNCIATE EAST  Sheepskin is
Assessed Site Surrounding Site	
AIR QUALITY	100 0 100 200 300 400 500 m
Air Quality Management Area (AQMA)	Distance: 14743m - AQMA No.1
The same of the state of the st	% Overlap with Site Boundary (if any):
BIODIVERSITY AND GEODIVERSITY	
Internationally Protected Site	Distance: 5328m - Special Area of Conservation (SAC)
,	% Overlap with Site Boundary (if any):
Site of Special Scientific Interest (SSSI)	Distance:2419m - Cross Drain
, ,	% Overlap with Site Boundary (if any):
Local Geological Site	Distance: 3441m - Baston No. 2 Pit
	% Overlap with Site Boundary (if any):
Regionally Important Geological Site	Distance:
	% Overlap with Site Boundary (if any):
Local Wildlife Site	Distance: 2092m - Deeping Mill Stream
	% Overlap with Site Boundary (if any):
Local Nature Reserve	Distance: 10256m - Grimeshaw Wood
	% Overlap with Site Boundary (if any):
Ancient Woodland	Distance: 5979m - Park Wood
	% Overlap with Site Boundary (if any):
Priority Habitat	Distance: 1252m - Coastal and floodplain grazing marsh
	% Overlap with Site Boundary (if any):
LUCTORIO EN UN CONTROL	
HISTORIC ENVIRONMENT	Distance 4507 to The Old Day 1 A 171 5 1147
Grade I Listed Building	Distance: 1527m - The Old Rectory And The East Wing
One do 11% Linto d Porti	No. of Grade I Listed Buildings within Site Boundary (if any): 0
Grade II* Listed Building	Distance: 2157m - Bridge, Over The River Welland
Crede III leted Duil-live	No. of Grade II* Listed Buildings within Site Boundary (if any): 0
Grade II Listed Building	Distance: 1318m - Towngate Farm House, Farmbuildings, Wall And Railings
Schodulad Manument	No. of Grade II Listed Buildings within Site Boundary (if any): 0
Scheduled Monument	Distance: 1503m - Village cross, Towngate
	% Overlap with Site Boundary (if any):

Conservation Area	Distance: 1160m - Market Deeping Conservation Area
CONSCIVATION AIGA	% Overlap with Site Boundary (if any):
Registered Park and Garden	Distance: 5772m - Greatford Hall
r togistored i direand Cardon	% Overlap with Site Boundary (if any):
LANDSCAPE	70 Overlag man one Boardary (in any).
Tree Preservation Order (TPO)	Distance: 964m - 113-Market Deeping (Lady Margarets Avenue)
( 1,	No. of TPO's within Site Boundary (if any): 0
Flood Zone 2	Distance: 184
	% Overlap with Site Boundary (if any):
Flood Zone 3	Distance: 184
	% Overlap with Site Boundary (if any):
LAND, SOIL, AND WATER RESOURCES	
Agricultural Land Classification – Grade I	% Overlap with Site Boundary (if any): No Overlap with Grade 1 Agricultural Land
Agricultural Land Classification – Grade II	% Overlap with Site Boundary (if any): 100% - Overlap with Grade 2 Agricultural Land
Agricultural Land Classification – Grade III	% Overlap with Site Boundary (if any): No Overlap with Grade 3 Agricultural Land
Mineral Safeguarding Area	% Overlap with Site Boundary (if any): Sand and Gravel Minerals Safeguarding Area (100% Overlap)
Mineral Consultation Area	% Overlap with Site Boundary (if any):
River	Distance: 1803m
	% Overlap with Site Boundary (if any):
Source Protection Zone	% Overlap with Site Boundary (if any): No overlap with Source Protection Zones
COMMUNITY WELLBEING	
Employment Site	Distance: 0m - SKLP177
	% Overlap with Site Boundary (if any): 99
Primary Service - Shop	Distance: 1044m
	No. of Shops within Site Boundary (if any): 0
Primary Service – Primary School	Distance: 1116m
	No. of Primary Schools within Site Boundary (if any): 0
Primary Service – Secondary School/College	Distance: 1794m
	No. of Secondary Schools/Colleges within Site Boundary (if any): 0
Primary Service – Surgery	Distance: 971m
	No. of Surgeries within Site Boundary (if any): 0
Town Centre	Distance: 1641m - Deepings Town Centre
	% Overlap with Site Boundary (if any):
Open Space	Distance: 42m - Deeping Sports and Social Club
	% Overlap with Site Boundary (if any): 0
TRANSPORTATION Due Deuts	Distance 4445 as
Bus Route	Distance: 1415m
Bus Stop	Distance: 907m
Train Ctation	No. of Bus Stops within Site Boundary (if any): 0
Train Station	Distance: 12657m
	No. of Train Stations within Site Boundary (if any): 0
Public Right of Way (PROW)	Distance: 294m - Market Deeping

Notes:

\* Distances from sites to constraints have been calculated from a single point at the centre of each site boundary

\*\* % Overlaps and Point Counts have been generated using the full extent of the site boundary of each site

<sup>\*\*\*</sup> In cases where % Overlap is 0 this means the constraint is **adjacent** to the site. Sites with no overlaps will be left blank

Site Name Land east of Ermine Street, Ancaster

Site Area (ha) 0.9

Contains Ordnance Survey Data © Crown Copyright and database right 20	1724
contains ordinance survey bata or over copyright and database right 25	E
	,
4	C EWEST, VIEW
	LWESLVIEW ED.:
	CI
	ST MARTIN'S WAY
	Ancaster
	SIDE MINERIA CO
	Charlestown
	CVDD FO
	SKPR-58
	MERCIA DRIV
	MATTER SECTION AND ADDRESS OF THE PARTY OF T
	Education Street
	PO Facility Facility
	Ancaster
	NOELCT IN THE PROPERTY OF THE
	PADDOCK
Assessed Site Surrounding Site	100 0 100 200 300 400 500 m
AIR QUALITY	
Air Quality Management Area (AQMA)	Distance: 10420m - South Kesteven District Council No 6
	% Overlap with Site Boundary (if any):
BIODIVERSITY AND GEODIVERSITY	
Internationally Protected Site	Distance: The nearest internationally protected site is more than 15km away
Internationally Protected Site	% Overlap with Site Boundary (if any):
Internationally Protected Site Site of Special Scientific Interest (SSSI)	
	% Overlap with Site Boundary (if any):
	% Overlap with Site Boundary (if any): Distance:516m - Moor Closes
Site of Special Scientific Interest (SSSI)	% Overlap with Site Boundary (if any):  Distance:516m - Moor Closes  % Overlap with Site Boundary (if any):
Site of Special Scientific Interest (SSSI)	% Overlap with Site Boundary (if any):  Distance:516m - Moor Closes  % Overlap with Site Boundary (if any):  Distance: 719m - Castle Hill Quarry
Site of Special Scientific Interest (SSSI)  Local Geological Site	% Overlap with Site Boundary (if any):  Distance:516m - Moor Closes  % Overlap with Site Boundary (if any):  Distance: 719m - Castle Hill Quarry  % Overlap with Site Boundary (if any):
Site of Special Scientific Interest (SSSI)  Local Geological Site	% Overlap with Site Boundary (if any):  Distance:516m - Moor Closes  % Overlap with Site Boundary (if any):  Distance: 719m - Castle Hill Quarry  % Overlap with Site Boundary (if any):  Distance:
Site of Special Scientific Interest (SSSI)  Local Geological Site  Regionally Important Geological Site	% Overlap with Site Boundary (if any):  Distance:516m - Moor Closes  % Overlap with Site Boundary (if any):  Distance: 719m - Castle Hill Quarry  % Overlap with Site Boundary (if any):  Distance:  % Overlap with Site Boundary (if any):
Site of Special Scientific Interest (SSSI)  Local Geological Site  Regionally Important Geological Site  Local Wildlife Site	% Overlap with Site Boundary (if any):  Distance:516m - Moor Closes  % Overlap with Site Boundary (if any):  Distance: 719m - Castle Hill Quarry  % Overlap with Site Boundary (if any):  Distance:  % Overlap with Site Boundary (if any):  Distance: 400m - High Dike, Byard's Leap to Ancaster Verges  % Overlap with Site Boundary (if any):
Site of Special Scientific Interest (SSSI)  Local Geological Site  Regionally Important Geological Site	% Overlap with Site Boundary (if any):  Distance:516m - Moor Closes  % Overlap with Site Boundary (if any):  Distance: 719m - Castle Hill Quarry  % Overlap with Site Boundary (if any):  Distance:  % Overlap with Site Boundary (if any):  Distance: 400m - High Dike, Byard's Leap to Ancaster Verges  % Overlap with Site Boundary (if any):  Distance: 8365m - Mareham Pastures
Site of Special Scientific Interest (SSSI)  Local Geological Site  Regionally Important Geological Site  Local Wildlife Site  Local Nature Reserve	% Overlap with Site Boundary (if any):  Distance:516m - Moor Closes  % Overlap with Site Boundary (if any):  Distance: 719m - Castle Hill Quarry  % Overlap with Site Boundary (if any):  Distance:  % Overlap with Site Boundary (if any):  Distance: 400m - High Dike, Byard's Leap to Ancaster Verges  % Overlap with Site Boundary (if any):  Distance: 8365m - Mareham Pastures  % Overlap with Site Boundary (if any):
Site of Special Scientific Interest (SSSI)  Local Geological Site  Regionally Important Geological Site  Local Wildlife Site	% Overlap with Site Boundary (if any):  Distance:516m - Moor Closes  % Overlap with Site Boundary (if any):  Distance: 719m - Castle Hill Quarry  % Overlap with Site Boundary (if any):  Distance:  % Overlap with Site Boundary (if any):  Distance: 400m - High Dike, Byard's Leap to Ancaster Verges  % Overlap with Site Boundary (if any):  Distance: 8365m - Mareham Pastures  % Overlap with Site Boundary (if any):  Distance: 4099m - Minnetts Wood
Site of Special Scientific Interest (SSSI)  Local Geological Site  Regionally Important Geological Site  Local Wildlife Site  Local Nature Reserve  Ancient Woodland	% Overlap with Site Boundary (if any):  Distance:516m - Moor Closes  % Overlap with Site Boundary (if any):  Distance: 719m - Castle Hill Quarry  % Overlap with Site Boundary (if any):  Distance:  % Overlap with Site Boundary (if any):  Distance: 400m - High Dike, Byard's Leap to Ancaster Verges  % Overlap with Site Boundary (if any):  Distance: 8365m - Mareham Pastures  % Overlap with Site Boundary (if any):  Distance: 4099m - Minnetts Wood  % Overlap with Site Boundary (if any):
Site of Special Scientific Interest (SSSI)  Local Geological Site  Regionally Important Geological Site  Local Wildlife Site  Local Nature Reserve	% Overlap with Site Boundary (if any):  Distance: 516m - Moor Closes  % Overlap with Site Boundary (if any):  Distance: 719m - Castle Hill Quarry  % Overlap with Site Boundary (if any):  Distance:  % Overlap with Site Boundary (if any):  Distance: 400m - High Dike, Byard's Leap to Ancaster Verges  % Overlap with Site Boundary (if any):  Distance: 8365m - Mareham Pastures  % Overlap with Site Boundary (if any):  Distance: 4099m - Minnetts Wood  % Overlap with Site Boundary (if any):  Distance: 468m - Deciduous woodland
Site of Special Scientific Interest (SSSI)  Local Geological Site  Regionally Important Geological Site  Local Wildlife Site  Local Nature Reserve  Ancient Woodland	% Overlap with Site Boundary (if any):  Distance:516m - Moor Closes  % Overlap with Site Boundary (if any):  Distance: 719m - Castle Hill Quarry  % Overlap with Site Boundary (if any):  Distance:  % Overlap with Site Boundary (if any):  Distance: 400m - High Dike, Byard's Leap to Ancaster Verges  % Overlap with Site Boundary (if any):  Distance: 8365m - Mareham Pastures  % Overlap with Site Boundary (if any):  Distance: 4099m - Minnetts Wood  % Overlap with Site Boundary (if any):
Site of Special Scientific Interest (SSSI)  Local Geological Site  Regionally Important Geological Site  Local Wildlife Site  Local Nature Reserve  Ancient Woodland  Priority Habitat	% Overlap with Site Boundary (if any):  Distance: 516m - Moor Closes  % Overlap with Site Boundary (if any):  Distance: 719m - Castle Hill Quarry  % Overlap with Site Boundary (if any):  Distance:  % Overlap with Site Boundary (if any):  Distance: 400m - High Dike, Byard's Leap to Ancaster Verges  % Overlap with Site Boundary (if any):  Distance: 8365m - Mareham Pastures  % Overlap with Site Boundary (if any):  Distance: 4099m - Minnetts Wood  % Overlap with Site Boundary (if any):  Distance: 468m - Deciduous woodland
Site of Special Scientific Interest (SSSI)  Local Geological Site  Regionally Important Geological Site  Local Wildlife Site  Local Nature Reserve  Ancient Woodland  Priority Habitat  HISTORIC ENVIRONMENT	% Overlap with Site Boundary (if any):  Distance: 516m - Moor Closes % Overlap with Site Boundary (if any):  Distance: 719m - Castle Hill Quarry % Overlap with Site Boundary (if any):  Distance: % Overlap with Site Boundary (if any):  Distance: 400m - High Dike, Byard's Leap to Ancaster Verges % Overlap with Site Boundary (if any):  Distance: 8365m - Mareham Pastures % Overlap with Site Boundary (if any):  Distance: 4099m - Minnetts Wood % Overlap with Site Boundary (if any):  Distance: 468m - Deciduous woodland % Overlap with Site Boundary (if any):
Site of Special Scientific Interest (SSSI)  Local Geological Site  Regionally Important Geological Site  Local Wildlife Site  Local Nature Reserve  Ancient Woodland  Priority Habitat	% Overlap with Site Boundary (if any):  Distance: 516m - Moor Closes % Overlap with Site Boundary (if any):  Distance: 719m - Castle Hill Quarry % Overlap with Site Boundary (if any):  Distance: % Overlap with Site Boundary (if any):  Distance: 400m - High Dike, Byard's Leap to Ancaster Verges % Overlap with Site Boundary (if any):  Distance: 8365m - Mareham Pastures % Overlap with Site Boundary (if any):  Distance: 4099m - Minnetts Wood % Overlap with Site Boundary (if any):  Distance: 468m - Deciduous woodland % Overlap with Site Boundary (if any):  Distance: 722m - Church Of St Martin
Site of Special Scientific Interest (SSSI)  Local Geological Site  Regionally Important Geological Site  Local Wildlife Site  Local Nature Reserve  Ancient Woodland  Priority Habitat  HISTORIC ENVIRONMENT  Grade I Listed Building	% Overlap with Site Boundary (if any):  Distance:516m - Moor Closes % Overlap with Site Boundary (if any):  Distance: 719m - Castle Hill Quarry % Overlap with Site Boundary (if any):  Distance: % Overlap with Site Boundary (if any):  Distance: 400m - High Dike, Byard's Leap to Ancaster Verges % Overlap with Site Boundary (if any):  Distance: 8365m - Mareham Pastures % Overlap with Site Boundary (if any):  Distance: 4099m - Minnetts Wood % Overlap with Site Boundary (if any):  Distance: 468m - Deciduous woodland % Overlap with Site Boundary (if any):  Distance: 722m - Church Of St Martin No. of Grade I Listed Buildings within Site Boundary (if any): 0
Site of Special Scientific Interest (SSSI)  Local Geological Site  Regionally Important Geological Site  Local Wildlife Site  Local Nature Reserve  Ancient Woodland  Priority Habitat  HISTORIC ENVIRONMENT  Grade I Listed Building	% Overlap with Site Boundary (if any):  Distance: 516m - Moor Closes % Overlap with Site Boundary (if any):  Distance: 719m - Castle Hill Quarry % Overlap with Site Boundary (if any):  Distance: % Overlap with Site Boundary (if any):  Distance: 400m - High Dike, Byard's Leap to Ancaster Verges % Overlap with Site Boundary (if any):  Distance: 8365m - Mareham Pastures % Overlap with Site Boundary (if any):  Distance: 4099m - Minnetts Wood % Overlap with Site Boundary (if any):  Distance: 468m - Deciduous woodland % Overlap with Site Boundary (if any):  Distance: 722m - Church Of St Martin  No. of Grade I Listed Buildings within Site Boundary (if any): 0  Distance: 688m - Ancaster Hall
Site of Special Scientific Interest (SSSI)  Local Geological Site  Regionally Important Geological Site  Local Wildlife Site  Local Nature Reserve  Ancient Woodland  Priority Habitat  HISTORIC ENVIRONMENT  Grade I Listed Building  Grade II* Listed Building	% Overlap with Site Boundary (if any):  Distance:516m - Moor Closes % Overlap with Site Boundary (if any):  Distance: 719m - Castle Hill Quarry % Overlap with Site Boundary (if any):  Distance: % Overlap with Site Boundary (if any):  Distance: 400m - High Dike, Byard's Leap to Ancaster Verges % Overlap with Site Boundary (if any):  Distance: 8365m - Mareham Pastures % Overlap with Site Boundary (if any):  Distance: 4099m - Minnetts Wood % Overlap with Site Boundary (if any):  Distance: 468m - Deciduous woodland % Overlap with Site Boundary (if any):  Distance: 722m - Church Of St Martin  No. of Grade I Listed Buildings within Site Boundary (if any): 0  Distance: 688m - Ancaster Hall  No. of Grade II* Listed Buildings within Site Boundary (if any): 0
Site of Special Scientific Interest (SSSI)  Local Geological Site  Regionally Important Geological Site  Local Wildlife Site  Local Nature Reserve  Ancient Woodland  Priority Habitat  HISTORIC ENVIRONMENT  Grade I Listed Building  Grade II* Listed Building	% Overlap with Site Boundary (if any):  Distance:516m - Moor Closes % Overlap with Site Boundary (if any):  Distance: 719m - Castle Hill Quarry % Overlap with Site Boundary (if any):  Distance: % Overlap with Site Boundary (if any):  Distance: 400m - High Dike, Byard's Leap to Ancaster Verges % Overlap with Site Boundary (if any):  Distance: 8365m - Mareham Pastures % Overlap with Site Boundary (if any):  Distance: 4099m - Minnetts Wood % Overlap with Site Boundary (if any):  Distance: 468m - Deciduous woodland % Overlap with Site Boundary (if any):  Distance: 722m - Church Of St Martin  No. of Grade I Listed Buildings within Site Boundary (if any): 0  Distance: 688m - Ancaster Hall  No. of Grade II* Listed Buildings within Site Boundary (if any): 0  Distance: 418m - Cross Base
Site of Special Scientific Interest (SSSI)  Local Geological Site  Regionally Important Geological Site  Local Wildlife Site  Local Nature Reserve  Ancient Woodland  Priority Habitat  HISTORIC ENVIRONMENT  Grade I Listed Building  Grade II Listed Building  Grade II Listed Building	% Overlap with Site Boundary (if any):  Distance: 516m - Moor Closes  % Overlap with Site Boundary (if any):  Distance: 719m - Castle Hill Quarry  % Overlap with Site Boundary (if any):  Distance:  % Overlap with Site Boundary (if any):  Distance: 400m - High Dike, Byard's Leap to Ancaster Verges  % Overlap with Site Boundary (if any):  Distance: 8365m - Mareham Pastures  % Overlap with Site Boundary (if any):  Distance: 4099m - Minnetts Wood  % Overlap with Site Boundary (if any):  Distance: 468m - Deciduous woodland  % Overlap with Site Boundary (if any):  Distance: 468m - Deciduous woodland  % Overlap with Site Boundary (if any):  Distance: 688m - Ancaster Hall  No. of Grade IL isted Buildings within Site Boundary (if any): 0  Distance: 418m - Cross Base  No. of Grade II Listed Buildings within Site Boundary (if any): 0
Site of Special Scientific Interest (SSSI)  Local Geological Site  Regionally Important Geological Site  Local Wildlife Site  Local Nature Reserve  Ancient Woodland  Priority Habitat  HISTORIC ENVIRONMENT	% Overlap with Site Boundary (if any):  Distance:516m - Moor Closes % Overlap with Site Boundary (if any):  Distance: 719m - Castle Hill Quarry % Overlap with Site Boundary (if any):  Distance: % Overlap with Site Boundary (if any):  Distance: 400m - High Dike, Byard's Leap to Ancaster Verges % Overlap with Site Boundary (if any):  Distance: 8365m - Mareham Pastures % Overlap with Site Boundary (if any):  Distance: 4099m - Minnetts Wood % Overlap with Site Boundary (if any):  Distance: 468m - Deciduous woodland % Overlap with Site Boundary (if any):  Distance: 722m - Church Of St Martin  No. of Grade I Listed Buildings within Site Boundary (if any): 0  Distance: 688m - Ancaster Hall  No. of Grade II* Listed Buildings within Site Boundary (if any): 0  Distance: 418m - Cross Base
Site of Special Scientific Interest (SSSI)  Local Geological Site  Regionally Important Geological Site  Local Wildlife Site  Local Nature Reserve  Ancient Woodland  Priority Habitat  HISTORIC ENVIRONMENT  Grade I Listed Building  Grade II Listed Building  Grade II Listed Building	% Overlap with Site Boundary (if any):  Distance: 516m - Moor Closes  % Overlap with Site Boundary (if any):  Distance: 719m - Castle Hill Quarry  % Overlap with Site Boundary (if any):  Distance:  % Overlap with Site Boundary (if any):  Distance: 400m - High Dike, Byard's Leap to Ancaster Verges  % Overlap with Site Boundary (if any):  Distance: 8365m - Mareham Pastures  % Overlap with Site Boundary (if any):  Distance: 4099m - Minnetts Wood  % Overlap with Site Boundary (if any):  Distance: 468m - Deciduous woodland  % Overlap with Site Boundary (if any):  Distance: 468m - Deciduous woodland  % Overlap with Site Boundary (if any):  Distance: 688m - Ancaster Hall  No. of Grade IL isted Buildings within Site Boundary (if any): 0  Distance: 418m - Cross Base  No. of Grade II Listed Buildings within Site Boundary (if any): 0

Conservation Area	Distance: 517m - Ancaster Conservation Area
	% Overlap with Site Boundary (if any):
Registered Park and Garden	Distance: 4219m - Rauceby Hall
Togodorou rumana ouraon	% Overlap with Site Boundary (if any):
LANDSCAPE	70 Stones marche Boardary (in arry).
Tree Preservation Order (TPO)	Distance: 137m - 276- Ancaster Main Road
	No. of TPO's within Site Boundary (if any): 0
	7 77
Flood Zone 2	Distance: 25
	% Overlap with Site Boundary (if any): 11
Flood Zone 3	Distance: 33
	% Overlap with Site Boundary (if any): 4
LAND, SOIL, AND WATER RESOURCES	
Agricultural Land Classification – Grade I	% Overlap with Site Boundary (if any): No Overlap with Grade 1 Agricultural Land
Agricultural Land Classification – Grade II	% Overlap with Site Boundary (if any): No Overlap with Grade 2 Agricultural Land
Agricultural Land Classification – Grade III	% Overlap with Site Boundary (if any): 100% - Overlap with Grade 3 Agricultural Land
Mineral Safeguarding Area	% Overlap with Site Boundary (if any): Limestone Mineral Safeguarding Area (100% Overlap)
Mineral Consultation Area	% Overlap with Site Boundary (if any):
River	Distance: 6343m
	% Overlap with Site Boundary (if any):
Source Protection Zone	% Overlap with Site Boundary (if any): Direct overlap with Source Protection Zones 2/2c and/or 3
COMMUNITY WELLBEING	
Employment Site	Distance: 12401m - SKLP323
	% Overlap with Site Boundary (if any):
Primary Service - Shop	Distance: 354m
	No. of Shops within Site Boundary (if any): 0
Primary Service – Primary School	Distance: 246m
	No. of Primary Schools within Site Boundary (if any): 0
Primary Service – Secondary School/College	Distance: 9917m
	No. of Secondary Schools/Colleges within Site Boundary (if any): 0
Primary Service – Surgery	Distance: 583m
	No. of Surgeries within Site Boundary (if any): 0
Town Centre	Distance: 10822m - Grantham Town Centre
	% Overlap with Site Boundary (if any):
Open Space	Distance: 222m - Ancaster Ce Primary School
	% Overlap with Site Boundary (if any):
TRANSPORTATION	
Bus Route	Distance: 676m
Bus Stop	Distance: 466m
	No. of Bus Stops within Site Boundary (if any): 0
Train Station	Distance: 232m
Public Right of Way (PROW)	No. of Train Stations within Site Boundary (if any): 0  Distance: 186m - Ancaster

Notes:

\* Distances from sites to constraints have been calculated from a single point at the centre of each site boundary \*\* % Overlaps and Point Counts have been generated using the full extent of the site boundary of each site

<sup>\*\*\*</sup> In cases where % Overlap is 0 this means the constraint is **adjacent** to the site. Sites with no overlaps will be left blank

Site Name Land to the North of Wilsford Lane, Ancaster

Site Area (ha) 2.4



	Å
Assessed Site Surrounding Site	100 0 100 200 300 400 500 m
AIR QUALITY	
Air Quality Management Area (AQMA)	Distance: 10325m - South Kesteven District Council No 6
	% Overlap with Site Boundary (if any):
BIODIVERSITY AND GEODIVERSITY	
Internationally Protected Site	Distance: The nearest internationally protected site is more than 15km away
	% Overlap with Site Boundary (if any):
Site of Special Scientific Interest (SSSI)	Distance:631m - Ancaster Valley
	% Overlap with Site Boundary (if any):
Local Geological Site	Distance: 301m - Castle Hill Quarry
	% Overlap with Site Boundary (if any):
Regionally Important Geological Site	Distance:
	% Overlap with Site Boundary (if any):
Local Wildlife Site	Distance: 102m - Wilsford Lane Verge, Ancaster
	% Overlap with Site Boundary (if any):
Local Nature Reserve	Distance: 8027m - Mareham Pastures
	% Overlap with Site Boundary (if any):
Ancient Woodland	Distance: 3844m - Patmans Wood
	% Overlap with Site Boundary (if any):
Priority Habitat	Distance: 625m - Deciduous woodland
	% Overlap with Site Boundary (if any):
HISTORIC ENVIRONMENT	
Grade I Listed Building	Distance: 712m - Church Of St Martin
	No. of Grade I Listed Buildings within Site Boundary (if any): 0
Grade II* Listed Building	Distance: 683m - Ancaster Hall
	No. of Grade II* Listed Buildings within Site Boundary (if any): 0
Grade II Listed Building	Distance: 576m - Cross Base
	No. of Grade II Listed Buildings within Site Boundary (if any): 0
Scheduled Monument	Distance: 478m - Ancaster Roman settlement
	% Overlap with Site Boundary (if any):

Conservation Area	Distance: 475m - Ancaster Conservation Area
CONSTRUCTIVITIES	% Overlap with Site Boundary (if any):
Registered Park and Garden	Distance: 3844m - Culverthorpe Hall
	% Overlap with Site Boundary (if any):
LANDSCAPE	
Tree Preservation Order (TPO)	Distance: 505m - 56- Ancaster (Castle Close)
,	No. of TPO's within Site Boundary (if any): 0
Flood Zone 2	Distance: 420
	% Overlap with Site Boundary (if any):
Flood Zone 3	Distance: 428
	% Overlap with Site Boundary (if any):
LAND, SOIL, AND WATER RESOURCES	
Agricultural Land Classification – Grade I	% Overlap with Site Boundary (if any): No Overlap with Grade 1 Agricultural Land
Agricultural Land Classification – Grade II	% Overlap with Site Boundary (if any): No Overlap with Grade 2 Agricultural Land
Agricultural Land Classification – Grade III	% Overlap with Site Boundary (if any): 100% - Overlap with Grade 3 Agricultural Land
Mineral Safeguarding Area	% Overlap with Site Boundary (if any): Limestone Mineral Safeguarding Area (100% Overlap), South Kesteven - Minerals Safeguarding Area (70% Overlap)
Mineral Consultation Area	% Overlap with Site Boundary (if any):
River	Distance: 6505m
	% Overlap with Site Boundary (if any):
Source Protection Zone	% Overlap with Site Boundary (if any): Direct overlap with Source Protection Zones 2/2c and/or 3
COMMUNITY WELLBEING	DDDS
Employment Site	Distance: 12208m - SKLP323
	% Overlap with Site Boundary (if any):
Primary Service - Shop	Distance: 598m
	No. of Shops within Site Boundary (if any): 0
Primary Service – Primary School	Distance: 524m
	No. of Primary Schools within Site Boundary (if any): 0
Primary Service – Secondary School/College	Distance: 9772m
	No. of Secondary Schools/Colleges within Site Boundary (if any): 0
Primary Service – Surgery	Distance: 514m
	No. of Surgeries within Site Boundary (if any): 0
Town Centre	Distance: 10723m - Grantham Town Centre
	% Overlap with Site Boundary (if any):
Open Space	Distance: 335m - Mercia Drive
	% Overlap with Site Boundary (if any):
TRANSPORTATION	
Bus Route	Distance: 119m
Bus Stop	Distance: 318m
	No. of Bus Stops within Site Boundary (if any): 0
Train Station	Distance: 853m
	No. of Train Stations within Site Boundary (if any): 0
Public Right of Way (PROW)	Distance: 136m - South East Ancaster

Notes:

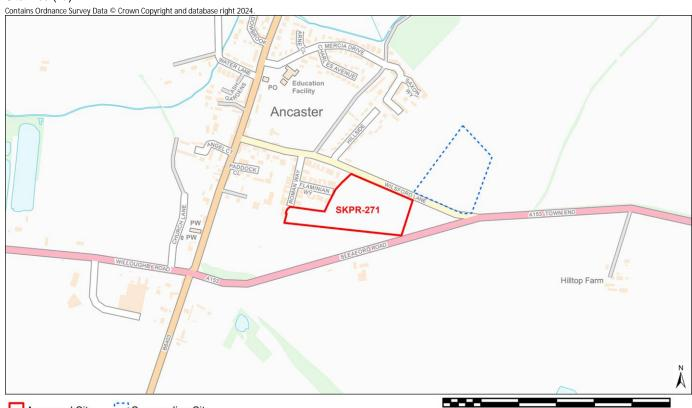
\* Distances from sites to constraints have been calculated from a single point at the centre of each site boundary

\*\* % Overlaps and Point Counts have been generated using the full extent of the site boundary of each site

<sup>\*\*\*</sup> In cases where % Overlap is 0 this means the constraint is **adjacent** to the site. Sites with no overlaps will be left blank

Site Name Wilsford Lane (South)

Site Area (ha) 3.02



Assessed Site Surrounding Site	100 0 100 200 300 400 500 m
AIR QUALITY	
Air Quality Management Area (AQMA)	Distance: 10071m - South Kesteven District Council No 6
	% Overlap with Site Boundary (if any):
BIODIVERSITY AND GEODIVERSITY	
Internationally Protected Site	Distance: The nearest internationally protected site is more than 15km away
	% Overlap with Site Boundary (if any):
Site of Special Scientific Interest (SSSI)	Distance:385m - Ancaster Valley
	% Overlap with Site Boundary (if any):
Local Geological Site	Distance: 118m - Castle Hill Quarry
	% Overlap with Site Boundary (if any):
Regionally Important Geological Site	Distance:
	% Overlap with Site Boundary (if any):
Local Wildlife Site	Distance: 80m - Wilsford Lane Verge, Ancaster
	% Overlap with Site Boundary (if any): 0
Local Nature Reserve	Distance: 8299m - Mareham Pastures
	% Overlap with Site Boundary (if any):
Ancient Woodland	Distance: 3941m - Patmans Wood
	% Overlap with Site Boundary (if any):
Priority Habitat	Distance: 380m - Deciduous woodland
	% Overlap with Site Boundary (if any):
HISTORIC ENVIRONMENT	
Grade I Listed Building	Distance: 437m - Church Of St Martin
	No. of Grade I Listed Buildings within Site Boundary (if any): 0
Grade II* Listed Building	Distance: 410m - Ancaster Hall
	No. of Grade II* Listed Buildings within Site Boundary (if any): 0
Grade II Listed Building	Distance: 370m - Cross Base
	No. of Grade II Listed Buildings within Site Boundary (if any): 0
Scheduled Monument	Distance: 219m - Ancaster Roman settlement
	% Overlap with Site Boundary (if any):

Conservation Area	Distance: 217m - Ancaster Conservation Area
	% Overlap with Site Boundary (if any):
Registered Park and Garden	Distance: 3940m - Culverthorpe Hall
	% Overlap with Site Boundary (if any):
LANDSCAPE	
Tree Preservation Order (TPO)	Distance: 233m - 56- Ancaster (Castle Close)
	No. of TPO's within Site Boundary (if any): 0
Flood Zone 2	Distance: 404
	% Overlap with Site Boundary (if any):
Flood Zone 3	Distance: 404
	% Overlap with Site Boundary (if any):
LAND, SOIL, AND WATER RESOURCES	
Agricultural Land Classification – Grade I	% Overlap with Site Boundary (if any): No Overlap with Grade 1 Agricultural Land
Agricultural Land Classification – Grade II	% Overlap with Site Boundary (if any): No Overlap with Grade 2 Agricultural Land
Agricultural Land Classification – Grade III	% Overlap with Site Boundary (if any): 100% - Overlap with Grade 3 Agricultural Land
Mineral Safeguarding Area	% Overlap with Site Boundary (if any): Limestone Mineral Safeguarding Area (100% Overlap), South Kesteven - Minerals Safeguarding Area (100% Overlap)
Mineral Consultation Area	% Overlap with Site Boundary (if any):
River	Distance: 6226m
	% Overlap with Site Boundary (if any):
Source Protection Zone	% Overlap with Site Boundary (if any): Direct overlap with Source Protection Zones 2/2c and/or 3
COMMUNITY WELLBEING	
Employment Site	Distance: 11977m - SKLP323
	% Overlap with Site Boundary (if any):
Primary Service - Shop	Distance: 377m
	No. of Shops within Site Boundary (if any): 0
Primary Service – Primary School	Distance: 405m
	No. of Primary Schools within Site Boundary (if any): 0
Primary Service – Secondary School/College	Distance: 9529m
	No. of Secondary Schools/Colleges within Site Boundary (if any): 0
Primary Service – Surgery	Distance: 247m
	No. of Surgeries within Site Boundary (if any): 0
Town Centre	Distance: 10470m - Grantham Town Centre
	% Overlap with Site Boundary (if any):
Open Space	Distance: 194m - Ancaster Recreation Ground
	% Overlap with Site Boundary (if any):
TRANSPORTATION	
Bus Route	Distance: 74m
Bus Stop	Distance: 140m
	No. of Bus Stops within Site Boundary (if any): 0
Train Station	Distance: 800m
	No. of Train Stations within Site Boundary (if any): 0
Public Right of Way (PROW)	Distance: 189m - Ancaster

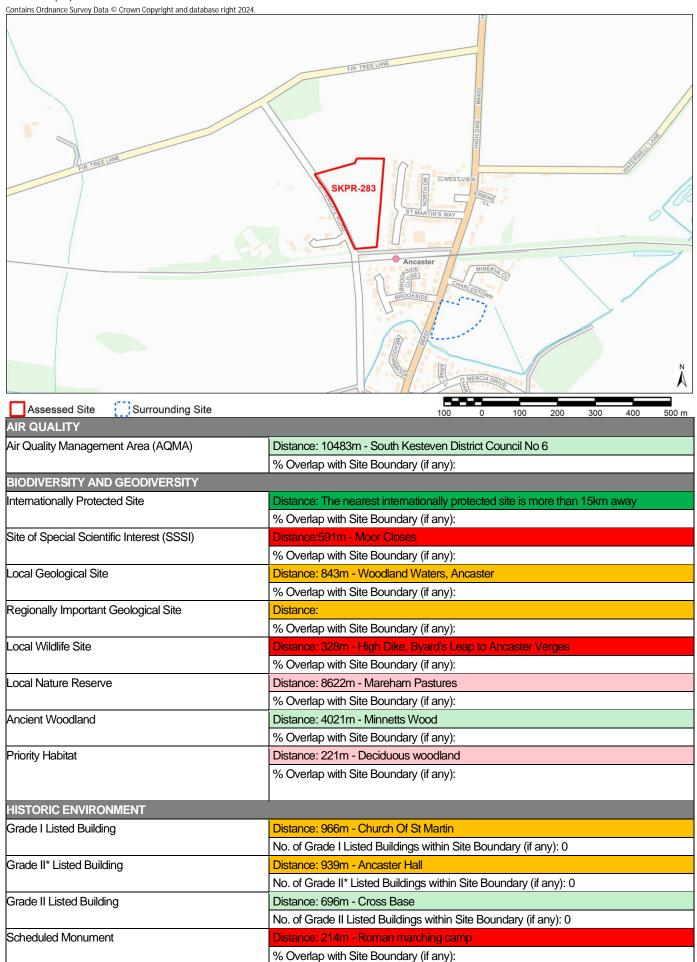
Notes:

\* Distances from sites to constraints have been calculated from a single point at the centre of each site boundary \*\* % Overlaps and Point Counts have been generated using the full extent of the site boundary of each site

<sup>\*\*\*</sup> In cases where % Overlap is 0 this means the constraint is **adjacent** to the site. Sites with no overlaps will be left blank

Site Name Land off St Martin's Way, Ancaster

Site Area (ha) 2.6



Conservation Area	Distance: 784m - Ancaster Conservation Area
05.0517440117404	% Overlap with Site Boundary (if any):
Registered Park and Garden	Distance: 4357m - Rauceby Hall
	% Overlap with Site Boundary (if any):
LANDSCAPE	
Tree Preservation Order (TPO)	Distance: 297m - 90-Ancaster
	No. of TPO's within Site Boundary (if any): 0
Flood Zone 2	Distance: 360
	% Overlap with Site Boundary (if any):
Flood Zone 3	Distance: 361
	% Overlap with Site Boundary (if any):
LAND, SOIL, AND WATER RESOURCES	
Agricultural Land Classification – Grade I	% Overlap with Site Boundary (if any): No Overlap with Grade 1 Agricultural Land
Agricultural Land Classification – Grade II	% Overlap with Site Boundary (if any): 15% - Overlap with Grade 2 Agricultural Land
Agricultural Land Classification – Grade III	% Overlap with Site Boundary (if any): 85% - Overlap with Grade 3 Agricultural Land
Mineral Safeguarding Area	% Overlap with Site Boundary (if any): Limestone Mineral Safeguarding Area (100% Overlap)
Mineral Consultation Area	% Overlap with Site Boundary (if any):
River	Distance: 6247m
	% Overlap with Site Boundary (if any):
Source Protection Zone	% Overlap with Site Boundary (if any): Direct overlap with Source Protection Zones 2/2c and/or 3
COMMUNITY WELLBEING	
Employment Site	Distance: 12524m - SKLP323
	% Overlap with Site Boundary (if any):
Primary Service - Shop	Distance: 290m
	No. of Shops within Site Boundary (if any): 0
Primary Service – Primary School	Distance: 582m
	No. of Primary Schools within Site Boundary (if any): 0
Primary Service – Secondary School/College	Distance: 10013m
	No. of Secondary Schools/Colleges within Site Boundary (if any): 0
Primary Service – Surgery	Distance: 895m
	No. of Surgeries within Site Boundary (if any): 0
Town Centre	Distance: 10886m - Grantham Town Centre
	% Overlap with Site Boundary (if any):
Open Space	Distance: 578m - Ancaster Ce Primary School
	% Overlap with Site Boundary (if any):
TRANSPORTATION	
Bus Route	Distance: 1049m
Bus Stop	Distance: 755m
	No. of Bus Stops within Site Boundary (if any): 0
Train Station	Distance: 186m
	No. of Train Stations within Site Boundary (if any): 0
Public Right of Way (PROW)	Distance: 66m - No name associated

Notes:

\* Distances from sites to constraints have been calculated from a single point at the centre of each site boundary

\*\* % Overlaps and Point Counts have been generated using the full extent of the site boundary of each site

<sup>\*\*\*</sup> In cases where % Overlap is 0 this means the constraint is **adjacent** to the site. Sites with no overlaps will be left blank

Site Name Land East of Honington Road, Barkston

Site Area (ha) 2.6



	Keepers Lodge
Assessed Site	100 0 100 200 300 400 500 m
AIR QUALITY	
Air Quality Management Area (AQMA)	Distance: 5482m - South Kesteven District Council No 6
	% Overlap with Site Boundary (if any):
BIODIVERSITY AND GEODIVERSITY	
Internationally Protected Site	Distance: The nearest internationally protected site is more than 15km away
	% Overlap with Site Boundary (if any):
Site of Special Scientific Interest (SSSI)	Distance:2082m - Honington Camp
	% Overlap with Site Boundary (if any):
Local Geological Site	Distance: 4263m - Woodland Waters, Ancaster
	% Overlap with Site Boundary (if any):
Regionally Important Geological Site	Distance: 11626m - Harlaxton No 4 (Hungerton) Quarry
	% Overlap with Site Boundary (if any):
Local Wildlife Site	Distance: 552m - River Witham, Marston to Belton
	% Overlap with Site Boundary (if any):
Local Nature Reserve	Distance: 13902m - Mareham Pastures
	% Overlap with Site Boundary (if any):
Ancient Woodland	Distance: 800m - Minnetts Wood
	% Overlap with Site Boundary (if any):
Priority Habitat	Distance: 66m - No main habitat but additional habitats present
	% Overlap with Site Boundary (if any): No main habitat but additional habitats present (0% Overlap)
HISTORIC ENVIRONMENT	
Grade I Listed Building	Distance: 201m - Church Of St Nicholas
	No. of Grade I Listed Buildings within Site Boundary (if any): 0
Grade II* Listed Building	Distance: 858m - Parish Church Of St Mary
	No. of Grade II* Listed Buildings within Site Boundary (if any): 0
Grade II Listed Building	Distance: 281m - The Yews
	No. of Grade II Listed Buildings within Site Boundary (if any): 0
Scheduled Monument	Distance: 2082m - Honington camp
	% Overlap with Site Boundary (if any):

Conservation Area	Distance: 66m - Barkston Conservation Area
	% Overlap with Site Boundary (if any): 0
Registered Park and Garden	Distance: 1827m - Belton House
	% Overlap with Site Boundary (if any):
LANDSCAPE	
Tree Preservation Order (TPO)	Distance: 816m - 76-Syston (Syston Old Hall)
	No. of TPO's within Site Boundary (if any): 0
Flood Zone 2	Distance: 517
	% Overlap with Site Boundary (if any):
Flood Zone 3	Distance: 517
	% Overlap with Site Boundary (if any):
LAND, SOIL, AND WATER RESOURCES	
Agricultural Land Classification – Grade I	% Overlap with Site Boundary (if any): No Overlap with Grade 1 Agricultural Land
Agricultural Land Classification – Grade II	% Overlap with Site Boundary (if any): No Overlap with Grade 2 Agricultural Land
Agricultural Land Classification – Grade III	% Overlap with Site Boundary (if any): 100% - Overlap with Grade 3 Agricultural Land
Mineral Safeguarding Area	% Overlap with Site Boundary (if any):
Mineral Consultation Area	% Overlap with Site Boundary (if any):
River	Distance: 537m
	% Overlap with Site Boundary (if any):
Source Protection Zone	% Overlap with Site Boundary (if any): No overlap with Source Protection Zones
COMMUNITY WELLBEING	
Employment Site	Distance: 7988m - SKLP323
	% Overlap with Site Boundary (if any):
Primary Service - Shop	Distance: 292m
	No. of Shops within Site Boundary (if any): 0
Primary Service – Primary School	Distance: 255m
	No. of Primary Schools within Site Boundary (if any): 0
Primary Service – Secondary School/College	Distance: 5039m
	No. of Secondary Schools/Colleges within Site Boundary (if any): 0
Primary Service – Surgery	Distance: 4954m
	No. of Surgeries within Site Boundary (if any): 0
Town Centre	Distance: 5869m - Grantham Town Centre
	% Overlap with Site Boundary (if any):
Open Space	Distance: 78m - Cemetery
	% Overlap with Site Boundary (if any): 0
TRANSPORTATION	
Bus Route	Distance: 132m
Bus Stop	Distance: 176m
	No. of Bus Stops within Site Boundary (if any): 0
Train Station	Distance: 5728m
	No. of Train Stations within Site Boundary (if any): 0
Public Right of Way (PROW)	Distance: 604m - North West of Syston

Notes:

\* Distances from sites to constraints have been calculated from a single point at the centre of each site boundary

\*\* % Overlaps and Point Counts have been generated using the full extent of the site boundary of each site

\*\*\* In cases where % Overlap is 0 this means the constraint is **adjacent** to the site. Sites with no overlaps will be left blank

Site Name Land on the east side of The Drift

Site Area (ha) 5.04



100 0 100 200 300 400 500 m
Distance: 2785m - South Kesteven District Council No 6
% Overlap with Site Boundary (if any):
Distance: The nearest internationally protected site is more than 15km away
% Overlap with Site Boundary (if any):
Distance:4519m - Allington Meadows
% Overlap with Site Boundary (if any):
Distance: 5398m - Little Ponton Quarry
% Overlap with Site Boundary (if any):
Distance: 4363m - Harlaxton No 4 (Hungerton) Quarry
% Overlap with Site Boundary (if any):
Distance: 1225m - Harlaxton Clays Wood
% Overlap with Site Boundary (if any):
Distance: The nearest LNR is more than 15km away
% Overlap with Site Boundary (if any):
Distance: 1225m - Harlaxton Clays Wood
% Overlap with Site Boundary (if any):
Distance: 918m - Deciduous woodland
% Overlap with Site Boundary (if any):
Distance: 1311m - Church Of All Saints
No. of Grade I Listed Buildings within Site Boundary (if any): 0
Distance: 2187m - Gateway And Screen Wall 1200 Metres North West Of Harlaxton Manor
No. of Grade II* Listed Buildings within Site Boundary (if any): 0
Distance: 551m - Barrowby Lodge And Adjoining Stable
No. of Grade II Listed Buildings within Site Boundary (if any): 0
Distance: 2608m - Harlaxton village cross

	% Overlap with Site Boundary (if any):
Conservation Area	Distance: 680m - Barrowby Conservation Area
O no radio i rada	% Overlap with Site Boundary (if any):
Registered Park and Garden	Distance: 1870m - Harlaxton Manor
registered Fank and Garden	% Overlap with Site Boundary (if any):
LANDSCAPE	70 Overlap with one boundary (ii arry).
Tree Preservation Order (TPO)	Distance: 678m - 355- Barrowby, 33 Low Road
Tree reservation order (11 0)	No. of TPO's within Site Boundary (if any): 0
	140. Of 11 OS Within Site Boundary (ii arry). O
Flood Zone 2	Distance: 1189
	% Overlap with Site Boundary (if any):
Flood Zone 3	Distance: 1190
	% Overlap with Site Boundary (if any):
LAND, SOIL, AND WATER RESOURCES	70 Crossep man Orio Dournaury (in arry).
Agricultural Land Classification – Grade I	% Overlap with Site Boundary (if any): 63% - Overlap with Grade 1 Agricultural Land
Agricultural Land Classification – Grade II	% Overlap with Site Boundary (if any): 37% - Overlap with Grade 2 Agricultural Land
Agricultural Land Classification – Grade III	% Overlap with Site Boundary (if any): No Overlap with Grade 3 Agricultural Land
Mineral Safeguarding Area	% Overlap with Site Boundary (if any):
Mineral Consultation Area	% Overlap with Site Boundary (if any):
ivili oral doriodilation / tod	70 evenup with one boundary (in arry).
River	Distance: 1162m
	% Overlap with Site Boundary (if any):
Source Protection Zone	% Overlap with Site Boundary (if any): No overlap with Source Protection Zones
COMMUNITY WELLBEING	
Employment Site	Distance: 2861m - SKLP323
	% Overlap with Site Boundary (if any):
Primary Service - Shop	Distance: 1006m
	No. of Shops within Site Boundary (if any): 0
Primary Service – Primary School	Distance: 1301m
	No. of Primary Schools within Site Boundary (if any): 0
Primary Service – Secondary School/College	Distance: 1732m
	No. of Secondary Schools/Colleges within Site Boundary (if any): 0
Primary Service – Surgery	Distance: 1594m
	No. of Surgeries within Site Boundary (if any): 0
Town Centre	Distance: 2781m - Grantham Town Centre
	% Overlap with Site Boundary (if any):
Open Space	Distance: 102m - Allotments
	% Overlap with Site Boundary (if any):
TRANSPORTATION	
Bus Route	Distance: 291m
Bus Stop	Distance: 305m
	No. of Bus Stops within Site Boundary (if any): 0
Train Station	Distance: 3019m
	No. of Train Stations within Site Boundary (if any): 0
Public Right of Way (PROW)	Distance: 77m - South of Barrowby

Notes:

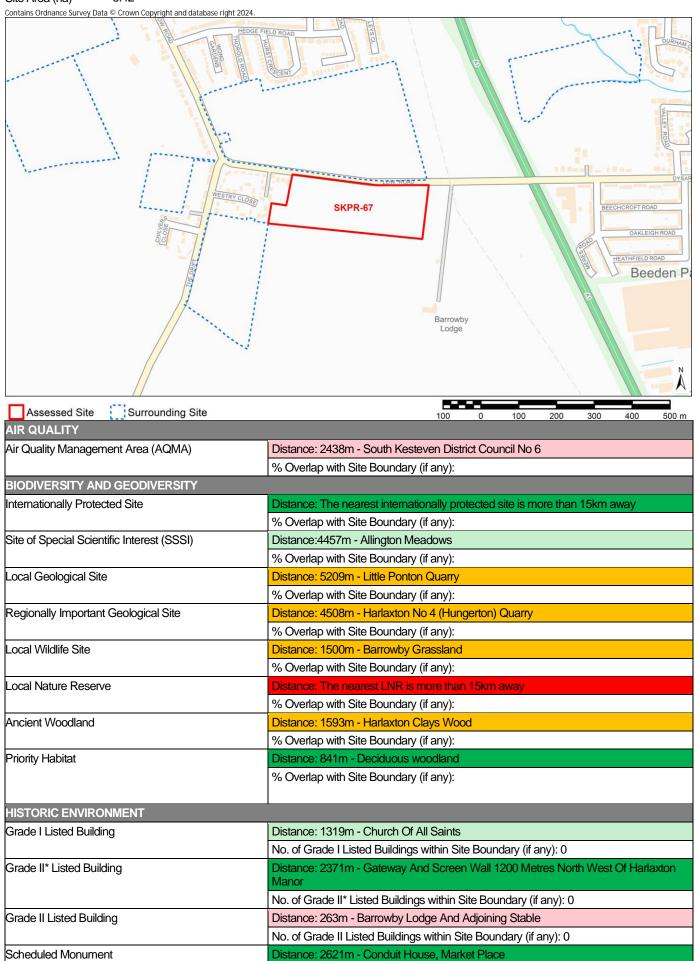
\* Distances from sites to constraints have been calculated from a single point at the centre of each site boundary

\*\* % Overlaps and Point Counts have been generated using the full extent of the site boundary of each site

<sup>\*\*\*</sup> In cases where % Overlap is 0 this means the constraint is **adjacent** to the site. Sites with no overlaps will be left blank

Site Name Land south of Low Road, Barrowby

Site Area (ha) 5.42



	% Overlap with Site Boundary (if any):
Conservation Area	Distance: 513m - Barrowby Conservation Area
	% Overlap with Site Boundary (if any):
Registered Park and Garden	Distance: 1929m - Harlaxton Manor
	% Overlap with Site Boundary (if any):
LANDSCAPE	70 Overlap with one boundary (if any).
Tree Preservation Order (TPO)	Distance: 631m - 355- Barrowby, 33 Low Road
Tree reservation order (11 0)	No. of TPO's within Site Boundary (if any): 0
	140. Of 11 O'S with in 1 Site Boundary (if any). O
Flood Zone 2	Distance: 816
1 1000 20110 2	% Overlap with Site Boundary (if any):
Flood Zone 3	Distance: 818
1-1000 Z011e 3	% Overlap with Site Boundary (if any):
LAND, SOIL, AND WATER RESOURCES	% Overlap with Site Boundary (if any).
Agricultural Land Classification – Grade I	0/ Overlan with Cita Powerday /if any /v No Overlan with Crede 1 Agricultural Land
<u> </u>	% Overlap with Site Boundary (if any): No Overlap with Grade 1 Agricultural Land
Agricultural Land Classification – Grade II	% Overlap with Site Boundary (if any): 100% - Overlap with Grade 2 Agricultural Land
Agricultural Land Classification – Grade III	% Overlap with Site Boundary (if any): No Overlap with Grade 3 Agricultural Land
Mineral Safeguarding Area	% Overlap with Site Boundary (if any):
Mineral Consultation Area	% Overlap with Site Boundary (if any):
River	Distance: 788m
	% Overlap with Site Boundary (if any):
Source Protection Zone	% Overlap with Site Boundary (if any): No overlap with Source Protection Zones
COMMUNITY WELLBEING	
Employment Site	Distance: 2757m - SKLP323
	% Overlap with Site Boundary (if any):
Primary Service - Shop	Distance: 1002m
	No. of Shops within Site Boundary (if any): 0
Primary Service – Primary School	Distance: 1223m
	No. of Primary Schools within Site Boundary (if any): 0
Primary Service – Secondary School/College	Distance: 1411m
	No. of Secondary Schools/Colleges within Site Boundary (if any): 0
Primary Service – Surgery	Distance: 1382m
	No. of Surgeries within Site Boundary (if any): 0
Town Centre	Distance: 2420m - Grantham Town Centre
	% Overlap with Site Boundary (if any):
Open Space	Distance: 352m
	% Overlap with Site Boundary (if any):
TRANSPORTATION	
Bus Route	Distance: 98m
Bus Stop	Distance: 369m
<u>'</u>	No. of Bus Stops within Site Boundary (if any): 0
Train Station	Distance: 2701m
	No. of Train Stations within Site Boundary (if any): 0
Public Right of Way (PROW)	Distance: 296m - South of Barrowby
· Solo ragino rray (1 100v)	Diddi. So. 20011 Court of Dallowby

Notes:

\* Distances from sites to constraints have been calculated from a single point at the centre of each site boundary

\*\* % Overlaps and Point Counts have been generated using the full extent of the site boundary of each site

<sup>\*\*\*</sup> In cases where % Overlap is 0 this means the constraint is **adjacent** to the site. Sites with no overlaps will be left blank

Site Name Land south of Casthorpe Road, Barrowby

Site Area (ha) 15.1

Site Area (ha) 15.1  Contains Ordnance Survey Data © Crown Copyright and database right 2024.	
horpe vert  Casthorpe Lodge  New Barn Farm	SKPR-70  REEDER PRODUCT  REEDE
	WESTRY CLOSE
Assessed Site Surrounding Site	100 0 100 200 300 400 500 m
Air Quality Management Area (AQMA)	Distance: 3212m - South Kesteven District Council No 6
	% Overlap with Site Boundary (if any):
BIODIVERSITY AND GEODIVERSITY	
Internationally Protected Site	Distance: The nearest internationally protected site is more than 15km away
Site of Special Scientific Interest (SSSI)	% Overlap with Site Boundary (if any):  Distance:3745m - Allington Meadows
S. S. Spooler Colorium Interest (COO)	% Overlap with Site Boundary (if any):
Local Geological Site	Distance: 6179m - Little Ponton Quarry
-	% Overlap with Site Boundary (if any):
Regionally Important Geological Site	Distance: 5112m - Harlaxton No 4 (Hungerton) Quarry
	% Overlap with Site Boundary (if any):
Local Wildlife Site	Distance: 596m - Barrowby Grassland
	% Overlap with Site Boundary (if any):
Local Nature Reserve	Distance: The nearest LNR is more than 15km away
	% Overlap with Site Boundary (if any):
Ancient Woodland	Distance: 1166m - Harlaxton Clays Wood
	% Overlap with Site Boundary (if any):
Priority Habitat	Distance: 554m - Deciduous woodland
	% Overlap with Site Boundary (if any):
HISTORIC ENVIRONMENT	
Grade I Listed Building	Distance: 553m - Church Of All Saints
- Loca Ballaling	No. of Grade I Listed Buildings within Site Boundary (if any): 0
Grade II* Listed Building	Distance: 2922m - Gateway And Screen Wall 1200 Metres North West Of Harlaxton Manor
	No. of Grade II* Listed Buildings within Site Boundary (if any): 0
Grade II Listed Building	Distance: 292m - The Cedars And Attached Boundary Wall And Pump
	No. of Grade II Listed Buildings within Site Boundary (if any): 0
Scheduled Monument	Distance: 3331m - Harlaxton village cross

	% Overlap with Site Boundary (if any):
Conservation Area	Distance: 235m - Barrowby Conservation Area
Conservation, red	% Overlap with Site Boundary (if any):
Registered Park and Garden	Distance: 2697m - Harlaxton Manor
r togictorou r aint and Gardon	% Overlap with Site Boundary (if any):
LANDSCAPE	in the same and th
Tree Preservation Order (TPO)	Distance: 127m - 123- Barrowby Casthorpe Road
,	No. of TPO's within Site Boundary (if any): 15
Flood Zone 2	Distance: 1603
	% Overlap with Site Boundary (if any):
Flood Zone 3	Distance: 1603
	% Overlap with Site Boundary (if any):
LAND, SOIL, AND WATER RESOURCES	
Agricultural Land Classification – Grade I	% Overlap with Site Boundary (if any): 83% - Overlap with Grade 1 Agricultural Land
Agricultural Land Classification – Grade II	% Overlap with Site Boundary (if any): No Overlap with Grade 2 Agricultural Land
Agricultural Land Classification – Grade III	% Overlap with Site Boundary (if any): 17% - Overlap with Grade 3 Agricultural Land
Mineral Safeguarding Area	% Overlap with Site Boundary (if any):
Mineral Consultation Area	% Overlap with Site Boundary (if any):
River	Distance: 1552m
	% Overlap with Site Boundary (if any):
Source Protection Zone	% Overlap with Site Boundary (if any): No overlap with Source Protection Zones
COMMUNITY WELLBEING	
Employment Site	Distance: 3690m - SKLP323
	% Overlap with Site Boundary (if any):
Primary Service - Shop	Distance: 362m
	No. of Shops within Site Boundary (if any): 0
Primary Service – Primary School	Distance: 563m
	No. of Primary Schools within Site Boundary (if any): 0
Primary Service – Secondary School/College	Distance: 2332m
	No. of Secondary Schools/Colleges within Site Boundary (if any): 0
Primary Service – Surgery	Distance: 2353m
	No. of Surgeries within Site Boundary (if any): 0
Town Centre	Distance: 3198m - Grantham Town Centre
	% Overlap with Site Boundary (if any):
Open Space	Distance: 131m - Barrowby Playing Fields
	% Overlap with Site Boundary (if any): 0
TRANSPORTATION	
Bus Route	Distance: 348m
Bus Stop	Distance: 448m
	No. of Bus Stops within Site Boundary (if any): 0
Train Station	Distance: 3605m
D. I. B. I. (M. (220))	No. of Train Stations within Site Boundary (if any): 0
Public Right of Way (PROW)	Distance: 172m - barrowby

Notes:

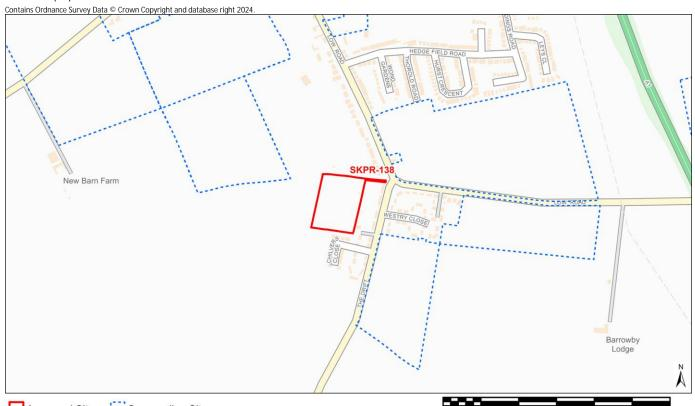
\* Distances from sites to constraints have been calculated from a single point at the centre of each site boundary

\*\* % Overlaps and Point Counts have been generated using the full extent of the site boundary of each site

<sup>\*\*\*</sup> In cases where % Overlap is 0 this means the constraint is **adjacent** to the site. Sites with no overlaps will be left blank

Site Name Land to the West of The Drift/North of Chilvers Close, Barrowby

Site Area (ha) 1.7



	Ä
Assessed Site Surrounding Site	100 0 100 200 300 400 500 m
AIR QUALITY	100 0 100 200 300 400 300 11
Air Quality Management Area (AQMA)	Distance: 2925m - South Kesteven District Council No 6
	% Overlap with Site Boundary (if any):
BIODIVERSITY AND GEODIVERSITY	
Internationally Protected Site	Distance: The nearest internationally protected site is more than 15km away
	% Overlap with Site Boundary (if any):
Site of Special Scientific Interest (SSSI)	Distance:4239m - Allington Meadows
	% Overlap with Site Boundary (if any):
Local Geological Site	Distance: 5661m - Little Ponton Quarry
	% Overlap with Site Boundary (if any):
Regionally Important Geological Site	Distance: 4629m - Harlaxton No 4 (Hungerton) Quarry
	% Overlap with Site Boundary (if any):
Local Wildlife Site	Distance: 1138m - Barrowby Grassland
	% Overlap with Site Boundary (if any):
Local Nature Reserve	Distance: The nearest LNR is more than 15km away
	% Overlap with Site Boundary (if any):
Ancient Woodland	Distance: 1167m - Harlaxton Clays Wood
	% Overlap with Site Boundary (if any):
Priority Habitat	Distance: 965m - Deciduous woodland
	% Overlap with Site Boundary (if any):
HISTORIC ENVIRONMENT	
Grade I Listed Building	Distance: 1026m - Church Of All Saints
	No. of Grade I Listed Buildings within Site Boundary (if any): 0
Grade II* Listed Building	Distance: 2445m - Gateway And Screen Wall 1200 Metres North West Of Harlaxton Manor
	No. of Grade II* Listed Buildings within Site Boundary (if any): 0
Grade II Listed Building	Distance: 495m - The Cedars And Attached Boundary Wall And Pump
	No. of Grade II Listed Buildings within Site Boundary (if any): 0
Scheduled Monument	Distance: 2863m - Harlaxton village cross

	% Overlap with Site Boundary (if any):
Conservation Area	Distance: 400m - Barrowby Conservation Area
	% Overlap with Site Boundary (if any):
Registered Park and Garden	Distance: 2160m - Harlaxton Manor
ixegistered i ark and Galden	% Overlap with Site Boundary (if any):
LANDSCAPE	70 Overlap with one boundary (if any).
Tree Preservation Order (TPO)	Distance: 425m - 355- Barrowby, 33 Low Road
Tree reservation order (11 0)	No. of TPO's within Site Boundary (if any): 0
	No. of 11 Os within Site Boundary (if arry). O
Flood Zone 2	Distance: 1271
1 1000 20110 2	% Overlap with Site Boundary (if any):
Flood Zone 3	Distance: 1272
1 1000 20110 0	% Overlap with Site Boundary (if any):
LAND, SOIL, AND WATER RESOURCES	70 Overlap with one bournary (if any).
Agricultural Land Classification – Grade I	% Overlap with Site Boundary (if any): 100% - Overlap with Grade 1 Agricultural Land
Agricultural Land Classification – Grade II	% Overlap with Site Boundary (if any): No Overlap with Grade 1 Agricultural Land
Agricultural Land Classification – Grade III	% Overlap with Site Boundary (if any): No Overlap with Grade 2 Agricultural Land
<u> </u>	
Mineral Safeguarding Area	% Overlap with Site Boundary (if any):
Mineral Consultation Area	% Overlap with Site Boundary (if any):
River	Distance: 1232m
	% Overlap with Site Boundary (if any):
Source Protection Zone	% Overlap with Site Boundary (if any): No overlap with Source Protection Zones
COMMUNITY WELLBEING	
Employment Site	Distance: 3146m - SKLP323
	% Overlap with Site Boundary (if any):
Primary Service - Shop	Distance: 729m
	No. of Shops within Site Boundary (if any): 0
Primary Service – Primary School	Distance: 1019m
	No. of Primary Schools within Site Boundary (if any): 0
Primary Service – Secondary School/College	Distance: 1907m
	No. of Secondary Schools/Colleges within Site Boundary (if any): 0
Primary Service – Surgery	Distance: 1842m
	No. of Surgeries within Site Boundary (if any): 0
Town Centre	Distance: 2891m - Grantham Town Centre
	% Overlap with Site Boundary (if any):
Open Space	Distance: 78m - Barrowby Playing Fields
	% Overlap with Site Boundary (if any):
TRANSPORTATION	
Bus Route	Distance: 164m
Bus Stop	Distance: 156m
<u>-</u>	No. of Bus Stops within Site Boundary (if any): 0
Train Station	Distance: 3197m
	No. of Train Stations within Site Boundary (if any): 0
Public Right of Way (PROW)	Distance: 71m - South of Barrowby
i abilo ragrit di vvay (i 110VV)	Distance. 7 mil- South of Barrowsy

Notes:

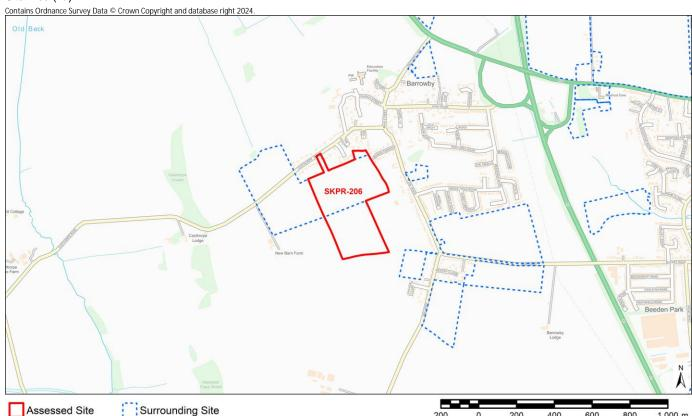
\* Distances from sites to constraints have been calculated from a single point at the centre of each site boundary

\*\* % Overlaps and Point Counts have been generated using the full extent of the site boundary of each site

<sup>\*\*\*</sup> In cases where % Overlap is 0 this means the constraint is **adjacent** to the site. Sites with no overlaps will be left blank

Site Name Land off Casthorpe Road

Site Area (ha) 8.44



Clays Wood	
Assessed Site Surrounding Site	200 0 200 400 600 800 1,000 m
AIR QUALITY	
Air Quality Management Area (AQMA)	Distance: 3202m - South Kesteven District Council No 6
	% Overlap with Site Boundary (if any):
BIODIVERSITY AND GEODIVERSITY	
Internationally Protected Site	Distance: The nearest internationally protected site is more than 15km away
	% Overlap with Site Boundary (if any):
Site of Special Scientific Interest (SSSI)	Distance:3855m - Allington Meadows
	% Overlap with Site Boundary (if any):
Local Geological Site	Distance: 6105m - Little Ponton Quarry
	% Overlap with Site Boundary (if any):
Regionally Important Geological Site	Distance: 5003m - Harlaxton No 4 (Hungerton) Quarry
	% Overlap with Site Boundary (if any):
Local Wildlife Site	Distance: 701m - Barrowby Grassland
	% Overlap with Site Boundary (if any):
Local Nature Reserve	Distance: The nearest LNR is more than 15km away
	% Overlap with Site Boundary (if any):
Ancient Woodland	Distance: 1095m - Harlaxton Clays Wood
	% Overlap with Site Boundary (if any):
Priority Habitat	Distance: 652m - Deciduous woodland
	% Overlap with Site Boundary (if any):
HISTORIC ENVIRONMENT	
Grade I Listed Building	Distance: 660m - Church Of All Saints
	No. of Grade I Listed Buildings within Site Boundary (if any): 0
Grade II* Listed Building	Distance: 2812m - Gateway And Screen Wall 1200 Metres North West Of Harlaxton Manor
	No. of Grade II* Listed Buildings within Site Boundary (if any): 0
Grade II Listed Building	Distance: 317m - The Cedars And Attached Boundary Wall And Pump
	No. of Grade II Listed Buildings within Site Boundary (if any): 0
Scheduled Monument	Distance: 3221m - Harlaxton village cross

	% Overlap with Site Boundary (if any):
Conservation Area	Distance: 261m - Barrowby Conservation Area
Consolvation, tod	% Overlap with Site Boundary (if any):
Registered Park and Garden	Distance: 2593m - Harlaxton Manor
i togistorea i antana caracii	% Overlap with Site Boundary (if any):
LANDSCAPE	70 Overlap with Oile Boundary (if arry).
Tree Preservation Order (TPO)	Distance: 219m - 123- Barrowby Casthorpe Road
Thee Treservation Order (11 O)	No. of TPO's within Site Boundary (if any): 15
	140. Of 11 O's Within Gite Boundary (ii arry). 15
Flood Zone 2	Distance: 1577
F100d 201 le 2	% Overlap with Site Boundary (if any):
Flood Zono 2	
Flood Zone 3	Distance: 1577
LAND COULAND WATER RECOURSES	% Overlap with Site Boundary (if any):
LAND, SOIL, AND WATER RESOURCES	O/ O and are with Oile Developer. (Many ) 000/ O and are with Oard at A Aming toward Land
Agricultural Land Classification – Grade I	% Overlap with Site Boundary (if any): 90% - Overlap with Grade 1 Agricultural Land
Agricultural Land Classification – Grade II	% Overlap with Site Boundary (if any): No Overlap with Grade 2 Agricultural Land
Agricultural Land Classification – Grade III	% Overlap with Site Boundary (if any): 10% - Overlap with Grade 3 Agricultural Land
Mineral Safeguarding Area	% Overlap with Site Boundary (if any):
Mineral Consultation Area	% Overlap with Site Boundary (if any):
River	Distance: 1527m
	% Overlap with Site Boundary (if any):
Source Protection Zone	% Overlap with Site Boundary (if any): No overlap with Source Protection Zones
COMMUNITY WELLBEING	
Employment Site	Distance: 3602m - SKLP323
	% Overlap with Site Boundary (if any):
Primary Service - Shop	Distance: 444m
	No. of Shops within Site Boundary (if any): 0
Primary Service – Primary School	Distance: 668m
	No. of Primary Schools within Site Boundary (if any): 0
Primary Service – Secondary School/College	Distance: 2285m
	No. of Secondary Schools/Colleges within Site Boundary (if any): 0
Primary Service – Surgery	Distance: 2281m
	No. of Surgeries within Site Boundary (if any): 0
Town Centre	Distance: 3182m - Grantham Town Centre
	% Overlap with Site Boundary (if any):
Open Space	Distance: 79m - Barrowby Playing Fields
	% Overlap with Site Boundary (if any): 0
TRANSPORTATION	
Bus Route	Distance: 366m
Bus Stop	Distance: 517m
·	No. of Bus Stops within Site Boundary (if any): 0
Train Station	Distance: 3565m
	No. of Train Stations within Site Boundary (if any): 0
Public Right of Way (PROW)	Distance: 209m - barrowby
Fublic Right of VVay (PROVV)	Distance, 209m - barrowby

Notes:

\* Distances from sites to constraints have been calculated from a single point at the centre of each site boundary

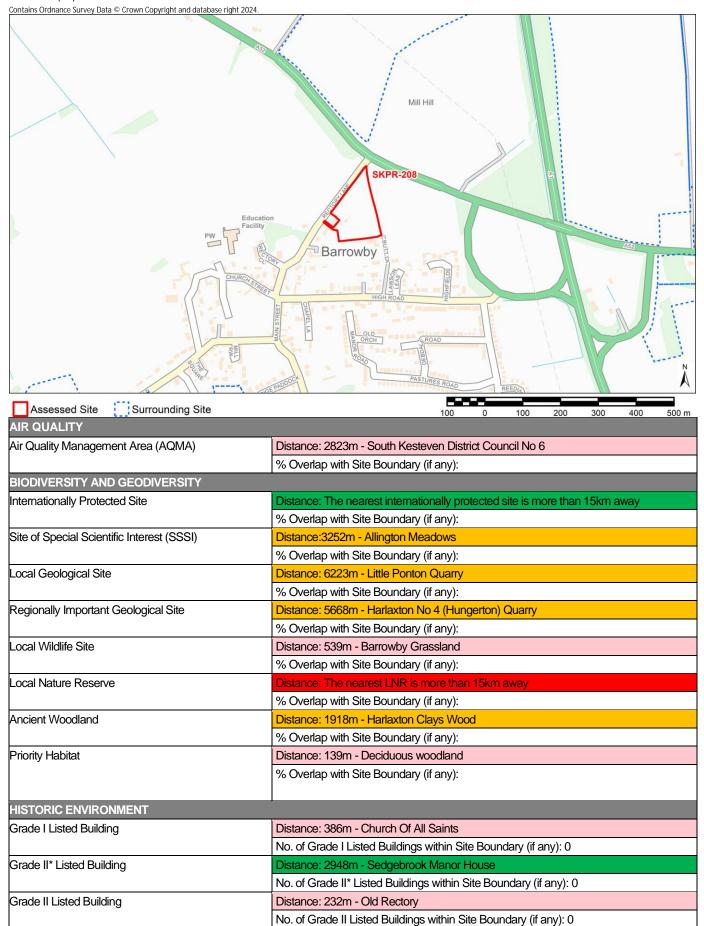
\*\* % Overlaps and Point Counts have been generated using the full extent of the site boundary of each site

<sup>\*\*\*</sup> In cases where % Overlap is 0 this means the constraint is **adjacent** to the site. Sites with no overlaps will be left blank

Site Name Land south-east of Rectory Lane, Barrowby

Site Area (ha) 1.5

Scheduled Monument



Distance: 3082m - Conduit House, Market Place

% Overlap with Site Boundary (if any):

Conservation Area	Distance: 128m - Barrowby Conservation Area
	% Overlap with Site Boundary (if any):
Registered Park and Garden	Distance: 3127m - Harlaxton Manor
	% Overlap with Site Boundary (if any):
LANDSCAPE	
Tree Preservation Order (TPO)	Distance: 348m - 330- Barrowby Primary School
, ,	No. of TPO's within Site Boundary (if any): 0
Flood Zone 2	Distance: 1424
	% Overlap with Site Boundary (if any):
Flood Zone 3	Distance: 1425
	% Overlap with Site Boundary (if any):
LAND, SOIL, AND WATER RESOURCES	
Agricultural Land Classification – Grade I	% Overlap with Site Boundary (if any): No Overlap with Grade 1 Agricultural Land
Agricultural Land Classification – Grade II	% Overlap with Site Boundary (if any): No Overlap with Grade 2 Agricultural Land
Agricultural Land Classification – Grade III	% Overlap with Site Boundary (if any): 100% - Overlap with Grade 3 Agricultural Land
Mineral Safeguarding Area	% Overlap with Site Boundary (if any):
Mineral Consultation Area	% Overlap with Site Boundary (if any):
River	Distance: 1373m
	% Overlap with Site Boundary (if any):
Source Protection Zone	% Overlap with Site Boundary (if any): No overlap with Source Protection Zones
COMMUNITY WELLBEING	
Employment Site	Distance: 3911m - SKLP323
	% Overlap with Site Boundary (if any):
Primary Service - Shop	Distance: 394m
	No. of Shops within Site Boundary (if any): 0
Primary Service – Primary School	Distance: 342m
	No. of Primary Schools within Site Boundary (if any): 0
Primary Service – Secondary School/College	No. of Primary Schools within Site Boundary (if any): 0  Distance: 2234m
Primary Service – Secondary School/College Primary Service – Surgery	Distance: 2234m
	Distance: 2234m  No. of Secondary Schools/Colleges within Site Boundary (if any): 0
	Distance: 2234m  No. of Secondary Schools/Colleges within Site Boundary (if any): 0  Distance: 2462m
Primary Service – Surgery	Distance: 2234m  No. of Secondary Schools/Colleges within Site Boundary (if any): 0  Distance: 2462m  No. of Surgeries within Site Boundary (if any): 0
Primary Service – Surgery	Distance: 2234m  No. of Secondary Schools/Colleges within Site Boundary (if any): 0  Distance: 2462m  No. of Surgeries within Site Boundary (if any): 0  Distance: 2838m - Grantham Town Centre
Primary Service – Surgery Town Centre	Distance: 2234m  No. of Secondary Schools/Colleges within Site Boundary (if any): 0  Distance: 2462m  No. of Surgeries within Site Boundary (if any): 0  Distance: 2838m - Grantham Town Centre  % Overlap with Site Boundary (if any):
Primary Service – Surgery Town Centre	Distance: 2234m  No. of Secondary Schools/Colleges within Site Boundary (if any): 0  Distance: 2462m  No. of Surgeries within Site Boundary (if any): 0  Distance: 2838m - Grantham Town Centre  % Overlap with Site Boundary (if any):  Distance: 206m - Outside Village Hall  % Overlap with Site Boundary (if any):
Primary Service – Surgery  Town Centre  Open Space	Distance: 2234m  No. of Secondary Schools/Colleges within Site Boundary (if any): 0  Distance: 2462m  No. of Surgeries within Site Boundary (if any): 0  Distance: 2838m - Grantham Town Centre  % Overlap with Site Boundary (if any):  Distance: 206m - Outside Village Hall
Primary Service – Surgery  Town Centre  Open Space  TRANSPORTATION	Distance: 2234m  No. of Secondary Schools/Colleges within Site Boundary (if any): 0  Distance: 2462m  No. of Surgeries within Site Boundary (if any): 0  Distance: 2838m - Grantham Town Centre  % Overlap with Site Boundary (if any):  Distance: 206m - Outside Village Hall  % Overlap with Site Boundary (if any):
Primary Service – Surgery  Town Centre  Open Space  TRANSPORTATION  Bus Route	Distance: 2234m  No. of Secondary Schools/Colleges within Site Boundary (if any): 0  Distance: 2462m  No. of Surgeries within Site Boundary (if any): 0  Distance: 2838m - Grantham Town Centre  % Overlap with Site Boundary (if any):  Distance: 206m - Outside Village Hall  % Overlap with Site Boundary (if any):  Distance: 27m  Distance: 234m  No. of Bus Stops within Site Boundary (if any): 0
Primary Service – Surgery  Town Centre  Open Space  TRANSPORTATION  Bus Route	Distance: 2234m  No. of Secondary Schools/Colleges within Site Boundary (if any): 0  Distance: 2462m  No. of Surgeries within Site Boundary (if any): 0  Distance: 2838m - Grantham Town Centre  % Overlap with Site Boundary (if any):  Distance: 206m - Outside Village Hall  % Overlap with Site Boundary (if any):  Distance: 27m  Distance: 234m
Primary Service – Surgery  Town Centre  Open Space  TRANSPORTATION  Bus Route  Bus Stop	Distance: 2234m  No. of Secondary Schools/Colleges within Site Boundary (if any): 0  Distance: 2462m  No. of Surgeries within Site Boundary (if any): 0  Distance: 2838m - Grantham Town Centre  % Overlap with Site Boundary (if any):  Distance: 206m - Outside Village Hall  % Overlap with Site Boundary (if any):  Distance: 27m  Distance: 234m  No. of Bus Stops within Site Boundary (if any): 0

Notes:

\* Distances from sites to constraints have been calculated from a single point at the centre of each site boundary

\*\* % Overlaps and Point Counts have been generated using the full extent of the site boundary of each site

\*\*\* In cases where % Overlap is 0 this means the constraint is **adjacent** to the site. Sites with no overlaps will be left blank

Site Name Land east of Low Road, Barrowby

Site Area (ha) 0.64

Site Area (ha) 0.64	
Contains Ordnance Survey Data © Crown Copyright and database right 2024.	Powership 5
CHURCH BOTH FORM	Barrowby  HIGH ROAD  PASTUREE ROAD  REED  REED
New Barn Farm	N
i v	LOWHOLD
Assessed Site Surrounding Site	100 0 100 200 300 400 500 m
Air Quality Management Area (AQMA)	Distance: 2836m - South Kesteven District Council No 6
	% Overlap with Site Boundary (if any):
BIODIVERSITY AND GEODIVERSITY	
Internationally Protected Site	Distance: The nearest internationally protected site is more than 15km away
	% Overlap with Site Boundary (if any):
Site of Special Scientific Interest (SSSI)	Distance:3787m - Allington Meadows
	% Overlap with Site Boundary (if any):
Local Geological Site	Distance: 5900m - Little Ponton Quarry
	% Overlap with Site Boundary (if any):
Regionally Important Geological Site	Distance: 5099m - Harlaxton No 4 (Hungerton) Quarry
LANGUEZ ON	% Overlap with Site Boundary (if any):
Local Wildlife Site	Distance: 783m - Barrowby Grassland
Local Natura Paganya	% Overlap with Site Boundary (if any):
Local Nature Reserve	Distance: The nearest LNR is more than 15km away
Ancient Woodland	% Overlap with Site Boundary (if any):
Principi it vvoodialid	Distance: 1461m - Harlaxton Clays Wood  % Overlap with Site Boundary (if any):
Priority Habitat	Distance: 498m - Deciduous woodland
, nony i rabitat	% Overlap with Site Boundary (if any):
HISTORIC ENVIRONMENT	
Grade I Listed Building	Distance: 603m - Church Of All Saints
	No. of Grade I Listed Buildings within Site Boundary (if any): 0
Grade II* Listed Building	Distance: 2920m - Gateway And Screen Wall 1200 Metres North West Of Harlaxton Manor
	No. of Grade II* Listed Buildings within Site Boundary (if any): 0
Grade II Listed Building	Distance: 90m - The Cedars And Attached Boundary Wall And Pump
	No. of Grade II Listed Buildings within Site Boundary (if any): 0
Scheduled Monument	Distance: 3046m - Conduit House, Market Place

	% Overlap with Site Boundary (if any):
Conservation Area	Distance: 0m - Barrowby Conservation Area
	% Overlap with Site Boundary (if any): 100
Registered Park and Garden	Distance: 2590m - Harlaxton Manor
	% Overlap with Site Boundary (if any):
LANDSCAPE	
Tree Preservation Order (TPO)	Distance: 40m - 355- Barrowby, 33 Low Road
,	No. of TPO's within Site Boundary (if any): 0
Flood Zone 2	Distance: 1240
	% Overlap with Site Boundary (if any):
Flood Zone 3	Distance: 1240
	% Overlap with Site Boundary (if any):
LAND, SOIL, AND WATER RESOURCES	
Agricultural Land Classification – Grade I	% Overlap with Site Boundary (if any): 76% - Overlap with Grade 1 Agricultural Land
Agricultural Land Classification – Grade II	% Overlap with Site Boundary (if any): No Overlap with Grade 2 Agricultural Land
Agricultural Land Classification – Grade III	% Overlap with Site Boundary (if any): 24% - Overlap with Grade 3 Agricultural Land
Mineral Safeguarding Area	% Overlap with Site Boundary (if any):
Mineral Consultation Area	% Overlap with Site Boundary (if any):
River	Distance: 1189m
	% Overlap with Site Boundary (if any):
Source Protection Zone	% Overlap with Site Boundary (if any): No overlap with Source Protection Zones
COMMUNITY WELLBEING	
Employment Site	Distance: 3475m - SKLP323
	% Overlap with Site Boundary (if any):
Primary Service - Shop	Distance: 286m
	No. of Shops within Site Boundary (if any): 0
Primary Service – Primary School	Distance: 584m
	No. of Primary Schools within Site Boundary (if any): 0
	rior or riminary correcte mains and Dearmany (in arry).
Primary Service – Secondary School/College	Distance: 1994m
Primary Service – Secondary School/College	
Primary Service – Secondary School/College Primary Service – Surgery	Distance: 1994m
	Distance: 1994m  No. of Secondary Schools/Colleges within Site Boundary (if any): 0
	Distance: 1994m  No. of Secondary Schools/Colleges within Site Boundary (if any): 0  Distance: 2081m
Primary Service – Surgery	Distance: 1994m  No. of Secondary Schools/Colleges within Site Boundary (if any): 0  Distance: 2081m  No. of Surgeries within Site Boundary (if any): 0
Primary Service – Surgery	Distance: 1994m  No. of Secondary Schools/Colleges within Site Boundary (if any): 0  Distance: 2081m  No. of Surgeries within Site Boundary (if any): 0  Distance: 2823m - Grantham Town Centre
Primary Service – Surgery Town Centre	Distance: 1994m  No. of Secondary Schools/Colleges within Site Boundary (if any): 0  Distance: 2081m  No. of Surgeries within Site Boundary (if any): 0  Distance: 2823m - Grantham Town Centre  % Overlap with Site Boundary (if any):
Primary Service – Surgery Town Centre	Distance: 1994m  No. of Secondary Schools/Colleges within Site Boundary (if any): 0  Distance: 2081m  No. of Surgeries within Site Boundary (if any): 0  Distance: 2823m - Grantham Town Centre  % Overlap with Site Boundary (if any):  Distance: 128m - Barrowby Playing Fields
Primary Service – Surgery  Town Centre  Open Space	Distance: 1994m  No. of Secondary Schools/Colleges within Site Boundary (if any): 0  Distance: 2081m  No. of Surgeries within Site Boundary (if any): 0  Distance: 2823m - Grantham Town Centre  % Overlap with Site Boundary (if any):  Distance: 128m - Barrowby Playing Fields
Primary Service – Surgery  Town Centre  Open Space  TRANSPORTATION	Distance: 1994m  No. of Secondary Schools/Colleges within Site Boundary (if any): 0  Distance: 2081m  No. of Surgeries within Site Boundary (if any): 0  Distance: 2823m - Grantham Town Centre  % Overlap with Site Boundary (if any):  Distance: 128m - Barrowby Playing Fields  % Overlap with Site Boundary (if any):
Primary Service – Surgery  Town Centre  Open Space  TRANSPORTATION  Bus Route	Distance: 1994m  No. of Secondary Schools/Colleges within Site Boundary (if any): 0  Distance: 2081m  No. of Surgeries within Site Boundary (if any): 0  Distance: 2823m - Grantham Town Centre  % Overlap with Site Boundary (if any):  Distance: 128m - Barrowby Playing Fields  % Overlap with Site Boundary (if any):  Distance: 22m
Primary Service – Surgery  Town Centre  Open Space  TRANSPORTATION  Bus Route	Distance: 1994m  No. of Secondary Schools/Colleges within Site Boundary (if any): 0  Distance: 2081m  No. of Surgeries within Site Boundary (if any): 0  Distance: 2823m - Grantham Town Centre  % Overlap with Site Boundary (if any):  Distance: 128m - Barrowby Playing Fields  % Overlap with Site Boundary (if any):  Distance: 22m  Distance: 182m
Primary Service – Surgery  Town Centre  Open Space  TRANSPORTATION  Bus Route  Bus Stop	Distance: 1994m  No. of Secondary Schools/Colleges within Site Boundary (if any): 0  Distance: 2081m  No. of Surgeries within Site Boundary (if any): 0  Distance: 2823m - Grantham Town Centre  % Overlap with Site Boundary (if any):  Distance: 128m - Barrowby Playing Fields  % Overlap with Site Boundary (if any):  Distance: 22m  Distance: 182m  No. of Bus Stops within Site Boundary (if any): 0

Notes:

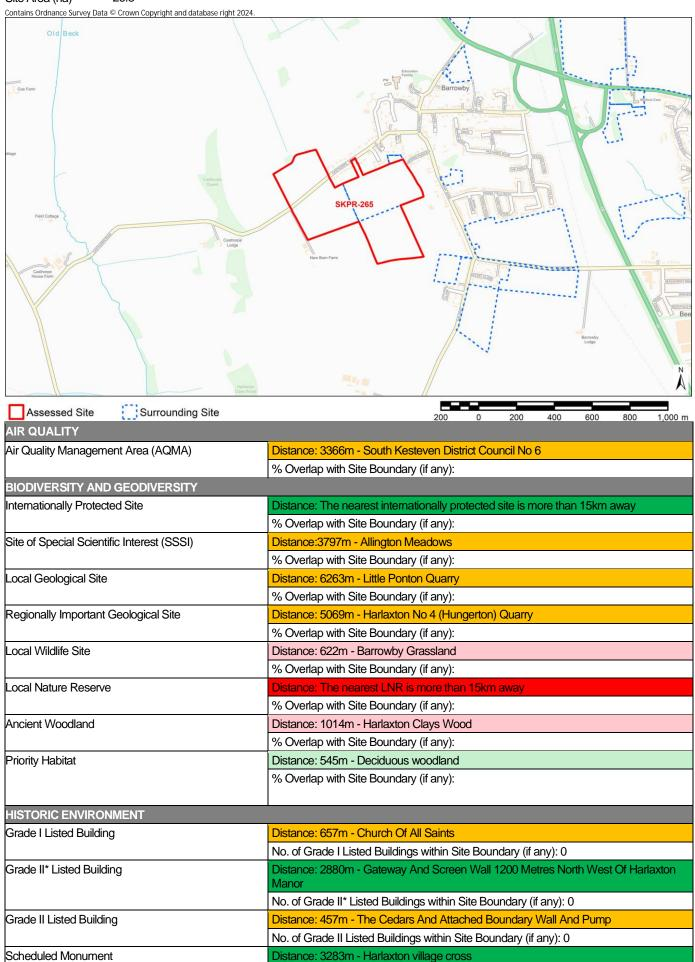
\* Distances from sites to constraints have been calculated from a single point at the centre of each site boundary

\*\* % Overlaps and Point Counts have been generated using the full extent of the site boundary of each site

<sup>\*\*\*</sup> In cases where % Overlap is 0 this means the constraint is **adjacent** to the site. Sites with no overlaps will be left blank

Site Name Land North/South of Casthorpe Road, Barrowby

Site Area (ha) 26.3



	% Overlap with Site Boundary (if any):
Conservation Area	Distance: 389m - Barrowby Conservation Area
or norvalion, and	% Overlap with Site Boundary (if any):
Registered Park and Garden	Distance: 2703m - Harlaxton Manor
	% Overlap with Site Boundary (if any):
LANDSCAPE	
Tree Preservation Order (TPO)	Distance: 124m - 123- Barrowby Casthorpe Road
, ,	No. of TPO's within Site Boundary (if any): 15
Flood Zone 2	Distance: 1746
	% Overlap with Site Boundary (if any):
Flood Zone 3	Distance: 1746
	% Overlap with Site Boundary (if any):
LAND, SOIL, AND WATER RESOURCES	
Agricultural Land Classification – Grade I	% Overlap with Site Boundary (if any): 94% - Overlap with Grade 1 Agricultural Land
Agricultural Land Classification – Grade II	% Overlap with Site Boundary (if any): No Overlap with Grade 2 Agricultural Land
Agricultural Land Classification – Grade III	% Overlap with Site Boundary (if any): 6% - Overlap with Grade 3 Agricultural Land
Mineral Safeguarding Area	% Overlap with Site Boundary (if any):
Mineral Consultation Area	% Overlap with Site Boundary (if any):
River	Distance: 1634m
	% Overlap with Site Boundary (if any):
Source Protection Zone	% Overlap with Site Boundary (if any): No overlap with Source Protection Zones
COMMUNITY WELLBEING	
Employment Site	Distance: 3744m - SKLP323
	% Overlap with Site Boundary (if any):
Primary Service - Shop	Distance: 519m
	No. of Shops within Site Boundary (if any): 0
Primary Service – Primary School	Distance: 676m
	No. of Primary Schools within Site Boundary (if any): 0
Primary Service – Secondary School/College	Distance: 2455m
	No. of Secondary Schools/Colleges within Site Boundary (if any): 0
Primary Service – Surgery	Distance: 2440m
	No. of Surgeries within Site Boundary (if any): 0
Town Centre	Distance: 3348m - Grantham Town Centre
	% Overlap with Site Boundary (if any):
Open Space	Distance: 245m - Barrowby Playing Fields
	% Overlap with Site Boundary (if any): 0
TRANSPORTATION	
Bus Route	Distance: 514m
Bus Stop	Distance: 594m
	No. of Bus Stops within Site Boundary (if any): 0
Train Station	Distance: 3735m
	No. of Train Stations within Site Boundary (if any): 0
Public Right of Way (PROW)	Distance: 333m - South of Barrowby

Notes:

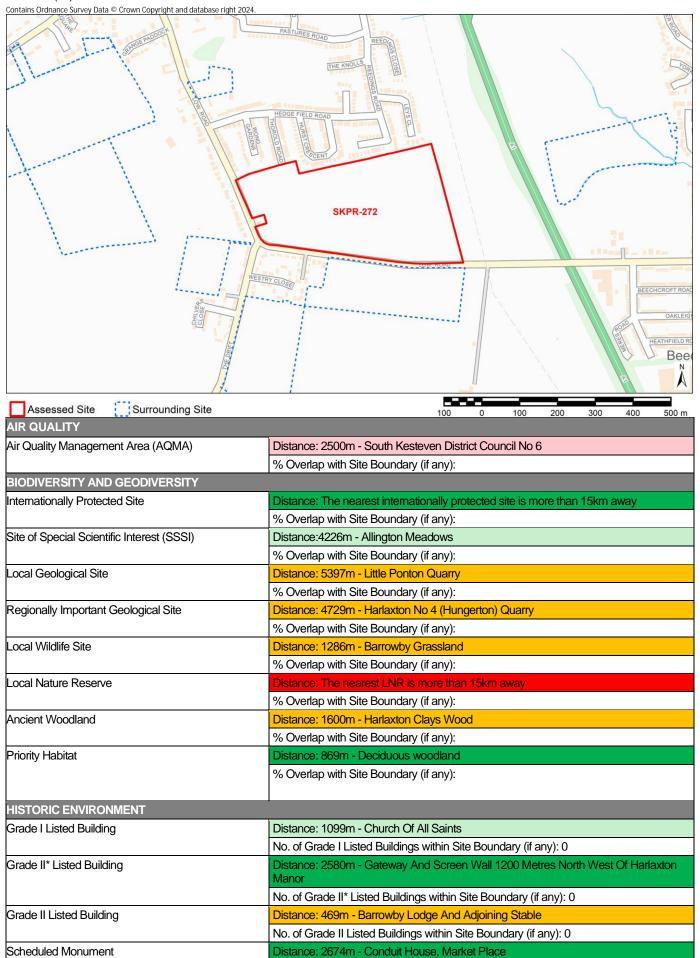
\* Distances from sites to constraints have been calculated from a single point at the centre of each site boundary

\*\* % Overlaps and Point Counts have been generated using the full extent of the site boundary of each site

<sup>\*\*\*</sup> In cases where % Overlap is 0 this means the constraint is **adjacent** to the site. Sites with no overlaps will be left blank

Site Name Low Road, Barrowby

Site Area (ha) 13



I	% Overlap with Site Boundary (if any):
Conservation Area Registered Park and Garden	Distance: 284m - Barrowby Conservation Area
	% Overlap with Site Boundary (if any):
	Distance: 2158m - Harlaxton Manor
	% Overlap with Site Boundary (if any):
LANDSCAPE	78 Overlap with site boundary (if any).
	Distance: 412m - 355- Barrowby, 33 Low Road
Tree Preservation Order (TPO)	No. of TPO's within Site Boundary (if any): 0
	140. Of TPO's within Site Boundary (if any). O
Flood Zone 2	Distance: 845
	% Overlap with Site Boundary (if any):
Flood Zone 3	Distance: 845
LAND COULAND WATER RESOLUCES	% Overlap with Site Boundary (if any):
LAND, SOIL, AND WATER RESOURCES	0/ O redon with City Developer (if any ) 200/ O redon with Oredo A Agricultural Land
Agricultural Land Classification – Grade I	% Overlap with Site Boundary (if any): 28% - Overlap with Grade 1 Agricultural Land
Agricultural Land Classification – Grade II	% Overlap with Site Boundary (if any): 68% - Overlap with Grade 2 Agricultural Land
Agricultural Land Classification – Grade III	% Overlap with Site Boundary (if any): 4% - Overlap with Grade 3 Agricultural Land
Mineral Safeguarding Area	% Overlap with Site Boundary (if any):
Mineral Consultation Area	% Overlap with Site Boundary (if any):
River	Distance: 802m
	% Overlap with Site Boundary (if any):
Source Protection Zone	% Overlap with Site Boundary (if any): No overlap with Source Protection Zones
COMMUNITY WELLBEING	
Employment Site	Distance: 2976m - SKLP323
	% Overlap with Site Boundary (if any):
Primary Service - Shop	Distance: 785m
	No. of Shops within Site Boundary (if any): 0
Primary Service – Primary School	Distance: 1076m
	No. of Primary Schools within Site Boundary (if any): 0
Primary Service – Secondary School/College	Distance: 1531m
	No. of Secondary Schools/Colleges within Site Boundary (if any): 0
Primary Service – Surgery	Distance: 1576m
	No. of Surgeries within Site Boundary (if any): 0
Town Centre	Distance: 2465m - Grantham Town Centre
	% Overlap with Site Boundary (if any):
Open Space	Distance: 123m
	% Overlap with Site Boundary (if any):
TRANSPORTATION	
Bus Route	Distance: 114m
Bus Stop	Distance: 279m
'	No. of Bus Stops within Site Boundary (if any): 0
Train Station	Distance: 2811m
	No. of Train Stations within Site Boundary (if any): 0
Public Right of Way (PROW)	Distance: 298m - South of Barrowby
· Solo ragino rray (1 100 rr)	Diddi. So. 20011 Court of Dallowby

Notes:

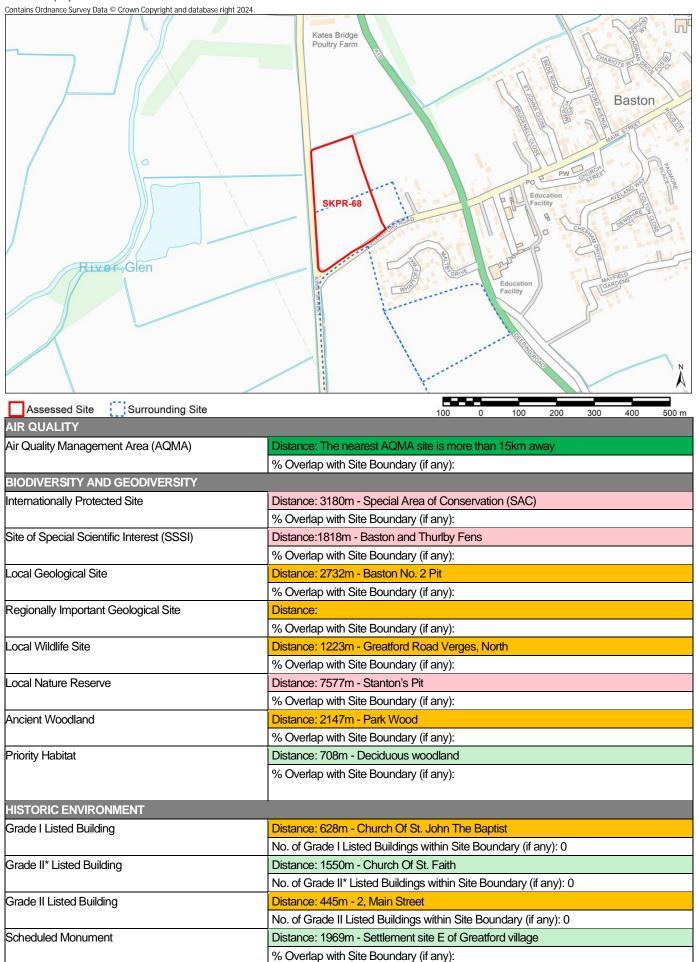
\* Distances from sites to constraints have been calculated from a single point at the centre of each site boundary

\*\* % Overlaps and Point Counts have been generated using the full extent of the site boundary of each site

<sup>\*\*\*</sup> In cases where % Overlap is 0 this means the constraint is **adjacent** to the site. Sites with no overlaps will be left blank

Site Name Greatford Road, Baston

Site Area (ha) 4.23



Conservation Area	Distance: 1835m - Langtoft Conservation Area
CONSCIVATION AIGA	% Overlap with Site Boundary (if any):
Registered Park and Garden	Distance: 2895m - Greatford Hall
	% Overlap with Site Boundary (if any):
LANDSCAPE	70 evenup manente beamaan (many).
Tree Preservation Order (TPO)	Distance: 759m - 23-Thurlby(Kate's Bridge)
	No. of TPO's within Site Boundary (if any): 0
Flood Zone 2	Distance: 31
	% Overlap with Site Boundary (if any): 16
Flood Zone 3	Distance: 52
	% Overlap with Site Boundary (if any): 12
LAND, SOIL, AND WATER RESOURCES	
Agricultural Land Classification – Grade I	% Overlap with Site Boundary (if any): No Overlap with Grade 1 Agricultural Land
Agricultural Land Classification – Grade II	% Overlap with Site Boundary (if any): 100% - Overlap with Grade 2 Agricultural Land
Agricultural Land Classification – Grade III	% Overlap with Site Boundary (if any): No Overlap with Grade 3 Agricultural Land
Mineral Safeguarding Area	% Overlap with Site Boundary (if any): Sand and Gravel Minerals Safeguarding Area (100% Overlap)
Mineral Consultation Area	% Overlap with Site Boundary (if any):
River	Distance: 70m
	% Overlap with Site Boundary (if any): 2
Source Protection Zone	% Overlap with Site Boundary (if any): No overlap with Source Protection Zones
COMMUNITY WELLBEING	
COMMUNITY WELLBEING Employment Site	Distance: 3659m - SKLP281
	Distance: 3659m - SKLP281 % Overlap with Site Boundary (if any):
Employment Site	% Overlap with Site Boundary (if any):
Employment Site	% Overlap with Site Boundary (if any):  Distance: 527m
Employment Site Primary Service - Shop	% Overlap with Site Boundary (if any):  Distance: 527m  No. of Shops within Site Boundary (if any): 0  Distance: 998m  No. of Primary Schools within Site Boundary (if any): 0
Employment Site Primary Service - Shop	% Overlap with Site Boundary (if any):  Distance: 527m  No. of Shops within Site Boundary (if any): 0  Distance: 998m
Employment Site  Primary Service - Shop  Primary Service – Primary School	% Overlap with Site Boundary (if any):  Distance: 527m  No. of Shops within Site Boundary (if any): 0  Distance: 998m  No. of Primary Schools within Site Boundary (if any): 0
Employment Site  Primary Service - Shop  Primary Service – Primary School	% Overlap with Site Boundary (if any):  Distance: 527m  No. of Shops within Site Boundary (if any): 0  Distance: 998m  No. of Primary Schools within Site Boundary (if any): 0  Distance: 5800m
Employment Site  Primary Service - Shop  Primary Service - Primary School  Primary Service - Secondary School/College	% Overlap with Site Boundary (if any):  Distance: 527m  No. of Shops within Site Boundary (if any): 0  Distance: 998m  No. of Primary Schools within Site Boundary (if any): 0  Distance: 5800m  No. of Secondary Schools/Colleges within Site Boundary (if any): 0
Employment Site  Primary Service - Shop  Primary Service - Primary School  Primary Service - Secondary School/College	% Overlap with Site Boundary (if any):  Distance: 527m  No. of Shops within Site Boundary (if any): 0  Distance: 998m  No. of Primary Schools within Site Boundary (if any): 0  Distance: 5800m  No. of Secondary Schools/Colleges within Site Boundary (if any): 0  Distance: 4363m  No. of Surgeries within Site Boundary (if any): 0  Distance: 4965m - Deepings Town Centre
Employment Site  Primary Service - Shop  Primary Service - Primary School  Primary Service - Secondary School/College  Primary Service - Surgery	% Overlap with Site Boundary (if any):  Distance: 527m  No. of Shops within Site Boundary (if any): 0  Distance: 998m  No. of Primary Schools within Site Boundary (if any): 0  Distance: 5800m  No. of Secondary Schools/Colleges within Site Boundary (if any): 0  Distance: 4363m  No. of Surgeries within Site Boundary (if any): 0  Distance: 4965m - Deepings Town Centre  % Overlap with Site Boundary (if any):
Employment Site  Primary Service - Shop  Primary Service - Primary School  Primary Service - Secondary School/College  Primary Service - Surgery	% Overlap with Site Boundary (if any):  Distance: 527m  No. of Shops within Site Boundary (if any): 0  Distance: 998m  No. of Primary Schools within Site Boundary (if any): 0  Distance: 5800m  No. of Secondary Schools/Colleges within Site Boundary (if any): 0  Distance: 4363m  No. of Surgeries within Site Boundary (if any): 0  Distance: 4965m - Deepings Town Centre
Employment Site  Primary Service - Shop  Primary Service - Primary School  Primary Service - Secondary School/College  Primary Service - Surgery  Town Centre  Open Space	% Overlap with Site Boundary (if any):  Distance: 527m  No. of Shops within Site Boundary (if any): 0  Distance: 998m  No. of Primary Schools within Site Boundary (if any): 0  Distance: 5800m  No. of Secondary Schools/Colleges within Site Boundary (if any): 0  Distance: 4363m  No. of Surgeries within Site Boundary (if any): 0  Distance: 4965m - Deepings Town Centre  % Overlap with Site Boundary (if any):
Employment Site  Primary Service - Shop  Primary Service - Primary School  Primary Service - Secondary School/College  Primary Service - Surgery  Town Centre  Open Space  TRANSPORTATION	% Overlap with Site Boundary (if any):  Distance: 527m  No. of Shops within Site Boundary (if any): 0  Distance: 998m  No. of Primary Schools within Site Boundary (if any): 0  Distance: 5800m  No. of Secondary Schools/Colleges within Site Boundary (if any): 0  Distance: 4363m  No. of Surgeries within Site Boundary (if any): 0  Distance: 4965m - Deepings Town Centre  % Overlap with Site Boundary (if any):  Distance: 325m - Baston Recreation Ground  % Overlap with Site Boundary (if any):
Employment Site  Primary Service - Shop  Primary Service - Primary School  Primary Service - Secondary School/College  Primary Service - Surgery  Town Centre  Open Space  TRANSPORTATION  Bus Route	% Overlap with Site Boundary (if any):  Distance: 527m  No. of Shops within Site Boundary (if any): 0  Distance: 998m  No. of Primary Schools within Site Boundary (if any): 0  Distance: 5800m  No. of Secondary Schools/Colleges within Site Boundary (if any): 0  Distance: 4363m  No. of Surgeries within Site Boundary (if any): 0  Distance: 4965m - Deepings Town Centre  % Overlap with Site Boundary (if any):  Distance: 325m - Baston Recreation Ground % Overlap with Site Boundary (if any):
Employment Site  Primary Service - Shop  Primary Service - Primary School  Primary Service - Secondary School/College  Primary Service - Surgery  Town Centre  Open Space  TRANSPORTATION	% Overlap with Site Boundary (if any):  Distance: 527m  No. of Shops within Site Boundary (if any): 0  Distance: 998m  No. of Primary Schools within Site Boundary (if any): 0  Distance: 5800m  No. of Secondary Schools/Colleges within Site Boundary (if any): 0  Distance: 4363m  No. of Surgeries within Site Boundary (if any): 0  Distance: 4965m - Deepings Town Centre  % Overlap with Site Boundary (if any):  Distance: 325m - Baston Recreation Ground  % Overlap with Site Boundary (if any):  Distance: 251m  Distance: 306m
Employment Site  Primary Service - Shop  Primary Service - Primary School  Primary Service - Secondary School/College  Primary Service - Surgery  Town Centre  Open Space  TRANSPORTATION  Bus Route  Bus Stop	% Overlap with Site Boundary (if any):  Distance: 527m  No. of Shops within Site Boundary (if any): 0  Distance: 998m  No. of Primary Schools within Site Boundary (if any): 0  Distance: 5800m  No. of Secondary Schools/Colleges within Site Boundary (if any): 0  Distance: 4363m  No. of Surgeries within Site Boundary (if any): 0  Distance: 4965m - Deepings Town Centre  % Overlap with Site Boundary (if any):  Distance: 325m - Baston Recreation Ground  % Overlap with Site Boundary (if any):  Distance: 251m  Distance: 306m  No. of Bus Stops within Site Boundary (if any): 0
Employment Site  Primary Service - Shop  Primary Service - Primary School  Primary Service - Secondary School/College  Primary Service - Surgery  Town Centre  Open Space  TRANSPORTATION  Bus Route	% Overlap with Site Boundary (if any):  Distance: 527m  No. of Shops within Site Boundary (if any): 0  Distance: 998m  No. of Primary Schools within Site Boundary (if any): 0  Distance: 5800m  No. of Secondary Schools/Colleges within Site Boundary (if any): 0  Distance: 4363m  No. of Surgeries within Site Boundary (if any): 0  Distance: 4965m - Deepings Town Centre  % Overlap with Site Boundary (if any):  Distance: 325m - Baston Recreation Ground  % Overlap with Site Boundary (if any):  Distance: 251m  Distance: 306m  No. of Bus Stops within Site Boundary (if any): 0  Distance: 10669m
Employment Site  Primary Service - Shop  Primary Service - Primary School  Primary Service - Secondary School/College  Primary Service - Surgery  Town Centre  Open Space  TRANSPORTATION  Bus Route  Bus Stop	% Overlap with Site Boundary (if any):  Distance: 527m  No. of Shops within Site Boundary (if any): 0  Distance: 998m  No. of Primary Schools within Site Boundary (if any): 0  Distance: 5800m  No. of Secondary Schools/Colleges within Site Boundary (if any): 0  Distance: 4363m  No. of Surgeries within Site Boundary (if any): 0  Distance: 4965m - Deepings Town Centre  % Overlap with Site Boundary (if any):  Distance: 325m - Baston Recreation Ground  % Overlap with Site Boundary (if any):  Distance: 251m  Distance: 306m  No. of Bus Stops within Site Boundary (if any): 0

Notes:

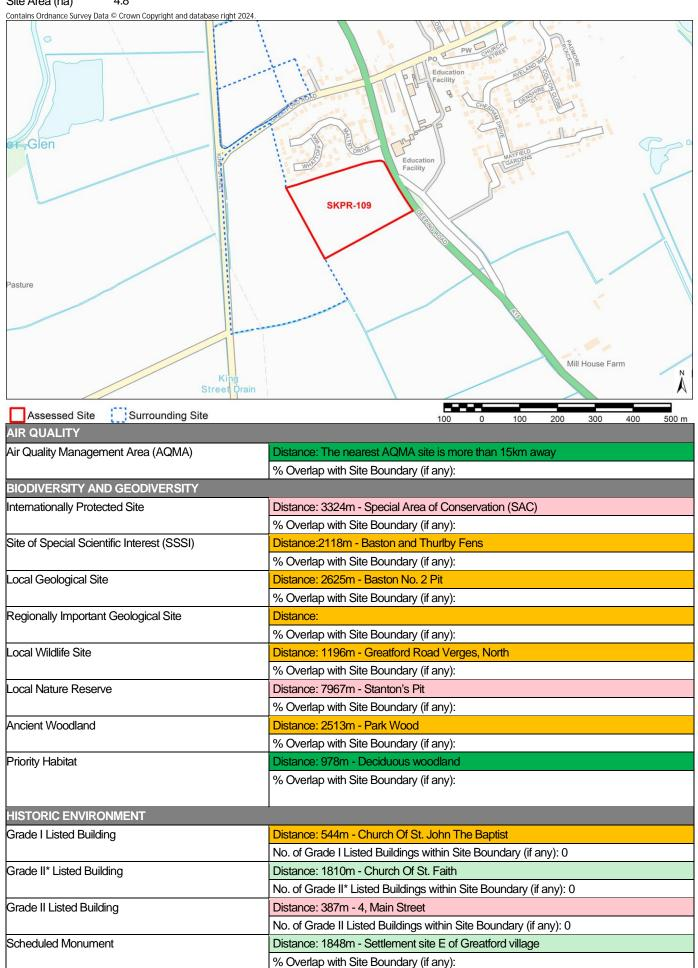
\* Distances from sites to constraints have been calculated from a single point at the centre of each site boundary

\*\* % Overlaps and Point Counts have been generated using the full extent of the site boundary of each site

<sup>\*\*\*</sup> In cases where % Overlap is 0 this means the constraint is **adjacent** to the site. Sites with no overlaps will be left blank

Site Name Land fronting Deeping Road (A15), Baston

Site Area (ha) 4.8



Conservation Area	Distance: 1409m - Langtoft Conservation Area
	% Overlap with Site Boundary (if any):
Registered Park and Garden	Distance: 2908m - Greatford Hall
	% Overlap with Site Boundary (if any):
LANDSCAPE	
Tree Preservation Order (TPO)	Distance: 1009m - 45-Baston (Main Street)
	No. of TPO's within Site Boundary (if any): 0
Flood Zone 2	Distance: 208
	% Overlap with Site Boundary (if any):
Flood Zone 3	Distance: 208
	% Overlap with Site Boundary (if any):
LAND, SOIL, AND WATER RESOURCES	
Agricultural Land Classification – Grade I	% Overlap with Site Boundary (if any): No Overlap with Grade 1 Agricultural Land
Agricultural Land Classification – Grade II	% Overlap with Site Boundary (if any): 100% - Overlap with Grade 2 Agricultural Land
Agricultural Land Classification – Grade III	% Overlap with Site Boundary (if any): No Overlap with Grade 3 Agricultural Land
Mineral Safeguarding Area	% Overlap with Site Boundary (if any): Sand and Gravel Minerals Safeguarding Area (100% Overlap)
Mineral Consultation Area	% Overlap with Site Boundary (if any):
River	Distance: 324m
	% Overlap with Site Boundary (if any):
Source Protection Zone	% Overlap with Site Boundary (if any): No overlap with Source Protection Zones
COMMUNITY WELLBEING	
COMMUNITY WELLBEING Employment Site	Distance: 3228m - SKLP281
Employment Site	% Overlap with Site Boundary (if any):
Employment Site Primary Service - Shop	% Overlap with Site Boundary (if any):
Employment Site	% Overlap with Site Boundary (if any):  Distance: 463m  No. of Shops within Site Boundary (if any): 0  Distance: 986m
Employment Site  Primary Service - Shop  Primary Service – Primary School	% Overlap with Site Boundary (if any):  Distance: 463m  No. of Shops within Site Boundary (if any): 0
Employment Site Primary Service - Shop	% Overlap with Site Boundary (if any):  Distance: 463m  No. of Shops within Site Boundary (if any): 0  Distance: 986m
Employment Site  Primary Service - Shop  Primary Service - Primary School  Primary Service - Secondary School/College	% Overlap with Site Boundary (if any):  Distance: 463m  No. of Shops within Site Boundary (if any): 0  Distance: 986m  No. of Primary Schools within Site Boundary (if any): 0  Distance: 5592m  No. of Secondary Schools/Colleges within Site Boundary (if any): 0
Employment Site  Primary Service - Shop  Primary Service – Primary School	% Overlap with Site Boundary (if any):  Distance: 463m  No. of Shops within Site Boundary (if any): 0  Distance: 986m  No. of Primary Schools within Site Boundary (if any): 0  Distance: 5592m  No. of Secondary Schools/Colleges within Site Boundary (if any): 0  Distance: 3935m
Employment Site  Primary Service - Shop  Primary Service - Primary School  Primary Service - Secondary School/College  Primary Service - Surgery	% Overlap with Site Boundary (if any):  Distance: 463m  No. of Shops within Site Boundary (if any): 0  Distance: 986m  No. of Primary Schools within Site Boundary (if any): 0  Distance: 5592m  No. of Secondary Schools/Colleges within Site Boundary (if any): 0  Distance: 3935m  No. of Surgeries within Site Boundary (if any): 0
Employment Site  Primary Service - Shop  Primary Service - Primary School  Primary Service - Secondary School/College	% Overlap with Site Boundary (if any):  Distance: 463m  No. of Shops within Site Boundary (if any): 0  Distance: 986m  No. of Primary Schools within Site Boundary (if any): 0  Distance: 5592m  No. of Secondary Schools/Colleges within Site Boundary (if any): 0  Distance: 3935m  No. of Surgeries within Site Boundary (if any): 0  Distance: 4534m - Deepings Town Centre
Employment Site  Primary Service - Shop  Primary Service - Primary School  Primary Service - Secondary School/College  Primary Service - Surgery  Town Centre	% Overlap with Site Boundary (if any):  Distance: 463m  No. of Shops within Site Boundary (if any): 0  Distance: 986m  No. of Primary Schools within Site Boundary (if any): 0  Distance: 5592m  No. of Secondary Schools/Colleges within Site Boundary (if any): 0  Distance: 3935m  No. of Surgeries within Site Boundary (if any): 0  Distance: 4534m - Deepings Town Centre  % Overlap with Site Boundary (if any):
Employment Site  Primary Service - Shop  Primary Service - Primary School  Primary Service - Secondary School/College  Primary Service - Surgery	% Overlap with Site Boundary (if any):  Distance: 463m  No. of Shops within Site Boundary (if any): 0  Distance: 986m  No. of Primary Schools within Site Boundary (if any): 0  Distance: 5592m  No. of Secondary Schools/Colleges within Site Boundary (if any): 0  Distance: 3935m  No. of Surgeries within Site Boundary (if any): 0  Distance: 4534m - Deepings Town Centre  % Overlap with Site Boundary (if any):  Distance: 156m - Kirkstone House School
Employment Site  Primary Service - Shop  Primary Service - Primary School  Primary Service - Secondary School/College  Primary Service - Surgery  Town Centre  Open Space	% Overlap with Site Boundary (if any):  Distance: 463m  No. of Shops within Site Boundary (if any): 0  Distance: 986m  No. of Primary Schools within Site Boundary (if any): 0  Distance: 5592m  No. of Secondary Schools/Colleges within Site Boundary (if any): 0  Distance: 3935m  No. of Surgeries within Site Boundary (if any): 0  Distance: 4534m - Deepings Town Centre  % Overlap with Site Boundary (if any):
Employment Site  Primary Service - Shop  Primary Service - Primary School  Primary Service - Secondary School/College  Primary Service - Surgery  Town Centre  Open Space  TRANSPORTATION	% Overlap with Site Boundary (if any):  Distance: 463m  No. of Shops within Site Boundary (if any): 0  Distance: 986m  No. of Primary Schools within Site Boundary (if any): 0  Distance: 5592m  No. of Secondary Schools/Colleges within Site Boundary (if any): 0  Distance: 3935m  No. of Surgeries within Site Boundary (if any): 0  Distance: 4534m - Deepings Town Centre  % Overlap with Site Boundary (if any):  Distance: 156m - Kirkstone House School  % Overlap with Site Boundary (if any):
Employment Site  Primary Service - Shop  Primary Service - Primary School  Primary Service - Secondary School/College  Primary Service - Surgery  Town Centre  Open Space  TRANSPORTATION  Bus Route	% Overlap with Site Boundary (if any):  Distance: 463m  No. of Shops within Site Boundary (if any): 0  Distance: 986m  No. of Primary Schools within Site Boundary (if any): 0  Distance: 5592m  No. of Secondary Schools/Colleges within Site Boundary (if any): 0  Distance: 3935m  No. of Surgeries within Site Boundary (if any): 0  Distance: 4534m - Deepings Town Centre  % Overlap with Site Boundary (if any):  Distance: 156m - Kirkstone House School  % Overlap with Site Boundary (if any):
Employment Site  Primary Service - Shop  Primary Service - Primary School  Primary Service - Secondary School/College  Primary Service - Surgery  Town Centre  Open Space  TRANSPORTATION	% Overlap with Site Boundary (if any):  Distance: 463m  No. of Shops within Site Boundary (if any): 0  Distance: 986m  No. of Primary Schools within Site Boundary (if any): 0  Distance: 5592m  No. of Secondary Schools/Colleges within Site Boundary (if any): 0  Distance: 3935m  No. of Surgeries within Site Boundary (if any): 0  Distance: 4534m - Deepings Town Centre  % Overlap with Site Boundary (if any):  Distance: 156m - Kirkstone House School  % Overlap with Site Boundary (if any):  Distance: 127m  Distance: 352m
Employment Site  Primary Service - Shop  Primary Service - Primary School  Primary Service - Secondary School/College  Primary Service - Surgery  Town Centre  Open Space  TRANSPORTATION  Bus Route  Bus Stop	% Overlap with Site Boundary (if any):  Distance: 463m  No. of Shops within Site Boundary (if any): 0  Distance: 986m  No. of Primary Schools within Site Boundary (if any): 0  Distance: 5592m  No. of Secondary Schools/Colleges within Site Boundary (if any): 0  Distance: 3935m  No. of Surgeries within Site Boundary (if any): 0  Distance: 4534m - Deepings Town Centre  % Overlap with Site Boundary (if any):  Distance: 156m - Kirkstone House School  % Overlap with Site Boundary (if any):  Distance: 127m  Distance: 352m  No. of Bus Stops within Site Boundary (if any): 0
Employment Site  Primary Service - Shop  Primary Service - Primary School  Primary Service - Secondary School/College  Primary Service - Surgery  Town Centre  Open Space  TRANSPORTATION  Bus Route	% Overlap with Site Boundary (if any):  Distance: 463m  No. of Shops within Site Boundary (if any): 0  Distance: 986m  No. of Primary Schools within Site Boundary (if any): 0  Distance: 5592m  No. of Secondary Schools/Colleges within Site Boundary (if any): 0  Distance: 3935m  No. of Surgeries within Site Boundary (if any): 0  Distance: 4534m - Deepings Town Centre  % Overlap with Site Boundary (if any):  Distance: 156m - Kirkstone House School  % Overlap with Site Boundary (if any):  Distance: 127m  Distance: 352m  No. of Bus Stops within Site Boundary (if any): 0  Distance: 10656m
Employment Site  Primary Service - Shop  Primary Service - Primary School  Primary Service - Secondary School/College  Primary Service - Surgery  Town Centre  Open Space  TRANSPORTATION  Bus Route  Bus Stop	% Overlap with Site Boundary (if any):  Distance: 463m  No. of Shops within Site Boundary (if any): 0  Distance: 986m  No. of Primary Schools within Site Boundary (if any): 0  Distance: 5592m  No. of Secondary Schools/Colleges within Site Boundary (if any): 0  Distance: 3935m  No. of Surgeries within Site Boundary (if any): 0  Distance: 4534m - Deepings Town Centre  % Overlap with Site Boundary (if any):  Distance: 156m - Kirkstone House School  % Overlap with Site Boundary (if any):  Distance: 127m  Distance: 352m  No. of Bus Stops within Site Boundary (if any): 0

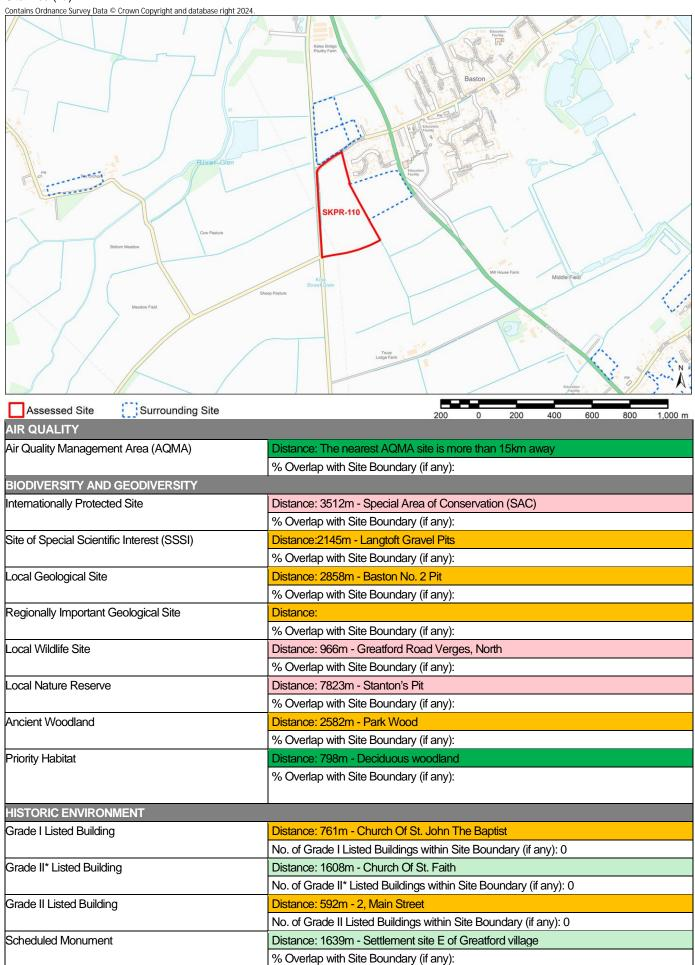
Notes:

\* Distances from sites to constraints have been calculated from a single point at the centre of each site boundary \*\* % Overlaps and Point Counts have been generated using the full extent of the site boundary of each site

<sup>\*\*\*</sup> In cases where % Overlap is 0 this means the constraint is **adjacent** to the site. Sites with no overlaps will be left blank

Site Name Land fronting Greatford Road (A15), Baston

Site Area (ha) 10.8



Conservation Area	Distance: 1519m - Langtoft Conservation Area
COI ISEI VALIOIT AI EA	% Overlap with Site Boundary (if any):
Registered Park and Garden	Distance: 2677m - Greatford Hall
	% Overlap with Site Boundary (if any):
LANDSCAPE	70 Cronap marche Boardary (ir arry).
Tree Preservation Order (TPO)	Distance: 1194m - 23-Thurlby(Kate's Bridge)
	No. of TPO's within Site Boundary (if any): 0
Flood Zone 2	Distance: 2
	% Overlap with Site Boundary (if any): 9
Flood Zone 3	Distance: 2
	% Overlap with Site Boundary (if any): 8
LAND, SOIL, AND WATER RESOURCES	
Agricultural Land Classification – Grade I	% Overlap with Site Boundary (if any): No Overlap with Grade 1 Agricultural Land
Agricultural Land Classification – Grade II	% Overlap with Site Boundary (if any): 100% - Overlap with Grade 2 Agricultural Land
Agricultural Land Classification – Grade III	% Overlap with Site Boundary (if any): No Overlap with Grade 3 Agricultural Land
Mineral Safeguarding Area	% Overlap with Site Boundary (if any): Sand and Gravel Minerals Safeguarding Area (100% Overlap)
Mineral Consultation Area	% Overlap with Site Boundary (if any):
River	Distance: 108m
	% Overlap with Site Boundary (if any): 3
Source Protection Zone	% Overlap with Site Boundary (if any): No overlap with Source Protection Zones
COMMUNITY WELLBEING	
Employment Site	Distance: 3306m - SKLP281
	% Overlap with Site Boundary (if any):
Primary Service - Shop	Distance: 671m
	No. of Shops within Site Boundary (if any): 0
Primary Service - Primary School	Distance: 1201m
	No. of Primary Schools within Site Boundary (if any): 0
Primary Service – Secondary School/College	Distance: 5692m
	No. of Secondary Schools/Colleges within Site Boundary (if any): 0
Primary Service – Surgery	Distance: 4027m
Primary Service – Surgery	
Primary Service – Surgery  Town Centre	Distance: 4027m  No. of Surgeries within Site Boundary (if any): 0  Distance: 4590m - Deepings Town Centre
	Distance: 4027m  No. of Surgeries within Site Boundary (if any): 0  Distance: 4590m - Deepings Town Centre  % Overlap with Site Boundary (if any):
	Distance: 4027m  No. of Surgeries within Site Boundary (if any): 0  Distance: 4590m - Deepings Town Centre  % Overlap with Site Boundary (if any):  Distance: 388m - Kirkstone House School
Town Centre  Open Space	Distance: 4027m  No. of Surgeries within Site Boundary (if any): 0  Distance: 4590m - Deepings Town Centre  % Overlap with Site Boundary (if any):
Town Centre Open Space TRANSPORTATION	Distance: 4027m  No. of Surgeries within Site Boundary (if any): 0  Distance: 4590m - Deepings Town Centre  % Overlap with Site Boundary (if any):  Distance: 388m - Kirkstone House School  % Overlap with Site Boundary (if any):
Town Centre  Open Space  TRANSPORTATION  Bus Route	Distance: 4027m  No. of Surgeries within Site Boundary (if any): 0  Distance: 4590m - Deepings Town Centre  % Overlap with Site Boundary (if any):  Distance: 388m - Kirkstone House School  % Overlap with Site Boundary (if any):  Distance: 360m
Town Centre Open Space TRANSPORTATION	Distance: 4027m  No. of Surgeries within Site Boundary (if any): 0  Distance: 4590m - Deepings Town Centre  % Overlap with Site Boundary (if any):  Distance: 388m - Kirkstone House School  % Overlap with Site Boundary (if any):  Distance: 360m  Distance: 511m
Town Centre  Open Space  TRANSPORTATION  Bus Route  Bus Stop	Distance: 4027m  No. of Surgeries within Site Boundary (if any): 0  Distance: 4590m - Deepings Town Centre  % Overlap with Site Boundary (if any):  Distance: 388m - Kirkstone House School  % Overlap with Site Boundary (if any):  Distance: 360m  Distance: 511m  No. of Bus Stops within Site Boundary (if any): 0
Town Centre  Open Space  TRANSPORTATION  Bus Route	Distance: 4027m  No. of Surgeries within Site Boundary (if any): 0  Distance: 4590m - Deepings Town Centre  % Overlap with Site Boundary (if any):  Distance: 388m - Kirkstone House School  % Overlap with Site Boundary (if any):  Distance: 360m  Distance: 511m  No. of Bus Stops within Site Boundary (if any): 0  Distance: 10431m
Town Centre  Open Space  TRANSPORTATION  Bus Route  Bus Stop	Distance: 4027m  No. of Surgeries within Site Boundary (if any): 0  Distance: 4590m - Deepings Town Centre  % Overlap with Site Boundary (if any):  Distance: 388m - Kirkstone House School  % Overlap with Site Boundary (if any):  Distance: 360m  Distance: 511m  No. of Bus Stops within Site Boundary (if any): 0

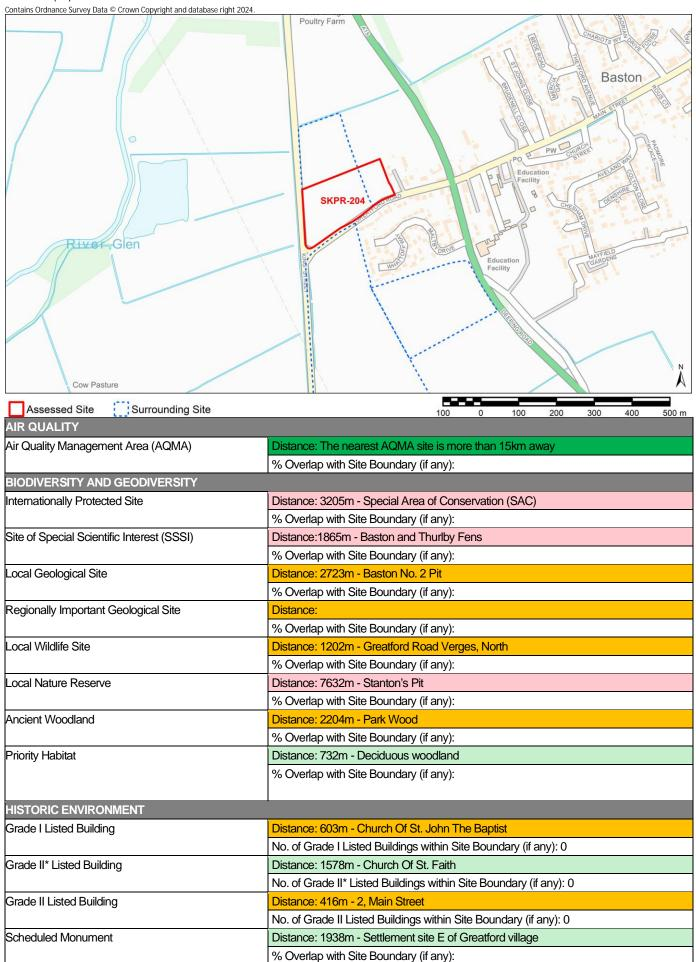
Notes:

\* Distances from sites to constraints have been calculated from a single point at the centre of each site boundary

\*\* % Overlaps and Point Counts have been generated using the full extent of the site boundary of each site

<sup>\*\*\*</sup> In cases where % Overlap is 0 this means the constraint is **adjacent** to the site. Sites with no overlaps will be left blank

Site Name Land north of Greatford Road, Baston Lincs



Conservation Area	Distance: 1772m - Langtoft Conservation Area
OURSELVALIOTI ATEA	% Overlap with Site Boundary (if any):
Registered Park and Garden	Distance: 2885m - Greatford Hall
	% Overlap with Site Boundary (if any):
LANDSCAPE	70 Oronap marono Boardady (irany).
Tree Preservation Order (TPO)	Distance: 816m - 23-Thurlby(Kate's Bridge)
( 1,	No. of TPO's within Site Boundary (if any): 0
Flood Zone 2	Distance: 30
	% Overlap with Site Boundary (if any): 31
Flood Zone 3	Distance: 30
	% Overlap with Site Boundary (if any): 24
LAND, SOIL, AND WATER RESOURCES	
Agricultural Land Classification – Grade I	% Overlap with Site Boundary (if any): No Overlap with Grade 1 Agricultural Land
Agricultural Land Classification – Grade II	% Overlap with Site Boundary (if any): 100% - Overlap with Grade 2 Agricultural Land
Agricultural Land Classification – Grade III	% Overlap with Site Boundary (if any): No Overlap with Grade 3 Agricultural Land
Mineral Safeguarding Area	% Overlap with Site Boundary (if any): Sand and Gravel Minerals Safeguarding Area (100% Overlap)
Mineral Consultation Area	% Overlap with Site Boundary (if any):
River	Distance: 102m
	% Overlap with Site Boundary (if any): 2
Source Protection Zone	% Overlap with Site Boundary (if any): No overlap with Source Protection Zones
COMMUNITY WELL BEING	
COMMUNITY WELLBEING	
Employment Site	Distance: 3595m - SKLP281
	Distance: 3595m - SKLP281 % Overlap with Site Boundary (if any):
Employment Site	% Overlap with Site Boundary (if any):
Employment Site	% Overlap with Site Boundary (if any):  Distance: 501m
Employment Site Primary Service - Shop	% Overlap with Site Boundary (if any):  Distance: 501m  No. of Shops within Site Boundary (if any): 0
Employment Site Primary Service - Shop	% Overlap with Site Boundary (if any):  Distance: 501m  No. of Shops within Site Boundary (if any): 0  Distance: 992m  No. of Primary Schools within Site Boundary (if any): 0  Distance: 5859m
Employment Site  Primary Service - Shop  Primary Service – Primary School	% Overlap with Site Boundary (if any):  Distance: 501m  No. of Shops within Site Boundary (if any): 0  Distance: 992m  No. of Primary Schools within Site Boundary (if any): 0
Employment Site  Primary Service - Shop  Primary Service – Primary School	% Overlap with Site Boundary (if any):  Distance: 501m  No. of Shops within Site Boundary (if any): 0  Distance: 992m  No. of Primary Schools within Site Boundary (if any): 0  Distance: 5859m  No. of Secondary Schools/Colleges within Site Boundary (if any): 0  Distance: 4300m
Employment Site  Primary Service - Shop  Primary Service - Primary School  Primary Service - Secondary School/College	% Overlap with Site Boundary (if any):  Distance: 501m  No. of Shops within Site Boundary (if any): 0  Distance: 992m  No. of Primary Schools within Site Boundary (if any): 0  Distance: 5859m  No. of Secondary Schools/Colleges within Site Boundary (if any): 0  Distance: 4300m  No. of Surgeries within Site Boundary (if any): 0
Employment Site  Primary Service - Shop  Primary Service - Primary School  Primary Service - Secondary School/College	% Overlap with Site Boundary (if any):  Distance: 501m  No. of Shops within Site Boundary (if any): 0  Distance: 992m  No. of Primary Schools within Site Boundary (if any): 0  Distance: 5859m  No. of Secondary Schools/Colleges within Site Boundary (if any): 0  Distance: 4300m  No. of Surgeries within Site Boundary (if any): 0  Distance: 4900m - Deepings Town Centre
Employment Site  Primary Service - Shop  Primary Service - Primary School  Primary Service - Secondary School/College  Primary Service - Surgery	% Overlap with Site Boundary (if any):  Distance: 501m  No. of Shops within Site Boundary (if any): 0  Distance: 992m  No. of Primary Schools within Site Boundary (if any): 0  Distance: 5859m  No. of Secondary Schools/Colleges within Site Boundary (if any): 0  Distance: 4300m  No. of Surgeries within Site Boundary (if any): 0  Distance: 4900m - Deepings Town Centre  % Overlap with Site Boundary (if any):
Employment Site  Primary Service - Shop  Primary Service - Primary School  Primary Service - Secondary School/College  Primary Service - Surgery	% Overlap with Site Boundary (if any):  Distance: 501m  No. of Shops within Site Boundary (if any): 0  Distance: 992m  No. of Primary Schools within Site Boundary (if any): 0  Distance: 5859m  No. of Secondary Schools/Colleges within Site Boundary (if any): 0  Distance: 4300m  No. of Surgeries within Site Boundary (if any): 0  Distance: 4900m - Deepings Town Centre  % Overlap with Site Boundary (if any):  Distance: 318m - Baston Recreation Ground
Employment Site  Primary Service - Shop  Primary Service - Primary School  Primary Service - Secondary School/College  Primary Service - Surgery  Town Centre  Open Space	% Overlap with Site Boundary (if any):  Distance: 501m  No. of Shops within Site Boundary (if any): 0  Distance: 992m  No. of Primary Schools within Site Boundary (if any): 0  Distance: 5859m  No. of Secondary Schools/Colleges within Site Boundary (if any): 0  Distance: 4300m  No. of Surgeries within Site Boundary (if any): 0  Distance: 4900m - Deepings Town Centre  % Overlap with Site Boundary (if any):
Employment Site  Primary Service - Shop  Primary Service - Primary School  Primary Service - Secondary School/College  Primary Service - Surgery  Town Centre  Open Space  TRANSPORTATION	% Overlap with Site Boundary (if any):  Distance: 501m  No. of Shops within Site Boundary (if any): 0  Distance: 992m  No. of Primary Schools within Site Boundary (if any): 0  Distance: 5859m  No. of Secondary Schools/Colleges within Site Boundary (if any): 0  Distance: 4300m  No. of Surgeries within Site Boundary (if any): 0  Distance: 4900m - Deepings Town Centre  % Overlap with Site Boundary (if any):  Distance: 318m - Baston Recreation Ground  % Overlap with Site Boundary (if any):
Employment Site  Primary Service - Shop  Primary Service - Primary School  Primary Service - Secondary School/College  Primary Service - Surgery  Town Centre  Open Space  TRANSPORTATION  Bus Route	% Overlap with Site Boundary (if any):  Distance: 501m  No. of Shops within Site Boundary (if any): 0  Distance: 992m  No. of Primary Schools within Site Boundary (if any): 0  Distance: 5859m  No. of Secondary Schools/Colleges within Site Boundary (if any): 0  Distance: 4300m  No. of Surgeries within Site Boundary (if any): 0  Distance: 4900m - Deepings Town Centre  % Overlap with Site Boundary (if any):  Distance: 318m - Baston Recreation Ground % Overlap with Site Boundary (if any):
Employment Site  Primary Service - Shop  Primary Service - Primary School  Primary Service - Secondary School/College  Primary Service - Surgery  Town Centre  Open Space  TRANSPORTATION	% Overlap with Site Boundary (if any):  Distance: 501m  No. of Shops within Site Boundary (if any): 0  Distance: 992m  No. of Primary Schools within Site Boundary (if any): 0  Distance: 5859m  No. of Secondary Schools/Colleges within Site Boundary (if any): 0  Distance: 4300m  No. of Surgeries within Site Boundary (if any): 0  Distance: 4900m - Deepings Town Centre  % Overlap with Site Boundary (if any):  Distance: 318m - Baston Recreation Ground  % Overlap with Site Boundary (if any):  Distance: 239m  Distance: 280m
Employment Site  Primary Service - Shop  Primary Service - Primary School  Primary Service - Secondary School/College  Primary Service - Surgery  Town Centre  Open Space  TRANSPORTATION  Bus Route  Bus Stop	% Overlap with Site Boundary (if any):  Distance: 501m  No. of Shops within Site Boundary (if any): 0  Distance: 992m  No. of Primary Schools within Site Boundary (if any): 0  Distance: 5859m  No. of Secondary Schools/Colleges within Site Boundary (if any): 0  Distance: 4300m  No. of Surgeries within Site Boundary (if any): 0  Distance: 4900m - Deepings Town Centre  % Overlap with Site Boundary (if any):  Distance: 318m - Baston Recreation Ground  % Overlap with Site Boundary (if any):  Distance: 239m  Distance: 280m  No. of Bus Stops within Site Boundary (if any): 0
Employment Site  Primary Service - Shop  Primary Service - Primary School  Primary Service - Secondary School/College  Primary Service - Surgery  Town Centre  Open Space  TRANSPORTATION  Bus Route	% Overlap with Site Boundary (if any):  Distance: 501m  No. of Shops within Site Boundary (if any): 0  Distance: 992m  No. of Primary Schools within Site Boundary (if any): 0  Distance: 5859m  No. of Secondary Schools/Colleges within Site Boundary (if any): 0  Distance: 4300m  No. of Surgeries within Site Boundary (if any): 0  Distance: 4900m - Deepings Town Centre  % Overlap with Site Boundary (if any):  Distance: 318m - Baston Recreation Ground  % Overlap with Site Boundary (if any):  Distance: 239m  Distance: 239m  Distance: 280m  No. of Bus Stops within Site Boundary (if any): 0  Distance: 10659m
Employment Site  Primary Service - Shop  Primary Service - Primary School  Primary Service - Secondary School/College  Primary Service - Surgery  Town Centre  Open Space  TRANSPORTATION  Bus Route  Bus Stop	% Overlap with Site Boundary (if any):  Distance: 501m  No. of Shops within Site Boundary (if any): 0  Distance: 992m  No. of Primary Schools within Site Boundary (if any): 0  Distance: 5859m  No. of Secondary Schools/Colleges within Site Boundary (if any): 0  Distance: 4300m  No. of Surgeries within Site Boundary (if any): 0  Distance: 4900m - Deepings Town Centre  % Overlap with Site Boundary (if any):  Distance: 318m - Baston Recreation Ground  % Overlap with Site Boundary (if any):  Distance: 239m  Distance: 280m  No. of Bus Stops within Site Boundary (if any): 0

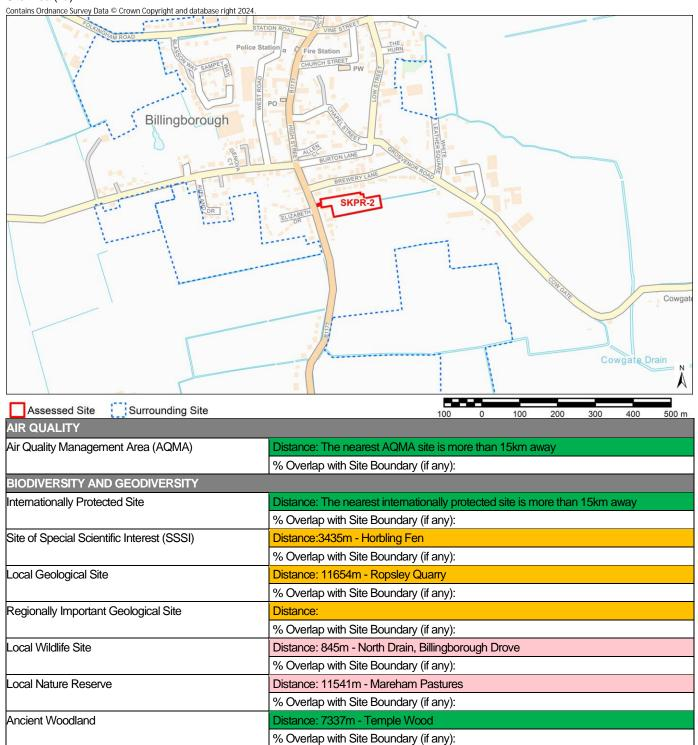
Notes:

\* Distances from sites to constraints have been calculated from a single point at the centre of each site boundary

\*\* % Overlaps and Point Counts have been generated using the full extent of the site boundary of each site

<sup>\*\*\*</sup> In cases where % Overlap is 0 this means the constraint is **adjacent** to the site. Sites with no overlaps will be left blank

Site Name Land at 5 Pointon Road



Taroloric VVocalaria	Dictance. Feering Temple Treed
	% Overlap with Site Boundary (if any):
Priority Habitat	Distance: 1069m - Deciduous woodland
	% Overlap with Site Boundary (if any):
HISTORIC ENVIRONMENT	
Grade I Listed Building	Distance: 360m - Church Of St. Andrew
	No. of Grade I Listed Buildings within Site Boundary (if any): 0
Grade II* Listed Building	Distance: 413m - The Old Hall
	No. of Grade II* Listed Buildings within Site Boundary (if any): 0
Grade II Listed Building	Distance: 164m - Buckminster Hall
	No. of Grade II Listed Buildings within Site Boundary (if any): 0
Scheduled Monument	Distance: 776m - Bowl barrow 220m south of The Limes
	% Overlap with Site Boundary (if any):

Conservation Area	Distance: 18m - Billingborough Conservation Area
	% Overlap with Site Boundary (if any): 15
Registered Park and Garden	Distance: 7695m - Aswarby Park
	% Overlap with Site Boundary (if any):
LANDSCAPE	
Tree Preservation Order (TPO)	Distance: 139m - 240- Billingborough
	No. of TPO's within Site Boundary (if any): 0
Flood Zone 2	Distance: 92
	% Overlap with Site Boundary (if any):
Flood Zone 3	Distance: 421
	% Overlap with Site Boundary (if any):
LAND, SOIL, AND WATER RESOURCES	
Agricultural Land Classification – Grade I	% Overlap with Site Boundary (if any): No Overlap with Grade 1 Agricultural Land
Agricultural Land Classification – Grade II	% Overlap with Site Boundary (if any): 100% - Overlap with Grade 2 Agricultural Land
Agricultural Land Classification – Grade III	% Overlap with Site Boundary (if any): No Overlap with Grade 3 Agricultural Land
Mineral Safeguarding Area	% Overlap with Site Boundary (if any):
Mineral Consultation Area	% Overlap with Site Boundary (if any):
River	Distance: 571m
	% Overlap with Site Boundary (if any):
Source Protection Zone	% Overlap with Site Boundary (if any): No overlap with Source Protection Zones
COMMUNITY WELLBEING	
Employment Site	Distance: 13384m - SKLP277
	% Overlap with Site Boundary (if any):
Primary Service - Shop	Distance: 164m
	No. of Shops within Site Boundary (if any): 0
Primary Service – Primary School	Distance: 606m
	No. of Primary Schools within Site Boundary (if any): 0
Primary Service – Secondary School/College	Distance: 13214m
	No. of Secondary Schools/Colleges within Site Boundary (if any): 0
Primary Service – Surgery	Distance: 327m
	No. of Surgeries within Site Boundary (if any): 0
Town Centre	Distance: 13561m - Bourne Town Centre
	% Overlap with Site Boundary (if any):
Open Space	Distance: 184m - Billingborough Parish Church and Glebeland
	% Overlap with Site Boundary (if any):
TRANSPORTATION	
Bus Route	Distance: 79m
Bus Stop	Distance: 101m
	No. of Bus Stops within Site Boundary (if any): 0
Train Station	Distance: 10089m
	No. of Train Stations within Site Boundary (if any): 0
į.	Distance: 257m - South of Hurn Farm not shown on Definitive Statement refer LCC

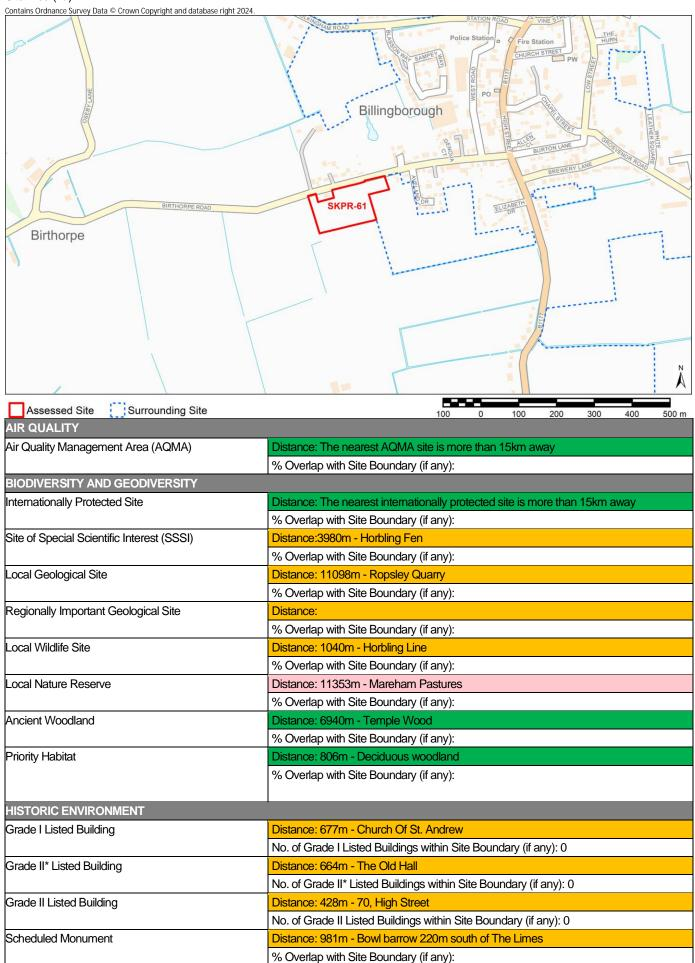
Notes:

\* Distances from sites to constraints have been calculated from a single point at the centre of each site boundary

\*\* % Overlaps and Point Counts have been generated using the full extent of the site boundary of each site

\*\*\* In cases where % Overlap is 0 this means the constraint is **adjacent** to the site. Sites with no overlaps will be left blank

Site Name Site of former Aveland School, Birthorpe Road



Conservation Area	Distance: 362m - Billingborough Conservation Area
	% Overlap with Site Boundary (if any):
Registered Park and Garden	Distance: 7340m - Aswarby Park
	% Overlap with Site Boundary (if any):
LANDSCAPE	
Tree Preservation Order (TPO)	Distance: 472m - 240- Billingborough
·	No. of TPO's within Site Boundary (if any): 0
Flood Zone 2	Distance: 294
	% Overlap with Site Boundary (if any):
Flood Zone 3	Distance: 650
	% Overlap with Site Boundary (if any):
LAND, SOIL, AND WATER RESOURCES	
Agricultural Land Classification – Grade I	% Overlap with Site Boundary (if any): No Overlap with Grade 1 Agricultural Land
Agricultural Land Classification – Grade II	% Overlap with Site Boundary (if any): No Overlap with Grade 2 Agricultural Land
Agricultural Land Classification – Grade III	% Overlap with Site Boundary (if any): 100% - Overlap with Grade 3 Agricultural Land
Mineral Safeguarding Area	% Overlap with Site Boundary (if any):
Mineral Consultation Area	% Overlap with Site Boundary (if any):
River	Distance: 670m
	% Overlap with Site Boundary (if any):
Source Protection Zone	% Overlap with Site Boundary (if any): Direct Overlap with Source Protection Zone 1
COMMUNITY WELLBEING	
Employment Site	Distance: 13332m - SKLP277
	% Overlap with Site Boundary (if any):
Primary Service - Shop	Distance 442m
i iiiiai, ooivioo oilop	Distance: 443m
a., colvide chop	No. of Shops within Site Boundary (if any): 0
Primary Service - Griop  Primary Service - Primary School	
	No. of Shops within Site Boundary (if any): 0
	No. of Shops within Site Boundary (if any): 0 Distance: 785m
Primary Service – Primary School	No. of Shops within Site Boundary (if any): 0  Distance: 785m  No. of Primary Schools within Site Boundary (if any): 0
Primary Service – Primary School	No. of Shops within Site Boundary (if any): 0  Distance: 785m  No. of Primary Schools within Site Boundary (if any): 0  Distance: 13122m
Primary Service – Primary School  Primary Service – Secondary School/College	No. of Shops within Site Boundary (if any): 0  Distance: 785m  No. of Primary Schools within Site Boundary (if any): 0  Distance: 13122m  No. of Secondary Schools/Colleges within Site Boundary (if any): 0
Primary Service – Primary School  Primary Service – Secondary School/College	No. of Shops within Site Boundary (if any): 0  Distance: 785m  No. of Primary Schools within Site Boundary (if any): 0  Distance: 13122m  No. of Secondary Schools/Colleges within Site Boundary (if any): 0  Distance: 630m
Primary Service – Primary School  Primary Service – Secondary School/College  Primary Service – Surgery	No. of Shops within Site Boundary (if any): 0  Distance: 785m  No. of Primary Schools within Site Boundary (if any): 0  Distance: 13122m  No. of Secondary Schools/Colleges within Site Boundary (if any): 0  Distance: 630m  No. of Surgeries within Site Boundary (if any): 0
Primary Service – Primary School  Primary Service – Secondary School/College  Primary Service – Surgery	No. of Shops within Site Boundary (if any): 0  Distance: 785m  No. of Primary Schools within Site Boundary (if any): 0  Distance: 13122m  No. of Secondary Schools/Colleges within Site Boundary (if any): 0  Distance: 630m  No. of Surgeries within Site Boundary (if any): 0  Distance: 13451m - Bourne Town Centre
Primary Service – Primary School  Primary Service – Secondary School/College  Primary Service – Surgery  Town Centre	No. of Shops within Site Boundary (if any): 0  Distance: 785m  No. of Primary Schools within Site Boundary (if any): 0  Distance: 13122m  No. of Secondary Schools/Colleges within Site Boundary (if any): 0  Distance: 630m  No. of Surgeries within Site Boundary (if any): 0  Distance: 13451m - Bourne Town Centre  % Overlap with Site Boundary (if any):
Primary Service – Primary School  Primary Service – Secondary School/College  Primary Service – Surgery  Town Centre	No. of Shops within Site Boundary (if any): 0  Distance: 785m  No. of Primary Schools within Site Boundary (if any): 0  Distance: 13122m  No. of Secondary Schools/Colleges within Site Boundary (if any): 0  Distance: 630m  No. of Surgeries within Site Boundary (if any): 0  Distance: 13451m - Bourne Town Centre  % Overlap with Site Boundary (if any):  Distance: 35m - Aveland High School
Primary Service – Primary School  Primary Service – Secondary School/College  Primary Service – Surgery  Town Centre  Open Space	No. of Shops within Site Boundary (if any): 0  Distance: 785m  No. of Primary Schools within Site Boundary (if any): 0  Distance: 13122m  No. of Secondary Schools/Colleges within Site Boundary (if any): 0  Distance: 630m  No. of Surgeries within Site Boundary (if any): 0  Distance: 13451m - Bourne Town Centre  % Overlap with Site Boundary (if any):  Distance: 35m - Aveland High School
Primary Service – Primary School  Primary Service – Secondary School/College  Primary Service – Surgery  Town Centre  Open Space  TRANSPORTATION	No. of Shops within Site Boundary (if any): 0  Distance: 785m  No. of Primary Schools within Site Boundary (if any): 0  Distance: 13122m  No. of Secondary Schools/Colleges within Site Boundary (if any): 0  Distance: 630m  No. of Surgeries within Site Boundary (if any): 0  Distance: 13451m - Bourne Town Centre  % Overlap with Site Boundary (if any):  Distance: 35m - Aveland High School  % Overlap with Site Boundary (if any): 6
Primary Service – Primary School  Primary Service – Secondary School/College  Primary Service – Surgery  Town Centre  Open Space  TRANSPORTATION  Bus Route	No. of Shops within Site Boundary (if any): 0  Distance: 785m  No. of Primary Schools within Site Boundary (if any): 0  Distance: 13122m  No. of Secondary Schools/Colleges within Site Boundary (if any): 0  Distance: 630m  No. of Surgeries within Site Boundary (if any): 0  Distance: 13451m - Bourne Town Centre  % Overlap with Site Boundary (if any):  Distance: 35m - Aveland High School  % Overlap with Site Boundary (if any): 6
Primary Service – Primary School  Primary Service – Secondary School/College  Primary Service – Surgery  Town Centre  Open Space  TRANSPORTATION  Bus Route	No. of Shops within Site Boundary (if any): 0  Distance: 785m  No. of Primary Schools within Site Boundary (if any): 0  Distance: 13122m  No. of Secondary Schools/Colleges within Site Boundary (if any): 0  Distance: 630m  No. of Surgeries within Site Boundary (if any): 0  Distance: 13451m - Bourne Town Centre  % Overlap with Site Boundary (if any):  Distance: 35m - Aveland High School  % Overlap with Site Boundary (if any): 6  Distance: 422m  Distance: 476m
Primary Service – Primary School  Primary Service – Secondary School/College  Primary Service – Surgery  Town Centre  Open Space  TRANSPORTATION  Bus Route  Bus Stop	No. of Shops within Site Boundary (if any): 0  Distance: 785m  No. of Primary Schools within Site Boundary (if any): 0  Distance: 13122m  No. of Secondary Schools/Colleges within Site Boundary (if any): 0  Distance: 630m  No. of Surgeries within Site Boundary (if any): 0  Distance: 13451m - Bourne Town Centre  % Overlap with Site Boundary (if any):  Distance: 35m - Aveland High School  % Overlap with Site Boundary (if any): 6  Distance: 422m  Distance: 476m  No. of Bus Stops within Site Boundary (if any): 0

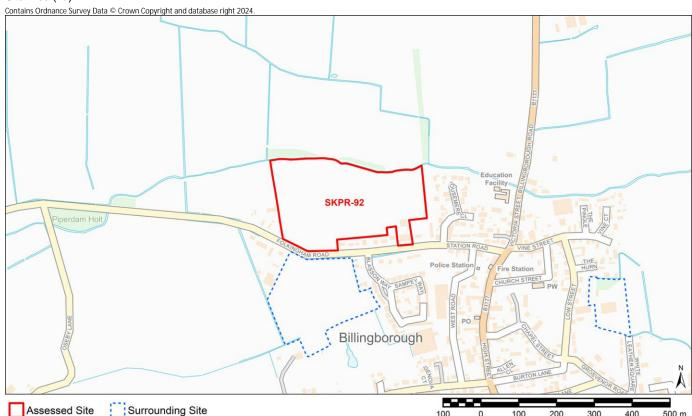
Notes:

\* Distances from sites to constraints have been calculated from a single point at the centre of each site boundary

\*\* % Overlaps and Point Counts have been generated using the full extent of the site boundary of each site

\*\*\* In cases where % Overlap is 0 this means the constraint is **adjacent** to the site. Sites with no overlaps will be left blank

Site Name Piper Holt Farm Billingborough



♠ *4	STATE STORY TO STATE OF THE STA
Assessed Site Surrounding Site	100 0 100 200 300 400 500 m
AIR QUALITY	
Air Quality Management Area (AQMA)	Distance: The nearest AQMA site is more than 15km away
	% Overlap with Site Boundary (if any):
BIODIVERSITY AND GEODIVERSITY	
Internationally Protected Site	Distance: The nearest internationally protected site is more than 15km away
	% Overlap with Site Boundary (if any):
Site of Special Scientific Interest (SSSI)	Distance:3768m - Horbling Fen
	% Overlap with Site Boundary (if any):
Local Geological Site	Distance: 11026m - Ropsley Quarry
	% Overlap with Site Boundary (if any):
Regionally Important Geological Site	Distance:
	% Overlap with Site Boundary (if any):
Local Wildlife Site	Distance: 444m - Horbling Line
	% Overlap with Site Boundary (if any):
Local Nature Reserve	Distance: 10802m - Mareham Pastures
	% Overlap with Site Boundary (if any):
Ancient Woodland	Distance: 7140m - Newton Wood
	% Overlap with Site Boundary (if any):
Priority Habitat	Distance: 622m - Deciduous woodland
	% Overlap with Site Boundary (if any):
HISTORIC ENVIRONMENT	
Grade I Listed Building	Distance: 555m - Church Of St. Andrew
	No. of Grade I Listed Buildings within Site Boundary (if any): 0
Grade II* Listed Building	Distance: 487m - The Old Hall
	No. of Grade II* Listed Buildings within Site Boundary (if any): 0
Grade II Listed Building	Distance: 216m - Ivy House
	No. of Grade II Listed Buildings within Site Boundary (if any): 0
Scheduled Monument	Distance: 520m - Bowl barrow 210m SSW of The Limes
	% Overlap with Site Boundary (if any):

Conservation Area	Distance: 368m - Billingborough Conservation Area
	% Overlap with Site Boundary (if any):
Registered Park and Garden	Distance: 6909m - Aswarby Park
	% Overlap with Site Boundary (if any):
LANDSCAPE	
Tree Preservation Order (TPO)	Distance: 511m - 342- Horbling Billingborough Road
	No. of TPO's within Site Boundary (if any): 0
Flood Zone 2	Distance: 0
	% Overlap with Site Boundary (if any): 96
Flood Zone 3	Distance: 54
	% Overlap with Site Boundary (if any): 26
LAND, SOIL, AND WATER RESOURCES	
Agricultural Land Classification – Grade I	% Overlap with Site Boundary (if any): No Overlap with Grade 1 Agricultural Land
Agricultural Land Classification – Grade II	% Overlap with Site Boundary (if any): 100% - Overlap with Grade 2 Agricultural Land
Agricultural Land Classification – Grade III	% Overlap with Site Boundary (if any): No Overlap with Grade 3 Agricultural Land
Mineral Safeguarding Area	% Overlap with Site Boundary (if any):
Mineral Consultation Area	% Overlap with Site Boundary (if any):
River	Distance: 80m
	% Overlap with Site Boundary (if any): 11
Source Protection Zone	% Overlap with Site Boundary (if any): Direct overlap with Source Protection Zones 2/2c and/or 3
COMMUNITY WELLBEING	
Employment Site	Distance: 13942m - SKLP277
	% Overlap with Site Boundary (if any):
Primary Service - Shop	Distance: 452m
	No. of Shops within Site Boundary (if any): 0
Primary Service – Primary School	Distance: 429m
	No. of Primary Schools within Site Boundary (if any): 0
Primary Service – Secondary School/College	Distance: 13733m
	No. of Secondary Schools/Colleges within Site Boundary (if any): 0
Primary Service – Surgery	Distance: 542m
	No. of Surgeries within Site Boundary (if any): 0
Town Centre	Distance: 14061m - Bourne Town Centre
	% Overlap with Site Boundary (if any):
Open Space	Distance: 230m
	% Overlap with Site Boundary (if any):
TRANSPORTATION	
Bus Route	Distance: 161m
Bus Stop	Distance: 452m
	No. of Bus Stops within Site Boundary (if any): 0
Train Station	Distance: 9704m
	No. of Train Ctations within Cita Doundan, (if any), O
Public Right of Way (PROW)	No. of Train Stations within Site Boundary (if any): 0  Distance: 156m - Footpath Diverted LCC Legal Event Order 31.12.09

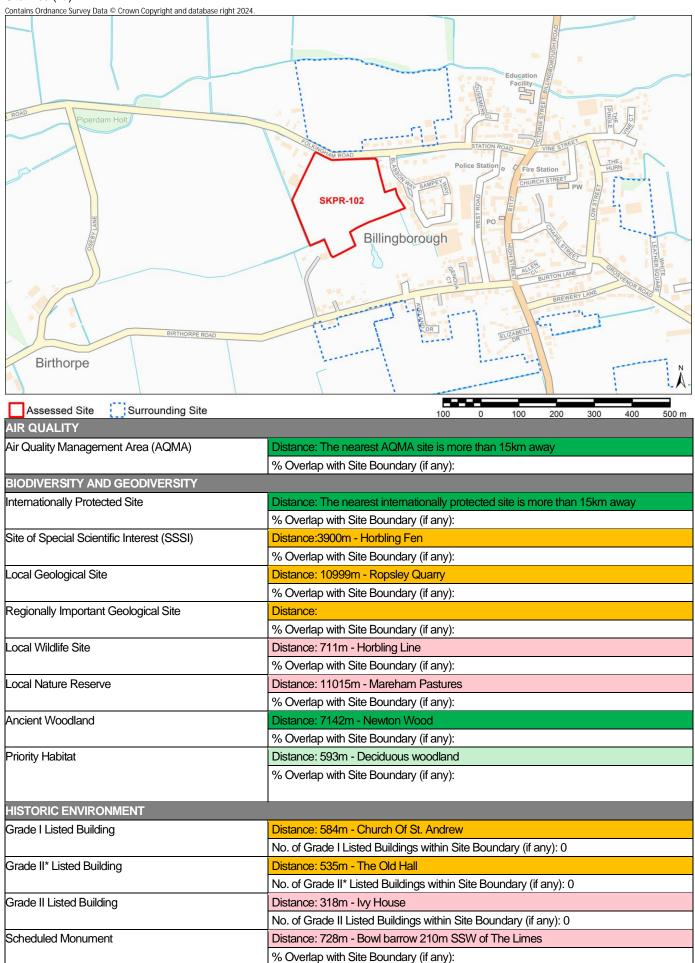
Notes:

\* Distances from sites to constraints have been calculated from a single point at the centre of each site boundary

\*\* % Overlaps and Point Counts have been generated using the full extent of the site boundary of each site

\*\*\* In cases where % Overlap is 0 this means the constraint is adjacent to the site. Sites with no overlaps will be left blank

Site Name Land to the South of Folkingham Road, Billingborough



Conservation Area	Distance: 366m - Billingborough Conservation Area
	% Overlap with Site Boundary (if any):
Registered Park and Garden	Distance: 7053m - Aswarby Park
	% Overlap with Site Boundary (if any):
LANDSCAPE	
Tree Preservation Order (TPO)	Distance: 479m - 240- Billingborough
	No. of TPO's within Site Boundary (if any): 0
Flood Zone 2	Distance: 56
	% Overlap with Site Boundary (if any): 17
Flood Zone 3	Distance: 298
	% Overlap with Site Boundary (if any):
LAND, SOIL, AND WATER RESOURCES	
Agricultural Land Classification – Grade I	% Overlap with Site Boundary (if any): No Overlap with Grade 1 Agricultural Land
Agricultural Land Classification – Grade II	% Overlap with Site Boundary (if any): 25% - Overlap with Grade 2 Agricultural Land
Agricultural Land Classification – Grade III	% Overlap with Site Boundary (if any): 75% - Overlap with Grade 3 Agricultural Land
Mineral Safeguarding Area	% Overlap with Site Boundary (if any):
Mineral Consultation Area	% Overlap with Site Boundary (if any):
River	Distance: 345m
	% Overlap with Site Boundary (if any):
Source Protection Zone	% Overlap with Site Boundary (if any): Direct Overlap with Source Protection Zone 1
COMMUNITY WELLBEING	
Employment Site	Distance: 13683m - SKLP277
	% Overlap with Site Boundary (if any):
Primary Service - Shop	Distance: 438m
	No. of Shops within Site Boundary (if any): 0
Primary Service – Primary School	Distance: 572m
	No. of Primary Schools within Site Boundary (if any): 0
Primary Service – Secondary School/College	Distance: 13470m
	No. of Secondary Schools/Colleges within Site Boundary (if any): 0
Primary Service – Surgery	Distance: 550m
	No. of Surgeries within Site Boundary (if any): 0
Town Centre	Distance: 13797m - Bourne Town Centre
	% Overlap with Site Boundary (if any):
Open Space	Distance: 171m
	% Overlap with Site Boundary (if any):
TRANSPORTATION	
Bus Route	Distance: 70m
Bus Stop	Distance: 443m
	No. of Bus Stops within Site Boundary (if any): 0
Train Station	Distance: 9971m
Train Station	Distance: 9971m  No. of Train Stations within Site Boundary (if any): 0

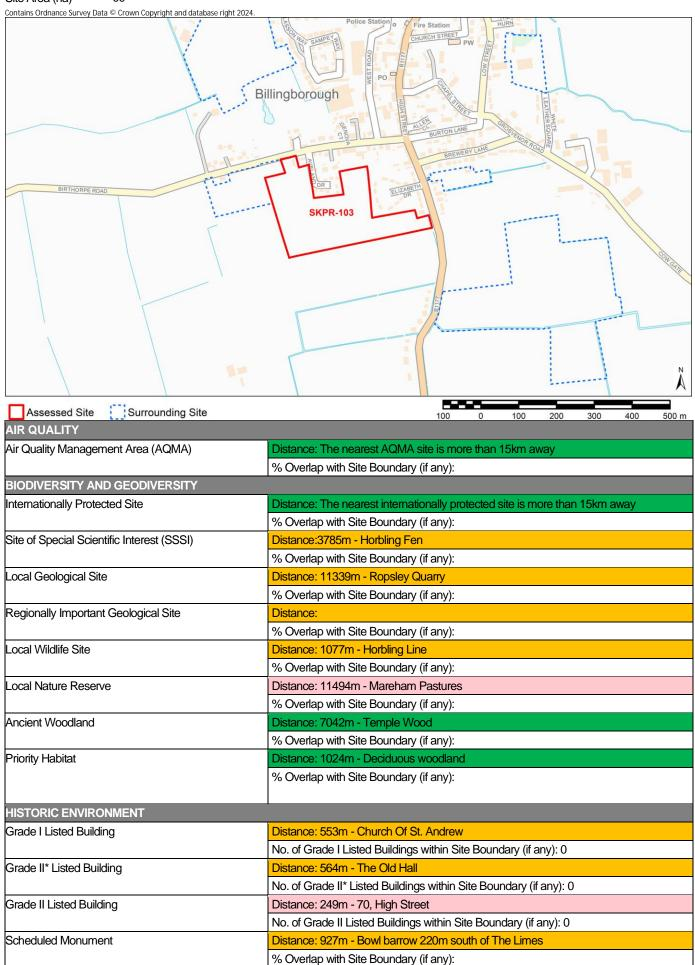
Notes:

\* Distances from sites to constraints have been calculated from a single point at the centre of each site boundary

\*\* % Overlaps and Point Counts have been generated using the full extent of the site boundary of each site

\*\*\* In cases where % Overlap is 0 this means the constraint is adjacent to the site. Sites with no overlaps will be left blank

Site Name Land to the West of Pointon Road, Billingborough



Conservation Area	Distance: 172m - Billingborough Conservation Area
	% Overlap with Site Boundary (if any):
Registered Park and Garden	Distance: 7536m - Aswarby Park
	% Overlap with Site Boundary (if any):
LANDSCAPE	
Tree Preservation Order (TPO)	Distance: 300m - 240- Billingborough
	No. of TPO's within Site Boundary (if any): 0
Flood Zone 2	Distance: 256
	% Overlap with Site Boundary (if any):
Flood Zone 3	Distance: 458
	% Overlap with Site Boundary (if any):
LAND, SOIL, AND WATER RESOURCES	
Agricultural Land Classification – Grade I	% Overlap with Site Boundary (if any): No Overlap with Grade 1 Agricultural Land
Agricultural Land Classification – Grade II	% Overlap with Site Boundary (if any): 47% - Overlap with Grade 2 Agricultural Land
Agricultural Land Classification – Grade III	% Overlap with Site Boundary (if any): 53% - Overlap with Grade 3 Agricultural Land
Mineral Safeguarding Area	% Overlap with Site Boundary (if any):
Mineral Consultation Area	% Overlap with Site Boundary (if any):
River	Distance: 731m
	% Overlap with Site Boundary (if any):
Source Protection Zone	% Overlap with Site Boundary (if any): Direct Overlap with Source Protection Zone 1
COMMUNITY WELLBEING	
Employment Site	Distance: 13278m - SKLP277
	% Overlap with Site Boundary (if any):
Primary Service - Shop	Distance: 259m
	No. of Shops within Site Boundary (if any): 0
Primary Service – Primary School	Distance: 728m
	No. of Primary Schools within Site Boundary (if any): 0
Primary Service – Secondary School/College	Distance: 13084m
	No. of Secondary Schools/Colleges within Site Boundary (if any): 0
Primary Service – Surgery	Distance: 504m
	No. of Surgeries within Site Boundary (if any): 0
Town Centre	Distance: 13421m - Bourne Town Centre
	% Overlap with Site Boundary (if any):
Open Space	Distance: 142m - Aveland High School
	% Overlap with Site Boundary (if any): 0
TRANSPORTATION	
Bus Route	Distance: 250m
Bus Stop	Distance: 260m
	No. of Bus Stops within Site Boundary (if any): 0
Train Station	Distance: 10276m
	No. of Train Stations within Site Boundary (if any): 0

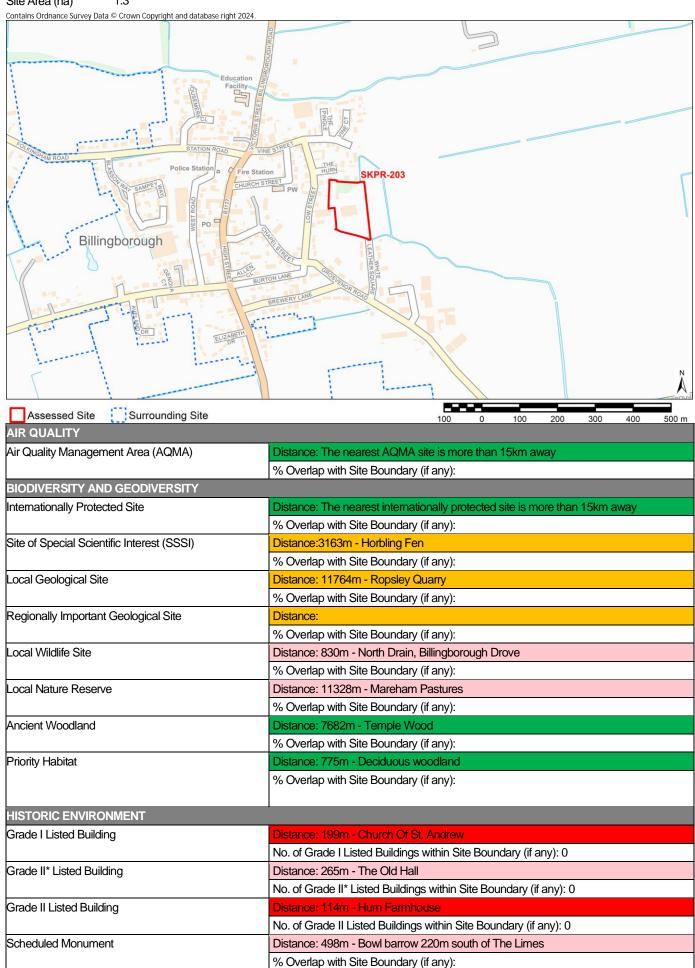
Notes:

\* Distances from sites to constraints have been calculated from a single point at the centre of each site boundary

\*\* % Overlaps and Point Counts have been generated using the full extent of the site boundary of each site

\*\*\* In cases where % Overlap is 0 this means the constraint is **adjacent** to the site. Sites with no overlaps will be left blank

Site Name Land at Hurn Farm, Billingborough



Conservation Area	Distance: 40m - Billingborough Conservation Area
	% Overlap with Site Boundary (if any): 0
Registered Park and Garden	Distance: 7591m - Aswarby Park
	% Overlap with Site Boundary (if any):
LANDSCAPE	
Tree Preservation Order (TPO)	Distance: 226m - 240- Billingborough
	No. of TPO's within Site Boundary (if any): 0
Flood Zone 2	Distance: 45
	% Overlap with Site Boundary (if any): 15
Flood Zone 3	Distance: 234
	% Overlap with Site Boundary (if any):
LAND, SOIL, AND WATER RESOURCES	
Agricultural Land Classification – Grade I	% Overlap with Site Boundary (if any): No Overlap with Grade 1 Agricultural Land
Agricultural Land Classification – Grade II	% Overlap with Site Boundary (if any): 100% - Overlap with Grade 2 Agricultural Land
Agricultural Land Classification – Grade III	% Overlap with Site Boundary (if any): No Overlap with Grade 3 Agricultural Land
Mineral Safeguarding Area	% Overlap with Site Boundary (if any):
Mineral Consultation Area	% Overlap with Site Boundary (if any):
River	Distance: 268m
	% Overlap with Site Boundary (if any):
Source Protection Zone	% Overlap with Site Boundary (if any): No overlap with Source Protection Zones
COMMUNITY WELLBEING	
Employment Site	Distance: 13704m - SKLP277
	% Overlap with Site Boundary (if any):
Primary Service - Shop	Distance: 337m
	No. of Shops within Site Boundary (if any): 0
Primary Service – Primary School	Distance: 397m
	No. of Primary Schools within Site Boundary (if any): 0
Primary Service – Secondary School/College	Distance: 13544m
	No. of Secondary Schools/Colleges within Site Boundary (if any): 0
Primary Service – Surgery	Distance: 225m
	No. of Surgeries within Site Boundary (if any): 0
Town Centre	Distance: 13895m - Bourne Town Centre
	% Overlap with Site Boundary (if any):
Open Space	Distance: 112m - Billingborough Parish Church and Glebeland
	% Overlap with Site Boundary (if any):
TRANSPORTATION	
Bus Route	Distance: 294m
Bus Stop	Distance: 310m
	No. of Bus Stops within Site Boundary (if any): 0
Train Station	Distance: 9745m
	No. of Train Stations within Site Boundary (if any): 0
Public Right of Way (PROW)	Distance: 65m - Currently taken off digitised copy of Definitive map not on Defi

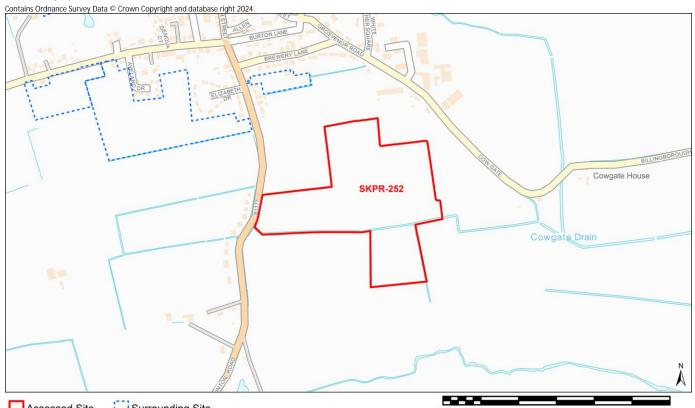
Notes:

\* Distances from sites to constraints have been calculated from a single point at the centre of each site boundary

\*\* % Overlaps and Point Counts have been generated using the full extent of the site boundary of each site

\*\*\* In cases where % Overlap is 0 this means the constraint is **adjacent** to the site. Sites with no overlaps will be left blank

Site Name Land East of the B1177 South of Billingborough



	N A
Assessed Site Surrounding Site	100 0 100 200 300 400 500 m
AIR QUALITY	100 0 100 200 100 100 000 11
Air Quality Management Area (AQMA)	Distance: The nearest AQMA site is more than 15km away
	% Overlap with Site Boundary (if any):
BIODIVERSITY AND GEODIVERSITY	
Internationally Protected Site	Distance: The nearest internationally protected site is more than 15km away
	% Overlap with Site Boundary (if any):
Site of Special Scientific Interest (SSSI)	Distance:3374m - Horbling Fen
	% Overlap with Site Boundary (if any):
Local Geological Site	Distance: 11941m - Ropsley Quarry
	% Overlap with Site Boundary (if any):
Regionally Important Geological Site	Distance:
	% Overlap with Site Boundary (if any):
Local Wildlife Site	Distance: 600m - North Drain, Billingborough Drove
	% Overlap with Site Boundary (if any):
Local Nature Reserve	Distance: 11919m - Mareham Pastures
	% Overlap with Site Boundary (if any):
Ancient Woodland	Distance: 7264m - Temple Wood
	% Overlap with Site Boundary (if any):
Priority Habitat	Distance: 821m - Deciduous woodland
	% Overlap with Site Boundary (if any):
HISTORIC ENVIRONMENT	
Grade I Listed Building	Distance: 717m - Church Of St. Andrew
	No. of Grade I Listed Buildings within Site Boundary (if any): 0
Grade II* Listed Building	Distance: 781m - The Old Hall
	No. of Grade II* Listed Buildings within Site Boundary (if any): 0
Grade II Listed Building	Distance: 324m - Mile Post
	No. of Grade II Listed Buildings within Site Boundary (if any): 0
Scheduled Monument	Distance: 1011m - Moated site NE of Sempringham House Farm
	% Overlap with Site Boundary (if any):

Conservation Area	Distance: 404m - Billingborough Conservation Area
	% Overlap with Site Boundary (if any):
Registered Park and Garden	Distance: 8079m - Aswarby Park
	% Overlap with Site Boundary (if any):
LANDSCAPE	
Tree Preservation Order (TPO)	Distance: 523m - 240- Billingborough
	No. of TPO's within Site Boundary (if any): 0
Flood Zone 2	Distance: 0
	% Overlap with Site Boundary (if any): 86
Flood Zone 3	Distance: 95
	% Overlap with Site Boundary (if any): 5
LAND, SOIL, AND WATER RESOURCES	
Agricultural Land Classification – Grade I	% Overlap with Site Boundary (if any): No Overlap with Grade 1 Agricultural Land
Agricultural Land Classification – Grade II	% Overlap with Site Boundary (if any): 100% - Overlap with Grade 2 Agricultural Land
Agricultural Land Classification – Grade III	% Overlap with Site Boundary (if any): No Overlap with Grade 3 Agricultural Land
Mineral Safeguarding Area	% Overlap with Site Boundary (if any):
Mineral Consultation Area	% Overlap with Site Boundary (if any):
River	Distance: 419m
	% Overlap with Site Boundary (if any):
Source Protection Zone	% Overlap with Site Boundary (if any): No overlap with Source Protection Zones
COMMUNITY WELLBEING	
COMMUNITY WELLBEING Employment Site	Distance: 13086m - SKLP277
	Distance: 13086m - SKLP277 % Overlap with Site Boundary (if any):
Employment Site	% Overlap with Site Boundary (if any):
Employment Site	% Overlap with Site Boundary (if any):  Distance: 539m
Employment Site  Primary Service - Shop	% Overlap with Site Boundary (if any):  Distance: 539m  No. of Shops within Site Boundary (if any): 0
Employment Site  Primary Service - Shop	% Overlap with Site Boundary (if any):  Distance: 539m  No. of Shops within Site Boundary (if any): 0  Distance: 969m
Employment Site  Primary Service - Shop  Primary Service - Primary School	% Overlap with Site Boundary (if any):  Distance: 539m  No. of Shops within Site Boundary (if any): 0  Distance: 969m  No. of Primary Schools within Site Boundary (if any): 0
Employment Site  Primary Service - Shop  Primary Service - Primary School	% Overlap with Site Boundary (if any):  Distance: 539m  No. of Shops within Site Boundary (if any): 0  Distance: 969m  No. of Primary Schools within Site Boundary (if any): 0  Distance: 12934m
Employment Site  Primary Service - Shop  Primary Service - Primary School  Primary Service - Secondary School/College	% Overlap with Site Boundary (if any):  Distance: 539m  No. of Shops within Site Boundary (if any): 0  Distance: 969m  No. of Primary Schools within Site Boundary (if any): 0  Distance: 12934m  No. of Secondary Schools/Colleges within Site Boundary (if any): 0
Employment Site  Primary Service - Shop  Primary Service - Primary School  Primary Service - Secondary School/College	% Overlap with Site Boundary (if any):  Distance: 539m  No. of Shops within Site Boundary (if any): 0  Distance: 969m  No. of Primary Schools within Site Boundary (if any): 0  Distance: 12934m  No. of Secondary Schools/Colleges within Site Boundary (if any): 0  Distance: 695m
Employment Site  Primary Service - Shop  Primary Service - Primary School  Primary Service - Secondary School/College  Primary Service - Surgery	% Overlap with Site Boundary (if any):  Distance: 539m  No. of Shops within Site Boundary (if any): 0  Distance: 969m  No. of Primary Schools within Site Boundary (if any): 0  Distance: 12934m  No. of Secondary Schools/Colleges within Site Boundary (if any): 0  Distance: 695m  No. of Surgeries within Site Boundary (if any): 0
Employment Site  Primary Service - Shop  Primary Service - Primary School  Primary Service - Secondary School/College  Primary Service - Surgery	% Overlap with Site Boundary (if any):  Distance: 539m  No. of Shops within Site Boundary (if any): 0  Distance: 969m  No. of Primary Schools within Site Boundary (if any): 0  Distance: 12934m  No. of Secondary Schools/Colleges within Site Boundary (if any): 0  Distance: 695m  No. of Surgeries within Site Boundary (if any): 0  Distance: 13289m - Bourne Town Centre
Employment Site  Primary Service - Shop  Primary Service - Primary School  Primary Service - Secondary School/College  Primary Service - Surgery  Town Centre	% Overlap with Site Boundary (if any):  Distance: 539m  No. of Shops within Site Boundary (if any): 0  Distance: 969m  No. of Primary Schools within Site Boundary (if any): 0  Distance: 12934m  No. of Secondary Schools/Colleges within Site Boundary (if any): 0  Distance: 695m  No. of Surgeries within Site Boundary (if any): 0  Distance: 13289m - Bourne Town Centre  % Overlap with Site Boundary (if any):
Employment Site  Primary Service - Shop  Primary Service - Primary School  Primary Service - Secondary School/College  Primary Service - Surgery  Town Centre	% Overlap with Site Boundary (if any):  Distance: 539m  No. of Shops within Site Boundary (if any): 0  Distance: 969m  No. of Primary Schools within Site Boundary (if any): 0  Distance: 12934m  No. of Secondary Schools/Colleges within Site Boundary (if any): 0  Distance: 695m  No. of Surgeries within Site Boundary (if any): 0  Distance: 13289m - Bourne Town Centre  % Overlap with Site Boundary (if any):  Distance: 547m - Billingborough Parish Church and Glebeland
Employment Site  Primary Service - Shop  Primary Service - Primary School  Primary Service - Secondary School/College  Primary Service - Surgery  Town Centre  Open Space	% Overlap with Site Boundary (if any):  Distance: 539m  No. of Shops within Site Boundary (if any): 0  Distance: 969m  No. of Primary Schools within Site Boundary (if any): 0  Distance: 12934m  No. of Secondary Schools/Colleges within Site Boundary (if any): 0  Distance: 695m  No. of Surgeries within Site Boundary (if any): 0  Distance: 13289m - Bourne Town Centre  % Overlap with Site Boundary (if any):  Distance: 547m - Billingborough Parish Church and Glebeland
Employment Site  Primary Service - Shop  Primary Service - Primary School  Primary Service - Secondary School/College  Primary Service - Surgery  Town Centre  Open Space  TRANSPORTATION	% Overlap with Site Boundary (if any):  Distance: 539m  No. of Shops within Site Boundary (if any): 0  Distance: 969m  No. of Primary Schools within Site Boundary (if any): 0  Distance: 12934m  No. of Secondary Schools/Colleges within Site Boundary (if any): 0  Distance: 695m  No. of Surgeries within Site Boundary (if any): 0  Distance: 13289m - Bourne Town Centre  % Overlap with Site Boundary (if any):  Distance: 547m - Billingborough Parish Church and Glebeland  % Overlap with Site Boundary (if any):
Employment Site  Primary Service - Shop  Primary Service - Primary School  Primary Service - Secondary School/College  Primary Service - Surgery  Town Centre  Open Space  TRANSPORTATION  Bus Route	% Overlap with Site Boundary (if any):  Distance: 539m  No. of Shops within Site Boundary (if any): 0  Distance: 969m  No. of Primary Schools within Site Boundary (if any): 0  Distance: 12934m  No. of Secondary Schools/Colleges within Site Boundary (if any): 0  Distance: 695m  No. of Surgeries within Site Boundary (if any): 0  Distance: 13289m - Bourne Town Centre  % Overlap with Site Boundary (if any):  Distance: 547m - Billingborough Parish Church and Glebeland  % Overlap with Site Boundary (if any):  Distance: 286m
Employment Site  Primary Service - Shop  Primary Service - Primary School  Primary Service - Secondary School/College  Primary Service - Surgery  Town Centre  Open Space  TRANSPORTATION  Bus Route	% Overlap with Site Boundary (if any):  Distance: 539m  No. of Shops within Site Boundary (if any): 0  Distance: 969m  No. of Primary Schools within Site Boundary (if any): 0  Distance: 12934m  No. of Secondary Schools/Colleges within Site Boundary (if any): 0  Distance: 695m  No. of Surgeries within Site Boundary (if any): 0  Distance: 13289m - Bourne Town Centre  % Overlap with Site Boundary (if any):  Distance: 547m - Billingborough Parish Church and Glebeland  % Overlap with Site Boundary (if any):  Distance: 286m  Distance: 455m
Employment Site  Primary Service - Shop  Primary Service - Primary School  Primary Service - Secondary School/College  Primary Service - Surgery  Town Centre  Open Space  TRANSPORTATION  Bus Route  Bus Stop	% Overlap with Site Boundary (if any):  Distance: 539m  No. of Shops within Site Boundary (if any): 0  Distance: 969m  No. of Primary Schools within Site Boundary (if any): 0  Distance: 12934m  No. of Secondary Schools/Colleges within Site Boundary (if any): 0  Distance: 695m  No. of Surgeries within Site Boundary (if any): 0  Distance: 13289m - Boume Town Centre  % Overlap with Site Boundary (if any):  Distance: 547m - Billingborough Parish Church and Glebeland  % Overlap with Site Boundary (if any):  Distance: 286m  Distance: 455m  No. of Bus Stops within Site Boundary (if any): 0

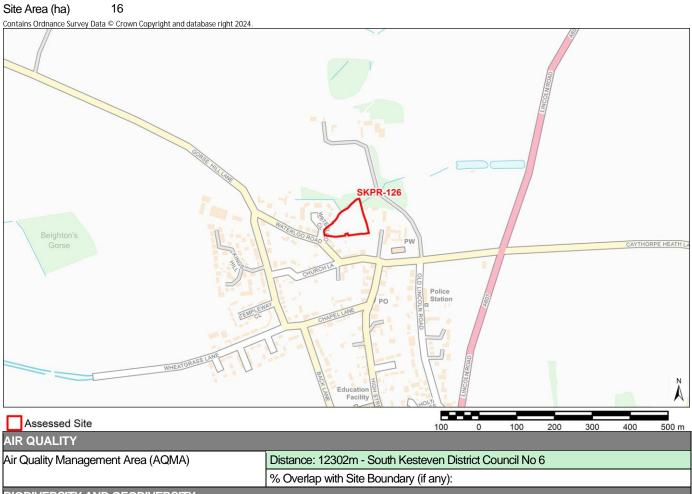
Notes:

\* Distances from sites to constraints have been calculated from a single point at the centre of each site boundary

\*\* % Overlaps and Point Counts have been generated using the full extent of the site boundary of each site

\*\*\* In cases where % Overlap is 0 this means the constraint is adjacent to the site. Sites with no overlaps will be left blank

Site Name Land to the east of Waterloo Close, Caythorpe



	HORN'S
Assessed Site	100 0 100 200 300 400 500 m
AIR QUALITY	
Air Quality Management Area (AQMA)	Distance: 12302m - South Kesteven District Council No 6
	% Overlap with Site Boundary (if any):
BIODIVERSITY AND GEODIVERSITY	
Internationally Protected Site	Distance: The nearest internationally protected site is more than 15km away
	% Overlap with Site Boundary (if any):
Site of Special Scientific Interest (SSSI)	Distance:5139m - High Dyke
	% Overlap with Site Boundary (if any):
Local Geological Site	Distance: 5417m - Sudbrook Sand and Gravel Pit
	% Overlap with Site Boundary (if any):
Regionally Important Geological Site	Distance:
	% Overlap with Site Boundary (if any):
Local Wildlife Site	Distance: 1320m - Frieston Ironstone Lakes
	% Overlap with Site Boundary (if any):
Local Nature Reserve	Distance: 13615m - Lollycocks Field
	% Overlap with Site Boundary (if any):
Ancient Woodland	Distance: 2962m - No Name Associated
	% Overlap with Site Boundary (if any):
Priority Habitat	Distance: 34m - Deciduous woodland
,	% Overlap with Site Boundary (if any): Deciduous woodland (0% Overlap)
HISTORIC ENVIRONMENT	
Grade I Listed Building	Distance: 149m - Parish Church Of St Vincent
	No. of Grade I Listed Buildings within Site Boundary (if any): 0
Grade II* Listed Building	Distance: 257m - Caythorpe Hall
	No. of Grade II* Listed Buildings within Site Boundary (if any): 0
Grade II Listed Building	Distance: 64m - Pigeoncote At Home Farm
	No. of Grade II Listed Buildings within Site Boundary (if any): 0
Scheduled Monument	Distance: 149m - Churchyard cross, St Vincent's churchyard
	% Overlap with Site Boundary (if any):

Conservation Area	Distance: 0m - Caythorpe Conservation Area
or nor validity from	% Overlap with Site Boundary (if any): 100
Registered Park and Garden	Distance: 1898m - Caythorpe Court
	% Overlap with Site Boundary (if any):
LANDSCAPE	, c c c c c c c c c c c c c c c c c c c
Tree Preservation Order (TPO)	Distance: 147m - 227- Caythorpe (Waterloo Road)
, ,	No. of TPO's within Site Boundary (if any): 0
Flood Zone 2	Distance: 1609
	% Overlap with Site Boundary (if any):
Flood Zone 3	Distance: 1612
	% Overlap with Site Boundary (if any):
LAND, SOIL, AND WATER RESOURCES	
Agricultural Land Classification – Grade I	% Overlap with Site Boundary (if any): No Overlap with Grade 1 Agricultural Land
Agricultural Land Classification – Grade II	% Overlap with Site Boundary (if any): No Overlap with Grade 2 Agricultural Land
Agricultural Land Classification – Grade III	% Overlap with Site Boundary (if any): 100% - Overlap with Grade 3 Agricultural Land
Mineral Safeguarding Area	% Overlap with Site Boundary (if any):
Mineral Consultation Area	% Overlap with Site Boundary (if any):
River	Distance: 5880m
	% Overlap with Site Boundary (if any):
Source Protection Zone	% Overlap with Site Boundary (if any): No overlap with Source Protection Zones
COMMUNITY WELLBEING	
Employment Site	Distance: 12848m - Roseland
	% Overlap with Site Boundary (if any):
Primary Service - Shop	Distance: 524m
	No. of Shops within Site Boundary (if any): 0
Primary Service – Primary School	Distance: 496m
	No. of Primary Schools within Site Boundary (if any): 0
Primary Service – Secondary School/College	No. of Primary Schools within Site Boundary (if any): 0  Distance: 11803m
Primary Service – Secondary School/College	
Primary Service – Secondary School/College  Primary Service – Surgery	Distance: 11803m
	No. of Secondary Schools/Colleges within Site Boundary (if any): 0
	Distance: 11803m  No. of Secondary Schools/Colleges within Site Boundary (if any): 0  Distance: 240m
Primary Service – Surgery	Distance: 11803m  No. of Secondary Schools/Colleges within Site Boundary (if any): 0  Distance: 240m  No. of Surgeries within Site Boundary (if any): 0
Primary Service – Surgery	Distance: 11803m  No. of Secondary Schools/Colleges within Site Boundary (if any): 0  Distance: 240m  No. of Surgeries within Site Boundary (if any): 0  Distance: 12668m - Grantham Town Centre
Primary Service – Surgery  Town Centre	Distance: 11803m  No. of Secondary Schools/Colleges within Site Boundary (if any): 0  Distance: 240m  No. of Surgeries within Site Boundary (if any): 0  Distance: 12668m - Grantham Town Centre  % Overlap with Site Boundary (if any):
Primary Service – Surgery  Town Centre	Distance: 11803m  No. of Secondary Schools/Colleges within Site Boundary (if any): 0  Distance: 240m  No. of Surgeries within Site Boundary (if any): 0  Distance: 12668m - Grantham Town Centre  % Overlap with Site Boundary (if any):  Distance: 115m - War Memorial
Primary Service – Surgery  Town Centre  Open Space	Distance: 11803m  No. of Secondary Schools/Colleges within Site Boundary (if any): 0  Distance: 240m  No. of Surgeries within Site Boundary (if any): 0  Distance: 12668m - Grantham Town Centre  % Overlap with Site Boundary (if any):  Distance: 115m - War Memorial
Primary Service – Surgery  Town Centre  Open Space  TRANSPORTATION	Distance: 11803m  No. of Secondary Schools/Colleges within Site Boundary (if any): 0  Distance: 240m  No. of Surgeries within Site Boundary (if any): 0  Distance: 12668m - Grantham Town Centre  % Overlap with Site Boundary (if any):  Distance: 115m - War Memorial  % Overlap with Site Boundary (if any):
Primary Service – Surgery  Town Centre  Open Space  TRANSPORTATION  Bus Route	Distance: 11803m  No. of Secondary Schools/Colleges within Site Boundary (if any): 0  Distance: 240m  No. of Surgeries within Site Boundary (if any): 0  Distance: 12668m - Grantham Town Centre  % Overlap with Site Boundary (if any):  Distance: 115m - War Memorial  % Overlap with Site Boundary (if any):  Distance: 398m
Primary Service – Surgery  Town Centre  Open Space  TRANSPORTATION  Bus Route	Distance: 11803m  No. of Secondary Schools/Colleges within Site Boundary (if any): 0  Distance: 240m  No. of Surgeries within Site Boundary (if any): 0  Distance: 12668m - Grantham Town Centre  % Overlap with Site Boundary (if any):  Distance: 115m - War Memorial  % Overlap with Site Boundary (if any):  Distance: 398m  Distance: 172m
Primary Service – Surgery  Town Centre  Open Space  TRANSPORTATION  Bus Route  Bus Stop	Distance: 11803m  No. of Secondary Schools/Colleges within Site Boundary (if any): 0  Distance: 240m  No. of Surgeries within Site Boundary (if any): 0  Distance: 12668m - Grantham Town Centre  % Overlap with Site Boundary (if any):  Distance: 115m - War Memorial  % Overlap with Site Boundary (if any):  Distance: 398m  Distance: 172m  No. of Bus Stops within Site Boundary (if any): 0

Notes:

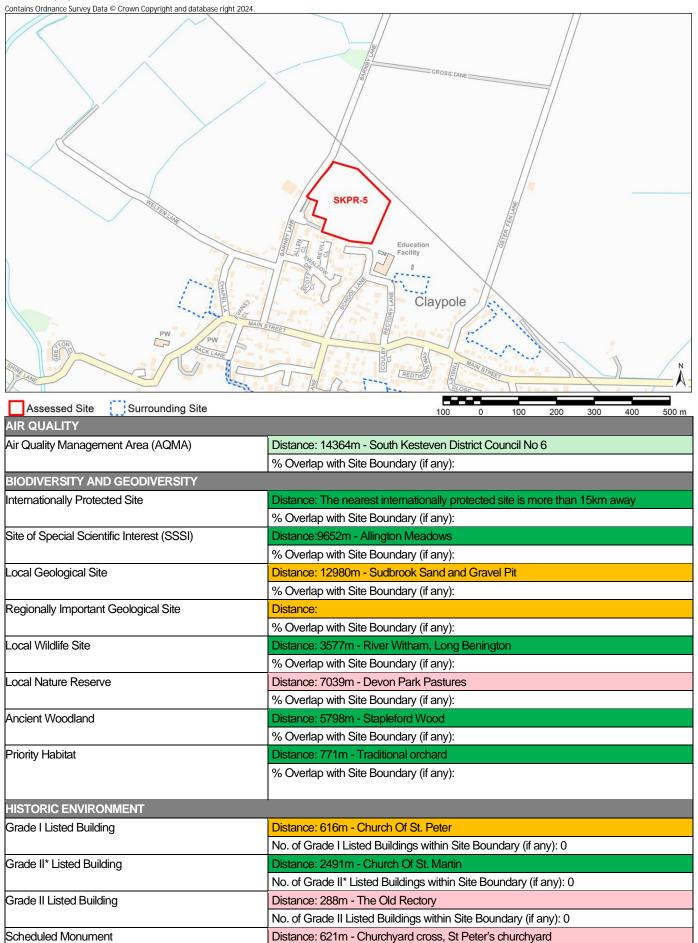
\* Distances from sites to constraints have been calculated from a single point at the centre of each site boundary

\*\* % Overlaps and Point Counts have been generated using the full extent of the site boundary of each site

\*\*\* In cases where % Overlap is 0 this means the constraint is **adjacent** to the site. Sites with no overlaps will be left blank

Site Name Barnby Lane

Site Area (ha) 3.01



% Overlap with Site Boundary (if any):

Conservation Area	Distance: 4414m - Westborough Conservation Area
	% Overlap with Site Boundary (if any):
Registered Park and Garden	Distance: 7051m - Marston Hall
	% Overlap with Site Boundary (if any):
LANDSCAPE	
Tree Preservation Order (TPO)	Distance: 308m - 331- Claypole Barnby, Chapel and Welfen Lanes
, ,	No. of TPO's within Site Boundary (if any): 0
Flood Zone 2	Distance: 336
	% Overlap with Site Boundary (if any):
Flood Zone 3	Distance: 338
	% Overlap with Site Boundary (if any):
LAND, SOIL, AND WATER RESOURCES	
Agricultural Land Classification – Grade I	% Overlap with Site Boundary (if any): No Overlap with Grade 1 Agricultural Land
Agricultural Land Classification – Grade II	% Overlap with Site Boundary (if any): No Overlap with Grade 2 Agricultural Land
Agricultural Land Classification – Grade III	% Overlap with Site Boundary (if any): 100% - Overlap with Grade 3 Agricultural Land
Mineral Safeguarding Area	% Overlap with Site Boundary (if any):
Mineral Consultation Area	% Overlap with Site Boundary (if any):
River	Distance: 791m
	% Overlap with Site Boundary (if any):
Source Protection Zone	% Overlap with Site Boundary (if any): No overlap with Source Protection Zones
COMMUNITY WELLBEING	
Employment Site	Distance: 7742m - Roseland
	% Overlap with Site Boundary (if any):
Primary Service - Shop	Distance: 431m
	No. of Shops within Site Boundary (if any): 0
Primary Service – Primary School	Distance: 192m
	No. of Primary Schools within Site Boundary (if any): 0
Primary Service – Secondary School/College	Distance: 13805m
	No. of Secondary Schools/Colleges within Site Boundary (if any): 0
Primary Service – Surgery	Distance: 4463m
	No. of Surgeries within Site Boundary (if any): 0
Town Centre	Distance: 14512m - Grantham Town Centre
	% Overlap with Site Boundary (if any):
Open Space	Distance: 96m - Claypole Recreation Ground
	% Overlap with Site Boundary (if any): 0
TRANSPORTATION	
Bus Route	Distance: 388m
Bus Stop	Distance: 371m
	No. of Bus Stops within Site Boundary (if any): 0
Train Station	Distance: 6832m
	No. of Train Stations within Site Boundary (if any): 0
Public Right of Way (PROW)	Distance: 3m - Claypole

Notes:

\* Distances from sites to constraints have been calculated from a single point at the centre of each site boundary

\*\* % Overlaps and Point Counts have been generated using the full extent of the site boundary of each site

\*\*\* In cases where % Overlap is 0 this means the constraint is **adjacent** to the site. Sites with no overlaps will be left blank

Site Name Land to the north of Doddington Lane, Claypole (Larger)

Site Area (ha) 1.2	
Contains Ordnance Survey Data © Crown Copyright and database right 2024.	
PW PW SACK LANE	Education Facility  Claypole  SKPR-51
	Sandhills
Assessed Site Surrounding Site AIR QUALITY	100 0 100 200 300 400 500 m
Air Quality Management Area (AQMA)	Distance: 13830m - South Kesteven District Council No 6
	% Overlap with Site Boundary (if any):
BIODIVERSITY AND GEODIVERSITY	
Internationally Protected Site	Distance: The nearest internationally protected site is more than 15km away
	% Overlap with Site Boundary (if any):
Site of Special Scientific Interest (SSSI)	Distance:9084m - Allington Meadows
Local Coolegical Cita	% Overlap with Site Boundary (if any):
Local Geological Site	Distance: 12709m - Sudbrook Sand and Gravel Pit
Designably beneatest Coolesian Cita	% Overlap with Site Boundary (if any):
Regionally Important Geological Site	Distance:
Local Wildlife Site	% Overlap with Site Boundary (if any):  Distance: 3115m - River Witham, Long Benington
Local Wilding Site	% Overlap with Site Boundary (if any):
Local Nature Reserve	Distance: 7364m - Devon Park Pastures
Local Fatalo Federal	% Overlap with Site Boundary (if any):
Ancient Woodland	Distance: 6361m - Stapleford Wood
THOO IT TYOUGHA	% Overlap with Site Boundary (if any):
Priority Habitat	Distance: 595m - Traditional orchard
, ,	% Overlap with Site Boundary (if any):
	1
HISTORIC ENVIRONMENT	
Grade I Listed Building	Distance: 594m - Church Of St. Peter
	No. of Grade I Listed Buildings within Site Boundary (if any): 0
Grade II* Listed Building	Distance: 2187m - Church Of St James
_	No. of Grade II* Listed Buildings within Site Boundary (if any): 0
Grade II Listed Building	Distance: 284m - The Paddocks And Attached Outbuilding
	No. of Grade II Listed Buildings within Site Boundary (if any): 0
Cahadulad Manumant	D
Scheduled Monument	Distance: 580m - Churchyard cross, St Peter's churchyard
Screduled Monument	% Overlap with Site Boundary (if any):

Conservation Area	Distance: 3845m - Westborough Conservation Area
	% Overlap with Site Boundary (if any):
Registered Park and Garden	Distance: 6562m - Marston Hall
	% Overlap with Site Boundary (if any):
LANDSCAPE	
Tree Preservation Order (TPO)	Distance: 433m - 331- Claypole Barnby, Chapel and Welfen Lanes
, ,	No. of TPO's within Site Boundary (if any): 0
Flood Zone 2	Distance: 603
	% Overlap with Site Boundary (if any):
Flood Zone 3	Distance: 613
	% Overlap with Site Boundary (if any):
LAND, SOIL, AND WATER RESOURCES	
Agricultural Land Classification – Grade I	% Overlap with Site Boundary (if any): No Overlap with Grade 1 Agricultural Land
Agricultural Land Classification – Grade II	% Overlap with Site Boundary (if any): No Overlap with Grade 2 Agricultural Land
Agricultural Land Classification – Grade III	% Overlap with Site Boundary (if any): 100% - Overlap with Grade 3 Agricultural Land
Mineral Safeguarding Area	% Overlap with Site Boundary (if any):
Mineral Consultation Area	% Overlap with Site Boundary (if any):
River	Distance: 820m
	% Overlap with Site Boundary (if any):
Source Protection Zone	% Overlap with Site Boundary (if any): No overlap with Source Protection Zones
COMMUNITY WELLBEING	
Employment Site	Distance: 7227m - Roseland
	% Overlap with Site Boundary (if any):
Primary Service - Shop	Distance: 423m
	No. of Shops within Site Boundary (if any): 0
Primary Service – Primary School	Distance: 398m
	No. of Primary Schools within Site Boundary (if any): 0
Primary Service – Secondary School/College	Distance: 13272m
	No. of Secondary Schools/Colleges within Site Boundary (if any): 0
Primary Service – Surgery	Distance: 3975m
	No. of Surgeries within Site Boundary (if any): 0
Town Centre	Distance: 13970m - Grantham Town Centre
	% Overlap with Site Boundary (if any):
Open Space	Distance: 63m
	% Overlap with Site Boundary (if any): 0
TRANSPORTATION	
Bus Route	Distance: 120m
Bus Stop	Distance: 251m
	No. of Bus Stops within Site Boundary (if any): 0
Train Station	Distance: 7307m
	No. of Train Stations within Site Boundary (if any): 0
Public Right of Way (PROW)	Distance: 66m - Claypole

Notes:

\* Distances from sites to constraints have been calculated from a single point at the centre of each site boundary

\*\* % Overlaps and Point Counts have been generated using the full extent of the site boundary of each site

\*\*\* In cases where % Overlap is 0 this means the constraint is adjacent to the site. Sites with no overlaps will be left blank

Site Name Land at Doddington Lane

Assessed Site Surrounding Site SKPR-54  Assessed Site Surrounding Site Surrounding Site Site Surrounding Site Site Site Site Site Site Site Site		Site Area (ha) 2.9
Assessed Site Surrounding Site  AIR QUALITY  Air Quality Management Area (AQMA)  Distance: 13761m - South Kesteven District Council No 6 % Overlap with Site Boundary (if any):  BIODIVERSITY AND GEODIVERSITY  Internationally Protected Site  Distance: The nearest internationally protected site is more than 15km away % Overlap with Site Boundary (if any):  Site of Special Scientific Interest (SSSI)  Distance: 9042m - Allington Meadows % Overlap with Site Boundary (if any):  Local Geological Site  Distance: 12594m - Sudbrook Sand and Gravel Pit % Overlap with Site Boundary (if any):  Distance: 42594m - Sudbrook Sand and Gravel Pit % Overlap with Site Boundary (if any):  Local Wildlife Site  Distance: 3166m - River Witham, Long Benington % Overlap with Site Boundary (if any):  Local Nature Reserve  Distance: 7473m - Devon Park Pastures % Overlap with Site Boundary (if any):  Ancient Woodland  Distance: 6373m - Stapleford Wood % Overlap with Site Boundary (if any):  Distance: 488m - Traditional orchard % Overlap with Site Boundary (if any):  Distance: 488m - Traditional orchard % Overlap with Site Boundary (if any):  Distance: 488m - Traditional orchard % Overlap with Site Boundary (if any):  Distance: 1250 - Church Of St. Peter No. of Grade I Listed Building Distance: 2181m - Church Of St. James	STUBTON E	Contains Ordnance Survey Data © Crown Copyright and database right 2024.  PW PW  PACK LANE  PW  PW  PACK LANE  PW  PW  PW  PW  PW  PW  PW  PW  PW  P
Alsesesed Site Surrounding Site 100 0 100 200 300 400  AlR QUALITY  Air Quality Management Area (AQMA)  Distance: 13761m - South Kesteven District Council No 6 % Overlap with Site Boundary (if any):  BIODIVERSITY AND GEODIVERSITY  Internationally Protected Site  Distance: The nearest internationally protected site is more than 15km away % Overlap with Site Boundary (if any):  Site of Special Scientific Interest (SSSI)  Distance: 9042m - Allington Meadows % Overlap with Site Boundary (if any):  Local Geological Site  Distance: 12594m - Sudbrook Sand and Gravel Pit % Overlap with Site Boundary (if any):  Local Wildlife Site  Distance: 3166m - River Witharm, Long Benington % Overlap with Site Boundary (if any):  Local Nature Reserve  Distance: 7473m - Devon Park Pastures % Overlap with Site Boundary (if any):  Ancient Woodland  Distance: 6373m - Stapleford Wood % Overlap with Site Boundary (if any):  Priority Habitat  Distance: 488m - Traditional orchard % Overlap with Site Boundary (if any):  HISTORIC ENVIRONMENT  Grade I Listed Building  Distance: 710m - Church Of St. Peter No. of Grade I Listed Buildings within Site Boundary (if any): 0  Distance: 2181m - Church Of St James	<b>A</b>	
Air Quality Management Area (AQMA)  Distance: 13761m - South Kesteven District Council No 6 % Overlap with Site Boundary (if any):  Distance: The nearest internationally protected site is more than 15km away % Overlap with Site Boundary (if any):  Site of Special Scientific Interest (SSSI)  Distance: 9042m - Allington Meadows % Overlap with Site Boundary (if any):  Local Geological Site  Distance: 12594m - Sudbrook Sand and Gravel Pit % Overlap with Site Boundary (if any):  Regionally Important Geological Site  Distance: % Overlap with Site Boundary (if any):  Local Wildlife Site  Distance: 3166m - River Witham, Long Benington % Overlap with Site Boundary (if any):  Local Nature Reserve  Distance: 7473m - Devon Park Pastures % Overlap with Site Boundary (if any):  Ancient Woodland  Distance: 6373m - Stapleford Wood % Overlap with Site Boundary (if any):  Distance: 488m - Traditional orchard % Overlap with Site Boundary (if any):  Distance: 488m - Traditional orchard % Overlap with Site Boundary (if any):  Distance: 710m - Church Of St. Peter No. of Grade I Listed Building within Site Boundary (if any): 0  Grade II* Listed Building Distance: 2181m - Church Of St James		
We of the power	LIK I DI LI LO TINI O	
Internationally Protected Site  Distance: The nearest internationally protected site is more than 15km away % Overlap with Site Boundary (if any):  Distance:9042m - Allington Meadows % Overlap with Site Boundary (if any):  Distance:9042m - Allington Meadows % Overlap with Site Boundary (if any):  Local Geological Site  Distance: 12594m - Sudbrook Sand and Gravel Pit % Overlap with Site Boundary (if any):  Regionally Important Geological Site  Distance: % Overlap with Site Boundary (if any):  Local Wildlife Site  Distance: 3166m - River Witharn, Long Benington % Overlap with Site Boundary (if any):  Local Nature Reserve  Distance: 7473m - Devon Park Pastures % Overlap with Site Boundary (if any):  Distance: 6373m - Stapleford Wood % Overlap with Site Boundary (if any):  Distance: 6373m - Traditional orchard % Overlap with Site Boundary (if any):  Distance: 488m - Traditional orchard % Overlap with Site Boundary (if any):  Distance: 488m - Traditional orchard % Overlap with Site Boundary (if any):  Distance: 710m - Church Of St. Peter No. of Grade I Listed Building within Site Boundary (if any): 0  Distance: 2181m - Church Of St James		Air Quality Management Area (AQMA)
Internationally Protected Site  Distance: The nearest internationally protected site is more than 15km away % Overlap with Site Boundary (if any):  Distance: 9042m - Allington Meadows % Overlap with Site Boundary (if any):  Local Geological Site  Distance: 12594m - Sudbrook Sand and Gravel Pit % Overlap with Site Boundary (if any):  Regionally Important Geological Site  Distance: % Overlap with Site Boundary (if any):  Local Wildlife Site  Distance: 3166m - River Witham, Long Benington % Overlap with Site Boundary (if any):  Local Nature Reserve  Distance: 7473m - Devon Park Pastures % Overlap with Site Boundary (if any):  Ancient Woodland  Distance: 6373m - Stapleford Wood % Overlap with Site Boundary (if any):  Priority Habitat  Distance: 488m - Traditional orchard % Overlap with Site Boundary (if any):  Distance: 488m - Traditional orchard % Overlap with Site Boundary (if any):  Distance: 710m - Church Of St. Peter No. of Grade I Listed Buildings within Site Boundary (if any): 0  Distance: 2181m - Church Of St James	ndary (ir any):	DIADIVEDCITY AND RESPUEDCITY
% Overlap with Site Boundary (if any):  Site of Special Scientific Interest (SSSI)  Distance:9042m - Allington Meadows % Overlap with Site Boundary (if any):  Local Geological Site  Distance: 12594m - Sudbrook Sand and Gravel Pit % Overlap with Site Boundary (if any):  Regionally Important Geological Site  Distance: % Overlap with Site Boundary (if any):  Local Wildlife Site  Distance: 3166m - River Witham, Long Benington % Overlap with Site Boundary (if any):  Local Nature Reserve  Distance: 7473m - Devon Park Pastures % Overlap with Site Boundary (if any):  Ancient Woodland  Distance: 6373m - Stapleford Wood % Overlap with Site Boundary (if any):  Priority Habitat  Distance: 488m - Traditional orchard % Overlap with Site Boundary (if any):  HISTORIC ENVIRONMENT  Grade I Listed Building  Distance: 710m - Church Of St. Peter No. of Grade I Listed Buildings within Site Boundary (if any): 0  Distance: 2181m - Church Of St James	cornationally protected site is more than 4.51 as sure	
Site of Special Scientific Interest (SSSI)  Distance: 9042m - Allington Meadows % Overlap with Site Boundary (if any):  Distance: 12594m - Sudbrook Sand and Gravel Pit % Overlap with Site Boundary (if any):  Regionally Important Geological Site  Distance: % Overlap with Site Boundary (if any):  Local Wildlife Site  Distance: 3166m - River Witharm, Long Benington % Overlap with Site Boundary (if any):  Local Nature Reserve  Distance: 7473m - Devon Park Pastures % Overlap with Site Boundary (if any):  Ancient Woodland  Distance: 6373m - Stapleford Wood % Overlap with Site Boundary (if any):  Priority Habitat  Distance: 488m - Traditional orchard % Overlap with Site Boundary (if any):  HISTORIC ENVIRONMENT  Grade I Listed Building  Distance: 710m - Church Of St. Peter No. of Grade I Listed Buildings within Site Boundary (if any): 0  Distance: 2181m - Church Of St James		internationally Protected Site
% Overlap with Site Boundary (if any):   Local Geological Site		Site of Special Scientific Interest (SSSI)
Local Geological Site  Distance: 12594m - Sudbrook Sand and Gravel Pit % Overlap with Site Boundary (if any):  Distance: % Overlap with Site Boundary (if any):  Local Wildlife Site  Distance: 3166m - River Witham, Long Benington % Overlap with Site Boundary (if any):  Local Nature Reserve  Distance: 7473m - Devon Park Pastures % Overlap with Site Boundary (if any):  Ancient Woodland  Distance: 6373m - Stapleford Wood % Overlap with Site Boundary (if any):  Priority Habitat  Distance: 488m - Traditional orchard % Overlap with Site Boundary (if any):  HISTORIC ENVIRONMENT  Grade I Listed Building  Distance: 710m - Church Of St. Peter No. of Grade I Listed Buildings within Site Boundary (if any): 0  Distance: 2181m - Church Of St James		Site of openial coloritino interest (0001)
% Overlap with Site Boundary (if any):   Regionally Important Geological Site   Distance:     % Overlap with Site Boundary (if any):     Local Wildlife Site   Distance: 3166m - River Witham, Long Benington     % Overlap with Site Boundary (if any):     Local Nature Reserve   Distance: 7473m - Devon Park Pastures     % Overlap with Site Boundary (if any):     Ancient Woodland   Distance: 6373m - Stapleford Wood     % Overlap with Site Boundary (if any):     Priority Habitat   Distance: 488m - Traditional orchard     % Overlap with Site Boundary (if any):     HISTORIC ENVIRONMENT     Grade I Listed Building   Distance: 710m - Church Of St. Peter     No. of Grade I Listed Buildings within Site Boundary (if any): 0     Grade II* Listed Building   Distance: 2181m - Church Of St James     Distance: 2181m - Ch		Local Geological Site
Regionally Important Geological Site  Distance: % Overlap with Site Boundary (if any):  Local Wildlife Site  Distance: 3166m - River Witham, Long Benington % Overlap with Site Boundary (if any):  Local Nature Reserve  Distance: 7473m - Devon Park Pastures % Overlap with Site Boundary (if any):  Ancient Woodland  Distance: 6373m - Stapleford Wood % Overlap with Site Boundary (if any):  Priority Habitat  Distance: 488m - Traditional orchard % Overlap with Site Boundary (if any):  HISTORIC ENVIRONMENT  Grade I Listed Building  Distance: 710m - Church Of St. Peter No. of Grade I Listed Buildings within Site Boundary (if any): 0  Grade II* Listed Building  Distance: 2181m - Church Of St James		
% Overlap with Site Boundary (if any):  Local Wildlife Site  Distance: 3166m - River Witham, Long Benington % Overlap with Site Boundary (if any):  Local Nature Reserve  Distance: 7473m - Devon Park Pastures % Overlap with Site Boundary (if any):  Ancient Woodland  Distance: 6373m - Stapleford Wood % Overlap with Site Boundary (if any):  Priority Habitat  Distance: 488m - Traditional orchard % Overlap with Site Boundary (if any):  HISTORIC ENVIRONMENT  Grade I Listed Building  Distance: 710m - Church Of St. Peter No. of Grade I Listed Buildings within Site Boundary (if any): 0  Distance: 2181m - Church Of St James		Regionally Important Geological Site
% Overlap with Site Boundary (if any):  Local Nature Reserve  Distance: 7473m - Devon Park Pastures % Overlap with Site Boundary (if any):  Ancient Woodland  Distance: 6373m - Stapleford Wood % Overlap with Site Boundary (if any):  Priority Habitat  Distance: 488m - Traditional orchard % Overlap with Site Boundary (if any):  HISTORIC ENVIRONMENT  Grade I Listed Building  Distance: 710m - Church Of St. Peter No. of Grade I Listed Buildings within Site Boundary (if any): 0  Grade II* Listed Building  Distance: 2181m - Church Of St James	ndary (if any):	
Local Nature Reserve  Distance: 7473m - Devon Park Pastures % Overlap with Site Boundary (if any):  Ancient Woodland  Distance: 6373m - Stapleford Wood % Overlap with Site Boundary (if any):  Priority Habitat  Distance: 488m - Traditional orchard % Overlap with Site Boundary (if any):  HISTORIC ENVIRONMENT  Grade I Listed Building  Distance: 710m - Church Of St. Peter No. of Grade I Listed Buildings within Site Boundary (if any): 0  Grade II* Listed Building  Distance: 2181m - Church Of St James	Witham, Long Benington	Local Wildlife Site
% Overlap with Site Boundary (if any):  Ancient Woodland  Distance: 6373m - Stapleford Wood % Overlap with Site Boundary (if any):  Priority Habitat  Distance: 488m - Traditional orchard % Overlap with Site Boundary (if any):  HISTORIC ENVIRONMENT  Grade I Listed Building  Distance: 710m - Church Of St. Peter No. of Grade I Listed Buildings within Site Boundary (if any): 0  Grade II* Listed Building  Distance: 2181m - Church Of St James	ndary (if any):	
Ancient Woodland  Distance: 6373m - Stapleford Wood % Overlap with Site Boundary (if any):  Distance: 488m - Traditional orchard % Overlap with Site Boundary (if any):  HISTORIC ENVIRONMENT  Grade I Listed Building  Distance: 710m - Church Of St. Peter No. of Grade I Listed Buildings within Site Boundary (if any): 0  Grade II* Listed Building  Distance: 2181m - Church Of St James		Local Nature Reserve
% Overlap with Site Boundary (if any):  Priority Habitat  Distance: 488m - Traditional orchard % Overlap with Site Boundary (if any):  HISTORIC ENVIRONMENT  Grade I Listed Building  Distance: 710m - Church Of St. Peter No. of Grade I Listed Buildings within Site Boundary (if any): 0  Grade II* Listed Building  Distance: 2181m - Church Of St James		
Priority Habitat  Distance: 488m - Traditional orchard % Overlap with Site Boundary (if any):  HISTORIC ENVIRONMENT  Grade I Listed Building  Distance: 710m - Church Of St. Peter No. of Grade I Listed Buildings within Site Boundary (if any): 0  Grade II* Listed Building  Distance: 2181m - Church Of St James		Ancient Woodland
% Overlap with Site Boundary (if any):  HISTORIC ENVIRONMENT  Grade I Listed Building  Distance: 710m - Church Of St. Peter  No. of Grade I Listed Buildings within Site Boundary (if any): 0  Grade II* Listed Building  Distance: 2181m - Church Of St James		
HISTORIC ENVIRONMENT  Grade I Listed Building  Distance: 710m - Church Of St. Peter  No. of Grade I Listed Buildings within Site Boundary (if any): 0  Grade II* Listed Building  Distance: 2181m - Church Of St James		Priority Habitat
Grade I Listed Building  Distance: 710m - Church Of St. Peter  No. of Grade I Listed Buildings within Site Boundary (if any): 0  Grade II* Listed Building  Distance: 2181m - Church Of St James	ndary (if any):	
Grade I Listed Building  Distance: 710m - Church Of St. Peter  No. of Grade I Listed Buildings within Site Boundary (if any): 0  Grade II* Listed Building  Distance: 2181m - Church Of St James		LISTODIC ENVIDONMENT
No. of Grade I Listed Buildings within Site Boundary (if any): 0  Grade II* Listed Building  Distance: 2181m - Church Of St James	Of St. Pater	
Grade II* Listed Building  Distance: 2181m - Church Of St James		Drade i Listed Dullding
		Grade II* Listed Building
No. of Grade II* Listed Buildings within Site Boundary (if any): 0		Craco II Liotod Dalidii Ig
Grade II Listed Building  Distance: 222m - Barn To Rear Of Station Farmhouse, Facing Town Street		Grade II Listed Building
No. of Grade II Listed Buildings within Site Boundary (if any): 0		
Scheduled Monument Distance: 696m - Churchyard cross, St Peter's churchyard		Scheduled Monument
% Overlap with Site Boundary (if any):	-	

Conservation Area	Distance: 3828m - Westborough Conservation Area
	% Overlap with Site Boundary (if any):
Registered Park and Garden	Distance: 6476m - Marston Hall
	% Overlap with Site Boundary (if any):
LANDSCAPE	
Tree Preservation Order (TPO)	Distance: 534m - 331- Claypole Barnby, Chapel and Welfen Lanes
	No. of TPO's within Site Boundary (if any): 0
Flood Zone 2	Distance: 711
	% Overlap with Site Boundary (if any):
Flood Zone 3	Distance: 721
	% Overlap with Site Boundary (if any):
LAND, SOIL, AND WATER RESOURCES	
Agricultural Land Classification – Grade I	% Overlap with Site Boundary (if any): No Overlap with Grade 1 Agricultural Land
Agricultural Land Classification – Grade II	% Overlap with Site Boundary (if any): No Overlap with Grade 2 Agricultural Land
Agricultural Land Classification – Grade III	% Overlap with Site Boundary (if any): 100% - Overlap with Grade 3 Agricultural Land
Mineral Safeguarding Area	% Overlap with Site Boundary (if any):
Mineral Consultation Area	% Overlap with Site Boundary (if any):
River	Distance: 937m
	% Overlap with Site Boundary (if any):
Source Protection Zone	% Overlap with Site Boundary (if any): No overlap with Source Protection Zones
COMMUNITY WELLBEING	
Employment Site	Distance: 7250m - Roseland
	% Overlap with Site Boundary (if any):
Primary Service - Shop	Distance: 531m
	No. of Shops within Site Boundary (if any): 0
Primary Service – Primary School	Distance: 425m
	No. of Primary Schools within Site Boundary (if any): 0
Primary Service – Secondary School/College	Distance: 13203m
	No. of Secondary Schools/Colleges within Site Boundary (if any): 0
Primary Service – Surgery	Distance: 4014m
	No. of Surgeries within Site Boundary (if any): 0
Town Centre	Distance: 13905m - Grantham Town Centre
	% Overlap with Site Boundary (if any):
Open Space	Distance: 150m
	% Overlap with Site Boundary (if any):
TRANSPORTATION	
Bus Route	Distance: 154m
Bus Stop	Distance: 342m
	No. of Bus Stops within Site Boundary (if any): 0
Train Station	Distance: 7394m
	No. of Train Stations within Site Boundary (if any): 0
Public Right of Way (PROW)	Distance: 43m - Claypole

Notes:

\* Distances from sites to constraints have been calculated from a single point at the centre of each site boundary

\*\* % Overlaps and Point Counts have been generated using the full extent of the site boundary of each site

\*\*\* In cases where % Overlap is 0 this means the constraint is adjacent to the site. Sites with no overlaps will be left blank

Site Name Land to the east of Rectory Lane, Claypole

Site Area (ha) 0.4	
Contains Ordnance Survey Data © Crown Copyright and database right 2024.	
Contains Ordnance Survey Data © Crown Copyright and database right 2024.	Education Facility SKPR-125 Claypole
The state of the s	SONTAND
/	Ž
Assessed Site Surrounding Site	
AIR QUALITY	100 0 100 200 300 400 500 m
Air Quality Management Area (AQMA)	Distance: 14103m - South Kesteven District Council No 6
	% Overlap with Site Boundary (if any):
BIODIVERSITY AND GEODIVERSITY	
Internationally Protected Site	Distance: The nearest internationally protected site is more than 15km away
	% Overlap with Site Boundary (if any):
Site of Special Scientific Interest (SSSI)	Distance:9413m - Allington Meadows
	% Overlap with Site Boundary (if any):
Local Geological Site	Distance: 12744m - Sudbrook Sand and Gravel Pit
	% Overlap with Site Boundary (if any):
Regionally Important Geological Site	Distance:
	% Overlap with Site Boundary (if any):
Local Wildlife Site	Distance: 3477m - River Witham, Long Benington
	% Overlap with Site Boundary (if any):
Local Nature Reserve	Distance: 7283m - Devon Park Pastures
	% Overlap with Site Boundary (if any):
Ancient Woodland	Distance: 5996m - Stapleford Wood
	% Overlap with Site Boundary (if any):
Priority Habitat	Distance: 521m - Traditional orchard
	% Overlap with Site Boundary (if any):
HISTORIC ENVIRONMENT	
Grade I Listed Building	Distance: 683m - Church Of St. Peter
	No. of Grade I Listed Buildings within Site Boundary (if any): 0
Grade II* Listed Building	Distance: 2284m - Church Of St. Martin
	No. of Grade II* Listed Buildings within Site Boundary (if any): 0
Grade II Listed Building	Distance: 57m - The Old Rectory
, and the second	No. of Grade II Listed Buildings within Site Boundary (if any): 0
Scheduled Monument	Distance: 680m - Churchyard cross, St Peter's churchyard
	% Overlap with Site Boundary (if any):

Conservation Area	Distance: 4205m - Westborough Conservation Area
	% Overlap with Site Boundary (if any):
Registered Park and Garden	Distance: 6783m - Marston Hall
	% Overlap with Site Boundary (if any):
LANDSCAPE	
Tree Preservation Order (TPO)	Distance: 428m - 331- Claypole Bamby, Chapel and Welfen Lanes
,	No. of TPO's within Site Boundary (if any): 0
Flood Zone 2	Distance: 599
	% Overlap with Site Boundary (if any):
Flood Zone 3	Distance: 602
	% Overlap with Site Boundary (if any):
LAND, SOIL, AND WATER RESOURCES	
Agricultural Land Classification – Grade I	% Overlap with Site Boundary (if any): No Overlap with Grade 1 Agricultural Land
Agricultural Land Classification – Grade II	% Overlap with Site Boundary (if any): No Overlap with Grade 2 Agricultural Land
Agricultural Land Classification – Grade III	% Overlap with Site Boundary (if any): 100% - Overlap with Grade 3 Agricultural Land
Mineral Safeguarding Area	% Overlap with Site Boundary (if any):
Mineral Consultation Area	% Overlap with Site Boundary (if any):
River	Distance: 978m
	% Overlap with Site Boundary (if any):
Source Protection Zone	% Overlap with Site Boundary (if any): No overlap with Source Protection Zones
COMMUNITY WELLBEING	
Employment Site	Distance: 7602m - Roseland
	% Overlap with Site Boundary (if any):
Primary Service - Shop	Distance: 467m
	No. of Shops within Site Boundary (if any): 0
Primary Service – Primary School	Distance: 90m
	No. of Primary Schools within Site Boundary (if any): 0
Primary Service – Secondary School/College	Distance: 13543m
	No. of Secondary Schools/Colleges within Site Boundary (if any): 0
Primary Service – Surgery	Distance: 4344m
	No. of Surgeries within Site Boundary (if any): 0
Town Centre	Distance: 14253m - Grantham Town Centre
	% Overlap with Site Boundary (if any):
Open Space	Distance: 20m - Claypole Recreation Ground
	% Overlap with Site Boundary (if any):
TRANSPORTATION	
Bus Route	Distance: 190m
Bus Stop	Distance: 292m
	No. of Bus Stops within Site Boundary (if any): 0
Train Station	Distance: 7100m
	No. of Train Stations within Site Boundary (if any): 0
Public Right of Way (PROW)	Distance: 114m - Claypole

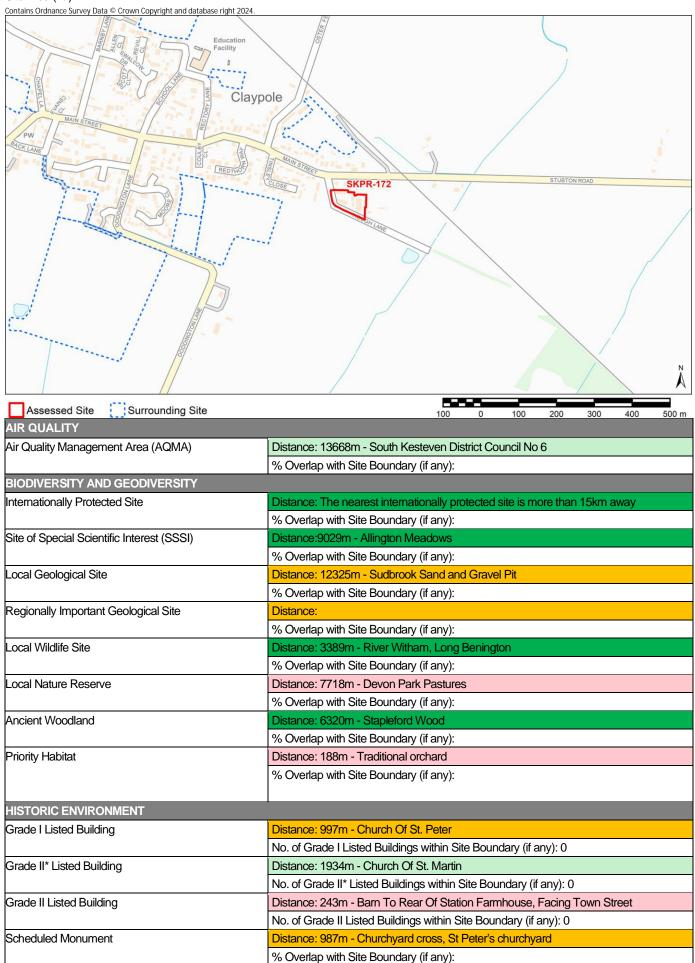
Notes:

\* Distances from sites to constraints have been calculated from a single point at the centre of each site boundary

\*\* % Overlaps and Point Counts have been generated using the full extent of the site boundary of each site

\*\*\* In cases where % Overlap is 0 this means the constraint is **adjacent** to the site. Sites with no overlaps will be left blank

Site Name The Grove Farm 150 Main Street



Conservation Area	Distance: 3895m - Westborough Conservation Area
	% Overlap with Site Boundary (if any):
Registered Park and Garden	Distance: 6330m - Marston Hall
	% Overlap with Site Boundary (if any):
LANDSCAPE	, , , , , , , , , , , , , , , , , , ,
Tree Preservation Order (TPO)	Distance: 787m - 331- Claypole Bamby, Chapel and Welfen Lanes
	No. of TPO's within Site Boundary (if any): 0
Flood Zone 2	Distance: 676
	% Overlap with Site Boundary (if any):
Flood Zone 3	Distance: 758
	% Overlap with Site Boundary (if any):
LAND, SOIL, AND WATER RESOURCES	
Agricultural Land Classification – Grade I	% Overlap with Site Boundary (if any): No Overlap with Grade 1 Agricultural Land
Agricultural Land Classification – Grade II	% Overlap with Site Boundary (if any): No Overlap with Grade 2 Agricultural Land
Agricultural Land Classification – Grade III	% Overlap with Site Boundary (if any): 100% - Overlap with Grade 3 Agricultural Land
Mineral Safeguarding Area	% Overlap with Site Boundary (if any):
Mineral Consultation Area	% Overlap with Site Boundary (if any):
River	Distance: 1245m
	% Overlap with Site Boundary (if any):
Source Protection Zone	% Overlap with Site Boundary (if any): No overlap with Source Protection Zones
COMMUNITY WELLBEING	
Employment Site	Distance: 7405m - Roseland
	% Overlap with Site Boundary (if any):
Primary Service - Shop	Distance: 799m
	No. of Shops within Site Boundary (if any): 0
Primary Service – Primary School	Distance: 542m
	No. of Primary Schools within Site Boundary (if any): 0
Primary Service – Secondary School/College	Distance: 13107m
	No. of Secondary Schools/Colleges within Site Boundary (if any): 0
Primary Service – Surgery	Distance: 4212m
	No. of Surgeries within Site Boundary (if any): 0
Town Centre	Distance: 13824m - Grantham Town Centre
	% Overlap with Site Boundary (if any):
Open Space	Distance: 395m
	% Overlap with Site Boundary (if any):
TRANSPORTATION	
Bus Route	Distance: 42m
Bus Stop	Distance: 593m
	No. of Bus Stops within Site Boundary (if any): 0
Train Station	Distance: 7557m
	No. of Train Stations within Site Boundary (if any): 0
Public Right of Way (PROW)	Distance: 30m - South East Claypole

Notes:

\* Distances from sites to constraints have been calculated from a single point at the centre of each site boundary

\*\* % Overlaps and Point Counts have been generated using the full extent of the site boundary of each site

\*\*\* In cases where % Overlap is 0 this means the constraint is **adjacent** to the site. Sites with no overlaps will be left blank

Site Name Land off Chapel Lane Claypole

Contains Ordnance Survey Data © Crown Copyright and database right 20	24
contains ordinance survey varia & crown copyright and database right 20	
	Education Facility
	SKPR-188
	Claypole
	PW MAIN STREET
TON BE OF THE PERSON OF THE PE	PW PW SACKLAND
STIRE: 131	The state of the s
- Anne	CLOSE CLOSE
\\ \\	N
Assessed Site Surrounding Site	100 0 100 200 300 400 500 m
AIR QUALITY	100 0 100 200 300 400 300 111
Air Quality Management Area (AQMA)	Distance: 14330m - South Kesteven District Council No 6
	% Overlap with Site Boundary (if any):
BIODIVERSITY AND GEODIVERSITY	
Internationally Protected Site	Distance: The nearest internationally protected site is more than 15km away
	% Overlap with Site Boundary (if any):
Site of Special Scientific Interest (SSSI)	Distance:9508m - Allington Meadows
	% Overlap with Site Boundary (if any):
Local Geological Site	Distance: 13258m - Sudbrook Sand and Gravel Pit
	% Overlap with Site Boundary (if any):
Regionally Important Geological Site	Distance:
L LASTHY O'	% Overlap with Site Boundary (if any):
Local Wildlife Site	Distance: 3182m - River Witham, Long Benington
Local Nature Reserve	% Overlap with Site Boundary (if any):  Distance: 6802m - Devon Park Pastures
Local Nature Reserve	% Overlap with Site Boundary (if any):
Ancient Woodland	Distance: 6087m - Stapleford Wood
Alicient Woodiand	% Overlap with Site Boundary (if any):
Priority Habitat	Distance: 1058m - Traditional orchard
. nony i ao a	% Overlap with Site Boundary (if any):
	, o c c c c c c c c c c c c c c c c c c
HISTORIC ENVIRONMENT	
Grade I Listed Building	Distance: 149m - Church Of St. Peter
	No. of Grade I Listed Buildings within Site Boundary (if any): 0
Grade II* Listed Building	Distance: 2522m - Church Of St James
	No. of Grade II* Listed Buildings within Site Boundary (if any): 0
Grade II Listed Building	Distance: 77m - Woolpack Public House
	No. of Grade II Listed Buildings within Site Boundary (if any): 0
Scheduled Monument	Dietopos 1400s Church vord gross St Detorio church vord
Scrieduled Monument	Distance: 160m - Churchyard cross, St Peter's churchyard
Sa reduled iviorial nerit	% Overlap with Site Boundary (if any):

Conservation Area	Distance: 4194m - Westborough Conservation Area
	% Overlap with Site Boundary (if any):
Registered Park and Garden	Distance: 6963m - Newark Castle Gardens
	% Overlap with Site Boundary (if any):
LANDSCAPE	
Tree Preservation Order (TPO)	Distance: 141m - 331- Claypole Bamby, Chapel and Welfen Lanes
, ,	No. of TPO's within Site Boundary (if any): 0
Flood Zone 2	Distance: 273
	% Overlap with Site Boundary (if any):
Flood Zone 3	Distance: 278
	% Overlap with Site Boundary (if any):
LAND, SOIL, AND WATER RESOURCES	
Agricultural Land Classification – Grade I	% Overlap with Site Boundary (if any): No Overlap with Grade 1 Agricultural Land
Agricultural Land Classification – Grade II	% Overlap with Site Boundary (if any): No Overlap with Grade 2 Agricultural Land
Agricultural Land Classification – Grade III	% Overlap with Site Boundary (if any): 100% - Overlap with Grade 3 Agricultural Land
Mineral Safeguarding Area	% Overlap with Site Boundary (if any):
Mineral Consultation Area	% Overlap with Site Boundary (if any):
River	Distance: 412m
	% Overlap with Site Boundary (if any):
Source Protection Zone	% Overlap with Site Boundary (if any): No overlap with Source Protection Zones
COMMUNITY WELLBEING	
Employment Site	Distance: 7378m - Roseland
	% Overlap with Site Boundary (if any):
Primary Service - Shop	Distance: 141m
	No. of Shops within Site Boundary (if any): 0
Primary Service – Primary School	Distance: 495m
	No. of Primary Schools within Site Boundary (if any): 0
Primary Service – Secondary School/College	Distance: 13774m
	No. of Secondary Schools/Colleges within Site Boundary (if any): 0
Primary Service – Surgery	Distance: 4085m
	No. of Surgeries within Site Boundary (if any): 0
Town Centre	Distance: 14459m - Grantham Town Centre
	% Overlap with Site Boundary (if any):
Open Space	Distance: 113m - Claypole Parish Church
	% Overlap with Site Boundary (if any):
TRANSPORTATION	
Bus Route	Distance: 89m
Bus Stop	Distance: 341m
	No. of Bus Stops within Site Boundary (if any): 0
Train Station	Distance: 6768m
	No. of Train Stations within Site Boundary (if any): 0
Public Right of Way (PROW)	Distance: 63m - Claypole

Notes:

\* Distances from sites to constraints have been calculated from a single point at the centre of each site boundary

\*\* % Overlaps and Point Counts have been generated using the full extent of the site boundary of each site

\*\*\* In cases where % Overlap is 0 this means the constraint is **adjacent** to the site. Sites with no overlaps will be left blank

Site Name Land at Oster Fen Lane, Claypole

Site Area (ha) 1.5	
Contains Ordnance Survey Data © Crown Copyright and database right 2024.	
SANGE STATE OF THE	
Educ	sation (8)
Facility Swall Swall	
Service State of the service of the	
HAP SOLO	
AND	Claypole
MAIN STREET	
PW PW	SKPR-191
SACK LANE	
RED	THO I THEFT
	STUBTON ROAD
j [ ]	- ROBERT .
The state of the s	
	N
· · · · · · · · · · · · · · · · · · ·	
Assessed Site Surrounding Site	100 0 100 200 300 400 500 m
AIR QUALITY	
Air Quality Management Area (AQMA)	Distance: 13871m - South Kesteven District Council No 6
	% Overlap with Site Boundary (if any):
BIODIVERSITY AND GEODIVERSITY	in a sylv
Internationally Protected Site	Distance: The nearest internationally protected site is more than 15km away
Internationally Frotested Site	
Site of Chaniel Coientific Interest (CCCI)	% Overlap with Site Boundary (if any):
Site of Special Scientific Interest (SSSI)	Distance:9229m - Allington Meadows
	% Overlap with Site Boundary (if any):
Local Geological Site	Distance: 12468m - Sudbrook Sand and Gravel Pit
	% Overlap with Site Boundary (if any):
Regionally Important Geological Site	Distance:
	% Overlap with Site Boundary (if any):
Local Wildlife Site	Distance: 3492m - River Witham, Long Benington
	% Overlap with Site Boundary (if any):
Local Nature Reserve	Distance: 7561m - Devon Park Pastures
	% Overlap with Site Boundary (if any):
Ancient Woodland	Distance: 6131m - Stanleford Wood
Ancient Woodland	Distance: 6131m - Stapleford Wood
	% Overlap with Site Boundary (if any):
Ancient Woodland Priority Habitat	% Overlap with Site Boundary (if any): Distance: 246m - Traditional orchard
	% Overlap with Site Boundary (if any):
Priority Habitat	% Overlap with Site Boundary (if any): Distance: 246m - Traditional orchard
	% Overlap with Site Boundary (if any):  Distance: 246m - Traditional orchard  % Overlap with Site Boundary (if any):
Priority Habitat	% Overlap with Site Boundary (if any): Distance: 246m - Traditional orchard
Priority Habitat  HISTORIC ENVIRONMENT	% Overlap with Site Boundary (if any):  Distance: 246m - Traditional orchard  % Overlap with Site Boundary (if any):
Priority Habitat  HISTORIC ENVIRONMENT	% Overlap with Site Boundary (if any):  Distance: 246m - Traditional orchard  % Overlap with Site Boundary (if any):  Distance: 904m - Church Of St. Peter
Priority Habitat  HISTORIC ENVIRONMENT  Grade I Listed Building	% Overlap with Site Boundary (if any):  Distance: 246m - Traditional orchard % Overlap with Site Boundary (if any):  Distance: 904m - Church Of St. Peter  No. of Grade I Listed Buildings within Site Boundary (if any): 0  Distance: 2026m - Church Of St. Martin
Priority Habitat  HISTORIC ENVIRONMENT  Grade I Listed Building  Grade II* Listed Building	% Overlap with Site Boundary (if any):  Distance: 246m - Traditional orchard % Overlap with Site Boundary (if any):  Distance: 904m - Church Of St. Peter No. of Grade I Listed Buildings within Site Boundary (if any): 0  Distance: 2026m - Church Of St. Martin No. of Grade II* Listed Buildings within Site Boundary (if any): 0
Priority Habitat  HISTORIC ENVIRONMENT  Grade I Listed Building	% Overlap with Site Boundary (if any):  Distance: 246m - Traditional orchard % Overlap with Site Boundary (if any):  Distance: 904m - Church Of St. Peter  No. of Grade I Listed Buildings within Site Boundary (if any): 0  Distance: 2026m - Church Of St. Martin  No. of Grade II* Listed Buildings within Site Boundary (if any): 0  Distance: 126m - Barn To Rear Of Station Farmhouse, Facing Town Street
Priority Habitat  HISTORIC ENVIRONMENT  Grade I Listed Building  Grade II* Listed Building  Grade II Listed Building	% Overlap with Site Boundary (if any):  Distance: 246m - Traditional orchard % Overlap with Site Boundary (if any):  Distance: 904m - Church Of St. Peter  No. of Grade I Listed Buildings within Site Boundary (if any): 0  Distance: 2026m - Church Of St. Martin  No. of Grade II* Listed Buildings within Site Boundary (if any): 0  Distance: 126m - Barn To Rear Of Station Farmhouse, Facing Town Street  No. of Grade II Listed Buildings within Site Boundary (if any): 0
Priority Habitat  HISTORIC ENVIRONMENT  Grade I Listed Building  Grade II* Listed Building	% Overlap with Site Boundary (if any):  Distance: 246m - Traditional orchard % Overlap with Site Boundary (if any):  Distance: 904m - Church Of St. Peter  No. of Grade I Listed Buildings within Site Boundary (if any): 0  Distance: 2026m - Church Of St. Martin  No. of Grade II* Listed Buildings within Site Boundary (if any): 0  Distance: 126m - Barn To Rear Of Station Farmhouse, Facing Town Street

Conservation Area	Distance: 4076m - Westborough Conservation Area
	% Overlap with Site Boundary (if any):
Registered Park and Garden	Distance: 6529m - Marston Hall
	% Overlap with Site Boundary (if any):
LANDSCAPE	7 7
Tree Preservation Order (TPO)	Distance: 667m - 331- Claypole Barnby, Chapel and Welfen Lanes
	No. of TPO's within Site Boundary (if any): 0
Flood Zone 2	Distance: 643
	% Overlap with Site Boundary (if any):
Flood Zone 3	Distance: 696
	% Overlap with Site Boundary (if any):
LAND, SOIL, AND WATER RESOURCES	
Agricultural Land Classification – Grade I	% Overlap with Site Boundary (if any): No Overlap with Grade 1 Agricultural Land
Agricultural Land Classification – Grade II	% Overlap with Site Boundary (if any): No Overlap with Grade 2 Agricultural Land
Agricultural Land Classification – Grade III	% Overlap with Site Boundary (if any): 100% - Overlap with Grade 3 Agricultural Land
Mineral Safeguarding Area	% Overlap with Site Boundary (if any):
Mineral Consultation Area	% Overlap with Site Boundary (if any):
River	Distance: 1189m
	% Overlap with Site Boundary (if any):
Source Protection Zone	% Overlap with Site Boundary (if any): No overlap with Source Protection Zones
COMMUNITY WELLBEING	
Employment Site	Distance: 7552m - Roseland
	% Overlap with Site Boundary (if any):
Primary Service - Shop	Distance: 692m
	No. of Shops within Site Boundary (if any): 0
Primary Service – Primary School	Distance: 368m
	No. of Primary Schools within Site Boundary (if any): 0
Primary Service – Secondary School/College	Distance: 13311m
	No. of Secondary Schools/Colleges within Site Boundary (if any): 0
Primary Service – Surgery	Distance: 4333m
	No. of Surgeries within Site Boundary (if any): 0
Town Centre	Distance: 14028m - Grantham Town Centre
	% Overlap with Site Boundary (if any):
Open Space	Distance: 250m - Claypole Recreation Ground
	% Overlap with Site Boundary (if any):
TRANSPORTATION	
Bus Route	Distance: 129m
Bus Stop	Distance: 489m
	No. of Bus Stops within Site Boundary (if any): 0
Train Station	Distance: 7364m
	No. of Train Stations within Site Boundary (if any): 0
Public Right of Way (PROW)	Distance: 126m - South East Claypole

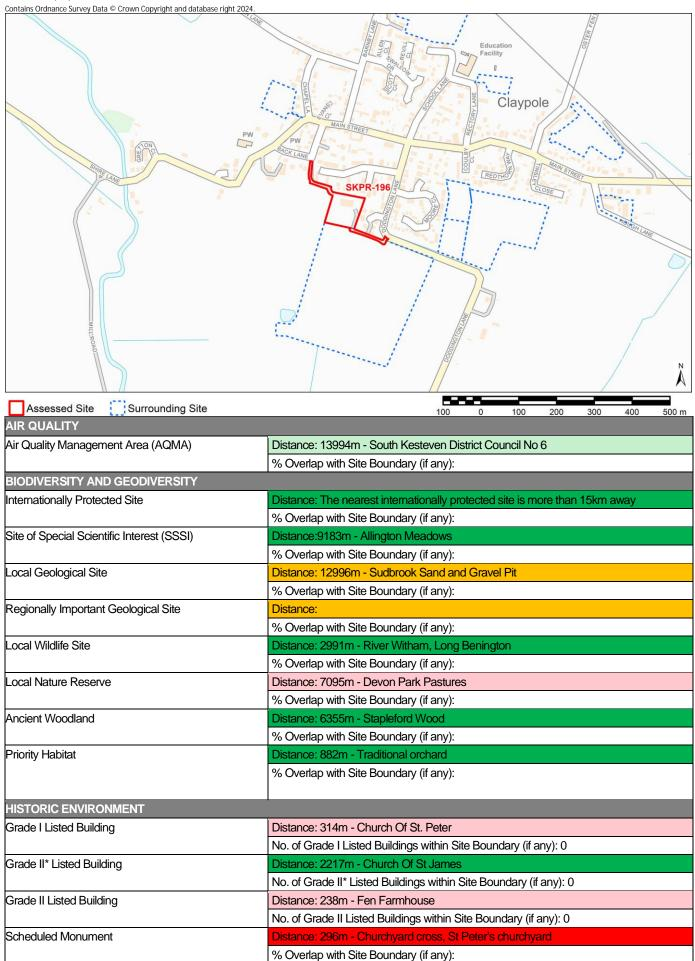
Notes:

\* Distances from sites to constraints have been calculated from a single point at the centre of each site boundary

\*\* % Overlaps and Point Counts have been generated using the full extent of the site boundary of each site

\*\*\* In cases where % Overlap is 0 this means the constraint is **adjacent** to the site. Sites with no overlaps will be left blank

Site Name Land off Mainstreet Claypole



Conservation Area	Distance: 3888m - Westborough Conservation Area
	% Overlap with Site Boundary (if any):
Registered Park and Garden	Distance: 6774m - Marston Hall
	% Overlap with Site Boundary (if any):
LANDSCAPE	
Tree Preservation Order (TPO)	Distance: 267m - 331- Claypole Barnby, Chapel and Welfen Lanes
	No. of TPO's within Site Boundary (if any): 0
Flood Zone 2	Distance: 348
	% Overlap with Site Boundary (if any):
Flood Zone 3	Distance: 356
	% Overlap with Site Boundary (if any):
LAND, SOIL, AND WATER RESOURCES	
Agricultural Land Classification – Grade I	% Overlap with Site Boundary (if any): No Overlap with Grade 1 Agricultural Land
Agricultural Land Classification – Grade II	% Overlap with Site Boundary (if any): No Overlap with Grade 2 Agricultural Land
Agricultural Land Classification – Grade III	% Overlap with Site Boundary (if any): 100% - Overlap with Grade 3 Agricultural Land
Mineral Safeguarding Area	% Overlap with Site Boundary (if any):
Mineral Consultation Area	% Overlap with Site Boundary (if any):
River	Distance: 526m
	% Overlap with Site Boundary (if any):
Source Protection Zone	% Overlap with Site Boundary (if any): No overlap with Source Protection Zones
COMMUNITY WELLBEING	
Employment Site	Distance: 7156m - Roseland
	% Overlap with Site Boundary (if any):
Primary Service - Shop	Distance: 220m
	No. of Shops within Site Boundary (if any): 0
Primary Service – Primary School	Distance: 488m
	No. of Primary Schools within Site Boundary (if any): 0
Primary Service – Secondary School/College	Distance: 13439m
	No. of Secondary Schools/Colleges within Site Boundary (if any): 0
Primary Service – Surgery	Distance: 3875m
	No. of Surgeries within Site Boundary (if any): 0
Town Centre	Distance: 14124m - Grantham Town Centre
	% Overlap with Site Boundary (if any):
Open Space	Distance: 104m
	% Overlap with Site Boundary (if any): 0
TRANSPORTATION	
Bus Route	Distance: 120m
Bus Stop	Distance: 235m
	No. of Bus Stops within Site Boundary (if any): 0
Train Station	Distance: 7101m
	No. of Train Stations within Site Boundary (if any): 0
Public Right of Way (PROW)	Distance: 116m - Claypole Legal Event Order 12.04.07

Notes:

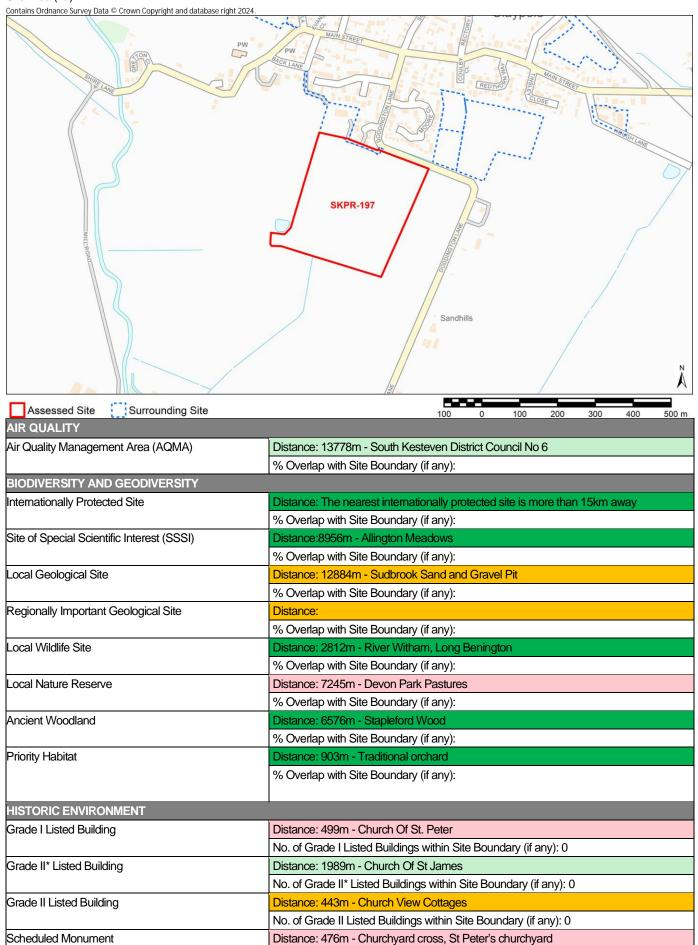
\* Distances from sites to constraints have been calculated from a single point at the centre of each site boundary

\*\* % Overlaps and Point Counts have been generated using the full extent of the site boundary of each site

\*\*\* In cases where % Overlap is 0 this means the constraint is **adjacent** to the site. Sites with no overlaps will be left blank

Site Name Gordon House Farm

Site Area (ha) 9.2



% Overlap with Site Boundary (if any):

Conservation Area	Distance: 3660m - Westborough Conservation Area
	% Overlap with Site Boundary (if any):
Registered Park and Garden	Distance: 6580m - Marston Hall
	% Overlap with Site Boundary (if any):
LANDSCAPE	7 77
Tree Preservation Order (TPO)	Distance: 496m - 331- Claypole Bamby, Chapel and Welfen Lanes
	No. of TPO's within Site Boundary (if any): 0
Flood Zone 2	Distance: 315
	% Overlap with Site Boundary (if any):
Flood Zone 3	Distance: 325
	% Overlap with Site Boundary (if any):
LAND, SOIL, AND WATER RESOURCES	
Agricultural Land Classification – Grade I	% Overlap with Site Boundary (if any): No Overlap with Grade 1 Agricultural Land
Agricultural Land Classification – Grade II	% Overlap with Site Boundary (if any): No Overlap with Grade 2 Agricultural Land
Agricultural Land Classification – Grade III	% Overlap with Site Boundary (if any): 100% - Overlap with Grade 3 Agricultural Land
Mineral Safeguarding Area	% Overlap with Site Boundary (if any):
Mineral Consultation Area	% Overlap with Site Boundary (if any):
River	Distance: 588m
	% Overlap with Site Boundary (if any):
Source Protection Zone	% Overlap with Site Boundary (if any): No overlap with Source Protection Zones
COMMUNITY WELLBEING	
Employment Site	Distance: 6955m - Roseland
	% Overlap with Site Boundary (if any):
Primary Service - Shop	Distance: 448m
	No. of Shops within Site Boundary (if any): 0
Primary Service – Primary School	Distance: 658m
	No. of Primary Schools within Site Boundary (if any): 0
Primary Service – Secondary School/College	Distance: 13224m
	No. of Secondary Schools/Colleges within Site Boundary (if any): 0
Primary Service – Surgery	Distance: 3684m
	No. of Surgeries within Site Boundary (if any): 0
Town Centre	Distance: 13905m - Grantham Town Centre
	% Overlap with Site Boundary (if any):
Open Space	Distance: 289m
	% Overlap with Site Boundary (if any):
TRANSPORTATION	
Bus Route	Distance: 169m
Bus Stop	Distance: 420m
	No. of Bus Stops within Site Boundary (if any): 0
Train Station	Distance: 7304m
	No. of Train Stations within Site Boundary (if any): 0
Public Right of Way (PROW)	Distance: 260m - South of Claypole

Notes:

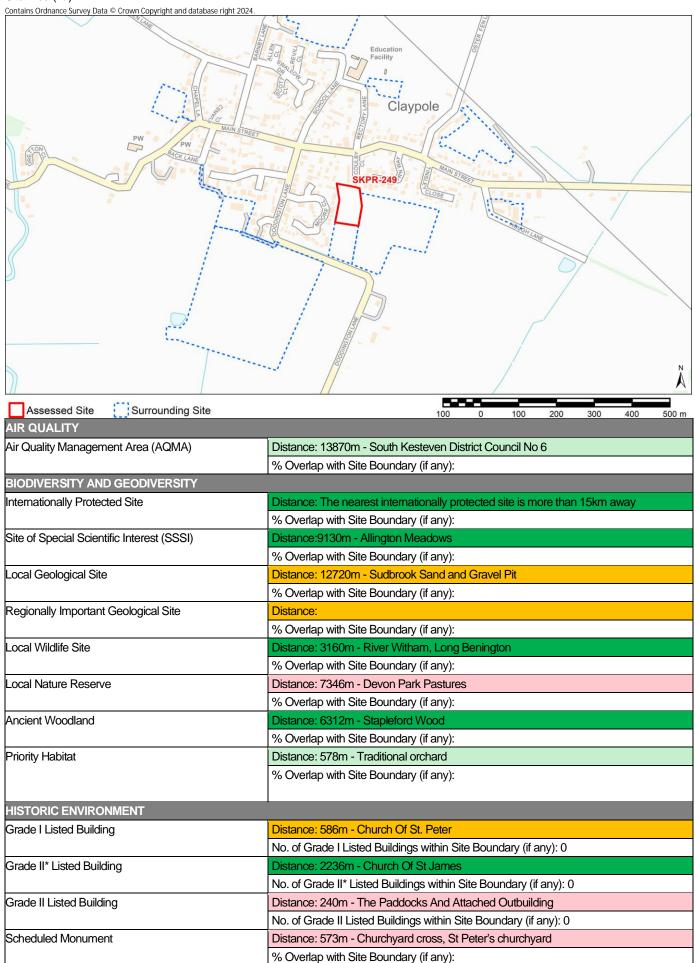
\* Distances from sites to constraints have been calculated from a single point at the centre of each site boundary

\*\* % Overlaps and Point Counts have been generated using the full extent of the site boundary of each site

\*\*\* In cases where % Overlap is 0 this means the constraint is **adjacent** to the site. Sites with no overlaps will be left blank

Site Name Land to the north of Land North of Doddington Lane, Claypole (Smaller)

Site Area (ha) 0.6



Conservation Area	Distance: 3893m - Westborough Conservation Area
	% Overlap with Site Boundary (if any):
Registered Park and Garden	Distance: 6596m - Marston Hall
	% Overlap with Site Boundary (if any):
LANDSCAPE	
Tree Preservation Order (TPO)	Distance: 407m - 331- Claypole Barnby, Chapel and Welfen Lanes
	No. of TPO's within Site Boundary (if any): 0
Flood Zone 2	Distance: 626
	% Overlap with Site Boundary (if any):
Flood Zone 3	Distance: 636
	% Overlap with Site Boundary (if any):
LAND, SOIL, AND WATER RESOURCES	
Agricultural Land Classification – Grade I	% Overlap with Site Boundary (if any): No Overlap with Grade 1 Agricultural Land
Agricultural Land Classification – Grade II	% Overlap with Site Boundary (if any): No Overlap with Grade 2 Agricultural Land
Agricultural Land Classification – Grade III	% Overlap with Site Boundary (if any): 100% - Overlap with Grade 3 Agricultural Land
Mineral Safeguarding Area	% Overlap with Site Boundary (if any):
Mineral Consultation Area	% Overlap with Site Boundary (if any):
River	Distance: 830m
	% Overlap with Site Boundary (if any):
Source Protection Zone	% Overlap with Site Boundary (if any): No overlap with Source Protection Zones
COMMUNITY WELLBEING	
Employment Site	Distance: 7275m - Roseland
	% Overlap with Site Boundary (if any):
Primary Service - Shop	Distance: 403m
	No. of Shops within Site Boundary (if any): 0
Primary Service – Primary School	Distance: 349m
	No. of Primary Schools within Site Boundary (if any): 0
Primary Service – Secondary School/College	Distance: 13312m
	No. of Secondary Schools/Colleges within Site Boundary (if any): 0
Primary Service – Surgery	Distance: 4022m
	No. of Surgeries within Site Boundary (if any): 0
Town Centre	Distance: 14011m - Grantham Town Centre
	% Overlap with Site Boundary (if any):
Open Space	Distance: 50m
	% Overlap with Site Boundary (if any): 0
TRANSPORTATION	
Bus Route	Distance: 127m
Bus Stop	Distance: 218m
	No. of Bus Stops within Site Boundary (if any): 0
Train Station	Distance: 7273m
	No. of Train Stations within Site Boundary (if any): 0
Public Right of Way (PROW)	Distance: 45m - Claypole

Notes:

\* Distances from sites to constraints have been calculated from a single point at the centre of each site boundary

\*\* % Overlaps and Point Counts have been generated using the full extent of the site boundary of each site

\*\*\* In cases where % Overlap is 0 this means the constraint is adjacent to the site. Sites with no overlaps will be left blank

Site Name Land at Old Post Lane, Colsterworth



	Police
Assessed Site Surrounding Site	100 0 100 200 300 400 500 m
AIR QUALITY	
Air Quality Management Area (AQMA)	Distance: 10472m - South Kesteven District Council No 6
	% Overlap with Site Boundary (if any):
BIODIVERSITY AND GEODIVERSITY	
Internationally Protected Site	Distance: 11347m - Special Area of Conservation (SAC)
	% Overlap with Site Boundary (if any):
Site of Special Scientific Interest (SSSI)	Distance:5577m - Tortoiseshell Wood
	% Overlap with Site Boundary (if any):
Local Geological Site	Distance: 5272m - South Witham Quarry
	% Overlap with Site Boundary (if any):
Regionally Important Geological Site	Distance: 1622m - Colsterworth No 2 Quarry Extension, Crossway Farm, Stainby
	% Overlap with Site Boundary (if any):
Local Wildlife Site	Distance: 690m - Woolsthorpe Line
	% Overlap with Site Boundary (if any):
Local Nature Reserve	Distance: 12948m - Stanton's Pit
	% Overlap with Site Boundary (if any):
Ancient Woodland	Distance: 1673m - No Name Associated
	% Overlap with Site Boundary (if any):
Priority Habitat	Distance: 21m - Deciduous woodland
	% Overlap with Site Boundary (if any): Deciduous woodland (0% Overlap)
HISTORIC ENVIRONMENT	
Grade I Listed Building	Distance: 173m - Woolsthorpe Manor House
	No. of Grade I Listed Buildings within Site Boundary (if any): 0
Grade II* Listed Building	Distance: 289m - Chapel Cottage
	No. of Grade II* Listed Buildings within Site Boundary (if any): 0
Grade II Listed Building	Distance: 145m - Cartshed At Woolsthorpe Manor
	No. of Grade II Listed Buildings within Site Boundary (if any): 0
Scheduled Monument	Distance: 2358m - Tower Hill motte castle, Stainby

% Overlap with Site Boundary (if any):

Primary Service – Secondary School/College  Primary Service – Surgery  Town Centre  Open Space  TRANSPORTATION  Bus Route  Bus Stop  Train Station	Distance: 7572m  No. of Secondary Schools/Colleges within Site Boundary (if any): 0  Distance: 644m  No. of Surgeries within Site Boundary (if any): 0  Distance: 10996m - Grantham Town Centre  % Overlap with Site Boundary (if any):  Distance: 120m - Old Post Lane  % Overlap with Site Boundary (if any):  Distance: 116m  Distance: 453m  No. of Bus Stops within Site Boundary (if any): 0  Distance: 10823m  No. of Train Stations within Site Boundary (if any): 0
Primary Service – Surgery  Town Centre  Open Space  TRANSPORTATION  Bus Route  Bus Stop	No. of Secondary Schools/Colleges within Site Boundary (if any): 0  Distance: 644m  No. of Surgeries within Site Boundary (if any): 0  Distance: 10996m - Grantham Town Centre  % Overlap with Site Boundary (if any):  Distance: 120m - Old Post Lane  % Overlap with Site Boundary (if any):  Distance: 116m  Distance: 453m  No. of Bus Stops within Site Boundary (if any): 0
Primary Service – Surgery  Town Centre  Open Space  TRANSPORTATION  Bus Route	No. of Secondary Schools/Colleges within Site Boundary (if any): 0  Distance: 644m  No. of Surgeries within Site Boundary (if any): 0  Distance: 10996m - Grantham Town Centre  % Overlap with Site Boundary (if any):  Distance: 120m - Old Post Lane  % Overlap with Site Boundary (if any):  Distance: 116m  Distance: 453m
Primary Service – Surgery  Town Centre  Open Space  TRANSPORTATION  Bus Route	No. of Secondary Schools/Colleges within Site Boundary (if any): 0  Distance: 644m  No. of Surgeries within Site Boundary (if any): 0  Distance: 10996m - Grantham Town Centre  % Overlap with Site Boundary (if any):  Distance: 120m - Old Post Lane  % Overlap with Site Boundary (if any):  Distance: 116m
Primary Service – Surgery  Town Centre  Open Space  TRANSPORTATION	No. of Secondary Schools/Colleges within Site Boundary (if any): 0  Distance: 644m  No. of Surgeries within Site Boundary (if any): 0  Distance: 10996m - Grantham Town Centre % Overlap with Site Boundary (if any):  Distance: 120m - Old Post Lane % Overlap with Site Boundary (if any):
Primary Service – Surgery  Town Centre  Open Space	No. of Secondary Schools/Colleges within Site Boundary (if any): 0  Distance: 644m  No. of Surgeries within Site Boundary (if any): 0  Distance: 10996m - Grantham Town Centre  % Overlap with Site Boundary (if any):  Distance: 120m - Old Post Lane
Primary Service – Surgery  Town Centre	No. of Secondary Schools/Colleges within Site Boundary (if any): 0  Distance: 644m  No. of Surgeries within Site Boundary (if any): 0  Distance: 10996m - Grantham Town Centre  % Overlap with Site Boundary (if any):  Distance: 120m - Old Post Lane
Primary Service – Surgery  Town Centre	No. of Secondary Schools/Colleges within Site Boundary (if any): 0  Distance: 644m  No. of Surgeries within Site Boundary (if any): 0  Distance: 10996m - Grantham Town Centre  % Overlap with Site Boundary (if any):
Primary Service – Surgery	No. of Secondary Schools/Colleges within Site Boundary (if any): 0  Distance: 644m  No. of Surgeries within Site Boundary (if any): 0  Distance: 10996m - Grantham Town Centre
Primary Service – Surgery	No. of Secondary Schools/Colleges within Site Boundary (if any): 0  Distance: 644m  No. of Surgeries within Site Boundary (if any): 0
, ,	No. of Secondary Schools/Colleges within Site Boundary (if any): 0  Distance: 644m
, ,	No. of Secondary Schools/Colleges within Site Boundary (if any): 0
Primary Service – Secondary School/College	
Primary Service – Secondary School/College	Distance: 7572m
I may correct i may conton	No. of Primary Schools within Site Boundary (if any): 0
Primary Service – Primary School	Distance: 715m
	No. of Shops within Site Boundary (if any): 0
Primary Service - Shop	Distance: 523m
	% Overlap with Site Boundary (if any):
Employment Site	Distance: 8125m - SKLP323
COMMUNITY WELLBEING	
	, man and a same of the control of t
Source Protection Zone	% Overlap with Site Boundary (if any): No overlap with Source Protection Zones
	% Overlap with Site Boundary (if any):
River	Distance: 292m
IVIII IGIAI OOI ISUIIAIIOI I AIGA	overlap with one boundary (ii arry).
Mineral Consultation Area	Overlap)  % Overlap with Site Boundary (if any):
Mineral Safeguarding Area	% Overlap with Site Boundary (if any): Limestone Mineral Safeguarding Area (100%
Agricultural Land Classification – Grade III	% Overlap with Site Boundary (if any): No Overlap with Grade 3 Agricultural Land
Agricultural Land Classification – Grade II	% Overlap with Site Boundary (if any): No Overlap with Grade 2 Agricultural Land
Agricultural Land Classification – Grade I	% Overlap with Site Boundary (if any): No Overlap with Grade 1 Agricultural Land
LAND, SOIL, AND WATER RESOURCES	
	% Overlap with Site Boundary (if any):
Flood Zone 3	Distance: 268
	% Overlap with Site Boundary (if any):
Flood Zone 2	Distance: 175
, ,	No. of TPO's within Site Boundary (if any): 0
Tree Preservation Order (TPO)	Distance: 339m - 68-Colsterworth (Bridge End)
LANDSCAPE	, consultation of the state of
	% Overlap with Site Boundary (if any):
Registered Park and Garden	Distance: 999m - Easton Park
Pagistared Bark and Cardon	Distance: 136m - Woolthorpe By Colsterworth Conservation Area  % Overlap with Site Boundary (if any):
Conservation Area	

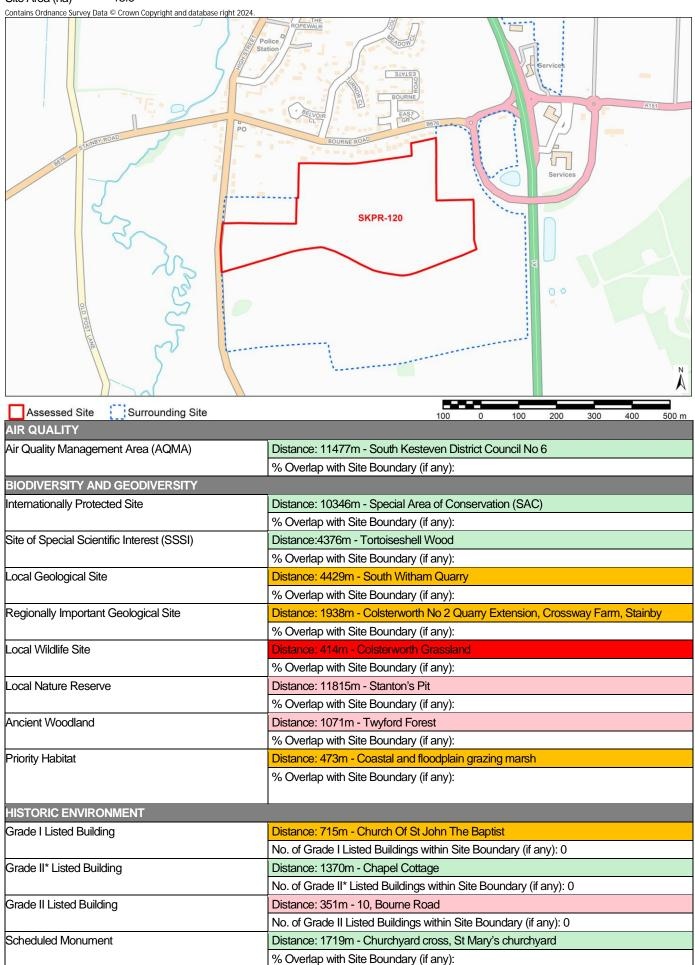
Notes:

\* Distances from sites to constraints have been calculated from a single point at the centre of each site boundary \*\* % Overlaps and Point Counts have been generated using the full extent of the site boundary of each site

<sup>\*\*\*</sup> In cases where % Overlap is 0 this means the constraint is **adjacent** to the site. Sites with no overlaps will be left blank

Site Name Land at Bourne Road, Colsterworth

Site Area (ha) 13.6



Conservation Area	Distance: 1093m - Woolthorpe By Colsterworth Conservation Area
	% Overlap with Site Boundary (if any):
Registered Park and Garden	Distance: 1940m - Easton Park
regional and Gardon	% Overlap with Site Boundary (if any):
LANDSCAPE	70 Cronap marche Bournary (in arry).
Tree Preservation Order (TPO)	Distance: 480m - 162- Colsterworth Back Lane
	No. of TPO's within Site Boundary (if any): 0
Flood Zone 2	Distance: 456
	% Overlap with Site Boundary (if any):
Flood Zone 3	Distance: 464
	% Overlap with Site Boundary (if any):
LAND, SOIL, AND WATER RESOURCES	
Agricultural Land Classification – Grade I	% Overlap with Site Boundary (if any): No Overlap with Grade 1 Agricultural Land
Agricultural Land Classification – Grade II	% Overlap with Site Boundary (if any): No Overlap with Grade 2 Agricultural Land
Agricultural Land Classification – Grade III	% Overlap with Site Boundary (if any): 100% - Overlap with Grade 3 Agricultural Land
Mineral Safeguarding Area	% Overlap with Site Boundary (if any): Limestone Mineral Safeguarding Area (100%
	Overlap)
Mineral Consultation Area	% Overlap with Site Boundary (if any):
River	Distance: 450m
	% Overlap with Site Boundary (if any):
Source Protection Zone	% Overlap with Site Boundary (if any): Direct overlap with Source Protection Zones 2/2c and/or 3
COMMUNITY WELLBEING	
Employment Site	Distance: 9141m - SKLP323
	% Overlap with Site Boundary (if any):
Primary Service - Shop	Distance: 611m
	No. of Shops within Site Boundary (if any): 0
Primary Service – Primary School	Distance: 617m
	No. of Primary Schools within Site Boundary (if any): 0
Primary Service – Secondary School/College	Distance: 6924m
	No. of Secondary Schools/Colleges within Site Boundary (if any): 0
Primary Service – Surgery	Distance: 636m
	No. of Surgeries within Site Boundary (if any): 0
Town Centre	Distance: 12019m - Grantham Town Centre
	% Overlap with Site Boundary (if any):
Open Space	Distance: 299m - Stamford Road Allotments
	% Overlap with Site Boundary (if any):
TRANSPORTATION	
Bus Route	Distance: 172m
Bus Stop	Distance: 238m
	No. of Bus Stops within Site Boundary (if any): 0
Train Station	Distance: 11863m
	No. of Train Stations within Site Boundary (if any): 0
Public Right of Way (PROW)	Distance: 80m - South of Colsterworth

Notes:

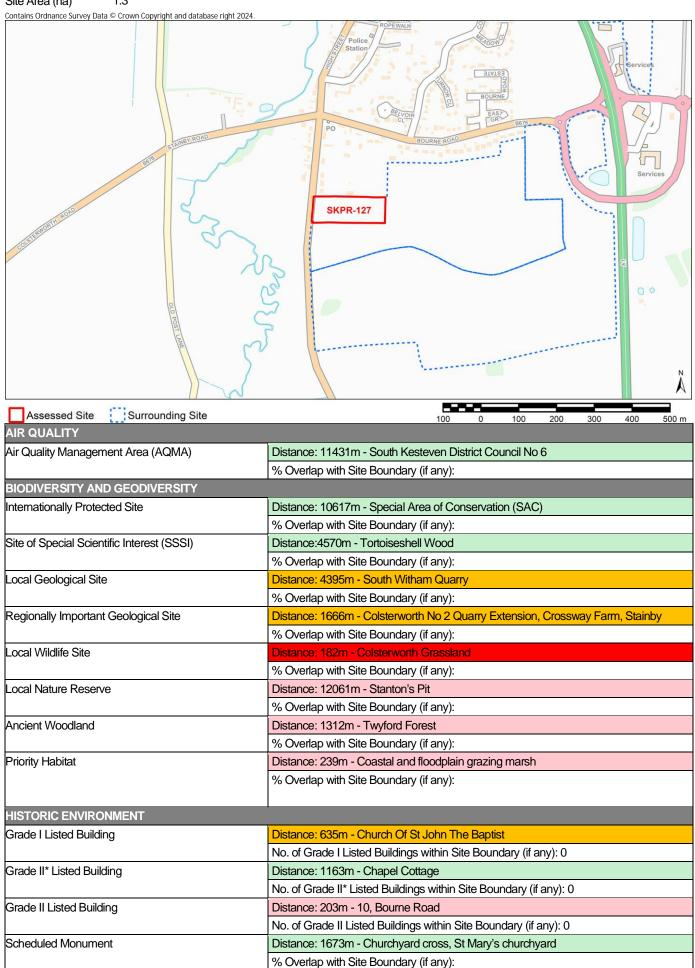
\* Distances from sites to constraints have been calculated from a single point at the centre of each site boundary

\*\* % Overlaps and Point Counts have been generated using the full extent of the site boundary of each site

<sup>\*\*\*</sup> In cases where % Overlap is 0 this means the constraint is **adjacent** to the site. Sites with no overlaps will be left blank

Site Name Land to the east of Stamford Road Close, Colsterworth

Site Area (ha) 1.3



Conservation Area	Distance: 884m - Woolthorpe By Colsterworth Conservation Area
Solidaria and	% Overlap with Site Boundary (if any):
Registered Park and Garden	Distance: 1880m - Easton Park
	% Overlap with Site Boundary (if any):
LANDSCAPE	
Tree Preservation Order (TPO)	Distance: 357m - 162- Colsterworth Back Lane
	No. of TPO's within Site Boundary (if any): 0
Flood Zone 2	Distance: 229
	% Overlap with Site Boundary (if any):
Flood Zone 3	Distance: 231
	% Overlap with Site Boundary (if any):
LAND, SOIL, AND WATER RESOURCES	
Agricultural Land Classification – Grade I	% Overlap with Site Boundary (if any): No Overlap with Grade 1 Agricultural Land
Agricultural Land Classification – Grade II	% Overlap with Site Boundary (if any): No Overlap with Grade 2 Agricultural Land
Agricultural Land Classification – Grade III	% Overlap with Site Boundary (if any): 100% - Overlap with Grade 3 Agricultural Land
Mineral Safeguarding Area	% Overlap with Site Boundary (if any): Limestone Mineral Safeguarding Area (100% Overlap)
Mineral Consultation Area	% Overlap with Site Boundary (if any):
River	Distance: 216m
	% Overlap with Site Boundary (if any):
Source Protection Zone	% Overlap with Site Boundary (if any): Direct overlap with Source Protection Zones 2/2c and/or 3
COMMUNITY WELLBEING	
Employment Site	Distance: 9089m - SKLP323
	% Overlap with Site Boundary (if any):
Primary Service - Shop	Distance: 544m
	No. of Shops within Site Boundary (if any): 0
Primary Service – Primary School	Distance: 611m
	No. of Primary Schools within Site Boundary (if any): 0
Primary Service – Secondary School/College	Distance: 7195m
	No. of Secondary Schools/Colleges within Site Boundary (if any): 0
Primary Service – Surgery	Distance: 594m
	No. of Surgeries within Site Boundary (if any): 0
Town Centre	Distance: 11965m - Grantham Town Centre
	% Overlap with Site Boundary (if any):
Open Space	Distance: 21m - Stamford Road Allotments
	% Overlap with Site Boundary (if any): 20
TRANSPORTATION	
Bus Route	Distance: 209m
Bus Stop	Distance: 262m
	No. of Bus Stops within Site Boundary (if any): 0
Train Station	Distance: 11802m
	No. of Train Stations within Site Boundary (if any): 0
Public Right of Way (PROW)	Distance: 149m - South of Colsterworth

Notes:

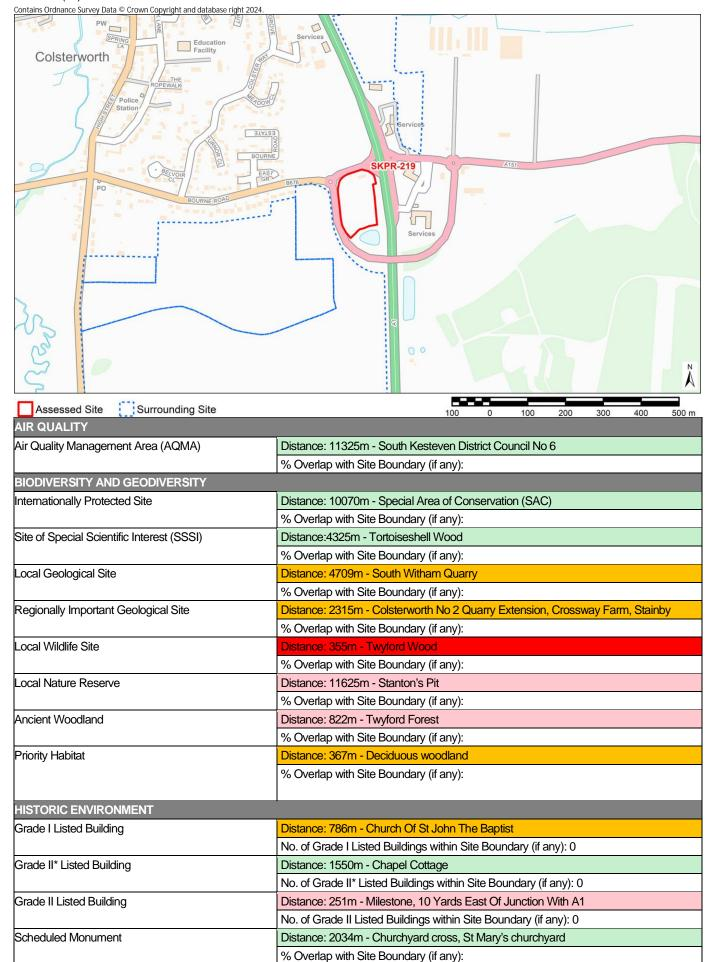
\* Distances from sites to constraints have been calculated from a single point at the centre of each site boundary

\*\* % Overlaps and Point Counts have been generated using the full extent of the site boundary of each site

<sup>\*\*\*</sup> In cases where % Overlap is 0 this means the constraint is **adjacent** to the site. Sites with no overlaps will be left blank

Site Name Land adjacent to the A1 and to the rear of 68 Bourne Road

Site Area (ha) 1.6



Conservation Area	Distance: 1292m - Woolthorpe By Colsterworth Conservation Area
	% Overlap with Site Boundary (if any):
Registered Park and Garden	Distance: 1863m - Easton Park
registored rain and Cardon	% Overlap with Site Boundary (if any):
LANDSCAPE	70 Cronap marche Boardaary (ir arry).
Tree Preservation Order (TPO)	Distance: 473m - 59-Colsterworth (Colsterworth House)
( )	No. of TPO's within Site Boundary (if any): 0
Flood Zone 2	Distance: 741
	% Overlap with Site Boundary (if any):
Flood Zone 3	Distance: 744
	% Overlap with Site Boundary (if any):
LAND, SOIL, AND WATER RESOURCES	
Agricultural Land Classification – Grade I	% Overlap with Site Boundary (if any): No Overlap with Grade 1 Agricultural Land
Agricultural Land Classification – Grade II	% Overlap with Site Boundary (if any): No Overlap with Grade 2 Agricultural Land
Agricultural Land Classification – Grade III	% Overlap with Site Boundary (if any): 100% - Overlap with Grade 3 Agricultural Land
Mineral Safeguarding Area	% Overlap with Site Boundary (if any): Limestone Mineral Safeguarding Area (100% Overlap)
Mineral Consultation Area	% Overlap with Site Boundary (if any):
River	Distance: 727m
	% Overlap with Site Boundary (if any):
Source Protection Zone	% Overlap with Site Boundary (if any): Direct overlap with Source Protection Zones 2/2c and/or 3
COMMUNITY WELLBEING	
Employment Site	Distance: 9001m - SKLP323
	% Overlap with Site Boundary (if any):
Primary Service - Shop	Distance: 695m
	No. of Shops within Site Boundary (if any): 0
Primary Service – Primary School	Distance: 618m
	No. of Primary Schools within Site Boundary (if any): 0
Primary Service – Secondary School/College	Distance: 6546m
	No. of Secondary Schools/Colleges within Site Boundary (if any): 0
Primary Service – Surgery	Distance: 681m
	No. of Surgeries within Site Boundary (if any): 0
Town Centre	Distance: 11877m - Grantham Town Centre
	% Overlap with Site Boundary (if any):
Open Space	Distance: 418m - Colster Way
	% Overlap with Site Boundary (if any):
TRANSPORTATION	
Bus Route	Distance: 38m
Bus Stop	Distance: 278m
	No. of Bus Stops within Site Boundary (if any): 0
Train Station	Distance: 11732m
Public Right of Way (PROW)	No. of Train Stations within Site Boundary (if any): 0
	Distance: 328m - Colsterworth SK 92 SW East

Notes:

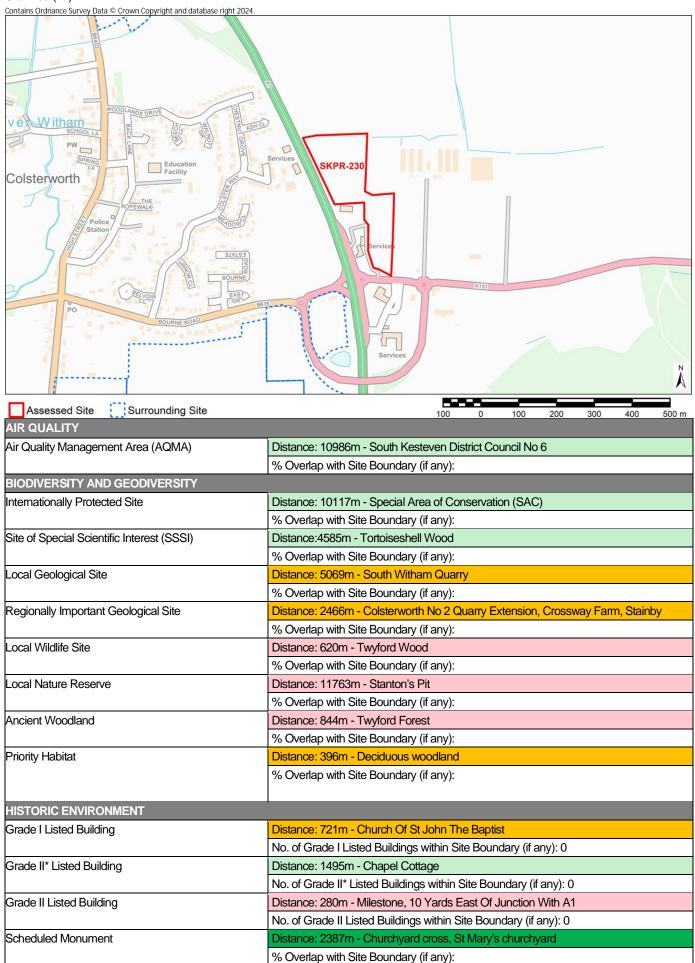
\* Distances from sites to constraints have been calculated from a single point at the centre of each site boundary

\*\* % Overlaps and Point Counts have been generated using the full extent of the site boundary of each site

<sup>\*\*\*</sup> In cases where % Overlap is 0 this means the constraint is **adjacent** to the site. Sites with no overlaps will be left blank

Site Name Land east of the A1 and north of A151 Bourne Road

Site Area (ha) 3.6



Conservation Area	Distance: 1271m - Woolthorpe By Colsterworth Conservation Area
	% Overlap with Site Boundary (if any):
Registered Park and Garden	Distance: 1586m - Easton Park
r togistorou i anticiria Gardon	% Overlap with Site Boundary (if any):
LANDSCAPE	70 Cronap Marione Bearmany (in arry).
Tree Preservation Order (TPO)	Distance: 268m - 59-Colsterworth (Colsterworth House)
(** 5)	No. of TPO's within Site Boundary (if any): 0
Flood Zone 2	Distance: 769
	% Overlap with Site Boundary (if any):
Flood Zone 3	Distance: 774
	% Overlap with Site Boundary (if any):
LAND, SOIL, AND WATER RESOURCES	
Agricultural Land Classification – Grade I	% Overlap with Site Boundary (if any): No Overlap with Grade 1 Agricultural Land
Agricultural Land Classification – Grade II	% Overlap with Site Boundary (if any): No Overlap with Grade 2 Agricultural Land
Agricultural Land Classification – Grade III	% Overlap with Site Boundary (if any): 100% - Overlap with Grade 3 Agricultural Land
Mineral Safeguarding Area	% Overlap with Site Boundary (if any): Limestone Mineral Safeguarding Area (100% Overlap)
Mineral Consultation Area	% Overlap with Site Boundary (if any):
River	Distance: 766m
	% Overlap with Site Boundary (if any):
Source Protection Zone	% Overlap with Site Boundary (if any): Direct overlap with Source Protection Zones 2/2c and/or 3
COMMUNITY WELLBEING	
Employment Site	Distance: 8666m - SKLP323
	% Overlap with Site Boundary (if any):
Primary Service - Shop	Distance: 666m
	No. of Shops within Site Boundary (if any): 0
Primary Service – Primary School	Distance: 540m
	No. of Drimon, Cohoola within Cita Doundan, (if any), O
Primary Service – Secondary School/College	No. of Primary Schools within Site Boundary (if any): 0
Primary Service – Secondary School/College	Distance: 6431m
Primary Service – Secondary School/College	
Primary Service – Secondary School/College Primary Service – Surgery	Distance: 6431m
	Distance: 6431m  No. of Secondary Schools/Colleges within Site Boundary (if any): 0
	Distance: 6431m  No. of Secondary Schools/Colleges within Site Boundary (if any): 0  Distance: 621m
Primary Service – Surgery	Distance: 6431m  No. of Secondary Schools/Colleges within Site Boundary (if any): 0  Distance: 621m  No. of Surgeries within Site Boundary (if any): 0
Primary Service – Surgery	Distance: 6431m  No. of Secondary Schools/Colleges within Site Boundary (if any): 0  Distance: 621m  No. of Surgeries within Site Boundary (if any): 0  Distance: 11541m - Grantham Town Centre
Primary Service – Surgery  Town Centre  Open Space	Distance: 6431m  No. of Secondary Schools/Colleges within Site Boundary (if any): 0  Distance: 621m  No. of Surgeries within Site Boundary (if any): 0  Distance: 11541m - Grantham Town Centre  % Overlap with Site Boundary (if any):
Primary Service – Surgery  Town Centre	Distance: 6431m  No. of Secondary Schools/Colleges within Site Boundary (if any): 0  Distance: 621m  No. of Surgeries within Site Boundary (if any): 0  Distance: 11541m - Grantham Town Centre  % Overlap with Site Boundary (if any):  Distance: 357m - Colster Way  % Overlap with Site Boundary (if any):
Primary Service – Surgery  Town Centre  Open Space  TRANSPORTATION  Bus Route	Distance: 6431m  No. of Secondary Schools/Colleges within Site Boundary (if any): 0  Distance: 621m  No. of Surgeries within Site Boundary (if any): 0  Distance: 11541m - Grantham Town Centre  % Overlap with Site Boundary (if any):  Distance: 357m - Colster Way  % Overlap with Site Boundary (if any):  Distance: 90m
Primary Service – Surgery  Town Centre  Open Space  TRANSPORTATION	Distance: 6431m  No. of Secondary Schools/Colleges within Site Boundary (if any): 0  Distance: 621m  No. of Surgeries within Site Boundary (if any): 0  Distance: 11541m - Grantham Town Centre % Overlap with Site Boundary (if any):  Distance: 357m - Colster Way % Overlap with Site Boundary (if any):  Distance: 90m  Distance: 479m
Primary Service – Surgery  Town Centre  Open Space  TRANSPORTATION  Bus Route  Bus Stop	Distance: 6431m  No. of Secondary Schools/Colleges within Site Boundary (if any): 0  Distance: 621m  No. of Surgeries within Site Boundary (if any): 0  Distance: 11541m - Grantham Town Centre  % Overlap with Site Boundary (if any):  Distance: 357m - Colster Way  % Overlap with Site Boundary (if any):  Distance: 90m  Distance: 479m  No. of Bus Stops within Site Boundary (if any): 0
Primary Service – Surgery  Town Centre  Open Space  TRANSPORTATION  Bus Route	Distance: 6431m  No. of Secondary Schools/Colleges within Site Boundary (if any): 0  Distance: 621m  No. of Surgeries within Site Boundary (if any): 0  Distance: 11541m - Grantham Town Centre  % Overlap with Site Boundary (if any):  Distance: 357m - Colster Way  % Overlap with Site Boundary (if any):  Distance: 90m  Distance: 479m  No. of Bus Stops within Site Boundary (if any): 0  Distance: 11400m
Primary Service – Surgery  Town Centre  Open Space  TRANSPORTATION  Bus Route  Bus Stop	Distance: 6431m  No. of Secondary Schools/Colleges within Site Boundary (if any): 0  Distance: 621m  No. of Surgeries within Site Boundary (if any): 0  Distance: 11541m - Grantham Town Centre  % Overlap with Site Boundary (if any):  Distance: 357m - Colster Way  % Overlap with Site Boundary (if any):  Distance: 90m  Distance: 479m  No. of Bus Stops within Site Boundary (if any): 0

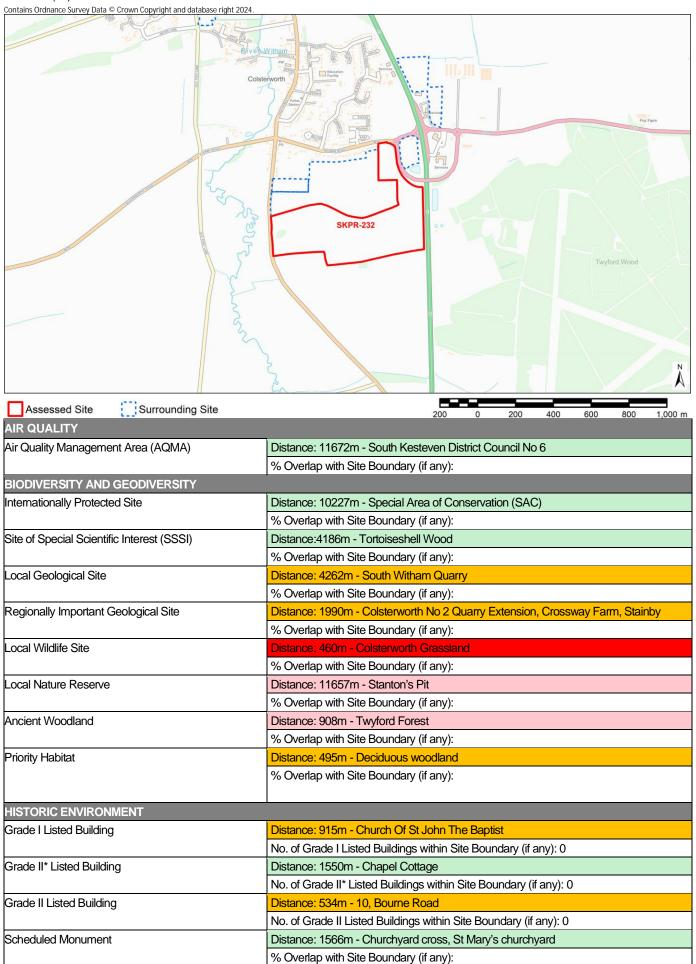
Notes:

\* Distances from sites to constraints have been calculated from a single point at the centre of each site boundary \*\* % Overlaps and Point Counts have been generated using the full extent of the site boundary of each site

<sup>\*\*\*</sup> In cases where % Overlap is 0 this means the constraint is **adjacent** to the site. Sites with no overlaps will be left blank

Site Name Land south of Bourne Road and east of Stamford Road

Site Area (ha) 34.5



Conservation Area	Distance: 1271m - Woolthorpe By Colsterworth Conservation Area
on borrous mod	% Overlap with Site Boundary (if any):
Registered Park and Garden	Distance: 2139m - Easton Park
	% Overlap with Site Boundary (if any):
LANDSCAPE	
Tree Preservation Order (TPO)	Distance: 674m - 162- Colsterworth Back Lane
,	No. of TPO's within Site Boundary (if any): 0
Flood Zone 2	Distance: 488
	% Overlap with Site Boundary (if any):
Flood Zone 3	Distance: 496
	% Overlap with Site Boundary (if any):
LAND, SOIL, AND WATER RESOURCES	
Agricultural Land Classification – Grade I	% Overlap with Site Boundary (if any): No Overlap with Grade 1 Agricultural Land
Agricultural Land Classification – Grade II	% Overlap with Site Boundary (if any): No Overlap with Grade 2 Agricultural Land
Agricultural Land Classification – Grade III	% Overlap with Site Boundary (if any): 100% - Overlap with Grade 3 Agricultural Land
Mineral Safeguarding Area	% Overlap with Site Boundary (if any): Limestone Mineral Safeguarding Area (100% Overlap)
Mineral Consultation Area	% Overlap with Site Boundary (if any):
Third Conduction (1864)	70 Cronap man Gho Boarnaany (ii an iy).
River	Distance: 496m
	% Overlap with Site Boundary (if any):
Source Protection Zone	% Overlap with Site Boundary (if any): Direct overlap with Source Protection Zones 2/2c and/or 3
COMMUNITY WELLBEING	
Employment Site	Distance: 9337m - SKLP323
	% Overlap with Site Boundary (if any):
Primary Service - Shop	Distance: 812m
	No. of Shops within Site Boundary (if any): 0
Primary Service – Primary School	Distance: 816m
	No. of Primary Schools within Site Boundary (if any): 0
Primary Service – Secondary School/College	Distance: 6890m
	No. of Secondary Schools/Colleges within Site Boundary (if any): 0
Primary Service – Surgery	Distance: 837m
3 3	
, ,	No. of Surgeries within Site Boundary (if any): 0
Town Centre	No. of Surgeries within Site Boundary (if any): 0 Distance: 12215m - Grantham Town Centre
	Distance: 12215m - Grantham Town Centre
Town Centre Open Space	Distance: 12215m - Grantham Town Centre % Overlap with Site Boundary (if any):
Town Centre	Distance: 12215m - Grantham Town Centre  % Overlap with Site Boundary (if any):  Distance: 422m - Stamford Road Allotments  % Overlap with Site Boundary (if any):
Town Centre  Open Space  TRANSPORTATION  Bus Route	Distance: 12215m - Grantham Town Centre  % Overlap with Site Boundary (if any):  Distance: 422m - Stamford Road Allotments  % Overlap with Site Boundary (if any):  Distance: 369m
Town Centre Open Space TRANSPORTATION	Distance: 12215m - Grantham Town Centre  % Overlap with Site Boundary (if any):  Distance: 422m - Stamford Road Allotments  % Overlap with Site Boundary (if any):  Distance: 369m  Distance: 414m
Town Centre  Open Space  TRANSPORTATION  Bus Route  Bus Stop	Distance: 12215m - Grantham Town Centre  % Overlap with Site Boundary (if any):  Distance: 422m - Stamford Road Allotments  % Overlap with Site Boundary (if any):  Distance: 369m
Town Centre  Open Space  TRANSPORTATION  Bus Route	Distance: 12215m - Grantham Town Centre  % Overlap with Site Boundary (if any):  Distance: 422m - Stamford Road Allotments  % Overlap with Site Boundary (if any):  Distance: 369m  Distance: 414m  No. of Bus Stops within Site Boundary (if any): 0  Distance: 12060m
Town Centre  Open Space  TRANSPORTATION  Bus Route  Bus Stop	Distance: 12215m - Grantham Town Centre  % Overlap with Site Boundary (if any):  Distance: 422m - Stamford Road Allotments  % Overlap with Site Boundary (if any):  Distance: 369m  Distance: 414m  No. of Bus Stops within Site Boundary (if any): 0

Notes:

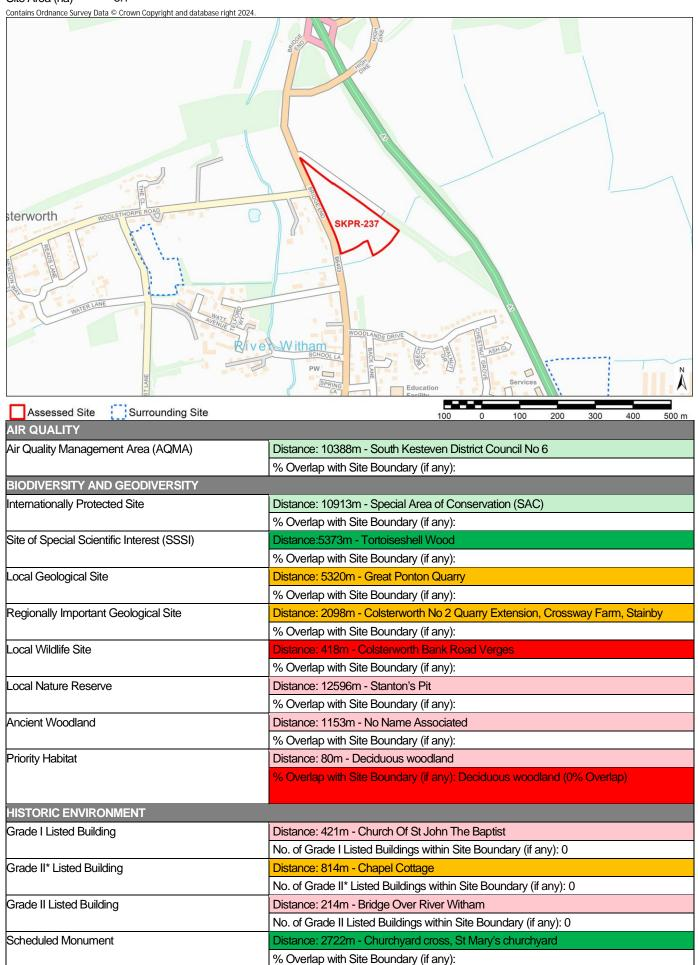
\* Distances from sites to constraints have been calculated from a single point at the centre of each site boundary

\*\* % Overlaps and Point Counts have been generated using the full extent of the site boundary of each site

<sup>\*\*\*</sup> In cases where % Overlap is 0 this means the constraint is **adjacent** to the site. Sites with no overlaps will be left blank

Site Name Land to the east of Bridge End, Colsterworth

Site Area (ha) 8.1



Conservation Area	Distance: 662m - Woolthorpe By Colsterworth Conservation Area
	% Overlap with Site Boundary (if any):
Registered Park and Garden	Distance: 845m - Easton Park
	% Overlap with Site Boundary (if any):
LANDSCAPE	7. 7/
Tree Preservation Order (TPO)	Distance: 209m - 70-Colsterworth Bridge End No 2
, ,	No. of TPO's within Site Boundary (if any): 0
Flood Zone 2	Distance: 132
	% Overlap with Site Boundary (if any):
Flood Zone 3	Distance: 145
	% Overlap with Site Boundary (if any):
LAND, SOIL, AND WATER RESOURCES	
Agricultural Land Classification – Grade I	% Overlap with Site Boundary (if any): No Overlap with Grade 1 Agricultural Land
Agricultural Land Classification – Grade II	% Overlap with Site Boundary (if any): No Overlap with Grade 2 Agricultural Land
Agricultural Land Classification – Grade III	% Overlap with Site Boundary (if any): 98% - Overlap with Grade 3 Agricultural Land
Mineral Safeguarding Area	% Overlap with Site Boundary (if any): Limestone Mineral Safeguarding Area (100% Overlap)
Mineral Consultation Area	% Overlap with Site Boundary (if any):
River	Distance: 165m
	% Overlap with Site Boundary (if any):
Source Protection Zone	% Overlap with Site Boundary (if any): Direct overlap with Source Protection Zones 2/2c and/or 3
COMMUNITY WELLBEING	
Employment Site	Distance: 8050m - SKLP323
	% Overlap with Site Boundary (if any):
Primary Service - Shop	Distance: 103m
	No. of Shops within Site Boundary (if any): 0
Primary Service – Primary School	Distance: 478m
	No. of Primary Schools within Site Boundary (if any): 0
Primary Service – Secondary School/College	Distance: 7059m
	No. of Secondary Schools/Colleges within Site Boundary (if any): 0
Primary Service – Surgery	Distance: 465m
	No. of Surgeries within Site Boundary (if any): 0
Town Centre	Distance: 10927m - Grantham Town Centre
	% Overlap with Site Boundary (if any):
Open Space	Distance: 268m - Woolsthorpe Road
	% Overlap with Site Boundary (if any):
TRANSPORTATION	
Bus Route	Distance: 85m
Bus Stop	Distance: 96m
	No. of Bus Stops within Site Boundary (if any): 0
Train Station	Distance: 10770m
	No. of Train Stations within Site Boundary (if any): 0
Public Right of Way (PROW)	Distance: 56m - NE of Colsterworth

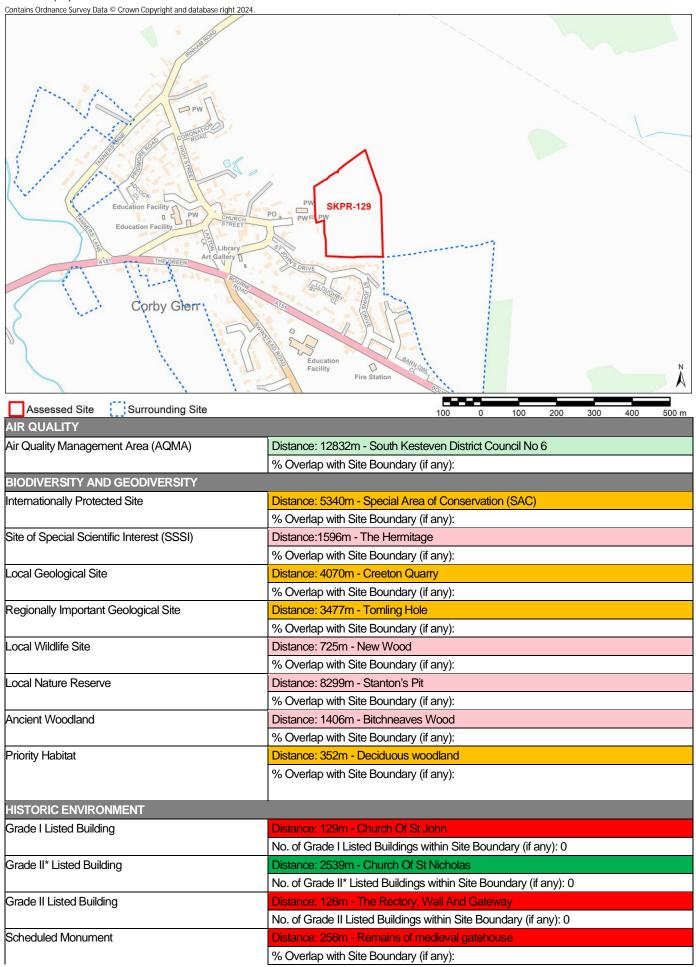
Notes:

\* Distances from sites to constraints have been calculated from a single point at the centre of each site boundary \*\* % Overlaps and Point Counts have been generated using the full extent of the site boundary of each site

<sup>\*\*\*</sup> In cases where % Overlap is 0 this means the constraint is **adjacent** to the site. Sites with no overlaps will be left blank

Site Name Land to the east of Church Street, Corby Glen

Site Area (ha) 3.9



Conservation Area	Distance: 76m - Corby Glen Conservation Area
	% Overlap with Site Boundary (if any): 0
Registered Park and Garden	Distance: 3405m - Grimsthorpe Castle
	% Overlap with Site Boundary (if any):
LANDSCAPE	
Tree Preservation Order (TPO)	Distance: 150m - 93- Corby Glen Rectory
	No. of TPO's within Site Boundary (if any): 0
Flood Zone 2	Distance: 601
	% Overlap with Site Boundary (if any):
Flood Zone 3	Distance: 609
	% Overlap with Site Boundary (if any):
LAND, SOIL, AND WATER RESOURCES	
Agricultural Land Classification – Grade I	% Overlap with Site Boundary (if any): No Overlap with Grade 1 Agricultural Land
Agricultural Land Classification – Grade II	% Overlap with Site Boundary (if any): No Overlap with Grade 2 Agricultural Land
Agricultural Land Classification – Grade III	% Overlap with Site Boundary (if any): 100% - Overlap with Grade 3 Agricultural Land
Mineral Safeguarding Area	% Overlap with Site Boundary (if any): Limestone Mineral Safeguarding Area (100% Overlap)
Mineral Consultation Area	% Overlap with Site Boundary (if any):
River	Distance: 695m
	% Overlap with Site Boundary (if any):
Source Protection Zone	% Overlap with Site Boundary (if any): Direct overlap with Source Protection Zones 2/2c and/or 3
COMMUNITY WELLBEING	
Employment Site	Distance: 9683m - SKLP236
	% Overlap with Site Boundary (if any):
Primary Service - Shop	Distance: 421m
	No. of Shops within Site Boundary (if any): 0
Primary Service – Primary School	Distance: 462m
	No. of Primary Schools within Site Boundary (if any): 0
Primary Service – Secondary School/College	Distance: 377m
	No. of Secondary Schools/Colleges within Site Boundary (if any): 0
Primary Service – Surgery	Distance: 373m
	No. of Surgeries within Site Boundary (if any): 0
Town Centre	Distance: 10219m - Bourne Town Centre
	% Overlap with Site Boundary (if any):
Open Space	Distance: 96m - Corby Glen Parish Church
	% Overlap with Site Boundary (if any):
TRANSPORTATION	
Bus Route	Distance: 383m
Bus Stop	Distance: 360m
	No. of Bus Stops within Site Boundary (if any): 0
Train Station	Distance: 13539m
	No. of Train Stations within Site Boundary (if any): 0
Public Right of Way (PROW)	Distance: 124m - SE out of Corby Glen

Notes:

\* Distances from sites to constraints have been calculated from a single point at the centre of each site boundary \*\* % Overlaps and Point Counts have been generated using the full extent of the site boundary of each site

<sup>\*\*\*</sup> In cases where % Overlap is 0 this means the constraint is **adjacent** to the site. Sites with no overlaps will be left blank

Site Name Land adjacent to Hill House, Tanner's Lane, Corby Glen

Site Area (ha) 3.68

Contains Ordnance Survey Data © Crown Copyright and database right 2024	SKPR-146  SKPR-146  PW  Education Facility  Education Facility  Education Facility  PW  Education Facility  Education Facility  PW  Education Facility  Educat
Assessed Site Surrounding Site	
AIR QUALITY	100 0 100 200 300 400 500 m
Air Quality Management Area (AQMA)	Distance: 12195m - South Kesteven District Council No 6 % Overlap with Site Boundary (if any):
BIODIVERSITY AND GEODIVERSITY	76 Overlap with one boundary (if arry).
Internationally Protected Site	Distance: 5962m - Special Area of Conservation (SAC)
,	% Overlap with Site Boundary (if any):
Site of Special Scientific Interest (SSSI)	Distance:1897m - The Hermitage
	% Overlap with Site Boundary (if any):
Local Geological Site	Distance: 4229m - Creeton Quarry
	% Overlap with Site Boundary (if any):
Regionally Important Geological Site	Distance: 2682m - Tomling Hole
	% Overlap with Site Boundary (if any):
Local Wildlife Site	
Local Wilding Oile	Distance: 818m - Burton Coggles Road Verge, East
Local Wilding Site	Distance: 818m - Burton Coggles Road Verge, East  % Overlap with Site Boundary (if any):
Local Nature Reserve	% Overlap with Site Boundary (if any): Distance: 8800m - Stanton's Pit
	% Overlap with Site Boundary (if any):  Distance: 8800m - Stanton's Pit  % Overlap with Site Boundary (if any):
	% Overlap with Site Boundary (if any):  Distance: 8800m - Stanton's Pit  % Overlap with Site Boundary (if any):  Distance: 2014m - Old Park Wood
Local Nature Reserve  Ancient Woodland	% Overlap with Site Boundary (if any):  Distance: 8800m - Stanton's Pit  % Overlap with Site Boundary (if any):  Distance: 2014m - Old Park Wood  % Overlap with Site Boundary (if any):
Local Nature Reserve	% Overlap with Site Boundary (if any):  Distance: 8800m - Stanton's Pit  % Overlap with Site Boundary (if any):  Distance: 2014m - Old Park Wood  % Overlap with Site Boundary (if any):  Distance: 520m - Good quality semi-improved grassland
Local Nature Reserve  Ancient Woodland	% Overlap with Site Boundary (if any):  Distance: 8800m - Stanton's Pit  % Overlap with Site Boundary (if any):  Distance: 2014m - Old Park Wood  % Overlap with Site Boundary (if any):
Local Nature Reserve  Ancient Woodland  Priority Habitat	% Overlap with Site Boundary (if any):  Distance: 8800m - Stanton's Pit  % Overlap with Site Boundary (if any):  Distance: 2014m - Old Park Wood  % Overlap with Site Boundary (if any):  Distance: 520m - Good quality semi-improved grassland
Local Nature Reserve  Ancient Woodland  Priority Habitat  HISTORIC ENVIRONMENT	% Overlap with Site Boundary (if any):  Distance: 8800m - Stanton's Pit  % Overlap with Site Boundary (if any):  Distance: 2014m - Old Park Wood  % Overlap with Site Boundary (if any):  Distance: 520m - Good quality semi-improved grassland  % Overlap with Site Boundary (if any):
Local Nature Reserve  Ancient Woodland  Priority Habitat	% Overlap with Site Boundary (if any):  Distance: 8800m - Stanton's Pit  % Overlap with Site Boundary (if any):  Distance: 2014m - Old Park Wood  % Overlap with Site Boundary (if any):  Distance: 520m - Good quality semi-improved grassland  % Overlap with Site Boundary (if any):  Distance: 581m - Willoughby Memorial Library And Art Gallery
Local Nature Reserve  Ancient Woodland  Priority Habitat  HISTORIC ENVIRONMENT  Grade I Listed Building	% Overlap with Site Boundary (if any):  Distance: 8800m - Stanton's Pit  % Overlap with Site Boundary (if any):  Distance: 2014m - Old Park Wood  % Overlap with Site Boundary (if any):  Distance: 520m - Good quality semi-improved grassland  % Overlap with Site Boundary (if any):  Distance: 581m - Willoughby Memorial Library And Art Gallery  No. of Grade I Listed Buildings within Site Boundary (if any): 0
Local Nature Reserve  Ancient Woodland  Priority Habitat  HISTORIC ENVIRONMENT	% Overlap with Site Boundary (if any):  Distance: 8800m - Stanton's Pit  % Overlap with Site Boundary (if any):  Distance: 2014m - Old Park Wood  % Overlap with Site Boundary (if any):  Distance: 520m - Good quality semi-improved grassland  % Overlap with Site Boundary (if any):  Distance: 581m - Willoughby Memorial Library And Art Gallery  No. of Grade I Listed Buildings within Site Boundary (if any): 0  Distance: 2569m - Church Of St Nicholas
Local Nature Reserve  Ancient Woodland  Priority Habitat  HISTORIC ENVIRONMENT  Grade I Listed Building  Grade II* Listed Building	% Overlap with Site Boundary (if any):  Distance: 8800m - Stanton's Pit  % Overlap with Site Boundary (if any):  Distance: 2014m - Old Park Wood  % Overlap with Site Boundary (if any):  Distance: 520m - Good quality semi-improved grassland  % Overlap with Site Boundary (if any):  Distance: 581m - Willoughby Memorial Library And Art Gallery  No. of Grade I Listed Buildings within Site Boundary (if any): 0  Distance: 2569m - Church Of St Nicholas  No. of Grade II* Listed Buildings within Site Boundary (if any): 0
Local Nature Reserve  Ancient Woodland  Priority Habitat  HISTORIC ENVIRONMENT  Grade I Listed Building	% Overlap with Site Boundary (if any):  Distance: 8800m - Stanton's Pit  % Overlap with Site Boundary (if any):  Distance: 2014m - Old Park Wood  % Overlap with Site Boundary (if any):  Distance: 520m - Good quality semi-improved grassland  % Overlap with Site Boundary (if any):  Distance: 581m - Willoughby Memorial Library And Art Gallery  No. of Grade I Listed Buildings within Site Boundary (if any): 0  Distance: 2569m - Church Of St Nicholas  No. of Grade II* Listed Buildings within Site Boundary (if any): 0  Distance: 302m - 1, Irnham Road
Local Nature Reserve  Ancient Woodland  Priority Habitat  HISTORIC ENVIRONMENT  Grade I Listed Building  Grade II* Listed Building  Grade II Listed Building	% Overlap with Site Boundary (if any):  Distance: 8800m - Stanton's Pit  % Overlap with Site Boundary (if any):  Distance: 2014m - Old Park Wood  % Overlap with Site Boundary (if any):  Distance: 520m - Good quality semi-improved grassland  % Overlap with Site Boundary (if any):  Distance: 520m - Good quality semi-improved grassland  % Overlap with Site Boundary (if any):  Distance: 581m - Willoughby Memorial Library And Art Gallery  No. of Grade I Listed Buildings within Site Boundary (if any): 0  Distance: 2569m - Church Of St Nicholas  No. of Grade II* Listed Buildings within Site Boundary (if any): 0  Distance: 302m - 1, Irnham Road  No. of Grade II Listed Buildings within Site Boundary (if any): 0
Local Nature Reserve  Ancient Woodland  Priority Habitat  HISTORIC ENVIRONMENT  Grade I Listed Building  Grade II* Listed Building	% Overlap with Site Boundary (if any):  Distance: 8800m - Stanton's Pit  % Overlap with Site Boundary (if any):  Distance: 2014m - Old Park Wood  % Overlap with Site Boundary (if any):  Distance: 520m - Good quality semi-improved grassland  % Overlap with Site Boundary (if any):  Distance: 581m - Willoughby Memorial Library And Art Gallery  No. of Grade I Listed Buildings within Site Boundary (if any): 0  Distance: 2569m - Church Of St Nicholas  No. of Grade II* Listed Buildings within Site Boundary (if any): 0  Distance: 302m - 1, Irnham Road

Conservation Area	Distance: 130m - Corby Glen Conservation Area
0.000.000.000.000	% Overlap with Site Boundary (if any): 0
Registered Park and Garden	Distance: 4135m - Grimsthorpe Castle
	% Overlap with Site Boundary (if any):
LANDSCAPE	70 evenup war ete Beartaary (il arry).
Tree Preservation Order (TPO)	Distance: 144m - 118-Corby Glen (Tanners Lane)
	No. of TPO's within Site Boundary (if any): 0
	To so the min site Desirable (in sairy).
Flood Zone 2	Distance: 92
	% Overlap with Site Boundary (if any): 5
Flood Zone 3	Distance: 100
	% Overlap with Site Boundary (if any): 4
LAND, SOIL, AND WATER RESOURCES	( a. a., y)
Agricultural Land Classification – Grade I	% Overlap with Site Boundary (if any): No Overlap with Grade 1 Agricultural Land
Agricultural Land Classification – Grade II	% Overlap with Site Boundary (if any): No Overlap with Grade 2 Agricultural Land
Agricultural Land Classification – Grade III	% Overlap with Site Boundary (if any): 100% - Overlap with Grade 3 Agricultural Land
Mineral Safeguarding Area	% Overlap with Site Boundary (if any): Limestone Mineral Safeguarding Area (100%
	Overlap)
Mineral Consultation Area	% Overlap with Site Boundary (if any):
River	Distance: 139m
	% Overlap with Site Boundary (if any): 0
Source Protection Zone	% Overlap with Site Boundary (if any): Direct overlap with Source Protection Zones 2/20 and/or 3
COMMUNITY WELLBEING	
Employment Site	Distance: 10440m - SKLP236
	% Overlap with Site Boundary (if any):
Primary Service - Shop	Distance: 376m
	No. of Shops within Site Boundary (if any): 0
Primary Service – Primary School	Distance: 391m
	No. of Primary Schools within Site Boundary (if any): 0
Primary Service – Secondary School/College	Distance: 858m
	No. of Secondary Schools/Colleges within Site Boundary (if any): 0
Primary Service – Surgery	Distance: 967m
	No. of Surgeries within Site Boundary (if any): 0
Town Centre	Distance: 10996m - Bourne Town Centre
	% Overlap with Site Boundary (if any):
Open Space	Distance: 281m - Corby Glen Community Primary School
	% Overlap with Site Boundary (if any):
TRANSPORTATION	
TRANSPORTATION Bus Route	Distance: 354m
	Distance: 354m Distance: 459m
Bus Route	
Bus Route	Distance: 459m
Bus Route Bus Stop	Distance: 459m  No. of Bus Stops within Site Boundary (if any): 0

Notes:

\* Distances from sites to constraints have been calculated from a single point at the centre of each site boundary

\*\* % Overlaps and Point Counts have been generated using the full extent of the site boundary of each site

<sup>\*\*\*</sup> In cases where % Overlap is 0 this means the constraint is **adjacent** to the site. Sites with no overlaps will be left blank

Site Name Land off Tanner's Lane, Corby Glen

Site Area (ha) 0.64

Contains Ordnance Survey Data © Crown Copyright and database right	2024. Corby Pasture
	, in the second
	The Man of the second s
[E]	PW
13	ORONATO CO
	SKPR-147
	700
	Education Facility
	Education Facility  Educat
le l	XLibrary Art Gallery THE GREEN
\ <u>\</u>	80To
	The state of the s
	Corby Glerr
OMROAD	
STAIL	Education Facility
<u>A151</u>	Fire Station
Assessed Site Surrounding Site	100 0 100 200 300 400 500 m
AIR QUALITY	
Air Quality Management Area (AQMA)	Distance: 12374m - South Kesteven District Council No 6
	% Overlap with Site Boundary (if any):
BIODIVERSITY AND GEODIVERSITY	
Internationally Protected Site	Distance: 5783m - Special Area of Conservation (SAC)
	% Overlap with Site Boundary (if any):
Site of Special Scientific Interest (SSSI)	Distance:1949m - The Hermitage
	% Overlap with Site Boundary (if any):
Local Geological Site	Distance: 4069m - Creeton Quarry
	% Overlap with Site Boundary (if any):
Regionally Important Geological Site	Distance: 2814m - Tomling Hole
	% Overlap with Site Boundary (if any):
Local Wildlife Site	Distance: 960m - Burton Coggles Road Verge, East
Local Wildlife Site	Distance: 960m - Burton Coggles Road Verge, East % Overlap with Site Boundary (if any):
Local Wildlife Site  Local Nature Reserve	Distance: 960m - Burton Coggles Road Verge, East % Overlap with Site Boundary (if any): Distance: 8619m - Stanton's Pit
	Distance: 960m - Burton Coggles Road Verge, East  % Overlap with Site Boundary (if any):  Distance: 8619m - Stanton's Pit  % Overlap with Site Boundary (if any):
	Distance: 960m - Burton Coggles Road Verge, East % Overlap with Site Boundary (if any): Distance: 8619m - Stanton's Pit
Local Nature Reserve	Distance: 960m - Burton Coggles Road Verge, East  % Overlap with Site Boundary (if any):  Distance: 8619m - Stanton's Pit  % Overlap with Site Boundary (if any):  Distance: 1887m - Bitchneaves Wood  % Overlap with Site Boundary (if any):
Local Nature Reserve	Distance: 960m - Burton Coggles Road Verge, East % Overlap with Site Boundary (if any): Distance: 8619m - Stanton's Pit % Overlap with Site Boundary (if any): Distance: 1887m - Bitchneaves Wood
Local Nature Reserve Ancient Woodland	Distance: 960m - Burton Coggles Road Verge, East  % Overlap with Site Boundary (if any):  Distance: 8619m - Stanton's Pit  % Overlap with Site Boundary (if any):  Distance: 1887m - Bitchneaves Wood  % Overlap with Site Boundary (if any):
Local Nature Reserve  Ancient Woodland  Priority Habitat	Distance: 960m - Burton Coggles Road Verge, East % Overlap with Site Boundary (if any): Distance: 8619m - Stanton's Pit % Overlap with Site Boundary (if any): Distance: 1887m - Bitchneaves Wood % Overlap with Site Boundary (if any): Distance: 380m - Good quality semi-improved grassland
Local Nature Reserve  Ancient Woodland  Priority Habitat  HISTORIC ENVIRONMENT	Distance: 960m - Burton Coggles Road Verge, East % Overlap with Site Boundary (if any): Distance: 8619m - Stanton's Pit % Overlap with Site Boundary (if any): Distance: 1887m - Bitchneaves Wood % Overlap with Site Boundary (if any): Distance: 380m - Good quality semi-improved grassland % Overlap with Site Boundary (if any):
Local Nature Reserve  Ancient Woodland  Priority Habitat	Distance: 960m - Burton Coggles Road Verge, East % Overlap with Site Boundary (if any): Distance: 8619m - Stanton's Pit % Overlap with Site Boundary (if any): Distance: 1887m - Bitchneaves Wood % Overlap with Site Boundary (if any): Distance: 380m - Good quality semi-improved grassland % Overlap with Site Boundary (if any):  Distance: 427m - Willoughby Memorial Library And Art Gallery
Local Nature Reserve  Ancient Woodland  Priority Habitat  HISTORIC ENVIRONMENT  Grade I Listed Building	Distance: 960m - Burton Coggles Road Verge, East % Overlap with Site Boundary (if any): Distance: 8619m - Stanton's Pit % Overlap with Site Boundary (if any): Distance: 1887m - Bitchneaves Wood % Overlap with Site Boundary (if any): Distance: 380m - Good quality semi-improved grassland % Overlap with Site Boundary (if any):  Distance: 427m - Willoughby Memorial Library And Art Gallery No. of Grade I Listed Buildings within Site Boundary (if any): 0
Local Nature Reserve  Ancient Woodland  Priority Habitat  HISTORIC ENVIRONMENT	Distance: 960m - Burton Coggles Road Verge, East % Overlap with Site Boundary (if any): Distance: 8619m - Stanton's Pit % Overlap with Site Boundary (if any): Distance: 1887m - Bitchneaves Wood % Overlap with Site Boundary (if any): Distance: 380m - Good quality semi-improved grassland % Overlap with Site Boundary (if any):  Distance: 427m - Willoughby Memorial Library And Art Gallery No. of Grade I Listed Buildings within Site Boundary (if any): 0 Distance: 2419m - Church Of St Nicholas
Local Nature Reserve  Ancient Woodland  Priority Habitat  HISTORIC ENVIRONMENT  Grade I Listed Building  Grade II* Listed Building	Distance: 960m - Burton Coggles Road Verge, East % Overlap with Site Boundary (if any): Distance: 8619m - Stanton's Pit % Overlap with Site Boundary (if any): Distance: 1887m - Bitchneaves Wood % Overlap with Site Boundary (if any): Distance: 380m - Good quality semi-improved grassland % Overlap with Site Boundary (if any):  Distance: 427m - Willoughby Memorial Library And Art Gallery No. of Grade I Listed Buildings within Site Boundary (if any): 0  Distance: 2419m - Church Of St Nicholas No. of Grade II* Listed Buildings within Site Boundary (if any): 0
Local Nature Reserve  Ancient Woodland  Priority Habitat  HISTORIC ENVIRONMENT  Grade I Listed Building	Distance: 960m - Burton Coggles Road Verge, East % Overlap with Site Boundary (if any): Distance: 8619m - Stanton's Pit % Overlap with Site Boundary (if any): Distance: 1887m - Bitchneaves Wood % Overlap with Site Boundary (if any): Distance: 380m - Good quality semi-improved grassland % Overlap with Site Boundary (if any):  Distance: 427m - Willoughby Memorial Library And Art Gallery No. of Grade I Listed Buildings within Site Boundary (if any): 0  Distance: 2419m - Church Of St Nicholas No. of Grade II* Listed Buildings within Site Boundary (if any): 0  Distance: 220m - Corby Glen War Memorial
Local Nature Reserve  Ancient Woodland  Priority Habitat  HISTORIC ENVIRONMENT  Grade I Listed Building  Grade II* Listed Building  Grade II Listed Building	Distance: 960m - Burton Coggles Road Verge, East % Overlap with Site Boundary (if any): Distance: 8619m - Stanton's Pit % Overlap with Site Boundary (if any): Distance: 1887m - Bitchneaves Wood % Overlap with Site Boundary (if any): Distance: 380m - Good quality semi-improved grassland % Overlap with Site Boundary (if any):  Distance: 427m - Willoughby Memorial Library And Art Gallery No. of Grade I Listed Buildings within Site Boundary (if any): 0  Distance: 2419m - Church Of St Nicholas No. of Grade II* Listed Buildings within Site Boundary (if any): 0  Distance: 220m - Corby Glen War Memorial No. of Grade II Listed Buildings within Site Boundary (if any): 0
Local Nature Reserve  Ancient Woodland  Priority Habitat  HISTORIC ENVIRONMENT  Grade I Listed Building  Grade II* Listed Building	Distance: 960m - Burton Coggles Road Verge, East % Overlap with Site Boundary (if any):  Distance: 8619m - Stanton's Pit % Overlap with Site Boundary (if any):  Distance: 1887m - Bitchneaves Wood % Overlap with Site Boundary (if any):  Distance: 380m - Good quality semi-improved grassland % Overlap with Site Boundary (if any):  Distance: 427m - Willoughby Memorial Library And Art Gallery No. of Grade I Listed Buildings within Site Boundary (if any): 0  Distance: 2419m - Church Of St Nicholas No. of Grade II* Listed Buildings within Site Boundary (if any): 0  Distance: 220m - Corby Glen War Memorial No. of Grade II Listed Buildings within Site Boundary (if any): 0  Distance: 319m - Corby Glen market cross
Local Nature Reserve  Ancient Woodland  Priority Habitat  HISTORIC ENVIRONMENT  Grade I Listed Building  Grade II* Listed Building  Grade II Listed Building	Distance: 960m - Burton Coggles Road Verge, East % Overlap with Site Boundary (if any): Distance: 8619m - Stanton's Pit % Overlap with Site Boundary (if any): Distance: 1887m - Bitchneaves Wood % Overlap with Site Boundary (if any): Distance: 380m - Good quality semi-improved grassland % Overlap with Site Boundary (if any):  Distance: 427m - Willoughby Memorial Library And Art Gallery No. of Grade I Listed Buildings within Site Boundary (if any): 0  Distance: 2419m - Church Of St Nicholas No. of Grade II* Listed Buildings within Site Boundary (if any): 0  Distance: 220m - Corby Glen War Memorial No. of Grade II Listed Buildings within Site Boundary (if any): 0

Conservation Area	Distance: 0m - Corby Glen Conservation Area
	% Overlap with Site Boundary (if any): 100
Registered Park and Garden	Distance: 3972m - Grimsthorpe Castle
	% Overlap with Site Boundary (if any):
LANDSCAPE	
Tree Preservation Order (TPO)	Distance: 124m - 118-Corby Glen (Tanners Lane)
	No. of TPO's within Site Boundary (if any): 0
Flood Zone 2	Distance: 1
	% Overlap with Site Boundary (if any): 52
Flood Zone 3	Distance: 8
	% Overlap with Site Boundary (if any): 38
LAND, SOIL, AND WATER RESOURCES	
Agricultural Land Classification – Grade I	% Overlap with Site Boundary (if any): No Overlap with Grade 1 Agricultural Land
Agricultural Land Classification – Grade II	% Overlap with Site Boundary (if any): No Overlap with Grade 2 Agricultural Land
Agricultural Land Classification – Grade III	% Overlap with Site Boundary (if any): 100% - Overlap with Grade 3 Agricultural Land
Mineral Safeguarding Area	% Overlap with Site Boundary (if any): Limestone Mineral Safeguarding Area (100% Overlap)
Mineral Consultation Area	% Overlap with Site Boundary (if any):
River	Distance: 81m
	% Overlap with Site Boundary (if any):
Source Protection Zone	% Overlap with Site Boundary (if any): Direct overlap with Source Protection Zones 2/2c
	and/or 3
COMMUNITY WELLBEING	
Employment Site	Distance: 10282m - SKLP236
	% Overlap with Site Boundary (if any):
Primary Service - Shop	Distance: 271m
	No. of Shops within Site Boundary (if any): 0
Primary Service – Primary School	Distance: 235m
	No. of Primary Schools within Site Boundary (if any): 0
Primary Service – Secondary School/College	Distance: 690m
	No. of Secondary Schools/Colleges within Site Boundary (if any): 0
Primary Service – Surgery	Distance: 805m
	No. of Surgeries within Site Boundary (if any): 0
Town Centre	Distance: 10847m - Bourne Town Centre
	% Overlap with Site Boundary (if any):
Open Space	Distance: 102m - Corby Glen Community Primary School
	% Overlap with Site Boundary (if any):
TRANSPORTATION	
Bus Route	Distance: 187m
Bus Stop	Distance: 324m
	No. of Bus Stops within Site Boundary (if any): 0
Train Station	Distance: 13066m
	No. of Train Stations within Site Boundary (if any): 0
Public Right of Way (PROW)	Distance: 142m - Corby Glen SK 92 NE

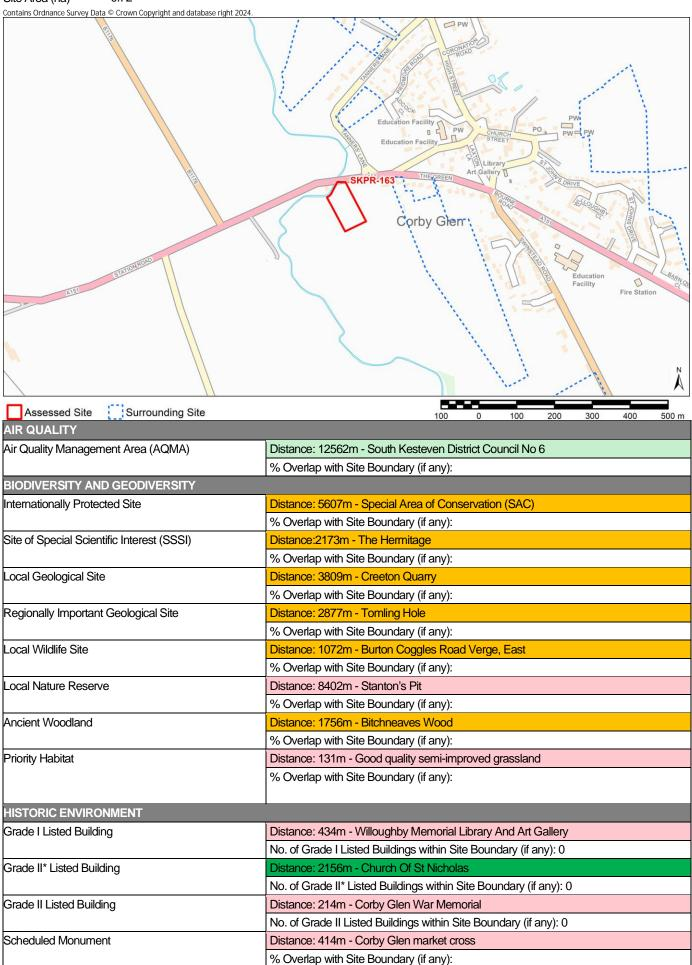
Notes:

\* Distances from sites to constraints have been calculated from a single point at the centre of each site boundary \*\* % Overlaps and Point Counts have been generated using the full extent of the site boundary of each site

<sup>\*\*\*</sup> In cases where % Overlap is 0 this means the constraint is **adjacent** to the site. Sites with no overlaps will be left blank

Site Name Land South of Station Road, West of Corby Glen

Site Area (ha) 0.72



Conservation Area	Distance: 117m - Corby Glen Conservation Area
Conservation Area	% Overlap with Site Boundary (if any):
Registered Park and Garden	Distance: 3859m - Grimsthorpe Castle
i tegistered i ark and Garden	% Overlap with Site Boundary (if any):
LANDSCAPE	70 Overlap with one boundary (if arry).
Tree Preservation Order (TPO)	Distance: 384m - 118-Corby Glen (Tanners Lane)
Trock rossivation cross (ii c)	No. of TPO's within Site Boundary (if any): 0
	riore in the Deantachy (in any), to
Flood Zone 2	Distance: 32
	% Overlap with Site Boundary (if any): 19
Flood Zone 3	Distance: 33
	% Overlap with Site Boundary (if any): 16
LAND, SOIL, AND WATER RESOURCES	
Agricultural Land Classification – Grade I	% Overlap with Site Boundary (if any): No Overlap with Grade 1 Agricultural Land
Agricultural Land Classification – Grade II	% Overlap with Site Boundary (if any): No Overlap with Grade 2 Agricultural Land
Agricultural Land Classification – Grade III	% Overlap with Site Boundary (if any): 100% - Overlap with Grade 3 Agricultural Land
Mineral Safeguarding Area	% Overlap with Site Boundary (if any): Limestone Mineral Safeguarding Area (100% Overlap)
Mineral Consultation Area	% Overlap with Site Boundary (if any):
ivilieral consultation Area	70 Overlap with one boundary (if arry).
River	Distance: 35m
	% Overlap with Site Boundary (if any): 14
Source Protection Zone	% Overlap with Site Boundary (if any): Direct overlap with Source Protection Zones 2/2c and/or 3
COMMUNITY WELLBEING	
Employment Site	Distance: 10179m - SKLP236
	% Overlap with Site Boundary (if any):
Primary Service - Shop	Distance: 427m
	No. of Shops within Site Boundary (if any): 0
Primary Service – Primary School	Distance: 311m
	No. of Primary Schools within Site Boundary (if any): 0
Primary Service – Secondary School/College	Distance: 612m
	No. of Secondary Schools/Colleges within Site Boundary (if any): 0
Primary Service – Surgery	Distance: 740m
	No. of Surgeries within Site Boundary (if any): 0
Town Centre	Distance: 10766m - Bourne Town Centre
	% Overlap with Site Boundary (if any):
Open Space	Distance: 118m - The Green
	% Overlap with Site Boundary (if any):
TRANSPORTATION	
Bus Route	Distance: 62m
Bus Stop	Distance: 411m
	No. of Bus Stops within Site Boundary (if any): 0
Train Station	Distance: 13247m
1	No. of Train Stations within Site Boundary (if any): 0
Public Right of Way (PROW)	Distance: 246m - SW of Corby Glen and Joins FP 7

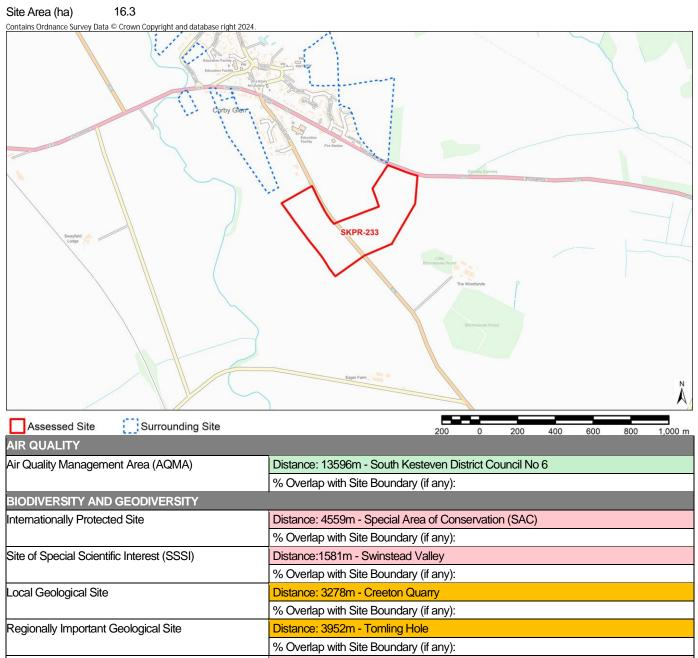
Notes:

\* Distances from sites to constraints have been calculated from a single point at the centre of each site boundary

\*\* % Overlaps and Point Counts have been generated using the full extent of the site boundary of each site

<sup>\*\*\*</sup> In cases where % Overlap is 0 this means the constraint is **adjacent** to the site. Sites with no overlaps will be left blank

Site Name Land fronting Bourne and Swinstead Roads east of Corby Glen



Distance. 4009111 - Opecial Area of Conservation (OAC)
% Overlap with Site Boundary (if any):
Distance:1581m - Swinstead Valley
% Overlap with Site Boundary (if any):
Distance: 3278m - Creeton Quarry
% Overlap with Site Boundary (if any):
Distance: 3952m - Tomling Hole
% Overlap with Site Boundary (if any):
Distance: 666m - Bitchneaves Wood
% Overlap with Site Boundary (if any):
Distance: 7460m - Stanton's Pit
% Overlap with Site Boundary (if any):
Distance: 668m - Bitchneaves Wood
% Overlap with Site Boundary (if any):
Distance: 327m - Traditional orchard
% Overlap with Site Boundary (if any):
Distance: 850m - Willoughby Memorial Library And Art Gallery
No. of Grade I Listed Buildings within Site Boundary (if any): 0
Distance: 1890m - Church Of St Nicholas
No. of Grade II* Listed Buildings within Site Boundary (if any): 0
Distance: 861m - The Rectory, Wall And Gateway
No. of Grade II Listed Buildings within Site Boundary (if any): 0
Distance: 946m - Remains of medieval gatehouse
% Overlap with Site Boundary (if any):

Conservation Area	Distance: 712m - Corby Glen Conservation Area
	% Overlap with Site Boundary (if any):
Registered Park and Garden	Distance: 2774m - Grimsthorpe Castle
	% Overlap with Site Boundary (if any):
LANDSCAPE	
Tree Preservation Order (TPO)	Distance: 358m - 344- Corby Glen Bourne Road
	No. of TPO's within Site Boundary (if any): 0
Flood Zone 2	Distance: 632
	% Overlap with Site Boundary (if any):
Flood Zone 3	Distance: 633
	% Overlap with Site Boundary (if any):
LAND, SOIL, AND WATER RESOURCES	
Agricultural Land Classification – Grade I	% Overlap with Site Boundary (if any): No Overlap with Grade 1 Agricultural Land
Agricultural Land Classification – Grade II	% Overlap with Site Boundary (if any): No Overlap with Grade 2 Agricultural Land
Agricultural Land Classification – Grade III	% Overlap with Site Boundary (if any): 100% - Overlap with Grade 3 Agricultural Land
Mineral Safeguarding Area	% Overlap with Site Boundary (if any): Limestone Mineral Safeguarding Area (100% Overlap)
Mineral Consultation Area	% Overlap with Site Boundary (if any):
River	Distance: 624m
	% Overlap with Site Boundary (if any):
Source Protection Zone	% Overlap with Site Boundary (if any): Direct overlap with Source Protection Zones 2/2c and/or 3
COMMUNITY WELLBEING	
Employment Site	Distance: 9095m - SKLP236
	% Overlap with Site Boundary (if any):
Primary Service - Shop	Distance: 1094m
	No. of Shops within Site Boundary (if any): 0
Primary Service – Primary School	Distance: 1023m
	No. of Primary Schools within Site Boundary (if any): 0
Primary Service – Secondary School/College	Distance: 563m
	No. of Secondary Schools/Colleges within Site Boundary (if any): 0
Primary Service – Surgery	Distance: 493m
	No. of Surgeries within Site Boundary (if any): 0
1	
Town Centre	Distance: 9696m - Bourne Town Centre
Town Centre	Distance: 9696m - Bourne Town Centre  % Overlap with Site Boundary (if any):
Town Centre Open Space	
	% Overlap with Site Boundary (if any):
	% Overlap with Site Boundary (if any):  Distance: 297m - Corby Glen Playing Field
Open Space TRANSPORTATION Bus Route	% Overlap with Site Boundary (if any):  Distance: 297m - Corby Glen Playing Field
Open Space TRANSPORTATION	% Overlap with Site Boundary (if any):  Distance: 297m - Corby Glen Playing Field  % Overlap with Site Boundary (if any): 0  Distance: 42m  Distance: 988m
Open Space  TRANSPORTATION  Bus Route  Bus Stop	% Overlap with Site Boundary (if any):  Distance: 297m - Corby Glen Playing Field % Overlap with Site Boundary (if any): 0  Distance: 42m  Distance: 988m  No. of Bus Stops within Site Boundary (if any): 0
Open Space TRANSPORTATION Bus Route	% Overlap with Site Boundary (if any):  Distance: 297m - Corby Glen Playing Field % Overlap with Site Boundary (if any): 0  Distance: 42m  Distance: 988m  No. of Bus Stops within Site Boundary (if any): 0  Distance: 14291m
Open Space  TRANSPORTATION  Bus Route  Bus Stop	% Overlap with Site Boundary (if any):  Distance: 297m - Corby Glen Playing Field % Overlap with Site Boundary (if any): 0  Distance: 42m  Distance: 988m  No. of Bus Stops within Site Boundary (if any): 0

Notes:

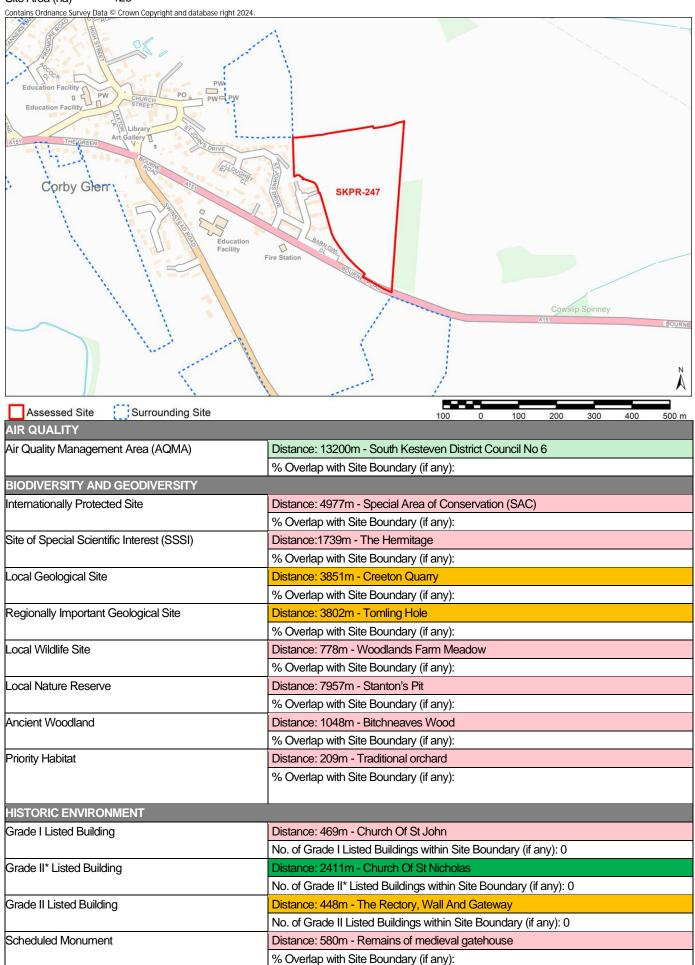
\* Distances from sites to constraints have been calculated from a single point at the centre of each site boundary

\*\* % Overlaps and Point Counts have been generated using the full extent of the site boundary of each site

<sup>\*\*\*</sup> In cases where % Overlap is 0 this means the constraint is **adjacent** to the site. Sites with no overlaps will be left blank

Site Name Land North of Bourne Road, Corby Glen

Site Area (ha) 126



Town Centre  Open Space  TRANSPORTATION  Bus Route  Bus Stop  Train Station	Distance: 9869m - Bourne Town Centre  % Overlap with Site Boundary (if any):  Distance: 175m  % Overlap with Site Boundary (if any):  Distance: 437m  Distance: 670m  No. of Bus Stops within Site Boundary (if any): 0  Distance: 13908m  No. of Train Stations within Site Boundary (if any): 0
Open Space TRANSPORTATION Bus Route Bus Stop	% Overlap with Site Boundary (if any):  Distance: 175m % Overlap with Site Boundary (if any):  Distance: 437m  Distance: 670m  No. of Bus Stops within Site Boundary (if any): 0
Open Space TRANSPORTATION Bus Route	% Overlap with Site Boundary (if any):  Distance: 175m  % Overlap with Site Boundary (if any):  Distance: 437m  Distance: 670m
Open Space TRANSPORTATION Bus Route	% Overlap with Site Boundary (if any):  Distance: 175m % Overlap with Site Boundary (if any):  Distance: 437m
Open Space TRANSPORTATION	% Overlap with Site Boundary (if any):  Distance: 175m  % Overlap with Site Boundary (if any):
Open Space	% Overlap with Site Boundary (if any): Distance: 175m
	% Overlap with Site Boundary (if any): Distance: 175m
	% Overlap with Site Boundary (if any):
Town Centre	
Town Centre	Distance, 3003HT - Douthe Town Centre
	No. of Surgeries within Site Boundary (if any): 0
Primary Service – Surgery	Distance: 272m
	No. of Secondary Schools/Colleges within Site Boundary (if any): 0
Primary Service – Secondary School/College	Distance: 388m
·	No. of Primary Schools within Site Boundary (if any): 0
Primary Service – Primary School	Distance: 753m
	No. of Shops within Site Boundary (if any): 0
Primary Service - Shop	Distance: 756m
	% Overlap with Site Boundary (if any):
Employment Site	Distance: 9323m - SKLP236
COMMUNITY WELLBEING	
553.551156666112515	and/or 3
Source Protection Zone	% Overlap with Site Boundary (if any): Direct overlap with Source Protection Zones 2/2c
I (IVO)	% Overlap with Site Boundary (if any):
River	Distance: 805m
Mineral Consultation Area	% Overlap with Site Boundary (if any):
Mineral Safeguarding Area	% Overlap with Site Boundary (if any): Limestone Mineral Safeguarding Area (100% Overlap)
Agricultural Land Classification – Grade III	% Overlap with Site Boundary (if any): 100% - Overlap with Grade 3 Agricultural Land
Agricultural Land Classification – Grade II	% Overlap with Site Boundary (if any): No Overlap with Grade 2 Agricultural Land
Agricultural Land Classification – Grade I	% Overlap with Site Boundary (if any): No Overlap with Grade 1 Agricultural Land
LAND, SOIL, AND WATER RESOURCES	
	% Overlap with Site Boundary (if any):
Flood Zone 3	Distance: 821
	% Overlap with Site Boundary (if any):
Flood Zone 2	Distance: 804
	No. of TPO's within Site Boundary (if any): 0
Tree Preservation Order (TPO)	Distance: 188m - 344- Corby Glen Bourne Road
LANDSCAPE	
	% Overlap with Site Boundary (if any):
Registered Park and Garden	Distance: 3037m - Grimsthorpe Castle
1	% Overlap with Site Boundary (if any):
Conservation Area	Distance: 351m - Corby Glen Conservation Area

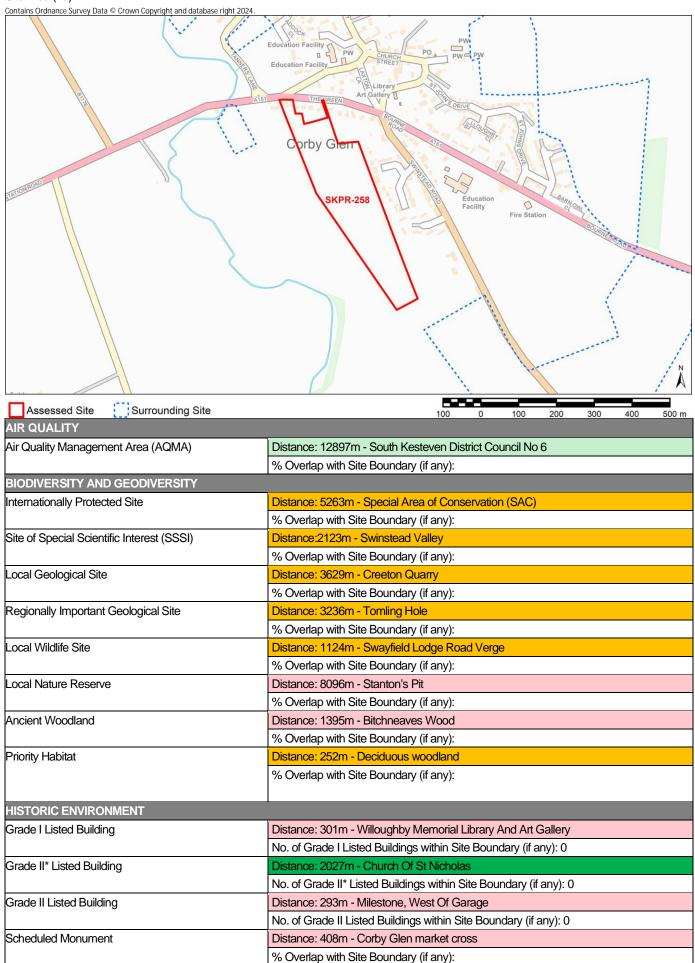
Notes:

\* Distances from sites to constraints have been calculated from a single point at the centre of each site boundary \*\* % Overlaps and Point Counts have been generated using the full extent of the site boundary of each site

<sup>\*\*\*</sup> In cases where % Overlap is 0 this means the constraint is **adjacent** to the site. Sites with no overlaps will be left blank

Site Name Land off The Green, Corby Glen

Site Area (ha) 6.37



Conservation Area	Distance: 182m - Corby Glen Conservation Area
	% Overlap with Site Boundary (if any): 0
Registered Park and Garden	Distance: 3498m - Grimsthorpe Castle
	% Overlap with Site Boundary (if any):
LANDSCAPE	, consequent and a second seco
Tree Preservation Order (TPO)	Distance: 362m - 42-Corby Glen (Todds Lane)
, ,	No. of TPO's within Site Boundary (if any): 0
Flood Zone 2	Distance: 222
	% Overlap with Site Boundary (if any):
Flood Zone 3	Distance: 242
	% Overlap with Site Boundary (if any):
LAND, SOIL, AND WATER RESOURCES	
Agricultural Land Classification – Grade I	% Overlap with Site Boundary (if any): No Overlap with Grade 1 Agricultural Land
Agricultural Land Classification – Grade II	% Overlap with Site Boundary (if any): No Overlap with Grade 2 Agricultural Land
Agricultural Land Classification – Grade III	% Overlap with Site Boundary (if any): 100% - Overlap with Grade 3 Agricultural Land
Mineral Safeguarding Area	% Overlap with Site Boundary (if any): Limestone Mineral Safeguarding Area (100%
	Overlap)
Mineral Consultation Area	% Overlap with Site Boundary (if any):
River	Distance: 234m
	% Overlap with Site Boundary (if any):
Source Protection Zone	% Overlap with Site Boundary (if any): Direct overlap with Source Protection Zones 2/2c and/or 3
COMMUNITY WELLBEING	
Employment Site	Distance: 9818m - SKLP236
	% Overlap with Site Boundary (if any):
Primary Service - Shop	Distance: 489m
	No. of Shops within Site Boundary (if any): 0
Primary Service – Primary School	Distance: 371m
	No. of Primary Schools within Site Boundary (if any): 0
Primary Service – Secondary School/College	Distance: 291m
	No. of Secondary Schools/Colleges within Site Boundary (if any): 0
Primary Service – Surgery	Distance: 416m
	No. of Surgeries within Site Boundary (if any): 0
Town Centre	Distance: 10407m - Bourne Town Centre
	% Overlap with Site Boundary (if any):
Open Space	Distance: 250m - Charles Read High School
open open	
	% Overlap with Site Boundary (if any): 0
TRANSPORTATION	% Overlap with Site Boundary (if any): 0
	Distance: 183m
TRANSPORTATION	
TRANSPORTATION Bus Route	Distance: 183m
TRANSPORTATION Bus Route	Distance: 183m  Distance: 400m
TRANSPORTATION Bus Route Bus Stop	Distance: 183m  Distance: 400m  No. of Bus Stops within Site Boundary (if any): 0

Notes:

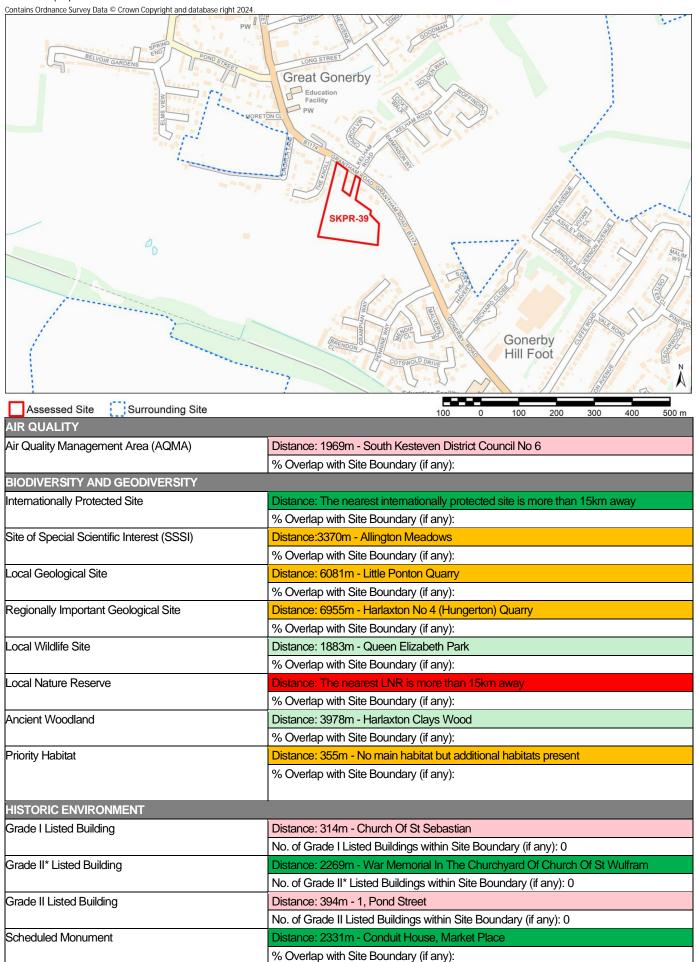
\* Distances from sites to constraints have been calculated from a single point at the centre of each site boundary

\*\* % Overlaps and Point Counts have been generated using the full extent of the site boundary of each site

<sup>\*\*\*</sup> In cases where % Overlap is 0 this means the constraint is **adjacent** to the site. Sites with no overlaps will be left blank

Site Name Land South of Grantham Road, Great Gonerby

Site Area (ha) 1.72



Conservation Area	Distance: 260m - Great Gonerby Conservation Area
	% Overlap with Site Boundary (if any):
Registered Park and Garden	Distance: 2520m - Belton House
	% Overlap with Site Boundary (if any):
LANDSCAPE	
Tree Preservation Order (TPO)	Distance: 195m - 262- Great Gonerby
	No. of TPO's within Site Boundary (if any): 0
Flood Zone 2	Distance: 1898
	% Overlap with Site Boundary (if any):
Flood Zone 3	Distance: 1913
	% Overlap with Site Boundary (if any):
LAND, SOIL, AND WATER RESOURCES	
Agricultural Land Classification – Grade I	% Overlap with Site Boundary (if any): No Overlap with Grade 1 Agricultural Land
Agricultural Land Classification – Grade II	% Overlap with Site Boundary (if any): 69% - Overlap with Grade 2 Agricultural Land
Agricultural Land Classification – Grade III	% Overlap with Site Boundary (if any): 31% - Overlap with Grade 3 Agricultural Land
Mineral Safeguarding Area	% Overlap with Site Boundary (if any):
Mineral Consultation Area	% Overlap with Site Boundary (if any):
River	Distance: 1960m
	% Overlap with Site Boundary (if any):
Source Protection Zone	% Overlap with Site Boundary (if any): No overlap with Source Protection Zones
COMMUNITY WELLBEING	
Employment Site	Distance: 4330m - SKLP323
	Distance. 4000m Ortel 020
	% Overlap with Site Boundary (if any):
Primary Service - Shop	
	% Overlap with Site Boundary (if any):
	% Overlap with Site Boundary (if any): Distance: 438m
Primary Service - Shop	% Overlap with Site Boundary (if any):  Distance: 438m  No. of Shops within Site Boundary (if any): 0
Primary Service - Shop	% Overlap with Site Boundary (if any):  Distance: 438m  No. of Shops within Site Boundary (if any): 0  Distance: 347m
Primary Service - Shop Primary Service – Primary School	% Overlap with Site Boundary (if any):  Distance: 438m  No. of Shops within Site Boundary (if any): 0  Distance: 347m  No. of Primary Schools within Site Boundary (if any): 0
Primary Service - Shop Primary Service – Primary School	% Overlap with Site Boundary (if any):  Distance: 438m  No. of Shops within Site Boundary (if any): 0  Distance: 347m  No. of Primary Schools within Site Boundary (if any): 0  Distance: 1624m
Primary Service - Shop  Primary Service - Primary School  Primary Service - Secondary School/College	% Overlap with Site Boundary (if any):  Distance: 438m  No. of Shops within Site Boundary (if any): 0  Distance: 347m  No. of Primary Schools within Site Boundary (if any): 0  Distance: 1624m  No. of Secondary Schools/Colleges within Site Boundary (if any): 0
Primary Service - Shop  Primary Service - Primary School  Primary Service - Secondary School/College	% Overlap with Site Boundary (if any):  Distance: 438m  No. of Shops within Site Boundary (if any): 0  Distance: 347m  No. of Primary Schools within Site Boundary (if any): 0  Distance: 1624m  No. of Secondary Schools/Colleges within Site Boundary (if any): 0  Distance: 1790m
Primary Service - Shop  Primary Service - Primary School  Primary Service - Secondary School/College  Primary Service - Surgery	% Overlap with Site Boundary (if any):  Distance: 438m  No. of Shops within Site Boundary (if any): 0  Distance: 347m  No. of Primary Schools within Site Boundary (if any): 0  Distance: 1624m  No. of Secondary Schools/Colleges within Site Boundary (if any): 0  Distance: 1790m  No. of Surgeries within Site Boundary (if any): 0
Primary Service - Shop  Primary Service - Primary School  Primary Service - Secondary School/College  Primary Service - Surgery	% Overlap with Site Boundary (if any):  Distance: 438m  No. of Shops within Site Boundary (if any): 0  Distance: 347m  No. of Primary Schools within Site Boundary (if any): 0  Distance: 1624m  No. of Secondary Schools/Colleges within Site Boundary (if any): 0  Distance: 1790m  No. of Surgeries within Site Boundary (if any): 0  Distance: 2036m - Grantham Town Centre
Primary Service - Shop  Primary Service - Primary School  Primary Service - Secondary School/College  Primary Service - Surgery  Town Centre	% Overlap with Site Boundary (if any):  Distance: 438m  No. of Shops within Site Boundary (if any): 0  Distance: 347m  No. of Primary Schools within Site Boundary (if any): 0  Distance: 1624m  No. of Secondary Schools/Colleges within Site Boundary (if any): 0  Distance: 1790m  No. of Surgeries within Site Boundary (if any): 0  Distance: 2036m - Grantham Town Centre  % Overlap with Site Boundary (if any):
Primary Service - Shop  Primary Service - Primary School  Primary Service - Secondary School/College  Primary Service - Surgery  Town Centre	% Overlap with Site Boundary (if any):  Distance: 438m  No. of Shops within Site Boundary (if any): 0  Distance: 347m  No. of Primary Schools within Site Boundary (if any): 0  Distance: 1624m  No. of Secondary Schools/Colleges within Site Boundary (if any): 0  Distance: 1790m  No. of Surgeries within Site Boundary (if any): 0  Distance: 2036m - Grantham Town Centre  % Overlap with Site Boundary (if any):  Distance: 177m - Pennine Way
Primary Service - Shop  Primary Service - Primary School  Primary Service - Secondary School/College  Primary Service - Surgery  Town Centre  Open Space	% Overlap with Site Boundary (if any):  Distance: 438m  No. of Shops within Site Boundary (if any): 0  Distance: 347m  No. of Primary Schools within Site Boundary (if any): 0  Distance: 1624m  No. of Secondary Schools/Colleges within Site Boundary (if any): 0  Distance: 1790m  No. of Surgeries within Site Boundary (if any): 0  Distance: 2036m - Grantham Town Centre  % Overlap with Site Boundary (if any):  Distance: 177m - Pennine Way
Primary Service - Shop  Primary Service - Primary School  Primary Service - Secondary School/College  Primary Service - Surgery  Town Centre  Open Space  TRANSPORTATION	% Overlap with Site Boundary (if any):  Distance: 438m  No. of Shops within Site Boundary (if any): 0  Distance: 347m  No. of Primary Schools within Site Boundary (if any): 0  Distance: 1624m  No. of Secondary Schools/Colleges within Site Boundary (if any): 0  Distance: 1790m  No. of Surgeries within Site Boundary (if any): 0  Distance: 2036m - Grantham Town Centre  % Overlap with Site Boundary (if any):  Distance: 177m - Pennine Way  % Overlap with Site Boundary (if any):
Primary Service - Shop  Primary Service - Primary School  Primary Service - Secondary School/College  Primary Service - Surgery  Town Centre  Open Space  TRANSPORTATION  Bus Route	% Overlap with Site Boundary (if any):  Distance: 438m  No. of Shops within Site Boundary (if any): 0  Distance: 347m  No. of Primary Schools within Site Boundary (if any): 0  Distance: 1624m  No. of Secondary Schools/Colleges within Site Boundary (if any): 0  Distance: 1790m  No. of Surgeries within Site Boundary (if any): 0  Distance: 2036m - Grantham Town Centre  % Overlap with Site Boundary (if any):  Distance: 177m - Pennine Way  % Overlap with Site Boundary (if any):
Primary Service - Shop  Primary Service - Primary School  Primary Service - Secondary School/College  Primary Service - Surgery  Town Centre  Open Space  TRANSPORTATION  Bus Route	% Overlap with Site Boundary (if any):  Distance: 438m  No. of Shops within Site Boundary (if any): 0  Distance: 347m  No. of Primary Schools within Site Boundary (if any): 0  Distance: 1624m  No. of Secondary Schools/Colleges within Site Boundary (if any): 0  Distance: 1790m  No. of Surgeries within Site Boundary (if any): 0  Distance: 2036m - Grantham Town Centre  % Overlap with Site Boundary (if any):  Distance: 177m - Pennine Way  % Overlap with Site Boundary (if any):  Distance: 97m  Distance: 164m
Primary Service - Shop  Primary Service - Primary School  Primary Service - Secondary School/College  Primary Service - Surgery  Town Centre  Open Space  TRANSPORTATION  Bus Route  Bus Stop	% Overlap with Site Boundary (if any):  Distance: 438m  No. of Shops within Site Boundary (if any): 0  Distance: 347m  No. of Primary Schools within Site Boundary (if any): 0  Distance: 1624m  No. of Secondary Schools/Colleges within Site Boundary (if any): 0  Distance: 1790m  No. of Surgeries within Site Boundary (if any): 0  Distance: 2036m - Grantham Town Centre  % Overlap with Site Boundary (if any):  Distance: 177m - Pennine Way  % Overlap with Site Boundary (if any):  Distance: 97m  Distance: 164m  No. of Bus Stops within Site Boundary (if any): 0

Notes:

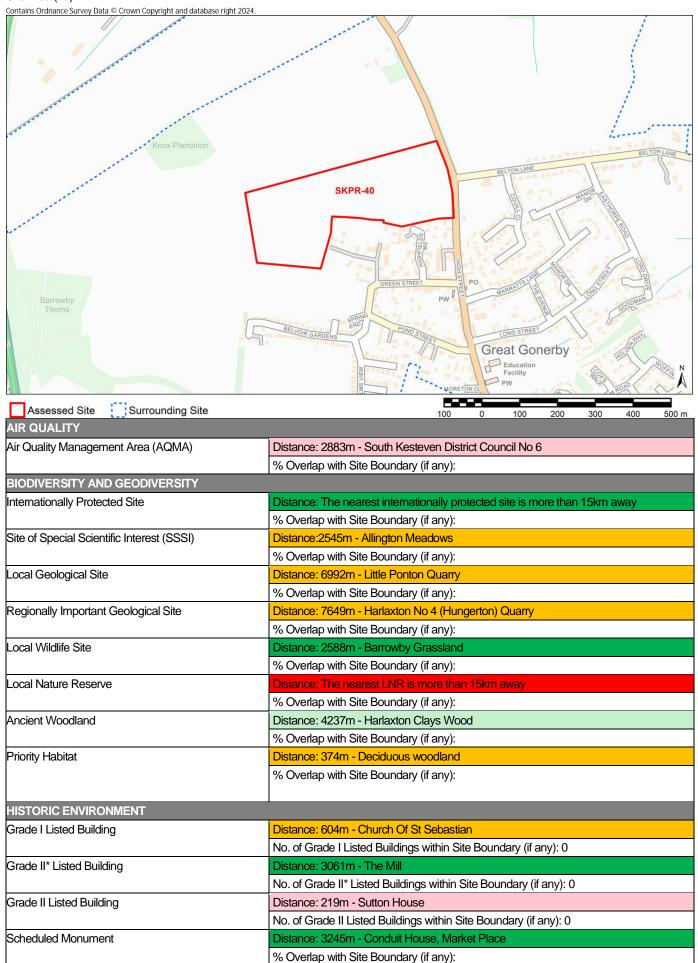
\* Distances from sites to constraints have been calculated from a single point at the centre of each site boundary

\*\* % Overlaps and Point Counts have been generated using the full extent of the site boundary of each site

\*\*\* In cases where % Overlap is 0 this means the constraint is **adjacent** to the site. Sites with no overlaps will be left blank

Site Name Newark Hill, Great Gonerby

Site Area (ha) 8.8



Conservation Area	Distance: 166m - Great Gonerby Conservation Area
	% Overlap with Site Boundary (if any):
Registered Park and Garden	Distance: 2952m - Belton House
	% Overlap with Site Boundary (if any):
LANDSCAPE	
Tree Preservation Order (TPO)	Distance: 249m - 231- Great Gonerby Green Street
	No. of TPO's within Site Boundary (if any): 0
Flood Zone 2	Distance: 2101
	% Overlap with Site Boundary (if any):
Flood Zone 3	Distance: 2101
	% Overlap with Site Boundary (if any):
LAND, SOIL, AND WATER RESOURCES	
Agricultural Land Classification – Grade I	% Overlap with Site Boundary (if any): No Overlap with Grade 1 Agricultural Land
Agricultural Land Classification – Grade II	% Overlap with Site Boundary (if any): 100% - Overlap with Grade 2 Agricultural Land
Agricultural Land Classification – Grade III	% Overlap with Site Boundary (if any): No Overlap with Grade 3 Agricultural Land
Mineral Safeguarding Area	% Overlap with Site Boundary (if any):
Mineral Consultation Area	% Overlap with Site Boundary (if any):
River	Distance: 2522m
	% Overlap with Site Boundary (if any):
Source Protection Zone	% Overlap with Site Boundary (if any): No overlap with Source Protection Zones
COMMUNITY WELLBEING	
Employment Site	Distance: 5224m - SKLP323
	% Overlap with Site Boundary (if any):
Primary Service - Shop	Distance: 488m
	No. of Shops within Site Boundary (if any): 0
Primary Service – Primary School	Distance: 573m
	No. of Primary Schools within Site Boundary (if any): 0
Primary Service – Secondary School/College	Distance: 2472m
	No. of Secondary Schools/Colleges within Site Boundary (if any): 0
Primary Service – Surgery	Distance: 2665m
	No. of Surgeries within Site Boundary (if any): 0
Town Centre	Distance: 2949m - Grantham Town Centre
	% Overlap with Site Boundary (if any):
Open Space	Distance: 293m - Belton Lane
	% Overlap with Site Boundary (if any):
TRANSPORTATION	
Bus Route	Distance: 233m
Bus Stop	Distance: 257m
	No. of Bus Stops within Site Boundary (if any): 0
Train Station	Distance: 3911m
	No. of Train Stations within Site Boundary (if any): 0
Public Right of Way (PROW)	Distance: 101m - North Great Gonerby

Notes:

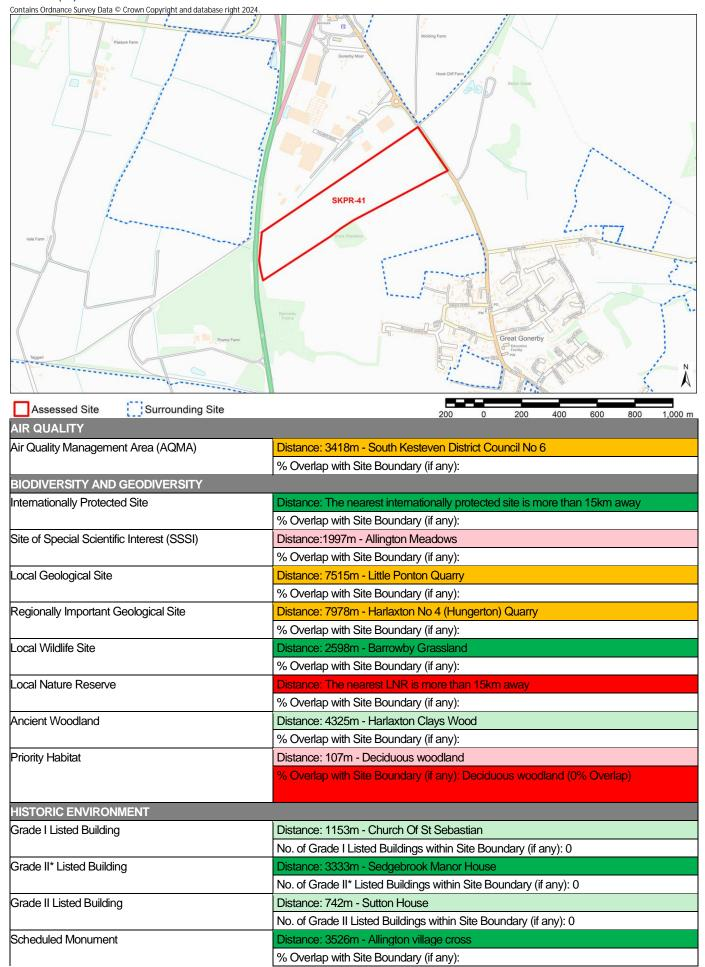
\* Distances from sites to constraints have been calculated from a single point at the centre of each site boundary

\*\* % Overlaps and Point Counts have been generated using the full extent of the site boundary of each site

\*\*\* In cases where % Overlap is 0 this means the constraint is adjacent to the site. Sites with no overlaps will be left blank

Site Name Land fronting the B1174 Gonerby Moor

Site Area (ha) 23.5



Conservation Area	Distance: 709m - Great Gonerby Conservation Area
	% Overlap with Site Boundary (if any):
Registered Park and Garden	Distance: 3398m - Belton House
	% Overlap with Site Boundary (if any):
LANDSCAPE	
Tree Preservation Order (TPO)	Distance: 798m - 231- Great Gonerby Green Street
, ,	No. of TPO's within Site Boundary (if any): 0
Flood Zone 2	Distance: 1580
	% Overlap with Site Boundary (if any):
Flood Zone 3	Distance: 1580
	% Overlap with Site Boundary (if any):
LAND, SOIL, AND WATER RESOURCES	
Agricultural Land Classification – Grade I	% Overlap with Site Boundary (if any): No Overlap with Grade 1 Agricultural Land
Agricultural Land Classification – Grade II	% Overlap with Site Boundary (if any): No Overlap with Grade 2 Agricultural Land
Agricultural Land Classification – Grade III	% Overlap with Site Boundary (if any): 100% - Overlap with Grade 3 Agricultural Land
Mineral Safeguarding Area	% Overlap with Site Boundary (if any):
Mineral Consultation Area	% Overlap with Site Boundary (if any):
River	Distance: 1967m
	% Overlap with Site Boundary (if any):
Source Protection Zone	% Overlap with Site Boundary (if any): No overlap with Source Protection Zones
COMMUNITY WELLBEING	
Employment Site	Distance: 5710m - SKLP323
	% Overlap with Site Boundary (if any):
Primary Service - Shop	Distance: 1041m
	No. of Shops within Site Boundary (if any): 0
Primary Service – Primary School	Distance: 1123m
	No. of Primary Schools within Site Boundary (if any): 0
Primary Service – Secondary School/College	Distance: 3028m
	No. of Secondary Schools/Colleges within Site Boundary (if any): 0
Primary Service – Surgery	Distance: 3221m
	No. of Surgeries within Site Boundary (if any): 0
Town Centre	Distance: 3484m - Grantham Town Centre
	% Overlap with Site Boundary (if any):
Open Space	Distance: 787m - Belton Lane
	% Overlap with Site Boundary (if any):
TRANSPORTATION	
Bus Route	Distance: 493m
Bus Stop	Distance: 773m
	No. of Bus Stops within Site Boundary (if any): 0
Train Station	Distance: 4431m
	No. of Train Stations within Site Boundary (if any): 0
Public Right of Way (PROW)	Distance: 221m - Diversion of Part of FP 2 LCC cert of op 18.07.13

Notes:

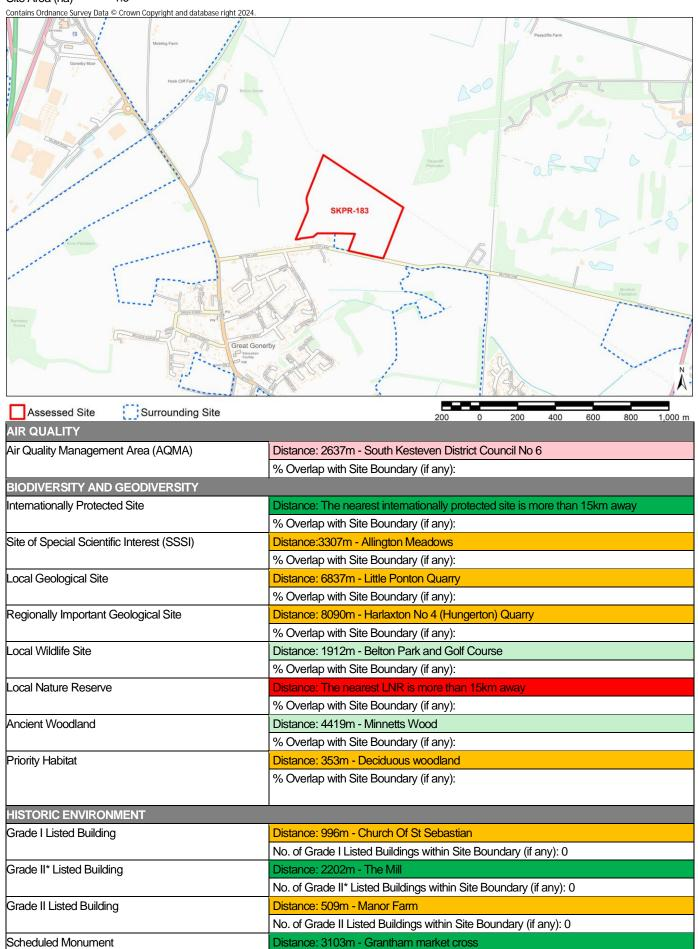
\* Distances from sites to constraints have been calculated from a single point at the centre of each site boundary

\*\* % Overlaps and Point Counts have been generated using the full extent of the site boundary of each site

\*\*\* In cases where % Overlap is 0 this means the constraint is adjacent to the site. Sites with no overlaps will be left blank

Site Name Land North of Belton Lane, Great Gonerby

Site Area (ha) 1.6



Conservation Area	Distance: 780m - Great Gonerby Conservation Area
	% Overlap with Site Boundary (if any):
Registered Park and Garden	Distance: 1987m - Belton House
	% Overlap with Site Boundary (if any):
LANDSCAPE	
Tree Preservation Order (TPO)	Distance: 788m - 248- Great Gonerby
	No. of TPO's within Site Boundary (if any): 0
Flood Zone 2	Distance: 1903
	% Overlap with Site Boundary (if any):
Flood Zone 3	Distance: 1912
	% Overlap with Site Boundary (if any):
LAND, SOIL, AND WATER RESOURCES	
Agricultural Land Classification – Grade I	% Overlap with Site Boundary (if any): No Overlap with Grade 1 Agricultural Land
Agricultural Land Classification – Grade II	% Overlap with Site Boundary (if any): 69% - Overlap with Grade 2 Agricultural Land
Agricultural Land Classification – Grade III	% Overlap with Site Boundary (if any): 31% - Overlap with Grade 3 Agricultural Land
Mineral Safeguarding Area	% Overlap with Site Boundary (if any):
Mineral Consultation Area	% Overlap with Site Boundary (if any):
River	Distance: 2000m
	% Overlap with Site Boundary (if any):
Source Protection Zone	% Overlap with Site Boundary (if any): No overlap with Source Protection Zones
COMMUNITY WELLBEING	
Employment Site	Distance: 5195m - SKLP323
	% Overlap with Site Boundary (if any):
Primary Service - Shop	Distance: 935m
	No. of Shops within Site Boundary (if any): 0
Primary Service – Primary School	Distance: 978m
	No. of Primary Schools within Site Boundary (if any): 0
Primary Service – Secondary School/College	Distance: 2078m
	No. of Secondary Schools/Colleges within Site Boundary (if any): 0
Primary Service – Surgery	Distance: 2327m
	No. of Surgeries within Site Boundary (if any): 0
Town Centre	Distance: 2843m - Grantham Town Centre
	% Overlap with Site Boundary (if any):
Open Space	Distance: 633m - Belton Lane
	% Overlap with Site Boundary (if any):
TRANSPORTATION	
Bus Route	Distance: 742m
Bus Stop	Distance: 760m
	No. of Bus Stops within Site Boundary (if any): 0
Train Station	Distance: 3839m
	No. of Train Stations within Site Boundary (if any): 0
Public Right of Way (PROW)	Distance: 43m - Correct line of Fp3 LCC 16.02.16

Notes:

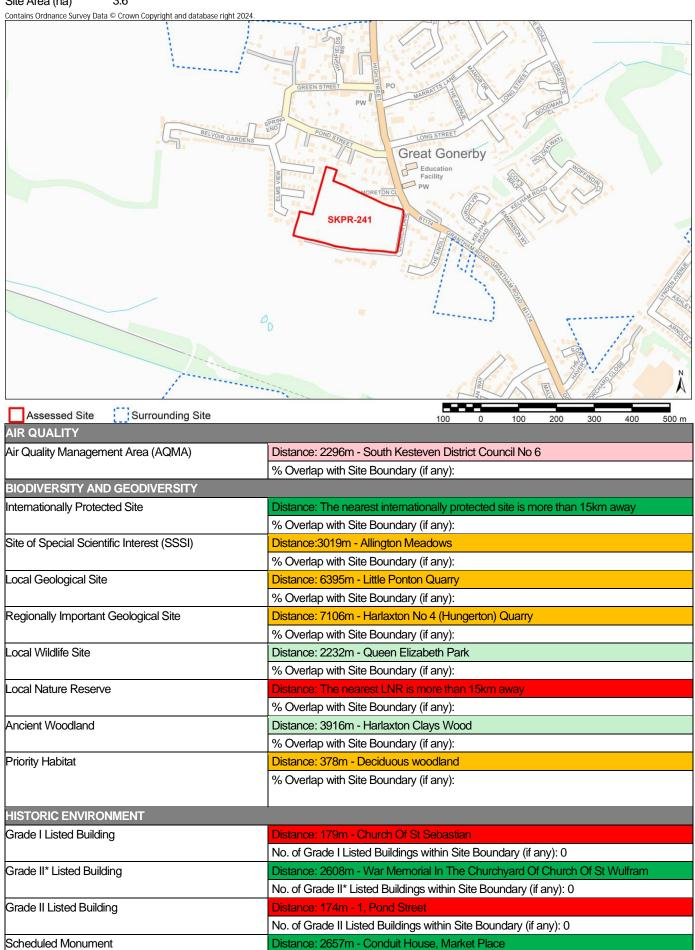
\* Distances from sites to constraints have been calculated from a single point at the centre of each site boundary

\*\* % Overlaps and Point Counts have been generated using the full extent of the site boundary of each site

\*\*\* In cases where % Overlap is 0 this means the constraint is **adjacent** to the site. Sites with no overlaps will be left blank

Site Name Land off Church Lane, Great Gonerby

Site Area (ha) 3.6



Conservation Area	Distance: 132m - Great Gonerby Conservation Area
	% Overlap with Site Boundary (if any):
Registered Park and Garden	Distance: 2794m - Belton House
	% Overlap with Site Boundary (if any):
LANDSCAPE	
Tree Preservation Order (TPO)	Distance: 70m - 262- Great Gonerby
	No. of TPO's within Site Boundary (if any): 3
Flood Zone 2	Distance: 2202
	% Overlap with Site Boundary (if any):
Flood Zone 3	Distance: 2208
	% Overlap with Site Boundary (if any):
LAND, SOIL, AND WATER RESOURCES	
Agricultural Land Classification – Grade I	% Overlap with Site Boundary (if any): No Overlap with Grade 1 Agricultural Land
Agricultural Land Classification – Grade II	% Overlap with Site Boundary (if any): 100% - Overlap with Grade 2 Agricultural Land
Agricultural Land Classification – Grade III	% Overlap with Site Boundary (if any): No Overlap with Grade 3 Agricultural Land
Mineral Safeguarding Area	% Overlap with Site Boundary (if any):
Mineral Consultation Area	% Overlap with Site Boundary (if any):
River	Distance: 2214m
	% Overlap with Site Boundary (if any):
Source Protection Zone	% Overlap with Site Boundary (if any): No overlap with Source Protection Zones
COMMUNITY WELLBEING	
Employment Site	Distance: 4618m - SKLP323
	% Overlap with Site Boundary (if any):
Primary Service - Shop	Distance: 236m
	No. of Shops within Site Boundary (if any): 0
Primary Service – Primary School	Distance: 188m
	No. of Primary Schools within Site Boundary (if any): 0
Primary Service – Secondary School/College	Distance: 1974m
	No. of Secondary Schools/Colleges within Site Boundary (if any): 0
Primary Service – Surgery	Distance: 2141m
	No. of Surgeries within Site Boundary (if any): 0
Town Centre	Distance: 2361m - Grantham Town Centre
	% Overlap with Site Boundary (if any):
Open Space	Distance: 155m - Parish Church
	% Overlap with Site Boundary (if any):
TRANSPORTATION	
Bus Route	Distance: 131m
Bus Stop	Distance: 177m
	No. of Bus Stops within Site Boundary (if any): 0
Train Station	Distance: 3312m
	No. of Train Stations within Site Boundary (if any): 0
Public Right of Way (PROW)	Distance: 83m - Great Gonerby

Notes:

\* Distances from sites to constraints have been calculated from a single point at the centre of each site boundary

\*\* % Overlaps and Point Counts have been generated using the full extent of the site boundary of each site

\*\*\* In cases where % Overlap is 0 this means the constraint is **adjacent** to the site. Sites with no overlaps will be left blank

Site Name Land Adjacent to 61 Belton Lane Great Gonerby

Site Area (ha) 0.78

Site Area (ha) 0.78	
Contains Ordnance Survey Data © Crown Copyright and database right 2024.	SKPR-251  SKPR-251  BELTOW LAW
GREEN STREET PO PO MARRITURA NO POWER TO A STREET OF THE S	100 0 100 200 300 400 500 m
AIR QUALITY	
Air Quality Management Area (AQMA)	Distance: 2508m - South Kesteven District Council No 6
	% Overlap with Site Boundary (if any):
BIODIVERSITY AND GEODIVERSITY	
Internationally Protected Site	Distance: The nearest internationally protected site is more than 15km away
	% Overlap with Site Boundary (if any):
Site of Special Scientific Interest (SSSI)	Distance:3329m - Allington Meadows
	% Overlap with Site Boundary (if any):
Local Geological Site	Distance: 6701m - Little Ponton Quarry
	% Overlap with Site Boundary (if any):
Regionally Important Geological Site	Distance: 7925m - Harlaxton No 4 (Hungerton) Quarry
	% Overlap with Site Boundary (if any):
Local Wildlife Site	Distance: 1897m - Belton Park and Golf Course
	% Overlap with Site Boundary (if any):
Local Nature Reserve	Distance: The nearest LNR is more than 15km away
	% Overlap with Site Boundary (if any):
Ancient Woodland	Distance: 4537m - Minnetts Wood
	% Overlap with Site Boundary (if any):
Priority Habitat	Distance: 284m - Deciduous woodland
	% Overlap with Site Boundary (if any):
HISTORIC ENVIRONMENT	
Grade I Listed Building	Distance: 850m - Church Of St Sebastian
Ĭ	No. of Grade I Listed Buildings within Site Boundary (if any): 0
Grade II* Listed Building	Distance: 2178m - The Mill
- Lotos Banania	No. of Grade II* Listed Buildings within Site Boundary (if any): 0
Grade II Listed Building	Distance: 348m - Manor Farm
Grade II Listed Building	
Schodulad Manument	No. of Grade II Listed Buildings within Site Boundary (if any): 0
Scheduled Monument	

Conservation Area	Distance: 676m - Great Gonerby Conservation Area
	% Overlap with Site Boundary (if any):
Registered Park and Garden	Distance: 2007m - Belton House
	% Overlap with Site Boundary (if any):
LANDSCAPE	
Tree Preservation Order (TPO)	Distance: 670m - 248- Great Gonerby
	No. of TPO's within Site Boundary (if any): 0
Flood Zone 2	Distance: 1880
	% Overlap with Site Boundary (if any):
Flood Zone 3	Distance: 1889
	% Overlap with Site Boundary (if any):
LAND, SOIL, AND WATER RESOURCES	
Agricultural Land Classification – Grade I	% Overlap with Site Boundary (if any): No Overlap with Grade 1 Agricultural Land
Agricultural Land Classification – Grade II	% Overlap with Site Boundary (if any): No Overlap with Grade 2 Agricultural Land
Agricultural Land Classification – Grade III	% Overlap with Site Boundary (if any): 100% - Overlap with Grade 3 Agricultural Land
Mineral Safeguarding Area	% Overlap with Site Boundary (if any):
Mineral Consultation Area	% Overlap with Site Boundary (if any):
River	Distance: 2007m
	% Overlap with Site Boundary (if any):
Source Protection Zone	% Overlap with Site Boundary (if any): No overlap with Source Protection Zones
COMMUNITY WELLBEING	
Employment Site	Distance: 5048m - SKLP323
	% Overlap with Site Boundary (if any):
Primary Service - Shop	Distance: 799m
	No. of Shops within Site Boundary (if any): 0
Primary Service – Primary School	Distance: 835m
	No. of Primary Schools within Site Boundary (if any): 0
Primary Service – Secondary School/College	Distance: 1954m
	No. of Secondary Schools/Colleges within Site Boundary (if any): 0
Primary Service – Surgery	Distance: 2199m
	No. of Surgeries within Site Boundary (if any): 0
Town Centre	Distance: 2695m - Grantham Town Centre
	% Overlap with Site Boundary (if any):
Open Space	Distance: 490m - Holden Way
	% Overlap with Site Boundary (if any):
TRANSPORTATION	
Bus Route	Distance: 663m
Bus Stop	Distance: 595m
	No. of Bus Stops within Site Boundary (if any): 0
Train Station	Distance: 3692m
	No. of Train Stations within Site Boundary (if any): 0
Public Right of Way (PROW)	Distance: 43m - Correct line of Fp3 LCC 16.02.16

Notes:

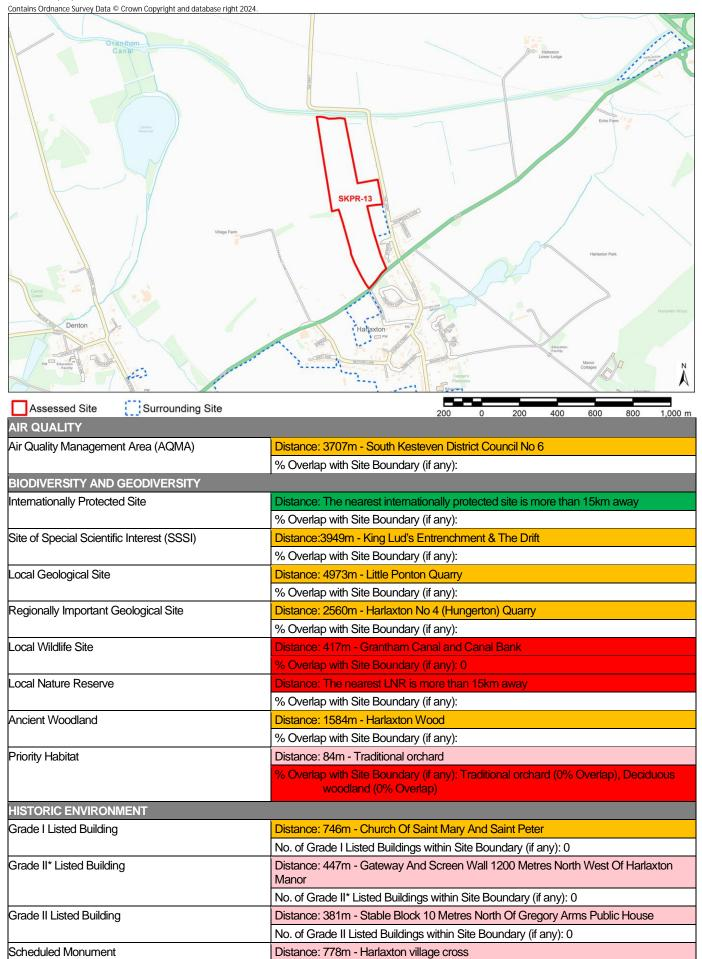
\* Distances from sites to constraints have been calculated from a single point at the centre of each site boundary

\*\* % Overlaps and Point Counts have been generated using the full extent of the site boundary of each site

\*\*\* In cases where % Overlap is 0 this means the constraint is **adjacent** to the site. Sites with no overlaps will be left blank

Site Name Land to the west of The Drift

Site Area (ha) 14.12



	% Overlap with Site Boundary (if any):
Conservation Area	Distance: 502m - Harlaxton Conservation Area
	% Overlap with Site Boundary (if any):
Registered Park and Garden	Distance: 428m - Harlaxton Manor
	% Overlap with Site Boundary (if any):
LANDSCAPE	
Tree Preservation Order (TPO)	Distance: 212m - 58-Harlaxton
	No. of TPO's within Site Boundary (if any): 2
Flood Zone 2	Distance: 2007
	% Overlap with Site Boundary (if any):
Flood Zone 3	Distance: 2007
	% Overlap with Site Boundary (if any):
LAND, SOIL, AND WATER RESOURCES	
Agricultural Land Classification – Grade I	% Overlap with Site Boundary (if any): No Overlap with Grade 1 Agricultural Land
Agricultural Land Classification – Grade II	% Overlap with Site Boundary (if any): 23% - Overlap with Grade 2 Agricultural Land
Agricultural Land Classification – Grade III	% Overlap with Site Boundary (if any): 77% - Overlap with Grade 3 Agricultural Land
Mineral Safeguarding Area	% Overlap with Site Boundary (if any):
Mineral Consultation Area	% Overlap with Site Boundary (if any):
River	Distance: 429m
	% Overlap with Site Boundary (if any):
Source Protection Zone	% Overlap with Site Boundary (if any): No overlap with Source Protection Zones
COMMUNITY WELLBEING	
Employment Site	Distance: 2351m - SKLP323
	% Overlap with Site Boundary (if any):
Primary Service - Shop	Distance: 734m
	No. of Shops within Site Boundary (if any): 0
Primary Service – Primary School	Distance: 1112m
	No. of Primary Schools within Site Boundary (if any): 0
Primary Service – Secondary School/College	Distance: 2471m
	No. of Secondary Schools/Colleges within Site Boundary (if any): 0
Primary Service – Surgery	Distance: 1149m
	No. of Surgeries within Site Boundary (if any): 0
Town Centre	Distance: 3723m - Grantham Town Centre
	% Overlap with Site Boundary (if any):
Open Space	Distance: 328m - Off Daybrook Close
	% Overlap with Site Boundary (if any):
TRANSPORTATION	
Bus Route	Distance: 425m
Bus Stop	Distance: 409m
	No. of Bus Stops within Site Boundary (if any): 0
Train Station	Distance: 3714m
	No. of Train Stations within Site Boundary (if any): 0
Public Right of Way (PROW)	Distance: 417m - West of Harlaxton

Notes:

\* Distances from sites to constraints have been calculated from a single point at the centre of each site boundary

\*\* % Overlaps and Point Counts have been generated using the full extent of the site boundary of each site

<sup>\*\*\*</sup> In cases where % Overlap is 0 this means the constraint is **adjacent** to the site. Sites with no overlaps will be left blank

Site Name Land west of The Drift, Harlaxton

Site Area (ha) 1

Site Area (ha) 1	
Village Farm	SKPR-74  SKPR-74  SKPR-74  SHOOTE OF THE STATE OF THE STA
Assessed Site Surrounding Site	100 0 100 200 300 400 500 m
Air Quality Management Area (AQMA)	Distance: 3663m - South Kesteven District Council No 6
	% Overlap with Site Boundary (if any):
BIODIVERSITY AND GEODIVERSITY	
Internationally Protected Site	Distance: The nearest internationally protected site is more than 15km away  % Overlap with Site Boundary (if any):
Site of Special Scientific Interest (SSSI)	Distance:3959m - King Lud's Entrenchment & The Drift
	% Overlap with Site Boundary (if any):
Local Geological Site	Distance: 4815m - Little Ponton Quarry
	% Overlap with Site Boundary (if any):
Regionally Important Geological Site	Distance: 2406m - Harlaxton No 4 (Hungerton) Quarry
	% Overlap with Site Boundary (if any):
Local Wildlife Site	Distance: 533m - Grantham Canal and Canal Bank
Lasel Nations Danie	% Overlap with Site Boundary (if any):
Local Nature Reserve	Distance: The nearest LNR is more than 15km away
Anaiont Mondland	% Overlap with Site Boundary (if any):
Ancient Woodland	Distance: 1406m - Harlaxton Wood
Priority Habitat	% Overlap with Site Boundary (if any): Distance: 25m - Traditional orchard
i nonty i labitat	% Overlap with Site Boundary (if any): Traditional orchard (17% Overlap)
HISTORIC ENVIRONMENT	
Grade I Listed Building	Distance: 616m - Church Of Saint Mary And Saint Peter
	No. of Grade I Listed Buildings within Site Boundary (if any): 0
Grade II* Listed Building	Distance: 263m - Gateway And Screen Wall 1200 Metres North West Of Harlaxton Manor
	No. of Grade II* Listed Buildings within Site Boundary (if any): 0
Grade II Listed Building	
Grade II Listed Building	Distance: 200m - Stable Block 10 Metres North Of Gregory Arms Public House
Grade II Listed Building	Distance: 200m - Stable Block 10 Metres North Of Gregory Arms Public House  No. of Grade II Listed Buildings within Site Boundary (if any): 0

	% Overlap with Site Boundary (if any):
Conservation Area	Distance: 380m - Harlaxton Conservation Area
on containent, trea	% Overlap with Site Boundary (if any):
Registered Park and Garden	Distance: 246m - Harlaxton Manor
	% Overlap with Site Boundary (if any):
LANDSCAPE	7 77
Tree Preservation Order (TPO)	Distance: 40m - 58-Harlaxton
, ,	No. of TPO's within Site Boundary (if any): 2
Flood Zone 2	Distance: 1936
	% Overlap with Site Boundary (if any):
Flood Zone 3	Distance: 1937
	% Overlap with Site Boundary (if any):
LAND, SOIL, AND WATER RESOURCES	
Agricultural Land Classification – Grade I	% Overlap with Site Boundary (if any): No Overlap with Grade 1 Agricultural Land
Agricultural Land Classification – Grade II	% Overlap with Site Boundary (if any): 14% - Overlap with Grade 2 Agricultural Land
Agricultural Land Classification – Grade III	% Overlap with Site Boundary (if any): 86% - Overlap with Grade 3 Agricultural Land
Mineral Safeguarding Area	% Overlap with Site Boundary (if any):
Mineral Consultation Area	% Overlap with Site Boundary (if any):
River	Distance: 548m
	% Overlap with Site Boundary (if any):
Source Protection Zone	% Overlap with Site Boundary (if any): No overlap with Source Protection Zones
COMMUNITY WELLBEING	
Employment Site	Distance: 2206m - SKLP323
	% Overlap with Site Boundary (if any):
Primary Service - Shop	Distance: 571m
	No. of Shops within Site Boundary (if any): 0
Primary Service – Primary School	Distance: 951m
	No. of Primary Schools within Site Boundary (if any): 0
Primary Service – Secondary School/College	Distance: 2384m
	No. of Secondary Schools/Colleges within Site Boundary (if any): 0
Primary Service – Surgery	Distance: 989m
	No. of Surgeries within Site Boundary (if any): 0
Town Centre	Distance: 3678m - Grantham Town Centre
	% Overlap with Site Boundary (if any):
Open Space	Distance: 153m - Off Daybrook Close
1	
· ·	% Overlap with Site Boundary (if any):
TRANSPORTATION	% Overlap with Site Boundary (if any):
Bus Route	Distance: 243m
	Distance: 243m Distance: 232m
Bus Route Bus Stop	Distance: 243m  Distance: 232m  No. of Bus Stops within Site Boundary (if any): 0
Bus Route	Distance: 243m  Distance: 232m  No. of Bus Stops within Site Boundary (if any): 0  Distance: 3651m
Bus Route Bus Stop	Distance: 243m  Distance: 232m  No. of Bus Stops within Site Boundary (if any): 0

Notes:

\* Distances from sites to constraints have been calculated from a single point at the centre of each site boundary

\*\* % Overlaps and Point Counts have been generated using the full extent of the site boundary of each site

<sup>\*\*\*</sup> In cases where % Overlap is 0 this means the constraint is **adjacent** to the site. Sites with no overlaps will be left blank

Site Name Land to the west of Trotters Lane, Harlaxton

Site Area (ha) 2.6

Site Area (ha) 2.6  Contains Ordnance Survey Data © Crown Copyright and database right 2	024.
Village Farm	SKPR-128  Hallaxton  PO  RECTORY LANE  RECTO
Assessed Site Surrounding Site	100 0 100 200 300 400 500 m
AIR QUALITY	
Air Quality Management Area (AQMA)	Distance: 4058m - South Kesteven District Council No 6
	% Overlap with Site Boundary (if any):
BIODIVERSITY AND GEODIVERSITY	
Internationally Protected Site	Distance: The nearest internationally protected site is more than 15km away
	% Overlap with Site Boundary (if any):
Site of Special Scientific Interest (SSSI)	Distance:3545m - King Lud's Entrenchment & The Drift
	% Overlap with Site Boundary (if any):
Local Geological Site	Distance: 4854m - Little Ponton Quarry
De view alle less enteret Constanting City	% Overlap with Site Boundary (if any):
Regionally Important Geological Site	Distance: 1949m - Harlaxton No 4 (Hungerton) Quarry
Lacal Mildlife Cita	% Overlap with Site Boundary (if any):
Local Wildlife Site	Distance: 1042m - Grantham Canal and Canal Bank % Overlap with Site Boundary (if any):
Local Nature Reserve	Distance: The nearest LNR is more than 15km away
LOCALIVATUIC INCOCIVE	% Overlap with Site Boundary (if any):
Ancient Woodland	Distance: 1355m - Harlaxton Wood
The state of the s	% Overlap with Site Boundary (if any):
Priority Habitat	Distance: 341m - Deciduous woodland
i nomy i labitat	% Overlap with Site Boundary (if any):
	1 · · · · · · · · · · · · · · · · · ·
HISTORIC ENVIRONMENT	
HISTORIC ENVIRONMENT	
Grade I Listed Building	Distance: 129m - Church Of Saint Mary And Saint Peter
	Distance: 129m - Church Of Saint Mary And Saint Peter  No. of Grade I Listed Buildings within Site Boundary (if any): 0
Grade I Listed Building	No. of Grade I Listed Buildings within Site Boundary (if any): 0  Distance: 442m - Gateway And Screen Wall 1200 Metres North West Of Harlaxton
Grade I Listed Building	No. of Grade I Listed Buildings within Site Boundary (if any): 0 Distance: 442m - Gateway And Screen Wall 1200 Metres North West Of Harlaxton Manor
Grade I Listed Building Grade II* Listed Building	No. of Grade I Listed Buildings within Site Boundary (if any): 0  Distance: 442m - Gateway And Screen Wall 1200 Metres North West Of Harlaxton Manor  No. of Grade II* Listed Buildings within Site Boundary (if any): 0

	% Overlap with Site Boundary (if any):
Conservation Area	Distance: 0m - Harlaxton Conservation Area
	% Overlap with Site Boundary (if any): 100
Registered Park and Garden	Distance: 368m - Harlaxton Manor
	% Overlap with Site Boundary (if any):
LANDSCAPE	
Tree Preservation Order (TPO)	Distance: 14m - 58-Harlaxton
	No. of TPO's within Site Boundary (if any): 6
Flood Zone 2	Distance: 2303
	% Overlap with Site Boundary (if any):
Flood Zone 3	Distance: 2304
	% Overlap with Site Boundary (if any):
LAND, SOIL, AND WATER RESOURCES	
Agricultural Land Classification – Grade I	% Overlap with Site Boundary (if any): No Overlap with Grade 1 Agricultural Land
Agricultural Land Classification – Grade II	% Overlap with Site Boundary (if any): 47% - Overlap with Grade 2 Agricultural Land
Agricultural Land Classification – Grade III	% Overlap with Site Boundary (if any): 53% - Overlap with Grade 3 Agricultural Land
Mineral Safeguarding Area	% Overlap with Site Boundary (if any):
Mineral Consultation Area	% Overlap with Site Boundary (if any):
River	Distance: 1058m
	% Overlap with Site Boundary (if any):
Source Protection Zone	% Overlap with Site Boundary (if any): No overlap with Source Protection Zones
COMMUNITY WELLBEING	
Employment Site	Distance: 2316m - SKLP323
	% Overlap with Site Boundary (if any):
Primary Service - Shop	Distance: 266m
	No. of Shops within Site Boundary (if any): 0
Primary Service – Primary School	Distance: 553m
	No. of Primary Schools within Site Boundary (if any): 0
Primary Service – Secondary School/College	Distance: 2704m
	No. of Secondary Schools/Colleges within Site Boundary (if any): 0
Primary Service – Surgery	Distance: 577m
	No. of Surgeries within Site Boundary (if any): 0
Town Centre	Distance: 4072m - Grantham Town Centre
	% Overlap with Site Boundary (if any):
Open Space	Distance: 89m - Parish Church
	% Overlap with Site Boundary (if any): 0
TRANSPORTATION	
Bus Route	Distance: 84m
Bus Stop	Distance: 243m
	No. of Bus Stops within Site Boundary (if any): 0
Train Station	Distance: 4012m
	No. of Train Stations within Site Boundary (if any): 0
Public Right of Way (PROW)	Distance: 44m - Harlaxton

Notes:

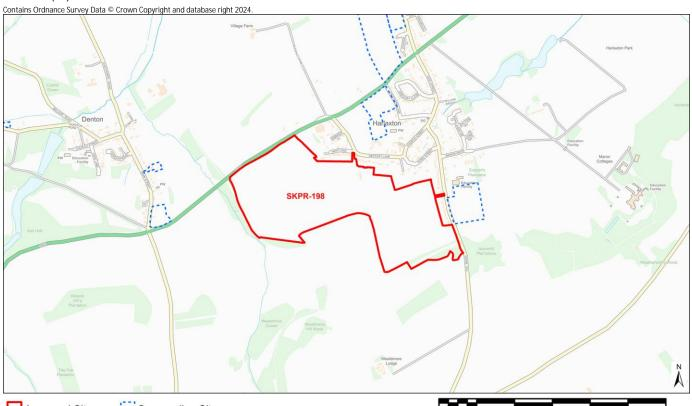
\* Distances from sites to constraints have been calculated from a single point at the centre of each site boundary

\*\* % Overlaps and Point Counts have been generated using the full extent of the site boundary of each site

<sup>\*\*\*</sup> In cases where % Overlap is 0 this means the constraint is **adjacent** to the site. Sites with no overlaps will be left blank

Site Name Land off Swinhill, Harlaxton

Site Area (ha) 18.1



Assessed Site Surrounding Site	200 0 200 400 600 800 1,000 m
AIR QUALITY	200 0 200 400 000 000 1,000 111
Air Quality Management Area (AQMA)	Distance: 4543m - South Kesteven District Council No 6
, , ,	% Overlap with Site Boundary (if any):
BIODIVERSITY AND GEODIVERSITY	
Internationally Protected Site	Distance: The nearest internationally protected site is more than 15km away
	% Overlap with Site Boundary (if any):
Site of Special Scientific Interest (SSSI)	Distance:3080m - King Lud's Entrenchment & The Drift
	% Overlap with Site Boundary (if any):
Local Geological Site	Distance: 5062m - Little Ponton Quarry
	% Overlap with Site Boundary (if any):
Regionally Important Geological Site	Distance: 1613m - Harlaxton No 4 (Hungerton) Quarry
	% Overlap with Site Boundary (if any):
Local Wildlife Site	Distance: 1257m - Harlaxton Wood
	% Overlap with Site Boundary (if any):
Local Nature Reserve	Distance: The nearest LNR is more than 15km away
	% Overlap with Site Boundary (if any):
Ancient Woodland	Distance: 1548m - Harlaxton Wood
	% Overlap with Site Boundary (if any):
Priority Habitat	Distance: 281m - Deciduous woodland
	% Overlap with Site Boundary (if any): Deciduous woodland (4% Overlap)
HISTORIC ENVIRONMENT	
Grade I Listed Building	Distance: 476m - Church Of Saint Mary And Saint Peter
	No. of Grade I Listed Buildings within Site Boundary (if any): 0
Grade II* Listed Building	Distance: 960m - Gateway And Screen Wall 1200 Metres North West Of Harlaxton Manor
	No. of Grade II* Listed Buildings within Site Boundary (if any): 0
Grade II Listed Building	Distance: 288m - Boundary Wall Running Along North Side Westward From Rectory Lane
	No. of Grade II Listed Buildings within Site Boundary (if any): 0

Scheduled Monument	Distance: 604m - Harlaxton village cross
Concaded Worldment	% Overlap with Site Boundary (if any):
Conservation Area	Distance: 172m - Harlaxton Conservation Area
	% Overlap with Site Boundary (if any): 1
Registered Park and Garden	Distance: 562m - Harlaxton Manor
rogistored rankana Sarasir	% Overlap with Site Boundary (if any):
LANDSCAPE	70 Grondp marche boundary (many).
Tree Preservation Order (TPO)	Distance: 274m - 58-Harlaxton
()	No. of TPO's within Site Boundary (if any): 10
	, 10.0
Flood Zone 2	Distance: 2679
	% Overlap with Site Boundary (if any):
Flood Zone 3	Distance: 2785
	% Overlap with Site Boundary (if any):
LAND, SOIL, AND WATER RESOURCES	
Agricultural Land Classification – Grade I	% Overlap with Site Boundary (if any): No Overlap with Grade 1 Agricultural Land
Agricultural Land Classification – Grade II	% Overlap with Site Boundary (if any): 42% - Overlap with Grade 2 Agricultural Land
Agricultural Land Classification – Grade III	% Overlap with Site Boundary (if any): 58% - Overlap with Grade 3 Agricultural Land
Mineral Safeguarding Area	% Overlap with Site Boundary (if any): Limestone Mineral Safeguarding Area (1% Overlap)
Mineral Consultation Area	% Overlap with Site Boundary (if any): 100
River	Distance: 1553m
	% Overlap with Site Boundary (if any):
Source Protection Zone	% Overlap with Site Boundary (if any): No overlap with Source Protection Zones
COMMUNITY WELLBEING	
Employment Site	Distance: 2633m - SKLP323
	% Overlap with Site Boundary (if any):
Primary Service - Shop	Distance: 655m
	No. of Shops within Site Boundary (if any): 0
Primary Service – Primary School	Distance: 607m
	No. of Primary Schools within Site Boundary (if any): 0
Primary Service – Secondary School/College	Distance: 3155m
	No. of Secondary Schools/Colleges within Site Boundary (if any): 0
Primary Service – Surgery	Distance: 589m
	No. of Surgeries within Site Boundary (if any): 0
Town Centre	Distance: 4556m - Grantham Town Centre
	% Overlap with Site Boundary (if any):
Open Space	Distance: 415m - Parish Church
	% Overlap with Site Boundary (if any):
TRANSPORTATION	
Bus Route	Distance: 374m
Bus Stop	Distance: 455m
	No. of Bus Stops within Site Boundary (if any): 0
Train Station	Distance: 4476m
	No. of Train Stations within Site Boundary (if any): 0
Public Right of Way (PROW)	Distance: 79m - South of Harlaxton

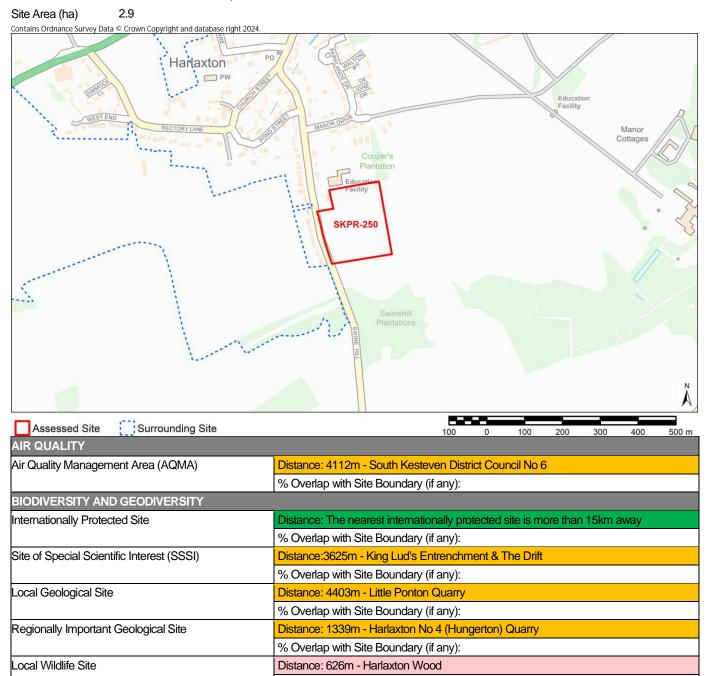
Notes:

\* Distances from sites to constraints have been calculated from a single point at the centre of each site boundary

\*\* % Overlaps and Point Counts have been generated using the full extent of the site boundary of each site

\*\* A distances the constraint is adjacent to the site. Sites with no overlaps will be less than a distance of the site. \*\*\* In cases where % Overlap is 0 this means the constraint is **adjacent** to the site. Sites with no overlaps will be left blank

Site Name Land East of Swine Hill, Harlaxton



Local Nature Reserve	Distance: The nearest LNR is more than 15km away
	% Overlap with Site Boundary (if any):
Ancient Woodland	Distance: 898m - Harlaxton Wood
	% Overlap with Site Boundary (if any):
Priority Habitat	Distance: 169m - Deciduous woodland
	% Overlap with Site Boundary (if any):
HISTORIC ENVIRONMENT	
Grade I Listed Building	Distance: 545m - Church Of Saint Mary And Saint Peter
	No. of Grade I Listed Buildings within Site Boundary (if any): 0
Grade II* Listed Building	Distance: 601m - Gatehouse 400 Metres North West Of Harlaxton Manor And Attached Boundary Walls
	No. of Grade II* Listed Buildings within Site Boundary (if any): 0
Grade II Listed Building	Distance: 253m - Bede Cottages
	No. of Grade II Listed Buildings within Site Boundary (if any): 0
Scheduled Monument	Distance: 449m - Harlaxton village cross

	% Overlap with Site Boundary (if any):
Conservation Area	Distance: 227m - Harlaxton Conservation Area
	% Overlap with Site Boundary (if any):
Registered Park and Garden	Distance: 0m - Harlaxton Manor
	% Overlap with Site Boundary (if any): 99
LANDSCAPE	
Tree Preservation Order (TPO)	Distance: 121m - 58-Harlaxton
	No. of TPO's within Site Boundary (if any): 0
Flood Zone 2	Distance: 2173
	% Overlap with Site Boundary (if any):
Flood Zone 3	Distance: 2373
	% Overlap with Site Boundary (if any):
LAND, SOIL, AND WATER RESOURCES	
Agricultural Land Classification – Grade I	% Overlap with Site Boundary (if any): No Overlap with Grade 1 Agricultural Land
Agricultural Land Classification – Grade II	% Overlap with Site Boundary (if any): No Overlap with Grade 2 Agricultural Land
Agricultural Land Classification – Grade III	% Overlap with Site Boundary (if any): 100% - Overlap with Grade 3 Agricultural Land
Mineral Safeguarding Area	% Overlap with Site Boundary (if any): Limestone Mineral Safeguarding Area (19% Overlap)
Mineral Consultation Area	% Overlap with Site Boundary (if any): 0
River	Distance: 1575m
	% Overlap with Site Boundary (if any):
Source Protection Zone	% Overlap with Site Boundary (if any): No overlap with Source Protection Zones
COMMUNITY WELLBEING	
Employment Site	Distance: 2024m - SKLP323
	% Overlap with Site Boundary (if any):
Primary Service - Shop	Distance: 503m
	No. of Shops within Site Boundary (if any): 0
Primary Service – Primary School	Distance: 124m
	No. of Primary Schools within Site Boundary (if any): 0
Primary Service – Secondary School/College	Distance: 2675m
	No. of Secondary Schools/Colleges within Site Boundary (if any): 0
Primary Service – Surgery	Distance: 97m
	No. of Surgeries within Site Boundary (if any): 0
Town Centre	Distance: 4122m - Grantham Town Centre
	% Overlap with Site Boundary (if any):
Open Space	Distance: 100m - Harlaxton Ce Primary School
	% Overlap with Site Boundary (if any): 0
TRANSPORTATION	
Bus Route	Distance: 752m
Bus Stop	Distance: 453m
	No. of Bus Stops within Site Boundary (if any): 0
Train Station	Distance: 4003m
	No. of Train Stations within Site Boundary (if any): 0
Public Right of Way (PROW)	Distance: 459m - Harlaxton

Notes:

\* Distances from sites to constraints have been calculated from a single point at the centre of each site boundary

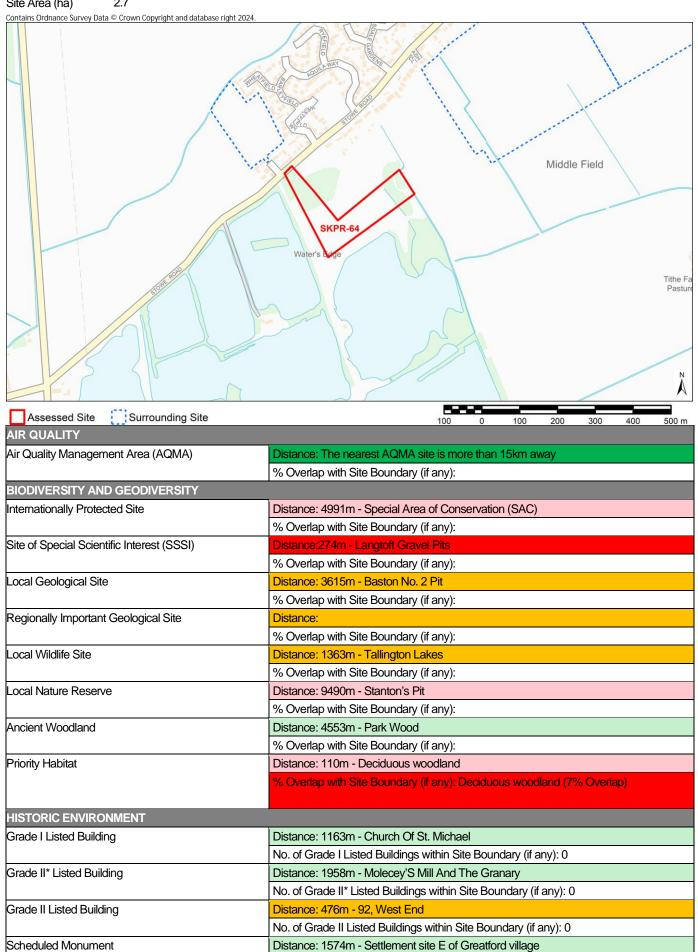
\* Distances from sites to constraints have been calculated from a single point at the centre of each site boundary of each site

 $<sup>^{\</sup>star\star}$  % Overlaps and Point Counts have been generated using the full extent of the site boundary of each site

<sup>\*\*\*</sup> In cases where % Overlap is 0 this means the constraint is **adjacent** to the site. Sites with no overlaps will be left blank

Site Name Former Gravel Works, Stowe Road, Langtoft

Site Area (ha) 2.7



Conservation Area	Distance: 901m - Langtoft Conservation Area
	% Overlap with Site Boundary (if any):
Registered Park and Garden	Distance: 2865m - Greatford Hall
	% Overlap with Site Boundary (if any):
LANDSCAPE	
Tree Preservation Order (TPO)	Distance: 956m - 283- Langtoft Long Walk
	No. of TPO's within Site Boundary (if any): 0
Flood Zone 2	Distance: 485
	% Overlap with Site Boundary (if any):
Flood Zone 3	Distance: 555
	% Overlap with Site Boundary (if any):
LAND, SOIL, AND WATER RESOURCES	
Agricultural Land Classification – Grade I	% Overlap with Site Boundary (if any): No Overlap with Grade 1 Agricultural Land
Agricultural Land Classification – Grade II	% Overlap with Site Boundary (if any): 7% - Overlap with Grade 2 Agricultural Land
Agricultural Land Classification – Grade III	% Overlap with Site Boundary (if any): No Overlap with Grade 3 Agricultural Land
Mineral Safeguarding Area	% Overlap with Site Boundary (if any):
Mineral Consultation Area	% Overlap with Site Boundary (if any): 99
River	Distance: 694m
	% Overlap with Site Boundary (if any):
Source Protection Zone	% Overlap with Site Boundary (if any): No overlap with Source Protection Zones
COMMUNITY WELLBEING	
Employment Site	Distance: 1626m - SKLP281
	% Overlap with Site Boundary (if any):
Primary Service - Shop	Distance: 1052m
	No. of Shops within Site Boundary (if any): 0
Primary Service – Primary School	Distance: 947m
	No. of Primary Schools within Site Boundary (if any): 0
D: 0 : 0 : 0: 1/0 !!	
Primary Service – Secondary School/College	Distance: 4009m
	Distance: 4009m  No. of Secondary Schools/Colleges within Site Boundary (if any): 0
Primary Service – Secondary School/College Primary Service – Surgery	2.000.100.11
	No. of Secondary Schools/Colleges within Site Boundary (if any): 0
	No. of Secondary Schools/Colleges within Site Boundary (if any): 0  Distance: 2373m
Primary Service – Surgery	No. of Secondary Schools/Colleges within Site Boundary (if any): 0  Distance: 2373m  No. of Surgeries within Site Boundary (if any): 0
Primary Service – Surgery	No. of Secondary Schools/Colleges within Site Boundary (if any): 0  Distance: 2373m  No. of Surgeries within Site Boundary (if any): 0  Distance: 2707m - Deepings Town Centre
Primary Service – Surgery  Town Centre	No. of Secondary Schools/Colleges within Site Boundary (if any): 0  Distance: 2373m  No. of Surgeries within Site Boundary (if any): 0  Distance: 2707m - Deepings Town Centre  % Overlap with Site Boundary (if any):
Primary Service – Surgery  Town Centre	No. of Secondary Schools/Colleges within Site Boundary (if any): 0  Distance: 2373m  No. of Surgeries within Site Boundary (if any): 0  Distance: 2707m - Deepings Town Centre  % Overlap with Site Boundary (if any):  Distance: 221m - Stowe Road Recreation Ground
Primary Service – Surgery  Town Centre  Open Space	No. of Secondary Schools/Colleges within Site Boundary (if any): 0  Distance: 2373m  No. of Surgeries within Site Boundary (if any): 0  Distance: 2707m - Deepings Town Centre  % Overlap with Site Boundary (if any):  Distance: 221m - Stowe Road Recreation Ground
Primary Service – Surgery  Town Centre  Open Space  TRANSPORTATION	No. of Secondary Schools/Colleges within Site Boundary (if any): 0  Distance: 2373m  No. of Surgeries within Site Boundary (if any): 0  Distance: 2707m - Deepings Town Centre  % Overlap with Site Boundary (if any):  Distance: 221m - Stowe Road Recreation Ground  % Overlap with Site Boundary (if any):
Primary Service – Surgery  Town Centre  Open Space  TRANSPORTATION  Bus Route	No. of Secondary Schools/Colleges within Site Boundary (if any): 0  Distance: 2373m  No. of Surgeries within Site Boundary (if any): 0  Distance: 2707m - Deepings Town Centre  % Overlap with Site Boundary (if any):  Distance: 221m - Stowe Road Recreation Ground  % Overlap with Site Boundary (if any):  Distance: 1092m
Primary Service – Surgery  Town Centre  Open Space  TRANSPORTATION  Bus Route	No. of Secondary Schools/Colleges within Site Boundary (if any): 0  Distance: 2373m  No. of Surgeries within Site Boundary (if any): 0  Distance: 2707m - Deepings Town Centre  % Overlap with Site Boundary (if any):  Distance: 221m - Stowe Road Recreation Ground  % Overlap with Site Boundary (if any):  Distance: 1092m  Distance: 1096m
Primary Service – Surgery  Town Centre  Open Space  TRANSPORTATION  Bus Route  Bus Stop	No. of Secondary Schools/Colleges within Site Boundary (if any): 0  Distance: 2373m  No. of Surgeries within Site Boundary (if any): 0  Distance: 2707m - Deepings Town Centre  % Overlap with Site Boundary (if any):  Distance: 221m - Stowe Road Recreation Ground  % Overlap with Site Boundary (if any):  Distance: 1092m  Distance: 1096m  No. of Bus Stops within Site Boundary (if any): 0

Notes:

\* Distances from sites to constraints have been calculated from a single point at the centre of each site boundary

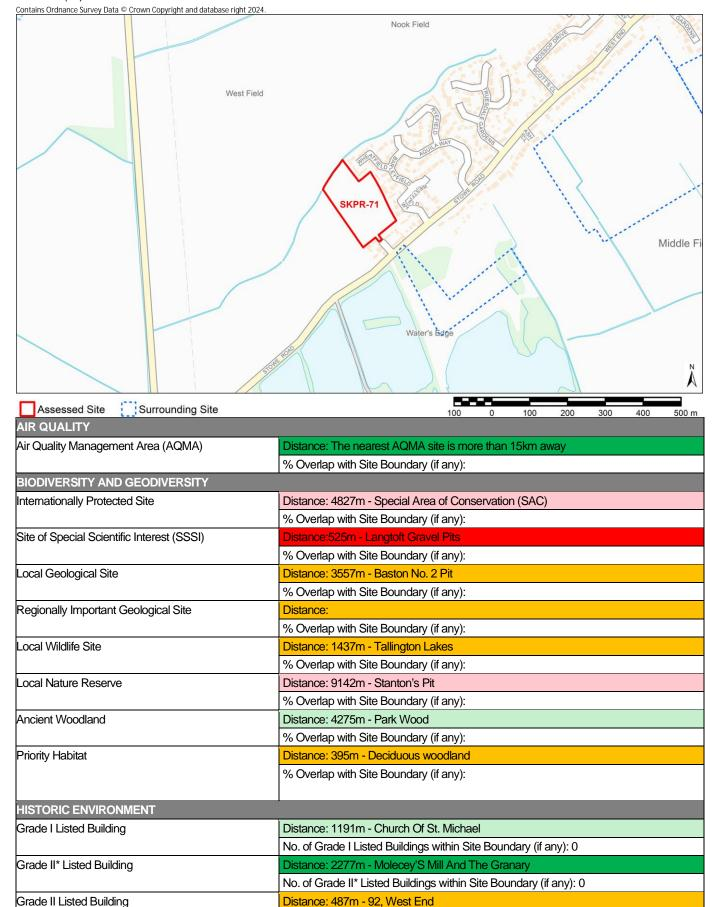
\*\* % Overlaps and Point Counts have been generated using the full extent of the site boundary of each site

\*\*\* In cases where % Overlap is 0 this means the constraint is **adjacent** to the site. Sites with no overlaps will be left blank

Site Name Land north of Dickens Close, Stowe Road, Langtoft

Site Area (ha) 2.3

Scheduled Monument



No. of Grade II Listed Buildings within Site Boundary (if any): 0

Distance: 1282m - Settlement site E of Greatford village

Conservation Area	Distance: 949m - Langtoft Conservation Area
	% Overlap with Site Boundary (if any):
Registered Park and Garden	Distance: 2636m - Greatford Hall
	% Overlap with Site Boundary (if any):
LANDSCAPE	
Tree Preservation Order (TPO)	Distance: 771m - 283- Langtoft Long Walk
, ,	No. of TPO's within Site Boundary (if any): 0
Flood Zone 2	Distance: 584
	% Overlap with Site Boundary (if any):
Flood Zone 3	Distance: 584
	% Overlap with Site Boundary (if any):
LAND, SOIL, AND WATER RESOURCES	
Agricultural Land Classification – Grade I	% Overlap with Site Boundary (if any): No Overlap with Grade 1 Agricultural Land
Agricultural Land Classification – Grade II	% Overlap with Site Boundary (if any): 100% - Overlap with Grade 2 Agricultural Land
Agricultural Land Classification – Grade III	% Overlap with Site Boundary (if any): No Overlap with Grade 3 Agricultural Land
Mineral Safeguarding Area	% Overlap with Site Boundary (if any):
Mineral Consultation Area	% Overlap with Site Boundary (if any):
River	Distance: 567m
	% Overlap with Site Boundary (if any):
Source Protection Zone	% Overlap with Site Boundary (if any): No overlap with Source Protection Zones
COMMUNITY WELLBEING	
Employment Site	Distance: 1948m - SKLP281
	% Overlap with Site Boundary (if any):
Primary Service - Shop	% Overlap with Site Boundary (if any): Distance: 1084m
Primary Service - Shop	
Primary Service - Shop  Primary Service - Primary School	Distance: 1084m
	Distance: 1084m  No. of Shops within Site Boundary (if any): 0
	Distance: 1084m  No. of Shops within Site Boundary (if any): 0  Distance: 922m
Primary Service – Primary School	Distance: 1084m  No. of Shops within Site Boundary (if any): 0  Distance: 922m  No. of Primary Schools within Site Boundary (if any): 0
Primary Service – Primary School	Distance: 1084m  No. of Shops within Site Boundary (if any): 0  Distance: 922m  No. of Primary Schools within Site Boundary (if any): 0  Distance: 4346m
Primary Service – Primary School  Primary Service – Secondary School/College	Distance: 1084m  No. of Shops within Site Boundary (if any): 0  Distance: 922m  No. of Primary Schools within Site Boundary (if any): 0  Distance: 4346m  No. of Secondary Schools/Colleges within Site Boundary (if any): 0
Primary Service – Primary School  Primary Service – Secondary School/College	Distance: 1084m  No. of Shops within Site Boundary (if any): 0  Distance: 922m  No. of Primary Schools within Site Boundary (if any): 0  Distance: 4346m  No. of Secondary Schools/Colleges within Site Boundary (if any): 0  Distance: 2699m
Primary Service – Primary School  Primary Service – Secondary School/College  Primary Service – Surgery	Distance: 1084m  No. of Shops within Site Boundary (if any): 0  Distance: 922m  No. of Primary Schools within Site Boundary (if any): 0  Distance: 4346m  No. of Secondary Schools/Colleges within Site Boundary (if any): 0  Distance: 2699m  No. of Surgeries within Site Boundary (if any): 0
Primary Service – Primary School  Primary Service – Secondary School/College  Primary Service – Surgery	Distance: 1084m  No. of Shops within Site Boundary (if any): 0  Distance: 922m  No. of Primary Schools within Site Boundary (if any): 0  Distance: 4346m  No. of Secondary Schools/Colleges within Site Boundary (if any): 0  Distance: 2699m  No. of Surgeries within Site Boundary (if any): 0  Distance: 3056m - Deepings Town Centre
Primary Service – Primary School  Primary Service – Secondary School/College  Primary Service – Surgery  Town Centre	Distance: 1084m  No. of Shops within Site Boundary (if any): 0  Distance: 922m  No. of Primary Schools within Site Boundary (if any): 0  Distance: 4346m  No. of Secondary Schools/Colleges within Site Boundary (if any): 0  Distance: 2699m  No. of Surgeries within Site Boundary (if any): 0  Distance: 3056m - Deepings Town Centre  % Overlap with Site Boundary (if any):
Primary Service – Primary School  Primary Service – Secondary School/College  Primary Service – Surgery  Town Centre	Distance: 1084m  No. of Shops within Site Boundary (if any): 0  Distance: 922m  No. of Primary Schools within Site Boundary (if any): 0  Distance: 4346m  No. of Secondary Schools/Colleges within Site Boundary (if any): 0  Distance: 2699m  No. of Surgeries within Site Boundary (if any): 0  Distance: 3056m - Deepings Town Centre  % Overlap with Site Boundary (if any):  Distance: 188m - Stowe Road Recreation Ground
Primary Service – Primary School  Primary Service – Secondary School/College  Primary Service – Surgery  Town Centre  Open Space	Distance: 1084m  No. of Shops within Site Boundary (if any): 0  Distance: 922m  No. of Primary Schools within Site Boundary (if any): 0  Distance: 4346m  No. of Secondary Schools/Colleges within Site Boundary (if any): 0  Distance: 2699m  No. of Surgeries within Site Boundary (if any): 0  Distance: 3056m - Deepings Town Centre  % Overlap with Site Boundary (if any):  Distance: 188m - Stowe Road Recreation Ground
Primary Service – Primary School  Primary Service – Secondary School/College  Primary Service – Surgery  Town Centre  Open Space  TRANSPORTATION	Distance: 1084m  No. of Shops within Site Boundary (if any): 0  Distance: 922m  No. of Primary Schools within Site Boundary (if any): 0  Distance: 4346m  No. of Secondary Schools/Colleges within Site Boundary (if any): 0  Distance: 2699m  No. of Surgeries within Site Boundary (if any): 0  Distance: 3056m - Deepings Town Centre  % Overlap with Site Boundary (if any):  Distance: 188m - Stowe Road Recreation Ground  % Overlap with Site Boundary (if any):
Primary Service – Primary School  Primary Service – Secondary School/College  Primary Service – Surgery  Town Centre  Open Space  TRANSPORTATION  Bus Route	Distance: 1084m  No. of Shops within Site Boundary (if any): 0  Distance: 922m  No. of Primary Schools within Site Boundary (if any): 0  Distance: 4346m  No. of Secondary Schools/Colleges within Site Boundary (if any): 0  Distance: 2699m  No. of Surgeries within Site Boundary (if any): 0  Distance: 3056m - Deepings Town Centre  % Overlap with Site Boundary (if any):  Distance: 188m - Stowe Road Recreation Ground  % Overlap with Site Boundary (if any):
Primary Service – Primary School  Primary Service – Secondary School/College  Primary Service – Surgery  Town Centre  Open Space  TRANSPORTATION  Bus Route	Distance: 1084m  No. of Shops within Site Boundary (if any): 0  Distance: 922m  No. of Primary Schools within Site Boundary (if any): 0  Distance: 4346m  No. of Secondary Schools/Colleges within Site Boundary (if any): 0  Distance: 2699m  No. of Surgeries within Site Boundary (if any): 0  Distance: 3056m - Deepings Town Centre  % Overlap with Site Boundary (if any):  Distance: 188m - Stowe Road Recreation Ground  % Overlap with Site Boundary (if any):  Distance: 1116m  Distance: 1126m
Primary Service – Primary School  Primary Service – Secondary School/College  Primary Service – Surgery  Town Centre  Open Space  TRANSPORTATION  Bus Route  Bus Stop	Distance: 1084m  No. of Shops within Site Boundary (if any): 0  Distance: 922m  No. of Primary Schools within Site Boundary (if any): 0  Distance: 4346m  No. of Secondary Schools/Colleges within Site Boundary (if any): 0  Distance: 2699m  No. of Surgeries within Site Boundary (if any): 0  Distance: 3056m - Deepings Town Centre  % Overlap with Site Boundary (if any):  Distance: 188m - Stowe Road Recreation Ground  % Overlap with Site Boundary (if any):  Distance: 1116m  Distance: 1126m  No. of Bus Stops within Site Boundary (if any): 0

Notes:

\* Distances from sites to constraints have been calculated from a single point at the centre of each site boundary

\*\* % Overlaps and Point Counts have been generated using the full extent of the site boundary of each site

\*\*\* In cases where % Overlap is 0 this means the constraint is **adjacent** to the site. Sites with no overlaps will be left blank

Site Name Land to the East of Peterborough Road, Langtoft

Site Area (ha) 1.3

` '	
Site Area (ha)  Contains Ordnance Survey Data © Crown Copyright and database right 2024.  PW  Education Facility PO  PO  PO  PO  PO  PO  PO  PO  PO  PO	Langtoft  SKPR-136  Sunningdale
Assessed Site Surrounding Site	100 0 100 200 300 400 500 m
AIR QUALITY	100 0 100 200 300 400 500 m
Air Quality Management Area (AQMA)	Distance: The nearest AQMA site is more than 15km away
an additional agent and a training	% Overlap with Site Boundary (if any):
BIODIVERSITY AND GEODIVERSITY	7. Cronap man one Dominany (i. a.i.y).
Internationally Protected Site	Distance: 4192m - Special Area of Conservation (SAC)
	% Overlap with Site Boundary (if any):
Site of Special Scientific Interest (SSSI)	Distance:1407m - Langtoft Gravel Pits
	% Overlap with Site Boundary (if any):
Local Geological Site	Distance: 2590m - Baston No. 2 Pit
	% Overlap with Site Boundary (if any):
Regionally Important Geological Site	Distance:
	% Overlap with Site Boundary (if any):
Local Wildlife Site	Distance: 1526m - Baston Common Sand and Gravel Pits
	% Overlap with Site Boundary (if any):
Local Nature Reserve	Distance: 9911m - Stanton's Pit
	% Overlap with Site Boundary (if any):
Ancient Woodland	Distance: 4217m - Park Wood
	% Overlap with Site Boundary (if any):
Priority Habitat	Distance: 461m - Deciduous woodland
	% Overlap with Site Boundary (if any):
HISTORIC ENVIRONMENT	
Grade I Listed Building	Distance: 331m - Church Of St. Michael
	No. of Grade I Listed Buildings within Site Boundary (if any): 0
Grade II* Listed Building	Distance: 2514m - Molecey'S Mill And The Granary
	No. of Grade II* Listed Buildings within Site Boundary (if any): 0
Grade II Listed Building	Distance: 205m - Pigeoncote To Church Farm
Scheduled Monument	No. of Grade II Listed Buildings within Site Boundary (if any): 0
INCRECITION IVIONI IMPORT	
	Distance: 1687m - Village cross, Towngate  % Overlap with Site Boundary (if any):

Conservation Area	Distance: 197m - Langtoft Conservation Area
	% Overlap with Site Boundary (if any):
Registered Park and Garden	Distance: 3917m - Greatford Hall
	% Overlap with Site Boundary (if any):
LANDSCAPE	
Tree Preservation Order (TPO)	Distance: 266m - 264- Langtoft Deer Park Road
	No. of TPO's within Site Boundary (if any): 0
Flood Zone 2	Distance: 576
	% Overlap with Site Boundary (if any):
Flood Zone 3	Distance: 576
	% Overlap with Site Boundary (if any):
LAND, SOIL, AND WATER RESOURCES	
Agricultural Land Classification – Grade I	% Overlap with Site Boundary (if any): No Overlap with Grade 1 Agricultural Land
Agricultural Land Classification – Grade II	% Overlap with Site Boundary (if any): 100% - Overlap with Grade 2 Agricultural Land
Agricultural Land Classification – Grade III	% Overlap with Site Boundary (if any): No Overlap with Grade 3 Agricultural Land
Mineral Safeguarding Area	% Overlap with Site Boundary (if any): Sand and Gravel Minerals Safeguarding Area (100% Overlap)
Mineral Consultation Area	% Overlap with Site Boundary (if any):
River	Distance: 1404m
	% Overlap with Site Boundary (if any):
Source Protection Zone	% Overlap with Site Boundary (if any): No overlap with Source Protection Zones
COMMUNITY WELLBEING	
Employment Site	Distance: 1302m - SKLP281
	% Overlap with Site Boundary (if any):
Primary Service - Shop	Distance: 342m
	No. of Shops within Site Boundary (if any): 0
Primary Service – Primary School	Distance: 544m
	No. of Primary Schools within Site Boundary (if any): 0
Primary Service – Secondary School/College	Distance: 3610m
	No. of Secondary Schools/Colleges within Site Boundary (if any): 0
Primary Service – Surgery	Distance: 1964m
	No. of Surgeries within Site Boundary (if any): 0
Town Centre	Distance: 2648m - Deepings Town Centre
	% Overlap with Site Boundary (if any):
Open Space	Distance: 58m - New Cemetary
	% Overlap with Site Boundary (if any): 0
TRANSPORTATION	
Bus Route	Distance: 78m
Bus Stop	Distance: 316m
	No. of Bus Stops within Site Boundary (if any): 0
	Distance: 11211m
Train Station	Distance: 11211m
Public Right of Way (PROW)	No. of Train Stations within Site Boundary (if any): 0  Distance: 115m - Fp from Cemetery Easterly TF 11 SW

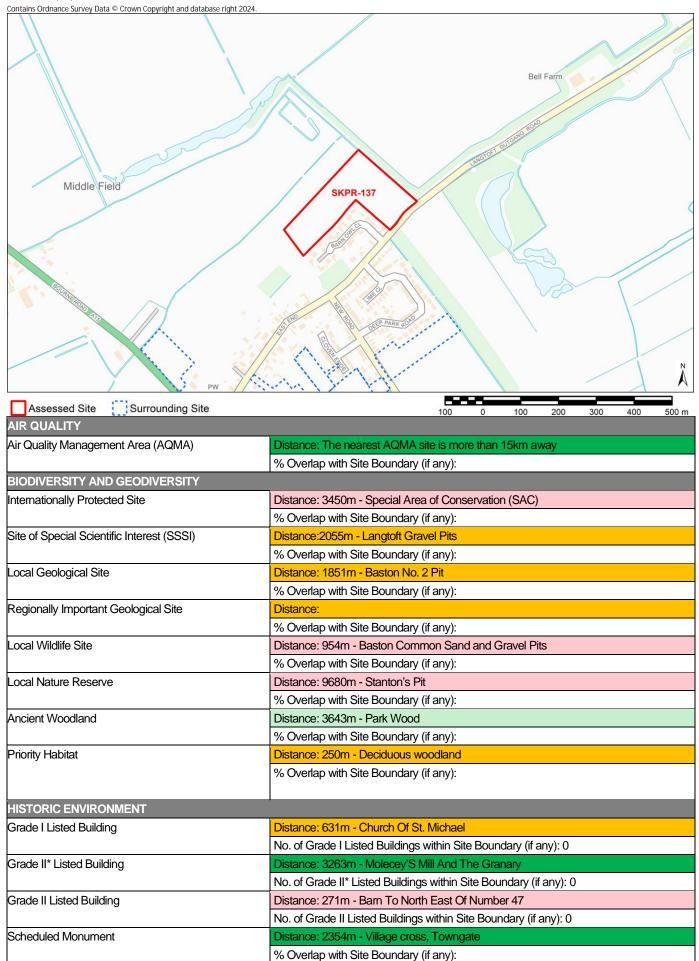
Notes:

\* Distances from sites to constraints have been calculated from a single point at the centre of each site boundary \*\* % Overlaps and Point Counts have been generated using the full extent of the site boundary of each site

<sup>\*\*\*</sup> In cases where % Overlap is 0 this means the constraint is **adjacent** to the site. Sites with no overlaps will be left blank

Site Name Land to the North of Langtoft Outgang Road/Barn Owl Close, Langtoft

Site Area (ha) 3.7



Conservation Area	Distance: 45m - Langtoft Conservation Area
	% Overlap with Site Boundary (if any): 0
Registered Park and Garden	Distance: 4204m - Greatford Hall
	% Overlap with Site Boundary (if any):
LANDSCAPE	
Tree Preservation Order (TPO)	Distance: 150m - 264- Langtoft Deer Park Road
	No. of TPO's within Site Boundary (if any): 0
Flood Zone 2	Distance: 145
	% Overlap with Site Boundary (if any):
Flood Zone 3	Distance: 145
	% Overlap with Site Boundary (if any):
LAND, SOIL, AND WATER RESOURCES	
Agricultural Land Classification – Grade I	% Overlap with Site Boundary (if any): No Overlap with Grade 1 Agricultural Land
Agricultural Land Classification – Grade II	% Overlap with Site Boundary (if any): 100% - Overlap with Grade 2 Agricultural Land
Agricultural Land Classification – Grade III	% Overlap with Site Boundary (if any): No Overlap with Grade 3 Agricultural Land
Mineral Safeguarding Area	% Overlap with Site Boundary (if any): Sand and Gravel Minerals Safeguarding Area (100% Overlap), South Kesteven - Minerals Safeguarding Area (52%
	Overlap)
Mineral Consultation Area	% Overlap with Site Boundary (if any): 40
River	Distance: 1949m
	% Overlap with Site Boundary (if any):
Source Protection Zone	% Overlap with Site Boundary (if any): No overlap with Source Protection Zones
COMMUNITY WELLBEING	
Employment Site	Distance: 1950m - SKLP281
	% Overlap with Site Boundary (if any):
Primary Service - Shop	Distance: 742m
	No. of Shops within Site Boundary (if any): 0
Primary Service – Primary School	Distance: 877m
	No. of Primary Schools within Site Boundary (if any): 0
Primary Service – Secondary School/College	Distance: 4068m
	No. of Secondary Schools/Colleges within Site Boundary (if any): 0
Primary Service – Surgery	Distance: 2510m
	No. of Surgeries within Site Boundary (if any): 0
Town Centre	Distance: 3284m - Deepings Town Centre
	% Overlap with Site Boundary (if any):
Open Space	Distance: 151m - East End Recreation Ground
	% Overlap with Site Boundary (if any):
TRANSPORTATION	
Bus Route	Distance: 674m
Bus Stop	Distance: 545m
	No. of Bus Stops within Site Boundary (if any): 0
Train Station	Distance: 11695m
	No. of Train Stations within Site Boundary (if any): 0
Public Right of Way (PROW)	Distance: 247m - Centre of Langfoft West side of Play Area TF11SW

Notes:

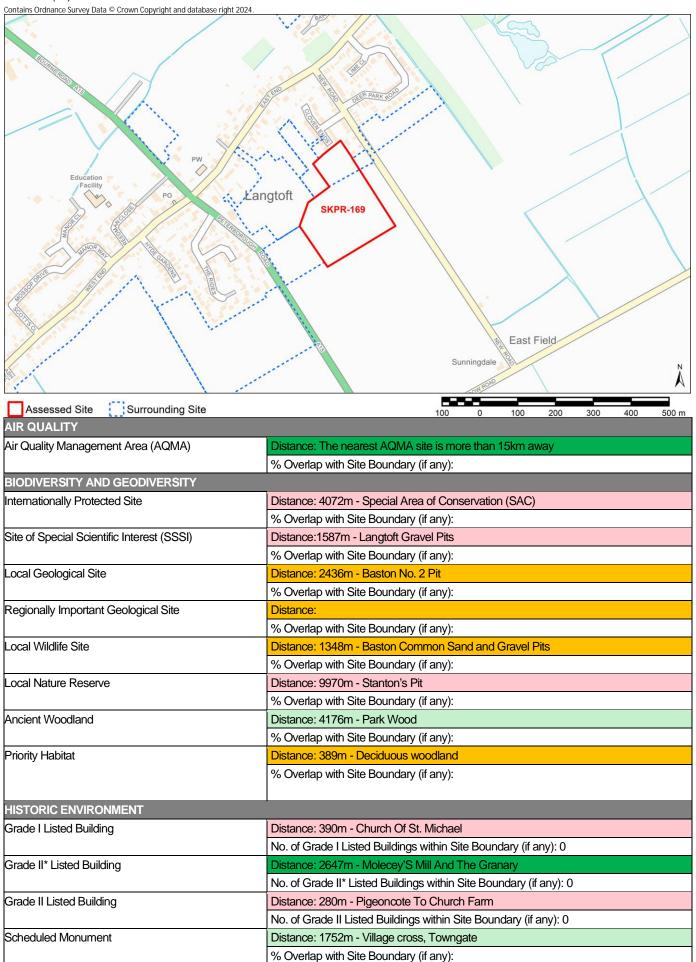
\* Distances from sites to constraints have been calculated from a single point at the centre of each site boundary

\*\* % Overlaps and Point Counts have been generated using the full extent of the site boundary of each site

\*\*\* In cases where % Overlap is 0 this means the constraint is adjacent to the site. Sites with no overlaps will be left blank

Site Name Land West of New Road, Langtoft

Site Area (ha) 0.72



Conservation Area	Distance: 213m - Langtoft Conservation Area
	% Overlap with Site Boundary (if any):
Registered Park and Garden	Distance: 4077m - Greatford Hall
	% Overlap with Site Boundary (if any):
LANDSCAPE	, to training the training (it arry).
Tree Preservation Order (TPO)	Distance: 246m - 39-Langtoft (Deer Park Estate)
, ,	No. of TPO's within Site Boundary (if any): 0
Flood Zone 2	Distance: 675
	% Overlap with Site Boundary (if any):
Flood Zone 3	Distance: 675
	% Overlap with Site Boundary (if any):
LAND, SOIL, AND WATER RESOURCES	
Agricultural Land Classification – Grade I	% Overlap with Site Boundary (if any): No Overlap with Grade 1 Agricultural Land
Agricultural Land Classification – Grade II	% Overlap with Site Boundary (if any): 100% - Overlap with Grade 2 Agricultural Land
Agricultural Land Classification – Grade III	% Overlap with Site Boundary (if any): No Overlap with Grade 3 Agricultural Land
Mineral Safeguarding Area	% Overlap with Site Boundary (if any): Sand and Gravel Minerals Safeguarding Area (100% Overlap)
Mineral Consultation Area	% Overlap with Site Boundary (if any):
River	Distance: 1568m
	% Overlap with Site Boundary (if any):
Source Protection Zone	% Overlap with Site Boundary (if any): No overlap with Source Protection Zones
COMMUNITY WELLBEING	
Employment Site	Distance: 1355m - SKLP281
	% Overlap with Site Boundary (if any):
Primary Service - Shop	Distance: 446m
	No. of Shops within Site Boundary (if any): 0
Primary Service – Primary School	Distance: 658m
	No. of Primary Schools within Site Boundary (if any): 0
Primary Service – Secondary School/College	No. of Primary Schools within Site Boundary (if any): 0  Distance: 3596m
Primary Service – Secondary School/College	
Primary Service – Secondary School/College Primary Service – Surgery	Distance: 3596m
	Distance: 3596m  No. of Secondary Schools/Colleges within Site Boundary (if any): 0
	Distance: 3596m  No. of Secondary Schools/Colleges within Site Boundary (if any): 0  Distance: 1975m
Primary Service – Surgery	Distance: 3596m  No. of Secondary Schools/Colleges within Site Boundary (if any): 0  Distance: 1975m  No. of Surgeries within Site Boundary (if any): 0
Primary Service – Surgery	Distance: 3596m  No. of Secondary Schools/Colleges within Site Boundary (if any): 0  Distance: 1975m  No. of Surgeries within Site Boundary (if any): 0  Distance: 2700m - Deepings Town Centre  % Overlap with Site Boundary (if any):  Distance: 192m - New Cemetary
Primary Service – Surgery  Town Centre  Open Space	Distance: 3596m  No. of Secondary Schools/Colleges within Site Boundary (if any): 0  Distance: 1975m  No. of Surgeries within Site Boundary (if any): 0  Distance: 2700m - Deepings Town Centre  % Overlap with Site Boundary (if any):
Primary Service – Surgery  Town Centre	Distance: 3596m  No. of Secondary Schools/Colleges within Site Boundary (if any): 0  Distance: 1975m  No. of Surgeries within Site Boundary (if any): 0  Distance: 2700m - Deepings Town Centre  % Overlap with Site Boundary (if any):  Distance: 192m - New Cemetary  % Overlap with Site Boundary (if any):
Primary Service – Surgery  Town Centre  Open Space	Distance: 3596m  No. of Secondary Schools/Colleges within Site Boundary (if any): 0  Distance: 1975m  No. of Surgeries within Site Boundary (if any): 0  Distance: 2700m - Deepings Town Centre  % Overlap with Site Boundary (if any):  Distance: 192m - New Cemetary
Primary Service – Surgery  Town Centre  Open Space  TRANSPORTATION	Distance: 3596m  No. of Secondary Schools/Colleges within Site Boundary (if any): 0  Distance: 1975m  No. of Surgeries within Site Boundary (if any): 0  Distance: 2700m - Deepings Town Centre  % Overlap with Site Boundary (if any):  Distance: 192m - New Cemetary  % Overlap with Site Boundary (if any):  Distance: 256m  Distance: 329m
Primary Service – Surgery  Town Centre  Open Space  TRANSPORTATION  Bus Route  Bus Stop	Distance: 3596m  No. of Secondary Schools/Colleges within Site Boundary (if any): 0  Distance: 1975m  No. of Surgeries within Site Boundary (if any): 0  Distance: 2700m - Deepings Town Centre  % Overlap with Site Boundary (if any):  Distance: 192m - New Cemetary  % Overlap with Site Boundary (if any):  Distance: 256m  Distance: 329m  No. of Bus Stops within Site Boundary (if any): 0
Primary Service – Surgery  Town Centre  Open Space  TRANSPORTATION  Bus Route	Distance: 3596m  No. of Secondary Schools/Colleges within Site Boundary (if any): 0  Distance: 1975m  No. of Surgeries within Site Boundary (if any): 0  Distance: 2700m - Deepings Town Centre  % Overlap with Site Boundary (if any):  Distance: 192m - New Cemetary  % Overlap with Site Boundary (if any):  Distance: 256m  Distance: 329m  No. of Bus Stops within Site Boundary (if any): 0  Distance: 11387m
Primary Service – Surgery  Town Centre  Open Space  TRANSPORTATION  Bus Route  Bus Stop	Distance: 3596m  No. of Secondary Schools/Colleges within Site Boundary (if any): 0  Distance: 1975m  No. of Surgeries within Site Boundary (if any): 0  Distance: 2700m - Deepings Town Centre  % Overlap with Site Boundary (if any):  Distance: 192m - New Cemetary  % Overlap with Site Boundary (if any):  Distance: 256m  Distance: 329m  No. of Bus Stops within Site Boundary (if any): 0

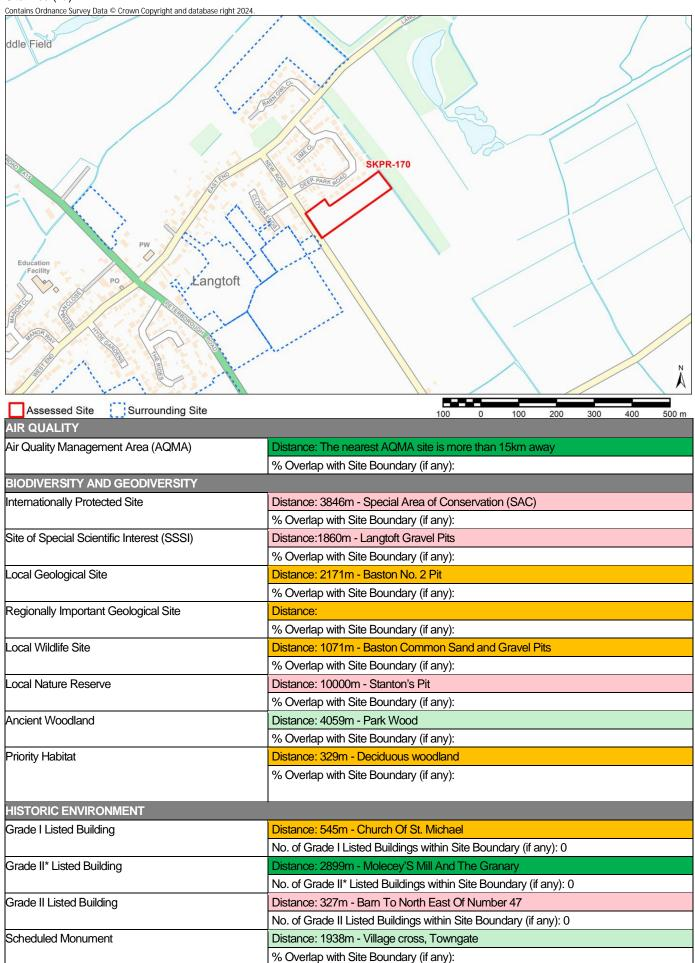
Notes:

\* Distances from sites to constraints have been calculated from a single point at the centre of each site boundary \*\* % Overlaps and Point Counts have been generated using the full extent of the site boundary of each site

<sup>\*\*\*</sup> In cases where % Overlap is 0 this means the constraint is **adjacent** to the site. Sites with no overlaps will be left blank

Site Name Land off East Road, Langtoft

Site Area (ha) 1.3



Conservation Area	Distance: 228m - Langtoft Conservation Area
	% Overlap with Site Boundary (if any):
Registered Park and Garden	Distance: 4277m - Greatford Hall
Ğ	% Overlap with Site Boundary (if any):
LANDSCAPE	
Tree Preservation Order (TPO)	Distance: 39m - 39-Langtoft (Deer Park Estate)
	No. of TPO's within Site Boundary (if any): 4
Flood Zone 2	Distance: 421
	% Overlap with Site Boundary (if any):
Flood Zone 3	Distance: 421
	% Overlap with Site Boundary (if any):
LAND, SOIL, AND WATER RESOURCES	
Agricultural Land Classification – Grade I	% Overlap with Site Boundary (if any): No Overlap with Grade 1 Agricultural Land
Agricultural Land Classification – Grade II	% Overlap with Site Boundary (if any): 100% - Overlap with Grade 2 Agricultural Land
Agricultural Land Classification – Grade III	% Overlap with Site Boundary (if any): No Overlap with Grade 3 Agricultural Land
Mineral Safeguarding Area	% Overlap with Site Boundary (if any): Sand and Gravel Minerals Safeguarding Area (100% Overlap), South Kesteven - Minerals Safeguarding Area (33% Overlap)
Mineral Consultation Area	% Overlap with Site Boundary (if any):
River	Distance: 1845m
	% Overlap with Site Boundary (if any):
Source Protection Zone	% Overlap with Site Boundary (if any): No overlap with Source Protection Zones
COMMUNITY WELLBEING	
Employment Site	Distance: 1532m - SKLP281
	% Overlap with Site Boundary (if any):
Primary Service - Shop	Distance: 637m
	No. of Shops within Site Boundary (if any): 0
Primary Service – Primary School	Distance: 837m
	No. of Primary Schools within Site Boundary (if any): 0
Primary Service – Secondary School/College	Distance: 3662m
	No. of Secondary Schools/Colleges within Site Boundary (if any): 0
Primary Service – Surgery	Distance: 2088m
	No. of Surgeries within Site Boundary (if any): 0
Town Centre	Distance: 2862m - Deepings Town Centre
	% Overlap with Site Boundary (if any):
Open Space	Distance: 260m - East End Recreation Ground
TRANSPORTATION	% Overlap with Site Boundary (if any):
TRANSPORTATION	
Bus Route	Distance: 514m
	Distance: 514m  Distance: 453m
Bus Route Bus Stop	Distance: 514m  Distance: 453m  No. of Bus Stops within Site Boundary (if any): 0
Bus Route	Distance: 514m  Distance: 453m  No. of Bus Stops within Site Boundary (if any): 0  Distance: 11637m
Bus Route Bus Stop	Distance: 514m  Distance: 453m  No. of Bus Stops within Site Boundary (if any): 0

Notes:

\* Distances from sites to constraints have been calculated from a single point at the centre of each site boundary

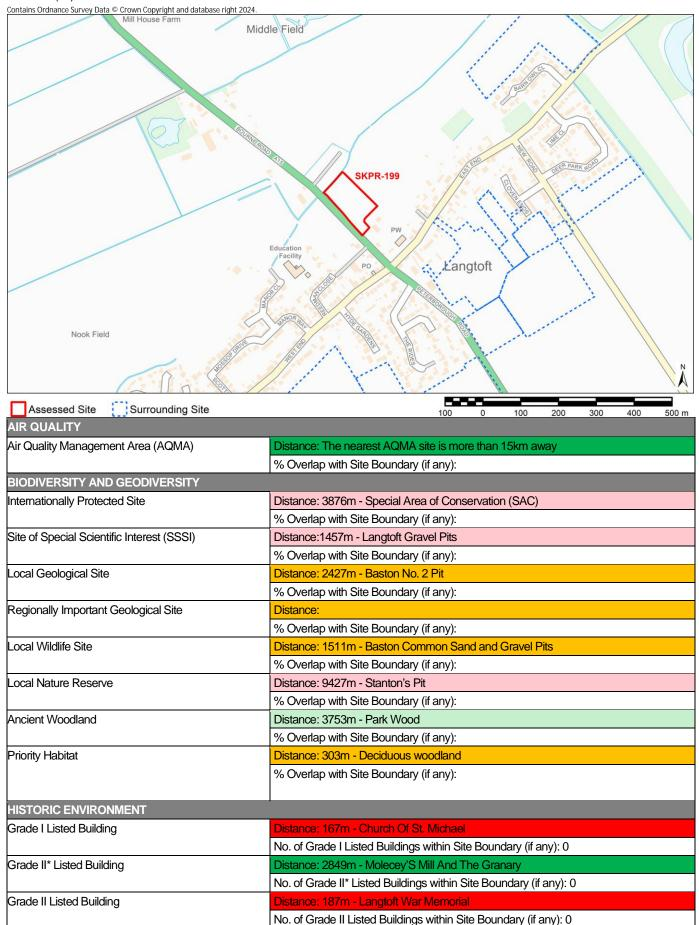
\*\* % Overlaps and Point Counts have been generated using the full extent of the site boundary of each site

\*\*\* In cases where % Overlap is 0 this means the constraint is adjacent to the site. Sites with no overlaps will be left blank

Site Name Land at Bourne Road. Langtoft

Site Area (ha) 1.01

Scheduled Monument



Distance: 2152m - Village cross, Towngate
% Overlap with Site Boundary (if any):

Conservation Area	Distance: 36m - Langtoft Conservation Area
	% Overlap with Site Boundary (if any): 0
Registered Park and Garden	Distance: 3633m - Greatford Hall
	% Overlap with Site Boundary (if any):
LANDSCAPE	
Tree Preservation Order (TPO)	Distance: 269m - 264- Langtoft Deer Park Road
	No. of TPO's within Site Boundary (if any): 0
Flood Zone 2	Distance: 478
	% Overlap with Site Boundary (if any):
Flood Zone 3	Distance: 478
	% Overlap with Site Boundary (if any):
LAND, SOIL, AND WATER RESOURCES	
Agricultural Land Classification – Grade I	% Overlap with Site Boundary (if any): No Overlap with Grade 1 Agricultural Land
Agricultural Land Classification – Grade II	% Overlap with Site Boundary (if any): 100% - Overlap with Grade 2 Agricultural Land
Agricultural Land Classification – Grade III	% Overlap with Site Boundary (if any): No Overlap with Grade 3 Agricultural Land
Mineral Safeguarding Area	% Overlap with Site Boundary (if any): Sand and Gravel Minerals Safeguarding Area (100% Overlap)
Mineral Consultation Area	% Overlap with Site Boundary (if any):
River	Distance: 1442m
	% Overlap with Site Boundary (if any):
Source Protection Zone	% Overlap with Site Boundary (if any): No overlap with Source Protection Zones
COMMUNITY WELLBEING	
Employment Site	Distance: 1781m - SKLP281
	% Overlap with Site Boundary (if any):
Primary Service - Shop	Distance: 205m
	No. of Shops within Site Boundary (if any): 0
Primary Service – Primary School	Distance: 245m
	No. of Primary Schools within Site Boundary (if any): 0
Primary Service – Secondary School/College	Distance: 4108m
	No. of Secondary Schools/Colleges within Site Boundary (if any): 0
Primary Service – Surgery	Distance: 2460m
	No. of Surgeries within Site Boundary (if any): 0
Town Centre	Distance: 3119m - Deepings Town Centre
	% Overlap with Site Boundary (if any):
Open Space	Distance: 72m
	% Overlap with Site Boundary (if any):
TRANSPORTATION	
Bus Route	Distance: 44m
Bus Stop	Distance: 185m
	No. of Bus Stops within Site Boundary (if any): 0
Train Station	Distance: 11066m
	No. of Train Stations within Site Boundary (if any): 0
Public Right of Way (PROW)	Distance: 52m - Centre of Langfoft West side of Play Area TF11SW

Notes:

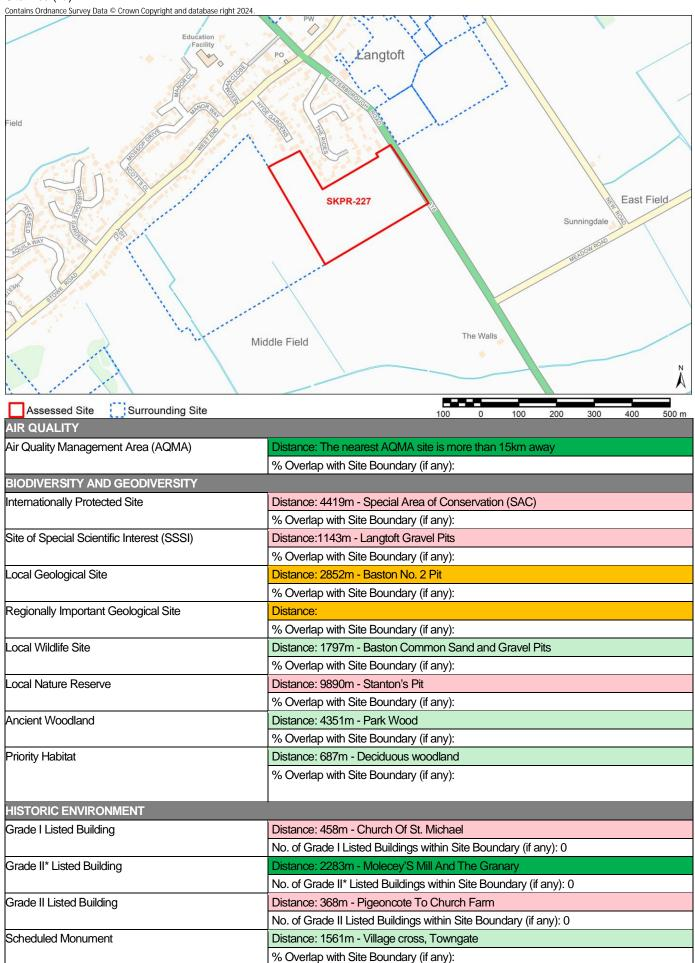
\* Distances from sites to constraints have been calculated from a single point at the centre of each site boundary

\*\* % Overlaps and Point Counts have been generated using the full extent of the site boundary of each site

<sup>\*\*\*</sup> In cases where % Overlap is 0 this means the constraint is **adjacent** to the site. Sites with no overlaps will be left blank

Site Name Land west of A15, Langtoft

Site Area (ha) 6.88



Conservation Area	Distance: 311m - Langtoft Conservation Area
Consolvation, tod	% Overlap with Site Boundary (if any):
Registered Park and Garden	Distance: 3718m - Greatford Hall
	% Overlap with Site Boundary (if any):
LANDSCAPE	/ Covering that one Deartain, (i. a. 17).
Tree Preservation Order (TPO)	Distance: 313m - 264- Langtoft Deer Park Road
(** 5)	No. of TPO's within Site Boundary (if any): 0
	7 77
Flood Zone 2	Distance: 350
	% Overlap with Site Boundary (if any):
Flood Zone 3	Distance: 350
	% Overlap with Site Boundary (if any):
LAND, SOIL, AND WATER RESOURCES	
Agricultural Land Classification – Grade I	% Overlap with Site Boundary (if any): No Overlap with Grade 1 Agricultural Land
Agricultural Land Classification – Grade II	% Overlap with Site Boundary (if any): 100% - Overlap with Grade 2 Agricultural Land
Agricultural Land Classification – Grade III	% Overlap with Site Boundary (if any): No Overlap with Grade 3 Agricultural Land
Mineral Safeguarding Area	% Overlap with Site Boundary (if any): Sand and Gravel Minerals Safeguarding Area (100% Overlap)
Mineral Consultation Area	% Overlap with Site Boundary (if any):
River	Distance: 1141m
	% Overlap with Site Boundary (if any):
Source Protection Zone	% Overlap with Site Boundary (if any): No overlap with Source Protection Zones
COMMUNITY WELLBEING	
Employment Site	Distance: 1204m - SKLP281
	% Overlap with Site Boundary (if any):
Primary Service - Shop	Distance: 396m
	No. of Shops within Site Boundary (if any): 0
Primary Service – Primary School	Distance: 524m
	No. of Primary Schools within Site Boundary (if any): 0
Primary Service – Secondary School/College	Distance: 3584m
	No. of Secondary Schools/Colleges within Site Boundary (if any): 0
Primary Service – Surgery	Distance: 1916m
	No. of Surgeries within Site Boundary (if any): 0
Town Centre	Distance: 2529m - Deepings Town Centre
	% Overlap with Site Boundary (if any):
Open Space	Distance: 253m - New Cemetary
	% Overlap with Site Boundary (if any):
TRANSPORTATION	
Bus Route	Distance: 168m
Bus Stop	Distance: 416m
Bus Stop	No. of Bus Stops within Site Boundary (if any): 0
	No. of Bus Stops within Site Boundary (if any): 0  Distance: 10968m
Bus Stop	No. of Bus Stops within Site Boundary (if any): 0

Notes:

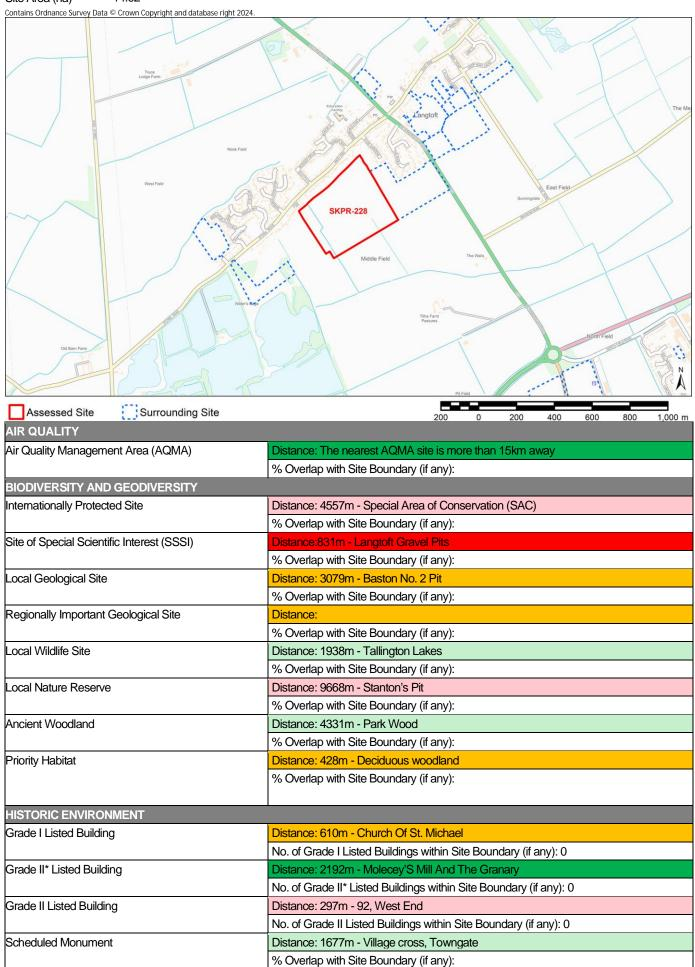
\* Distances from sites to constraints have been calculated from a single point at the centre of each site boundary

\*\* % Overlaps and Point Counts have been generated using the full extent of the site boundary of each site

<sup>\*\*\*</sup> In cases where % Overlap is 0 this means the constraint is **adjacent** to the site. Sites with no overlaps will be left blank

Site Name Land west of A15, Langtoft (Site 2)

Site Area (ha) 14.92



Conservation Area	Distance: 349m - Langtoft Conservation Area
Consolvation, tod	% Overlap with Site Boundary (if any):
Registered Park and Garden	Distance: 3374m - Greatford Hall
Togistorou i ani ana caraon	% Overlap with Site Boundary (if any):
LANDSCAPE	70 Cronap marono Douridady (i. arry).
Tree Preservation Order (TPO)	Distance: 430m - 264- Langtoft Deer Park Road
( )	No. of TPO's within Site Boundary (if any): 0
	7 77
Flood Zone 2	Distance: 347
	% Overlap with Site Boundary (if any):
Flood Zone 3	Distance: 347
	% Overlap with Site Boundary (if any):
LAND, SOIL, AND WATER RESOURCES	
Agricultural Land Classification – Grade I	% Overlap with Site Boundary (if any): No Overlap with Grade 1 Agricultural Land
Agricultural Land Classification – Grade II	% Overlap with Site Boundary (if any): 100% - Overlap with Grade 2 Agricultural Land
Agricultural Land Classification – Grade III	% Overlap with Site Boundary (if any): No Overlap with Grade 3 Agricultural Land
Mineral Safeguarding Area	% Overlap with Site Boundary (if any): Sand and Gravel Minerals Safeguarding Area (88% Overlap)
Mineral Consultation Area	% Overlap with Site Boundary (if any):
River	Distance: 964m
ICIVE	% Overlap with Site Boundary (if any):
Source Protection Zone	% Overlap with Site Boundary (if any): No overlap with Source Protection Zones
Source Frotection Zone	78 Overlap with site boundary (if any). No overlap with source indication zones
COMMUNITY WELLBEING	
Employment Site	Distance: 1369m - SKLP281
	% Overlap with Site Boundary (if any):
Primary Service - Shop	Distance: 504m
	No. of Shops within Site Boundary (if any): 0
Primary Service – Primary School	Distance: 484m
	No. of Primary Schools within Site Boundary (if any): 0
Primary Service – Secondary School/College	Distance: 3786m
	No. of Secondary Schools/Colleges within Site Boundary (if any): 0
Primary Service – Surgery	Distance: 2114m
	No. of Surgeries within Site Boundary (if any): 0
Town Centre	Distance: 2631m - Deepings Town Centre
	% Overlap with Site Boundary (if any):
Open Space	Distance: 351m - Manor Close Recreation Ground
	% Overlap with Site Boundary (if any):
TRANSPORTATION	
Bus Route	Distance: 505m
Bus Stop	Distance: 545m
	No. of Bus Stops within Site Boundary (if any): 0
Train Station	Distance: 10627m
	No. of Train Stations within Site Boundary (if any): 0
Public Right of Way (PROW)	Distance: 169m - RUPP Langtoft

Notes:

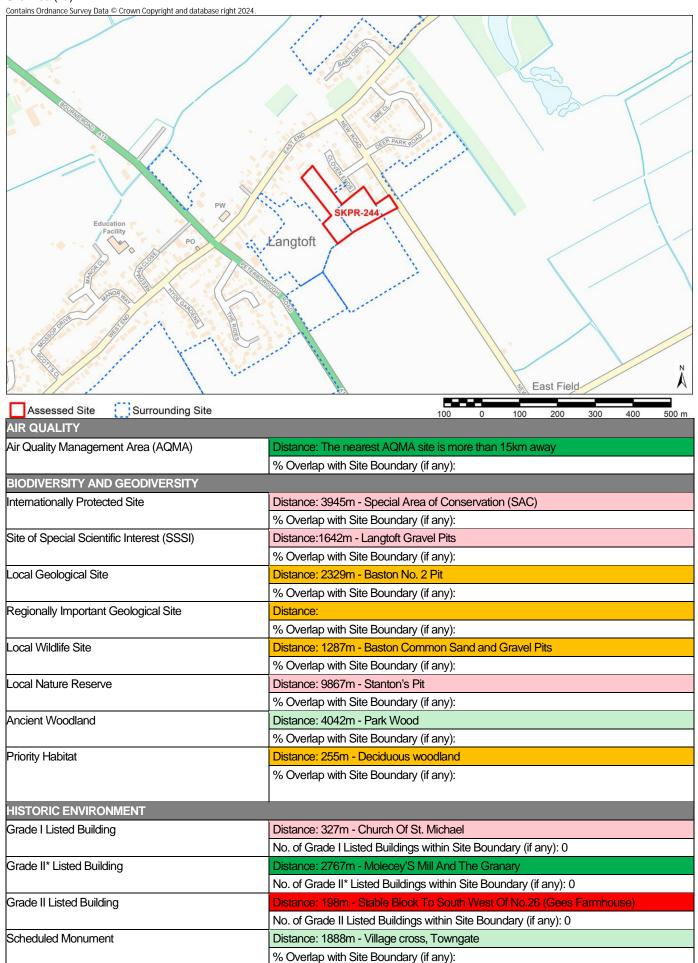
\* Distances from sites to constraints have been calculated from a single point at the centre of each site boundary

\*\* % Overlaps and Point Counts have been generated using the full extent of the site boundary of each site

<sup>\*\*\*</sup> In cases where % Overlap is 0 this means the constraint is **adjacent** to the site. Sites with no overlaps will be left blank

Site Name Land at New Road and Cloven Ends

Site Area (ha) 1.8



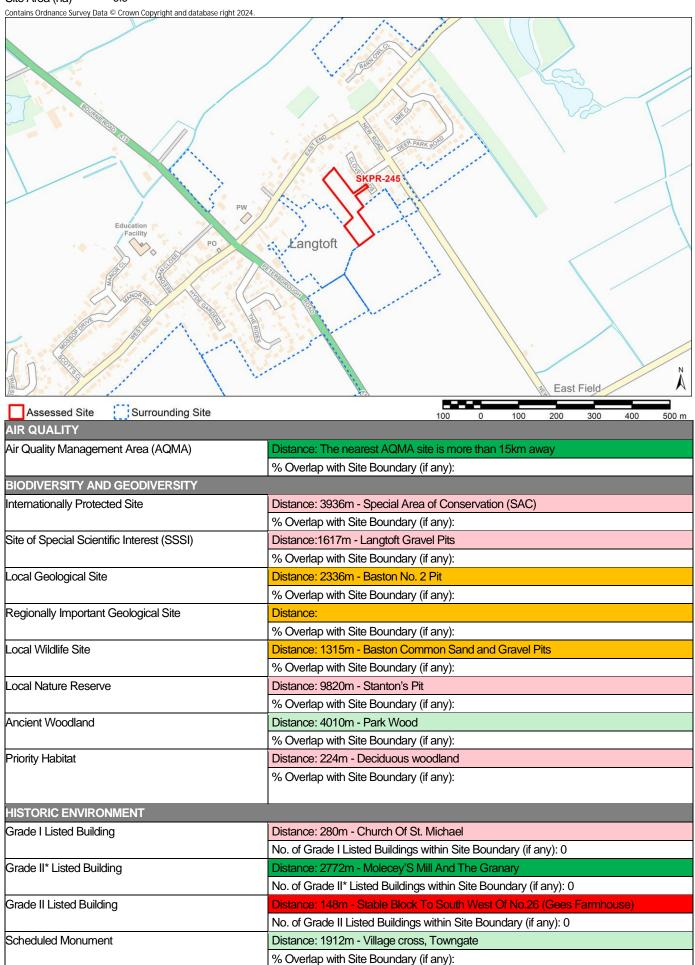
Conservation Area	Distance: 111m - Langtoft Conservation Area
	% Overlap with Site Boundary (if any): 0
Registered Park and Garden	Distance: 4056m - Greatford Hall
	% Overlap with Site Boundary (if any):
LANDSCAPE	
Tree Preservation Order (TPO)	Distance: 166m - 39-Langtoft (Deer Park Estate)
	No. of TPO's within Site Boundary (if any): 0
Flood Zone 2	Distance: 572
	% Overlap with Site Boundary (if any):
Flood Zone 3	Distance: 572
	% Overlap with Site Boundary (if any):
LAND, SOIL, AND WATER RESOURCES	
Agricultural Land Classification – Grade I	% Overlap with Site Boundary (if any): No Overlap with Grade 1 Agricultural Land
Agricultural Land Classification – Grade II	% Overlap with Site Boundary (if any): 100% - Overlap with Grade 2 Agricultural Land
Agricultural Land Classification – Grade III	% Overlap with Site Boundary (if any): No Overlap with Grade 3 Agricultural Land
Mineral Safeguarding Area	% Overlap with Site Boundary (if any): Sand and Gravel Minerals Safeguarding Area (100% Overlap)
Mineral Consultation Area	% Overlap with Site Boundary (if any):
River	Distance: 1665m
	% Overlap with Site Boundary (if any):
Source Protection Zone	% Overlap with Site Boundary (if any): No overlap with Source Protection Zones
COMMUNITY WELLBEING	
Employment Site	Distance: 1490m - SKLP281
	% Overlap with Site Boundary (if any):
Primary Service - Shop	Distance: 411m
	No. of Shops within Site Boundary (if any): 0
Primary Service – Primary School	Distance: 616m
	No. of Primary Schools within Site Boundary (if any): 0
Primary Service – Secondary School/College	Distance: 3721m
	No. of Secondary Schools/Colleges within Site Boundary (if any): 0
Primary Service – Surgery	Distance: 2106m
	No. of Surgeries within Site Boundary (if any): 0
Town Centre	Distance: 2836m - Deepings Town Centre
	% Overlap with Site Boundary (if any):
Open Space	Distance: 228m - New Cemetary
	% Overlap with Site Boundary (if any):
TRANSPORTATION	
Bus Route	Distance: 289m
Bus Stop	Distance: 243m
	No. of Bus Stops within Site Boundary (if any): 0
Train Station	Distance: 11407m
	No. of Train Stations within Site Boundary (if any): 0
Public Right of Way (PROW)	Distance: 10m - Fp from Cemetery Easterly TF 11 SW

Notes:

\* Distances from sites to constraints have been calculated from a single point at the centre of each site boundary \*\* % Overlaps and Point Counts have been generated using the full extent of the site boundary of each site

<sup>\*\*\*</sup> In cases where % Overlap is 0 this means the constraint is **adjacent** to the site. Sites with no overlaps will be left blank

Site Name Land at Cloven Ends, Langtoft



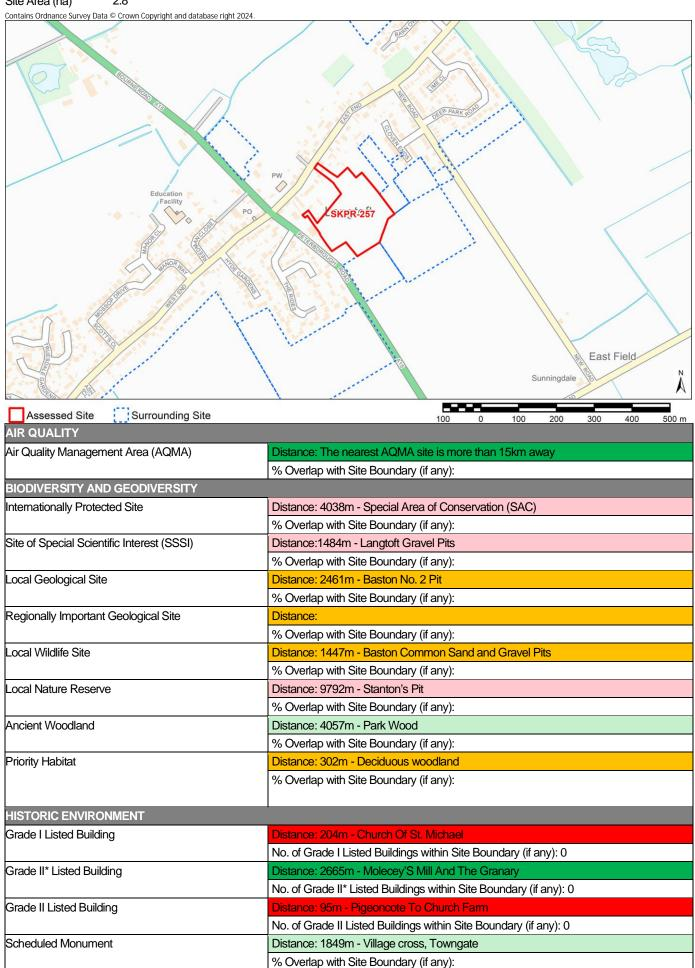
Registered Park and Garden	% Overlap with Site Boundary (if any):
LANDSCAPE	The state of the s
Tree Preservation Order (TPO)	Distance: 202m - 39-Langtoft (Deer Park Estate)
, ,	No. of TPO's within Site Boundary (if any): 0
Flood Zone 2	Distance: 584
	% Overlap with Site Boundary (if any):
Flood Zone 3	Distance: 584
	% Overlap with Site Boundary (if any):
LAND, SOIL, AND WATER RESOURCES	
Agricultural Land Classification – Grade I	% Overlap with Site Boundary (if any): No Overlap with Grade 1 Agricultural Land
Agricultural Land Classification – Grade II	% Overlap with Site Boundary (if any): 100% - Overlap with Grade 2 Agricultural Land
Agricultural Land Classification – Grade III	% Overlap with Site Boundary (if any): No Overlap with Grade 3 Agricultural Land
Mineral Safeguarding Area	% Overlap with Site Boundary (if any): Sand and Gravel Minerals Safeguarding Area (100% Overlap)
Mineral Consultation Area	% Overlap with Site Boundary (if any):
River	Distance: 1656m
	% Overlap with Site Boundary (if any):
Source Protection Zone	% Overlap with Site Boundary (if any): No overlap with Source Protection Zones
COMMUNITY WELLBEING	
	Distance: 1517m - SKLP281
COMMUNITY WELLBEING Employment Site	Distance: 1517m - SKLP281 % Overlap with Site Boundary (if any):
COMMUNITY WELLBEING	Distance: 1517m - SKLP281 % Overlap with Site Boundary (if any): Distance: 367m
COMMUNITY WELLBEING Employment Site  Primary Service - Shop	Distance: 1517m - SKLP281 % Overlap with Site Boundary (if any): Distance: 367m No. of Shops within Site Boundary (if any): 0
COMMUNITY WELLBEING Employment Site	Distance: 1517m - SKLP281 % Overlap with Site Boundary (if any): Distance: 367m No. of Shops within Site Boundary (if any): 0 Distance: 570m
COMMUNITY WELLBEING Employment Site  Primary Service - Shop  Primary Service - Primary School	Distance: 1517m - SKLP281 % Overlap with Site Boundary (if any): Distance: 367m No. of Shops within Site Boundary (if any): 0 Distance: 570m No. of Primary Schools within Site Boundary (if any): 0
COMMUNITY WELLBEING Employment Site  Primary Service - Shop	Distance: 1517m - SKLP281 % Overlap with Site Boundary (if any): Distance: 367m No. of Shops within Site Boundary (if any): 0 Distance: 570m No. of Primary Schools within Site Boundary (if any): 0 Distance: 3761m
COMMUNITY WELLBEING Employment Site  Primary Service - Shop  Primary Service - Primary School  Primary Service - Secondary School/College	Distance: 1517m - SKLP281 % Overlap with Site Boundary (if any): Distance: 367m No. of Shops within Site Boundary (if any): 0 Distance: 570m No. of Primary Schools within Site Boundary (if any): 0 Distance: 3761m No. of Secondary Schools/Colleges within Site Boundary (if any): 0
COMMUNITY WELLBEING Employment Site  Primary Service - Shop  Primary Service - Primary School	Distance: 1517m - SKLP281 % Overlap with Site Boundary (if any): Distance: 367m No. of Shops within Site Boundary (if any): 0 Distance: 570m No. of Primary Schools within Site Boundary (if any): 0 Distance: 3761m No. of Secondary Schools/Colleges within Site Boundary (if any): 0 Distance: 2142m
COMMUNITY WELLBEING Employment Site  Primary Service - Shop  Primary Service - Primary School  Primary Service - Secondary School/College  Primary Service - Surgery	Distance: 1517m - SKLP281 % Overlap with Site Boundary (if any): Distance: 367m No. of Shops within Site Boundary (if any): 0 Distance: 570m No. of Primary Schools within Site Boundary (if any): 0 Distance: 3761m No. of Secondary Schools/Colleges within Site Boundary (if any): 0 Distance: 2142m No. of Surgeries within Site Boundary (if any): 0
COMMUNITY WELLBEING Employment Site  Primary Service - Shop  Primary Service - Primary School  Primary Service - Secondary School/College	Distance: 1517m - SKLP281 % Overlap with Site Boundary (if any): Distance: 367m No. of Shops within Site Boundary (if any): 0 Distance: 570m No. of Primary Schools within Site Boundary (if any): 0 Distance: 3761m No. of Secondary Schools/Colleges within Site Boundary (if any): 0 Distance: 2142m No. of Surgeries within Site Boundary (if any): 0 Distance: 2864m - Deepings Town Centre
COMMUNITY WELLBEING Employment Site  Primary Service - Shop  Primary Service - Primary School  Primary Service - Secondary School/College  Primary Service - Surgery  Town Centre	Distance: 1517m - SKLP281 % Overlap with Site Boundary (if any): Distance: 367m No. of Shops within Site Boundary (if any): 0 Distance: 570m No. of Primary Schools within Site Boundary (if any): 0 Distance: 3761m No. of Secondary Schools/Colleges within Site Boundary (if any): 0 Distance: 2142m No. of Surgeries within Site Boundary (if any): 0 Distance: 2864m - Deepings Town Centre % Overlap with Site Boundary (if any):
COMMUNITY WELLBEING Employment Site  Primary Service - Shop  Primary Service - Primary School  Primary Service - Secondary School/College  Primary Service - Surgery	Distance: 1517m - SKLP281 % Overlap with Site Boundary (if any): Distance: 367m No. of Shops within Site Boundary (if any): 0 Distance: 570m No. of Primary Schools within Site Boundary (if any): 0 Distance: 3761m No. of Secondary Schools/Colleges within Site Boundary (if any): 0 Distance: 2142m No. of Surgeries within Site Boundary (if any): 0 Distance: 2864m - Deepings Town Centre % Overlap with Site Boundary (if any): Distance: 206m - New Cemetary
COMMUNITY WELLBEING Employment Site  Primary Service - Shop  Primary Service - Primary School  Primary Service - Secondary School/College  Primary Service - Surgery  Town Centre  Open Space	Distance: 1517m - SKLP281 % Overlap with Site Boundary (if any): Distance: 367m No. of Shops within Site Boundary (if any): 0 Distance: 570m No. of Primary Schools within Site Boundary (if any): 0 Distance: 3761m No. of Secondary Schools/Colleges within Site Boundary (if any): 0 Distance: 2142m No. of Surgeries within Site Boundary (if any): 0 Distance: 2864m - Deepings Town Centre % Overlap with Site Boundary (if any):
COMMUNITY WELLBEING Employment Site  Primary Service - Shop  Primary Service - Primary School  Primary Service - Secondary School/College  Primary Service - Surgery  Town Centre  Open Space  TRANSPORTATION	Distance: 1517m - SKLP281 % Overlap with Site Boundary (if any):  Distance: 367m No. of Shops within Site Boundary (if any): 0  Distance: 570m No. of Primary Schools within Site Boundary (if any): 0  Distance: 3761m No. of Secondary Schools/Colleges within Site Boundary (if any): 0  Distance: 2142m No. of Surgeries within Site Boundary (if any): 0  Distance: 2864m - Deepings Town Centre % Overlap with Site Boundary (if any):  Distance: 206m - New Cemetary % Overlap with Site Boundary (if any):
COMMUNITY WELLBEING  Employment Site  Primary Service - Shop  Primary Service - Primary School  Primary Service - Secondary School/College  Primary Service - Surgery  Town Centre  Open Space  TRANSPORTATION  Bus Route	Distance: 1517m - SKLP281 % Overlap with Site Boundary (if any): Distance: 367m No. of Shops within Site Boundary (if any): 0 Distance: 570m No. of Primary Schools within Site Boundary (if any): 0 Distance: 3761m No. of Secondary Schools/Colleges within Site Boundary (if any): 0 Distance: 2142m No. of Surgeries within Site Boundary (if any): 0 Distance: 2864m - Deepings Town Centre % Overlap with Site Boundary (if any): Distance: 206m - New Cemetary % Overlap with Site Boundary (if any):
COMMUNITY WELLBEING Employment Site  Primary Service - Shop  Primary Service - Primary School  Primary Service - Secondary School/College  Primary Service - Surgery  Town Centre  Open Space  TRANSPORTATION	Distance: 1517m - SKLP281 % Overlap with Site Boundary (if any): Distance: 367m No. of Shops within Site Boundary (if any): 0 Distance: 570m No. of Primary Schools within Site Boundary (if any): 0 Distance: 3761m No. of Secondary Schools/Colleges within Site Boundary (if any): 0 Distance: 2142m No. of Surgeries within Site Boundary (if any): 0 Distance: 2864m - Deepings Town Centre % Overlap with Site Boundary (if any): Distance: 206m - New Cemetary % Overlap with Site Boundary (if any):
COMMUNITY WELLBEING Employment Site  Primary Service - Shop  Primary Service - Primary School  Primary Service - Secondary School/College  Primary Service - Surgery  Town Centre  Open Space  TRANSPORTATION  Bus Route  Bus Stop	Distance: 1517m - SKLP281 % Overlap with Site Boundary (if any): Distance: 367m No. of Shops within Site Boundary (if any): 0 Distance: 570m No. of Primary Schools within Site Boundary (if any): 0 Distance: 3761m No. of Secondary Schools/Colleges within Site Boundary (if any): 0 Distance: 2142m No. of Surgeries within Site Boundary (if any): 0 Distance: 2864m - Deepings Town Centre % Overlap with Site Boundary (if any): Distance: 206m - New Cemetary % Overlap with Site Boundary (if any):  Distance: 262m Distance: 195m No. of Bus Stops within Site Boundary (if any): 0
COMMUNITY WELLBEING  Employment Site  Primary Service - Shop  Primary Service - Primary School  Primary Service - Secondary School/College  Primary Service - Surgery  Town Centre  Open Space  TRANSPORTATION  Bus Route	Distance: 1517m - SKLP281 % Overlap with Site Boundary (if any): Distance: 367m No. of Shops within Site Boundary (if any): 0 Distance: 570m No. of Primary Schools within Site Boundary (if any): 0 Distance: 3761m No. of Secondary Schools/Colleges within Site Boundary (if any): 0 Distance: 2142m No. of Surgeries within Site Boundary (if any): 0 Distance: 2864m - Deepings Town Centre % Overlap with Site Boundary (if any): Distance: 206m - New Cemetary % Overlap with Site Boundary (if any):

Notes:

\* Distances from sites to constraints have been calculated from a single point at the centre of each site boundary \*\* % Overlaps and Point Counts have been generated using the full extent of the site boundary of each site

<sup>\*\*\*</sup> In cases where % Overlap is 0 this means the constraint is **adjacent** to the site. Sites with no overlaps will be left blank

Site Name Land at Gee's Farm, Langtoft



Conservation Area	Distance: 58m - Langtoft Conservation Area
	% Overlap with Site Boundary (if any): 5
Registered Park and Garden	Distance: 3905m - Greatford Hall
	% Overlap with Site Boundary (if any):
LANDSCAPE	7 77
Tree Preservation Order (TPO)	Distance: 206m - 264- Langtoft Deer Park Road
	No. of TPO's within Site Boundary (if any): 0
Flood Zone 2	Distance: 715
	% Overlap with Site Boundary (if any):
Flood Zone 3	Distance: 715
	% Overlap with Site Boundary (if any):
LAND, SOIL, AND WATER RESOURCES	
Agricultural Land Classification – Grade I	% Overlap with Site Boundary (if any): No Overlap with Grade 1 Agricultural Land
Agricultural Land Classification – Grade II	% Overlap with Site Boundary (if any): 100% - Overlap with Grade 2 Agricultural Land
Agricultural Land Classification – Grade III	% Overlap with Site Boundary (if any): No Overlap with Grade 3 Agricultural Land
Mineral Safeguarding Area	% Overlap with Site Boundary (if any): Sand and Gravel Minerals Safeguarding Area (100% Overlap)
Mineral Consultation Area	% Overlap with Site Boundary (if any):
River	Distance: 1532m
	% Overlap with Site Boundary (if any):
Source Protection Zone	% Overlap with Site Boundary (if any): No overlap with Source Protection Zones
COMMUNITY WELLBEING	
Employment Site	Distance: 1462m - SKLP281
	% Overlap with Site Boundary (if any):
Primary Service - Shop	Distance: 262m
	No. of Shops within Site Boundary (if any): 0
Primary Service – Primary School	Distance: 473m
	No. of Primary Schools within Site Boundary (if any): 0
Primary Service – Secondary School/College	Distance: 3752m
	No. of Secondary Schools/Colleges within Site Boundary (if any): 0
Primary Service – Surgery	Distance: 2115m
	No. of Surgeries within Site Boundary (if any): 0
Town Centre	Distance: 2810m - Deepings Town Centre
	% Overlap with Site Boundary (if any):
Open Space	Distance: 77m - New Cemetary
	% Overlap with Site Boundary (if any): 0
TRANSPORTATION	
Bus Route	Distance: 129m
Bus Stop	Distance: 160m
	No. of Bus Stops within Site Boundary (if any): 0
Train Station	Distance: 11244m
	1
	No. of Train Stations within Site Boundary (if any): 0

Notes:

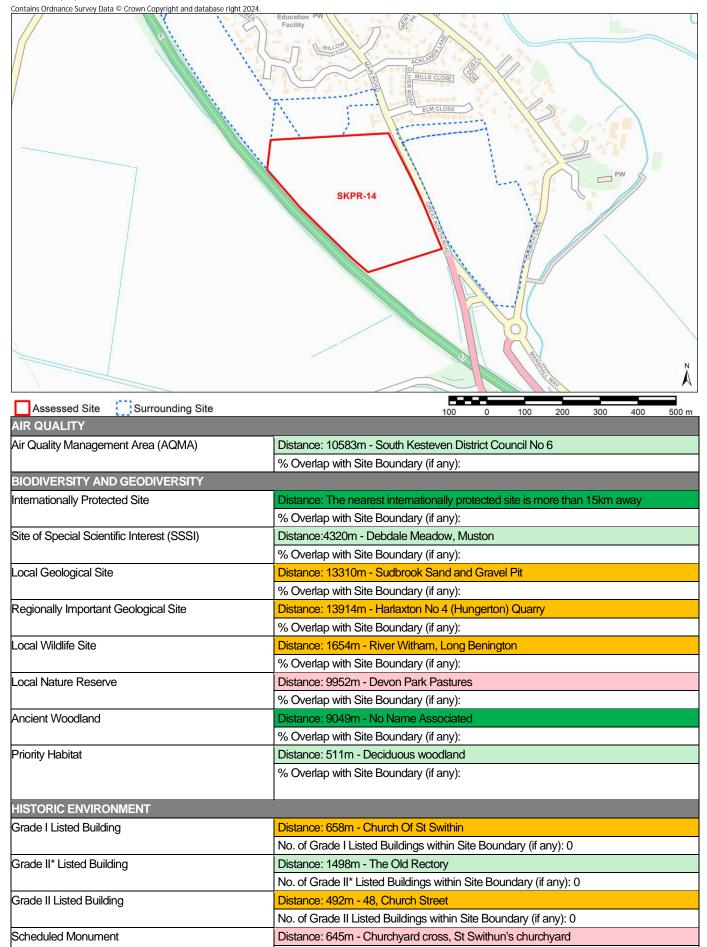
\* Distances from sites to constraints have been calculated from a single point at the centre of each site boundary

\*\* % Overlaps and Point Counts have been generated using the full extent of the site boundary of each site

<sup>\*\*\*</sup> In cases where % Overlap is 0 this means the constraint is **adjacent** to the site. Sites with no overlaps will be left blank

Site Name Warren Field, Main Road

Site Area (ha) 10.55



% Overlap with Site Boundary (if any):

Conservation Area	Distance: 1223m - Westborough Conservation Area
	% Overlap with Site Boundary (if any):
Registered Park and Garden	Distance: 5536m - Marston Hall
	% Overlap with Site Boundary (if any):
LANDSCAPE	, o o comp man one o o man, (i. o. y).
Tree Preservation Order (TPO)	Distance: 351m - 79-Long Bennington (Elm Close)
	No. of TPO's within Site Boundary (if any): 0
	7 77
Flood Zone 2	Distance: 218
	% Overlap with Site Boundary (if any):
Flood Zone 3	Distance: 266
	% Overlap with Site Boundary (if any):
LAND, SOIL, AND WATER RESOURCES	
Agricultural Land Classification – Grade I	% Overlap with Site Boundary (if any): No Overlap with Grade 1 Agricultural Land
Agricultural Land Classification – Grade II	% Overlap with Site Boundary (if any): No Overlap with Grade 2 Agricultural Land
Agricultural Land Classification – Grade III	% Overlap with Site Boundary (if any): 100% - Overlap with Grade 3 Agricultural Land
Mineral Safeguarding Area	% Overlap with Site Boundary (if any):
Mineral Consultation Area	% Overlap with Site Boundary (if any):
River	Distance: 578m
	% Overlap with Site Boundary (if any):
Source Protection Zone	% Overlap with Site Boundary (if any): No overlap with Source Protection Zones
COMMUNITY WELLBEING	
Employment Site	Distance: 2098m - Roseland
Employment one	Distance. 2000m - Nosciand
Employment one	% Overlap with Site Boundary (if any):
Primary Service - Shop	
	% Overlap with Site Boundary (if any):
	% Overlap with Site Boundary (if any):  Distance: 975m
Primary Service - Shop	% Overlap with Site Boundary (if any):  Distance: 975m  No. of Shops within Site Boundary (if any): 0
Primary Service - Shop	% Overlap with Site Boundary (if any):  Distance: 975m  No. of Shops within Site Boundary (if any): 0  Distance: 567m
Primary Service - Shop Primary Service – Primary School	% Overlap with Site Boundary (if any):  Distance: 975m  No. of Shops within Site Boundary (if any): 0  Distance: 567m  No. of Primary Schools within Site Boundary (if any): 0
Primary Service - Shop Primary Service – Primary School	% Overlap with Site Boundary (if any):  Distance: 975m  No. of Shops within Site Boundary (if any): 0  Distance: 567m  No. of Primary Schools within Site Boundary (if any): 0  Distance: 10214m
Primary Service - Shop  Primary Service - Primary School  Primary Service - Secondary School/College	% Overlap with Site Boundary (if any):  Distance: 975m  No. of Shops within Site Boundary (if any): 0  Distance: 567m  No. of Primary Schools within Site Boundary (if any): 0  Distance: 10214m  No. of Secondary Schools/Colleges within Site Boundary (if any): 0
Primary Service - Shop  Primary Service - Primary School  Primary Service - Secondary School/College	% Overlap with Site Boundary (if any):  Distance: 975m  No. of Shops within Site Boundary (if any): 0  Distance: 567m  No. of Primary Schools within Site Boundary (if any): 0  Distance: 10214m  No. of Secondary Schools/Colleges within Site Boundary (if any): 0  Distance: 1464m
Primary Service - Shop  Primary Service - Primary School  Primary Service - Secondary School/College  Primary Service - Surgery	% Overlap with Site Boundary (if any):  Distance: 975m  No. of Shops within Site Boundary (if any): 0  Distance: 567m  No. of Primary Schools within Site Boundary (if any): 0  Distance: 10214m  No. of Secondary Schools/Colleges within Site Boundary (if any): 0  Distance: 1464m  No. of Surgeries within Site Boundary (if any): 0
Primary Service - Shop  Primary Service - Primary School  Primary Service - Secondary School/College  Primary Service - Surgery	% Overlap with Site Boundary (if any):  Distance: 975m  No. of Shops within Site Boundary (if any): 0  Distance: 567m  No. of Primary Schools within Site Boundary (if any): 0  Distance: 10214m  No. of Secondary Schools/Colleges within Site Boundary (if any): 0  Distance: 1464m  No. of Surgeries within Site Boundary (if any): 0  Distance: 10646m - Grantham Town Centre
Primary Service - Shop  Primary Service - Primary School  Primary Service - Secondary School/College  Primary Service - Surgery  Town Centre  Open Space	% Overlap with Site Boundary (if any):  Distance: 975m  No. of Shops within Site Boundary (if any): 0  Distance: 567m  No. of Primary Schools within Site Boundary (if any): 0  Distance: 10214m  No. of Secondary Schools/Colleges within Site Boundary (if any): 0  Distance: 1464m  No. of Surgeries within Site Boundary (if any): 0  Distance: 10646m - Grantham Town Centre  % Overlap with Site Boundary (if any):
Primary Service - Shop  Primary Service - Primary School  Primary Service - Secondary School/College  Primary Service - Surgery  Town Centre	% Overlap with Site Boundary (if any):  Distance: 975m  No. of Shops within Site Boundary (if any): 0  Distance: 567m  No. of Primary Schools within Site Boundary (if any): 0  Distance: 10214m  No. of Secondary Schools/Colleges within Site Boundary (if any): 0  Distance: 1464m  No. of Surgeries within Site Boundary (if any): 0  Distance: 10646m - Grantham Town Centre  % Overlap with Site Boundary (if any):  Distance: 354m - Off Fieldgate Street
Primary Service - Shop  Primary Service - Primary School  Primary Service - Secondary School/College  Primary Service - Surgery  Town Centre  Open Space	% Overlap with Site Boundary (if any):  Distance: 975m  No. of Shops within Site Boundary (if any): 0  Distance: 567m  No. of Primary Schools within Site Boundary (if any): 0  Distance: 10214m  No. of Secondary Schools/Colleges within Site Boundary (if any): 0  Distance: 1464m  No. of Surgeries within Site Boundary (if any): 0  Distance: 10646m - Grantham Town Centre  % Overlap with Site Boundary (if any):  Distance: 354m - Off Fieldgate Street
Primary Service - Shop  Primary Service - Primary School  Primary Service - Secondary School/College  Primary Service - Surgery  Town Centre  Open Space  TRANSPORTATION	% Overlap with Site Boundary (if any):  Distance: 975m  No. of Shops within Site Boundary (if any): 0  Distance: 567m  No. of Primary Schools within Site Boundary (if any): 0  Distance: 10214m  No. of Secondary Schools/Colleges within Site Boundary (if any): 0  Distance: 1464m  No. of Surgeries within Site Boundary (if any): 0  Distance: 10646m - Grantham Town Centre  % Overlap with Site Boundary (if any):  Distance: 354m - Off Fieldgate Street  % Overlap with Site Boundary (if any):  Distance: 165m  Distance: 484m
Primary Service - Shop  Primary Service - Primary School  Primary Service - Secondary School/College  Primary Service - Surgery  Town Centre  Open Space  TRANSPORTATION  Bus Route  Bus Stop	% Overlap with Site Boundary (if any):  Distance: 975m  No. of Shops within Site Boundary (if any): 0  Distance: 567m  No. of Primary Schools within Site Boundary (if any): 0  Distance: 10214m  No. of Secondary Schools/Colleges within Site Boundary (if any): 0  Distance: 1464m  No. of Surgeries within Site Boundary (if any): 0  Distance: 10646m - Grantham Town Centre  % Overlap with Site Boundary (if any):  Distance: 354m - Off Fieldgate Street  % Overlap with Site Boundary (if any):  Distance: 165m  Distance: 484m  No. of Bus Stops within Site Boundary (if any): 0
Primary Service - Shop  Primary Service - Primary School  Primary Service - Secondary School/College  Primary Service - Surgery  Town Centre  Open Space  TRANSPORTATION  Bus Route	% Overlap with Site Boundary (if any):  Distance: 975m  No. of Shops within Site Boundary (if any): 0  Distance: 567m  No. of Primary Schools within Site Boundary (if any): 0  Distance: 10214m  No. of Secondary Schools/Colleges within Site Boundary (if any): 0  Distance: 1464m  No. of Surgeries within Site Boundary (if any): 0  Distance: 10646m - Grantham Town Centre  % Overlap with Site Boundary (if any):  Distance: 354m - Off Fieldgate Street  % Overlap with Site Boundary (if any):  Distance: 165m  Distance: 484m
Primary Service - Shop  Primary Service - Primary School  Primary Service - Secondary School/College  Primary Service - Surgery  Town Centre  Open Space  TRANSPORTATION  Bus Route  Bus Stop	% Overlap with Site Boundary (if any):  Distance: 975m  No. of Shops within Site Boundary (if any): 0  Distance: 567m  No. of Primary Schools within Site Boundary (if any): 0  Distance: 10214m  No. of Secondary Schools/Colleges within Site Boundary (if any): 0  Distance: 1464m  No. of Surgeries within Site Boundary (if any): 0  Distance: 10646m - Grantham Town Centre  % Overlap with Site Boundary (if any):  Distance: 354m - Off Fieldgate Street  % Overlap with Site Boundary (if any):  Distance: 165m  Distance: 484m  No. of Bus Stops within Site Boundary (if any): 0

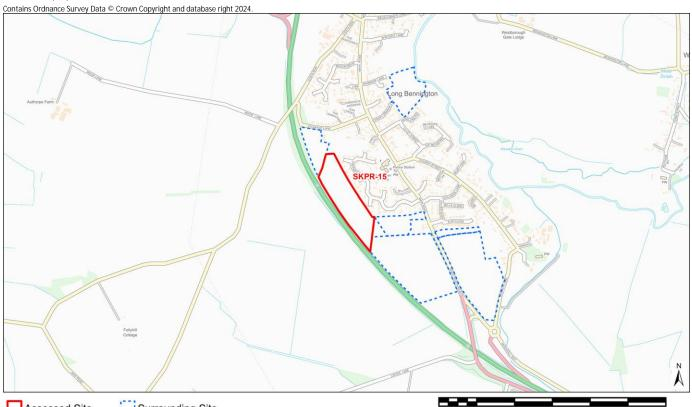
Notes:

\* Distances from sites to constraints have been calculated from a single point at the centre of each site boundary

\*\* % Overlaps and Point Counts have been generated using the full extent of the site boundary of each site

\*\*\* In cases where % Overlap is 0 this means the constraint is **adjacent** to the site. Sites with no overlaps will be left blank

Site Name Land Between Pastures and A1



The state of the s	A
Assessed Site Surrounding Site	200 0 200 400 600 800 1,000 m
AIR QUALITY	
Air Quality Management Area (AQMA)	Distance: 11080m - South Kesteven District Council No 6
	% Overlap with Site Boundary (if any):
BIODIVERSITY AND GEODIVERSITY	
Internationally Protected Site	Distance: The nearest internationally protected site is more than 15km away
	% Overlap with Site Boundary (if any):
Site of Special Scientific Interest (SSSI)	Distance:4658m - Debdale Meadow, Muston
	% Overlap with Site Boundary (if any):
Local Geological Site	Distance: 13663m - Sudbrook Sand and Gravel Pit
	% Overlap with Site Boundary (if any):
Regionally Important Geological Site	Distance: 14369m - Harlaxton No 4 (Hungerton) Quarry
	% Overlap with Site Boundary (if any):
Local Wildlife Site	Distance: 1357m - River Witham, Long Benington
	% Overlap with Site Boundary (if any):
Local Nature Reserve	Distance: 9476m - Devon Park Pastures
	% Overlap with Site Boundary (if any):
Ancient Woodland	Distance: 9435m - No Name Associated
	% Overlap with Site Boundary (if any):
Priority Habitat	Distance: 165m - Deciduous woodland
	% Overlap with Site Boundary (if any):
HISTORIC ENVIRONMENT	
Grade I Listed Building	Distance: 1060m - Church Of St Swithin
	No. of Grade I Listed Buildings within Site Boundary (if any): 0
Grade II* Listed Building	Distance: 1744m - The Old Rectory
	No. of Grade II* Listed Buildings within Site Boundary (if any): 0
Grade II Listed Building	Distance: 363m - Alma Farmhouse
	No. of Grade II Listed Buildings within Site Boundary (if any): 0
Scheduled Monument	Distance: 1054m - Churchyard cross, St Swithun's churchyard
	% Overlap with Site Boundary (if any):

Conservation Area	Distance: 1508m - Westborough Conservation Area
	% Overlap with Site Boundary (if any):
Registered Park and Garden	Distance: 5917m - Marston Hall
	% Overlap with Site Boundary (if any):
LANDSCAPE	
Tree Preservation Order (TPO)	Distance: 381m - TPO-389
, ,	No. of TPO's within Site Boundary (if any): 0
Flood Zone 2	Distance: 646
	% Overlap with Site Boundary (if any):
Flood Zone 3	Distance: 650
	% Overlap with Site Boundary (if any):
LAND, SOIL, AND WATER RESOURCES	
Agricultural Land Classification – Grade I	% Overlap with Site Boundary (if any): No Overlap with Grade 1 Agricultural Land
Agricultural Land Classification – Grade II	% Overlap with Site Boundary (if any): No Overlap with Grade 2 Agricultural Land
Agricultural Land Classification – Grade III	% Overlap with Site Boundary (if any): 100% - Overlap with Grade 3 Agricultural Land
Mineral Safeguarding Area	% Overlap with Site Boundary (if any):
Mineral Consultation Area	% Overlap with Site Boundary (if any):
River	Distance: 648m
	% Overlap with Site Boundary (if any):
Source Protection Zone	% Overlap with Site Boundary (if any): No overlap with Source Protection Zones
COMMUNITY WELLBEING	
Employment Site	Distance: 2289m - Roseland
	% Overlap with Site Boundary (if any):
Primary Service - Shop	Distance: 581m
	No. of Shops within Site Boundary (if any): 0
Primary Service – Primary School	Distance: 299m
	No. of Primary Schools within Site Boundary (if any): 0
Primary Service – Secondary School/College	Distance: 10711m
	No. of Secondary Schools/Colleges within Site Boundary (if any): 0
Primary Service – Surgery	Distance: 1069m
	No. of Surgeries within Site Boundary (if any): 0
Town Centre	Distance: 11143m - Grantham Town Centre
	% Overlap with Site Boundary (if any):
Open Space	Distance: 181m - Long Bennington CE Primary School
	% Overlap with Site Boundary (if any):
TRANSPORTATION	
Bus Route	Distance: 119m
Bus Stop	Distance: 322m
	No. of Bus Stops within Site Boundary (if any): 0
Train Station	Distance: 5415m
	No. of Train Stations within Site Boundary (if any): 0

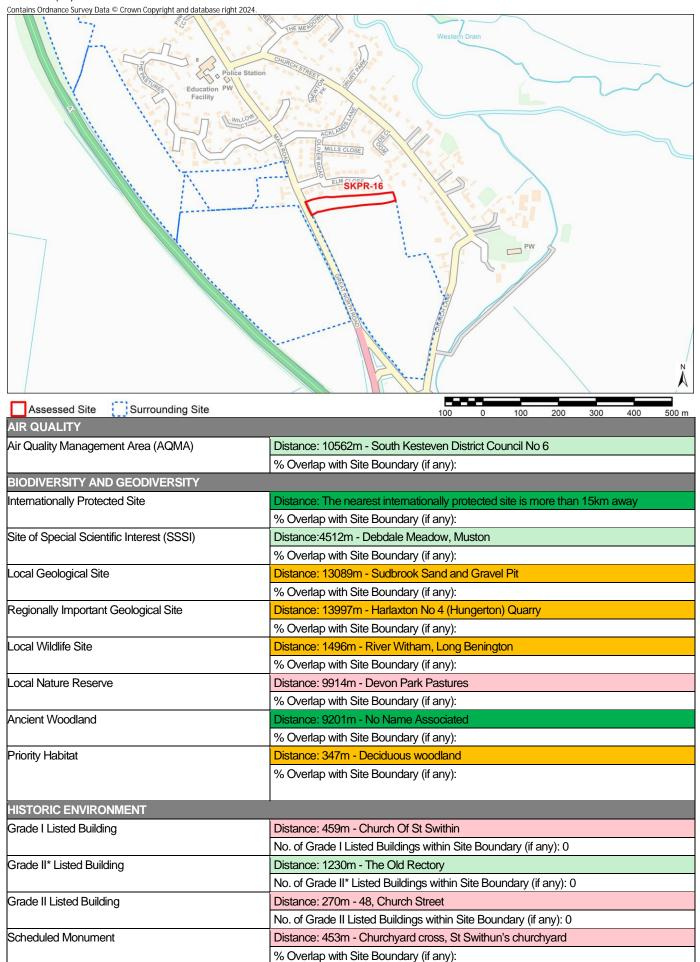
Notes:

\* Distances from sites to constraints have been calculated from a single point at the centre of each site boundary

\*\* % Overlaps and Point Counts have been generated using the full extent of the site boundary of each site

\*\*\* In cases where % Overlap is 0 this means the constraint is **adjacent** to the site. Sites with no overlaps will be left blank

Site Name Long Field, Long Bennington



Conservation Area	Distance: 964m - Westborough Conservation Area
	% Overlap with Site Boundary (if any):
Registered Park and Garden	Distance: 5329m - Marston Hall
	% Overlap with Site Boundary (if any):
LANDSCAPE	
Tree Preservation Order (TPO)	Distance: 79m - 79-Long Bennington (Elm Close)
, ,	No. of TPO's within Site Boundary (if any): 6
Flood Zone 2	Distance: 122
	% Overlap with Site Boundary (if any):
Flood Zone 3	Distance: 232
	% Overlap with Site Boundary (if any):
LAND, SOIL, AND WATER RESOURCES	
Agricultural Land Classification – Grade I	% Overlap with Site Boundary (if any): No Overlap with Grade 1 Agricultural Land
Agricultural Land Classification – Grade II	% Overlap with Site Boundary (if any): No Overlap with Grade 2 Agricultural Land
Agricultural Land Classification – Grade III	% Overlap with Site Boundary (if any): 100% - Overlap with Grade 3 Agricultural Land
Mineral Safeguarding Area	% Overlap with Site Boundary (if any):
Mineral Consultation Area	% Overlap with Site Boundary (if any):
River	Distance: 302m
	% Overlap with Site Boundary (if any):
Source Protection Zone	% Overlap with Site Boundary (if any): No overlap with Source Protection Zones
COMMUNITY WELLBEING	
Employment Site	Distance: 2352m - Roseland
	% Overlap with Site Boundary (if any):
Primary Service - Shop	Distance: 918m
	No. of Shops within Site Boundary (if any): 0
Primary Service – Primary School	Distance: 519m
	No. of Primary Schools within Site Boundary (if any): 0
Primary Service – Secondary School/College	Distance: 10171m
	No. of Secondary Schools/Colleges within Site Boundary (if any): 0
Primary Service – Surgery	Distance: 1377m
	No. of Surgeries within Site Boundary (if any): 0
Town Centre	Distance: 10626m - Grantham Town Centre
	% Overlap with Site Boundary (if any):
Open Space	Distance: 78m - Off Fieldgate Street
	% Overlap with Site Boundary (if any):
TRANSPORTATION	
Bus Route	Distance: 439m
Bus Stop	Distance: 215m
	No. of Bus Stops within Site Boundary (if any): 0
Train Station	Distance: 5538m
	No. of Train Stations within Site Boundary (if any): 0
Public Right of Way (PROW)	Distance: 223m - Long Bennington

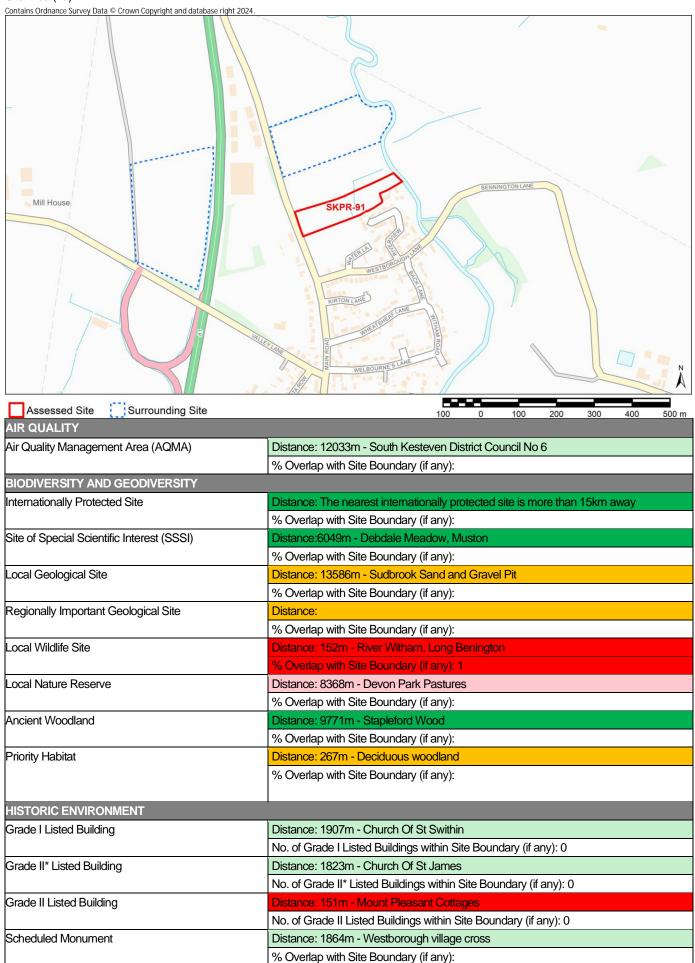
Notes:

\* Distances from sites to constraints have been calculated from a single point at the centre of each site boundary

\*\* % Overlaps and Point Counts have been generated using the full extent of the site boundary of each site

\*\*\* In cases where % Overlap is 0 this means the constraint is **adjacent** to the site. Sites with no overlaps will be left blank

Site Name Land to the east of Main Road, Long Bennington



Conservation Area	Distance: 1672m - Westborough Conservation Area
	% Overlap with Site Boundary (if any):
Registered Park and Garden	Distance: 6070m - Marston Hall
	% Overlap with Site Boundary (if any):
LANDSCAPE	
Tree Preservation Order (TPO)	Distance: 651m - 244- Long Bennington Manor
	No. of TPO's within Site Boundary (if any): 0
Flood Zone 2	Distance: 49
	% Overlap with Site Boundary (if any): 13
Flood Zone 3	Distance: 102
	% Overlap with Site Boundary (if any): 9
LAND, SOIL, AND WATER RESOURCES	
Agricultural Land Classification – Grade I	% Overlap with Site Boundary (if any): No Overlap with Grade 1 Agricultural Land
Agricultural Land Classification – Grade II	% Overlap with Site Boundary (if any): No Overlap with Grade 2 Agricultural Land
Agricultural Land Classification – Grade III	% Overlap with Site Boundary (if any): 100% - Overlap with Grade 3 Agricultural Land
Mineral Safeguarding Area	% Overlap with Site Boundary (if any):
Mineral Consultation Area	% Overlap with Site Boundary (if any):
River	Distance: 137m
	% Overlap with Site Boundary (if any): 4
Source Protection Zone	% Overlap with Site Boundary (if any): No overlap with Source Protection Zones
COMMUNITY WELLBEING	
Employment Site	Distance: 3653m - Roseland
	% Overlap with Site Boundary (if any):
Primary Service - Shop	Distance: 818m
	No. of Shops within Site Boundary (if any): 0
Primary Service – Primary School	Distance: 1189m
	No. of Primary Schools within Site Boundary (if any): 0
Primary Service – Secondary School/College	Distance: 11588m
	No. of Secondary Schools/Colleges within Site Boundary (if any): 0
Primary Service – Surgery	Distance: 364m
	No. of Surgeries within Site Boundary (if any): 0
Town Centre	Distance: 12098m - Grantham Town Centre
	% Overlap with Site Boundary (if any):
Open Space	Distance: 150m - Long Bennington Recreation Ground
	% Overlap with Site Boundary (if any):
TRANSPORTATION	
Bus Route	Distance: 154m
Bus Stop	Distance: 404m
	No. of Bus Stops within Site Boundary (if any): 0
Train Station	Distance: 6750m
Trail Station	
Public Right of Way (PROW)	No. of Train Stations within Site Boundary (if any): 0 Distance: 125m - Long Bennington

Notes:

\* Distances from sites to constraints have been calculated from a single point at the centre of each site boundary

\*\* % Overlaps and Point Counts have been generated using the full extent of the site boundary of each site

\*\*\* In cases where % Overlap is 0 this means the constraint is adjacent to the site. Sites with no overlaps will be left blank

Site Name Land south of Vicarage Lane, Long Bennington

Site Area (ha) 1.85	
Contains Ordnance Survey Data © Crown Copyright and database right 2024.  MOOR LANE	Long Bennington  HARDWICK GARDENS  TORRES  TORRES  TORRES  POLICE Station  Education PW  Facility  Police Station  Education PW  Facility  Facilit
Assessed Site Surrounding Site	100 0 100 200 300 400 500 m
Air Quality Management Area (AQMA)	Distance: 11395m - South Kesteven District Council No 6
	% Overlap with Site Boundary (if any):
BIODIVERSITY AND GEODIVERSITY	
Internationally Protected Site	Distance: The nearest internationally protected site is more than 15km away
	% Overlap with Site Boundary (if any):
Site of Special Scientific Interest (SSSI)	Distance:4940m - Debdale Meadow, Muston
Local Coolegical CV-	% Overlap with Site Boundary (if any):
Local Geological Site	Distance: 13830m - Sudbrook Sand and Gravel Pit
Pagionally Important Coological Site	% Overlap with Site Boundary (if any):
Regionally Important Geological Site	Distance: 14688m - Harlaxton No 4 (Hungerton) Quarry  % Overlap with Site Boundary (if any):
Local Wildlife Site	% Overlap with Site Boundary (if any):  Distance: 1157m - River Witham, Long Benington
Local vyliding Oile	% Overlap with Site Boundary (if any):
Local Nature Reserve	Distance: 9153m - Devon Park Pastures
	% Overlap with Site Boundary (if any):
Ancient Woodland	Distance: 9733m - No Name Associated
	% Overlap with Site Boundary (if any):
Priority Habitat	Distance: 93m - Deciduous woodland
	% Overlap with Site Boundary (if any):
HISTORIC ENVIRONMENT	
Grade I Listed Building	Distance: 1316m - Church Of St Swithin
	No. of Grade I Listed Buildings within Site Boundary (if any): 0
Grade II* Listed Building	Distance: 1887m - The Old Rectory
	No. of Grade II* Listed Buildings within Site Boundary (if any): 0
Grade II Listed Building	Distance: 357m - Peacock Farm Barn
	No. of Grade II Listed Buildings within Site Boundary (if any): 0
Scheduled Monument	Distance: 1313m - Churchyard cross, St Swithun's churchyard
i e	% Overlap with Site Boundary (if any):

Conservation Area	Distance: 1682m - Westborough Conservation Area
	% Overlap with Site Boundary (if any):
Registered Park and Garden	Distance: 6114m - Marston Hall
	% Overlap with Site Boundary (if any):
LANDSCAPE	
Tree Preservation Order (TPO)	Distance: 116m - 137-Long Bennington Parklands (Seneca House)
	No. of TPO's within Site Boundary (if any): 0
Flood Zone 2	Distance: 600
	% Overlap with Site Boundary (if any):
Flood Zone 3	Distance: 603
	% Overlap with Site Boundary (if any):
LAND, SOIL, AND WATER RESOURCES	
Agricultural Land Classification – Grade I	% Overlap with Site Boundary (if any): No Overlap with Grade 1 Agricultural Land
Agricultural Land Classification – Grade II	% Overlap with Site Boundary (if any): No Overlap with Grade 2 Agricultural Land
Agricultural Land Classification – Grade III	% Overlap with Site Boundary (if any): 100% - Overlap with Grade 3 Agricultural Land
Mineral Safeguarding Area	% Overlap with Site Boundary (if any):
Mineral Consultation Area	% Overlap with Site Boundary (if any):
River	Distance: 624m
	% Overlap with Site Boundary (if any):
Source Protection Zone	% Overlap with Site Boundary (if any): No overlap with Source Protection Zones
COMMUNITY WELLBEING	
Employment Site	Distance: 2501m - Roseland
	% Overlap with Site Boundary (if any):
Primary Service - Shop	Distance: 370m
	No. of Shops within Site Boundary (if any): 0
Primary Service – Primary School	Distance: 390m
	No. of Primary Schools within Site Boundary (if any): 0
Primary Service – Secondary School/College	Distance: 11020m
	No. of Secondary Schools/Colleges within Site Boundary (if any): 0
Primary Service – Surgery	Distance: 804m
	No. of Surgeries within Site Boundary (if any): 0
Town Centre	Distance: 11457m - Grantham Town Centre
	% Overlap with Site Boundary (if any):
Open Space	Distance: 348m - Long Bennington CE Primary School
	% Overlap with Site Boundary (if any):
TRANSPORTATION	
Bus Route	Distance: 82m
Bus Stop	Distance: 419m
	No. of Bus Stops within Site Boundary (if any): 0
Train Station	Distance: 5601m
	No. of Train Stations within Site Boundary (if any): 0
Public Right of Way (PROW)	Distance: 32m - Long Bennington

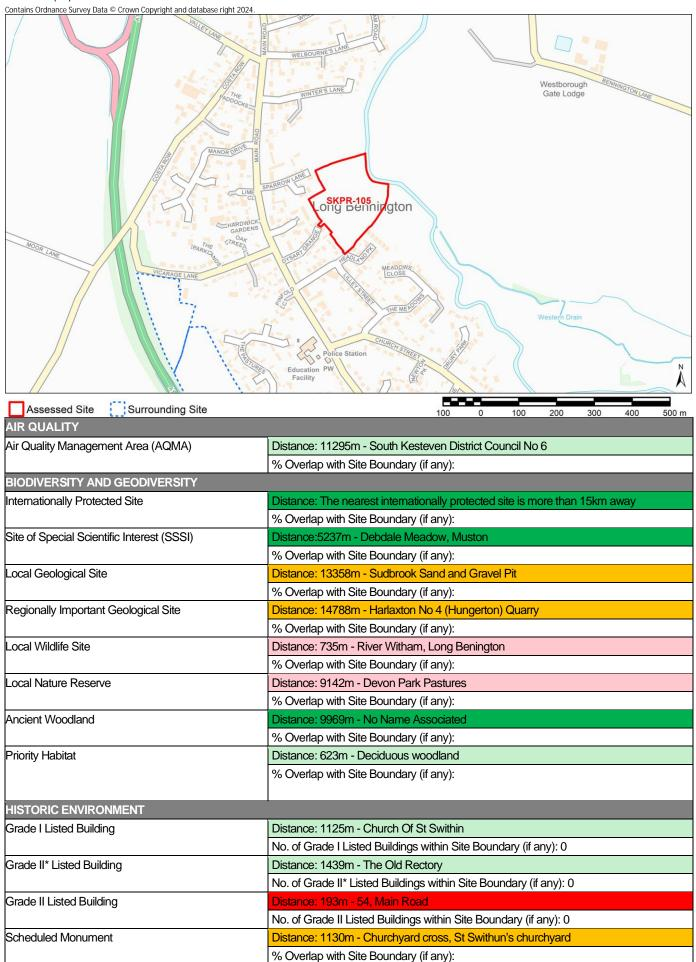
Notes:

\* Distances from sites to constraints have been calculated from a single point at the centre of each site boundary

\*\* % Overlaps and Point Counts have been generated using the full extent of the site boundary of each site

\*\*\* In cases where % Overlap is 0 this means the constraint is **adjacent** to the site. Sites with no overlaps will be left blank

Site Name Land east of Dysart Grange, Long Bennington



Conservation Area	Distance: 1274m - Westborough Conservation Area
	% Overlap with Site Boundary (if any):
Registered Park and Garden	Distance: 5691m - Marston Hall
	% Overlap with Site Boundary (if any):
LANDSCAPE	
Tree Preservation Order (TPO)	Distance: 287m - 71-Long Bennington (Costa Hill)
	No. of TPO's within Site Boundary (if any): 0
Flood Zone 2	Distance: 73
	% Overlap with Site Boundary (if any): 7
Flood Zone 3	Distance: 74
	% Overlap with Site Boundary (if any): 6
LAND, SOIL, AND WATER RESOURCES	
Agricultural Land Classification – Grade I	% Overlap with Site Boundary (if any): No Overlap with Grade 1 Agricultural Land
Agricultural Land Classification – Grade II	% Overlap with Site Boundary (if any): No Overlap with Grade 2 Agricultural Land
Agricultural Land Classification – Grade III	% Overlap with Site Boundary (if any): 100% - Overlap with Grade 3 Agricultural Land
Mineral Safeguarding Area	% Overlap with Site Boundary (if any):
Mineral Consultation Area	% Overlap with Site Boundary (if any):
River	Distance: 60m
	% Overlap with Site Boundary (if any): 8
Source Protection Zone	% Overlap with Site Boundary (if any): No overlap with Source Protection Zones
COMMUNITY WELLBEING	
Employment Site	Distance: 2937m - Roseland
	% Overlap with Site Boundary (if any):
Primary Service - Shop	Distance: 267m
	No. of Shops within Site Boundary (if any): 0
Primary Service – Primary School	Distance: 383m
	No. of Primary Schools within Site Boundary (if any): 0
Primary Service – Secondary School/College	Distance: 10879m
	No. of Secondary Schools/Colleges within Site Boundary (if any): 0
Primary Service – Surgery	Distance: 598m
	No. of Surgeries within Site Boundary (if any): 0
Town Centre	Distance: 11359m - Grantham Town Centre
	% Overlap with Site Boundary (if any):
Open Space	Distance: 217m - Main Street
	% Overlap with Site Boundary (if any):
TRANSPORTATION	
Bus Route	Distance: 359m
Bus Stop	Distance: 243m
	No. of Bus Stops within Site Boundary (if any): 0
Train Station	Distance: 6070m
	No. of Train Stations within Site Boundary (if any): 0
Public Right of Way (PROW)	Distance: 40m - Fp running parallel to Main Road, Long Bennington

Notes:

\* Distances from sites to constraints have been calculated from a single point at the centre of each site boundary

\*\* % Overlaps and Point Counts have been generated using the full extent of the site boundary of each site

\*\*\* In cases where % Overlap is 0 this means the constraint is adjacent to the site. Sites with no overlaps will be left blank

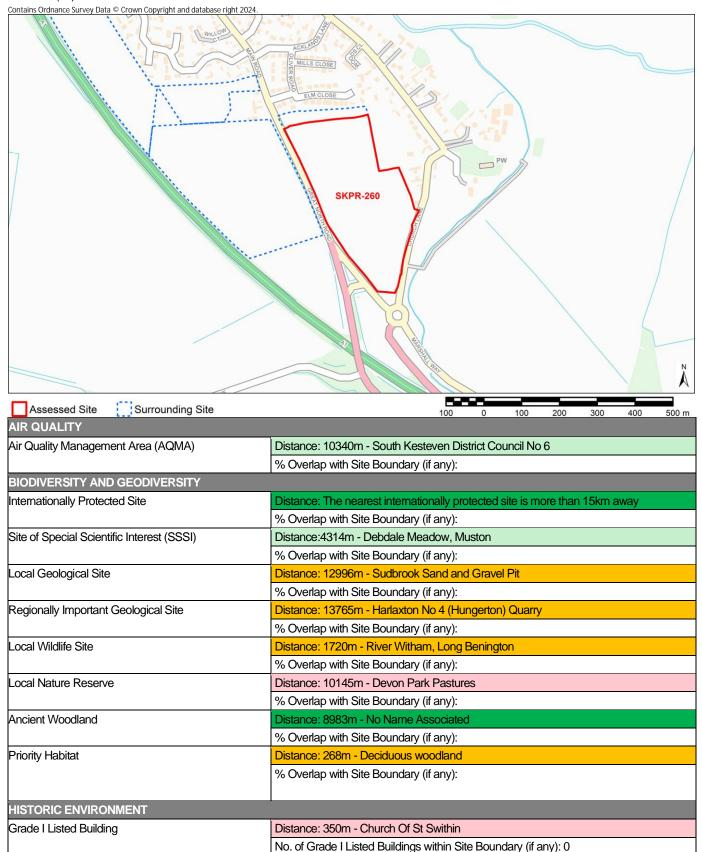
Site Name Land at Great North Rd, Long Bennington, Newark

Site Area (ha) 8.65

Grade II\* Listed Building

Grade II Listed Building

Scheduled Monument



Distance: 1237m - The Old Rectory

% Overlap with Site Boundary (if any):

Distance: 308m - Priory House

No. of Grade II\* Listed Buildings within Site Boundary (if any): 0

No. of Grade II Listed Buildings within Site Boundary (if any): 0

Distance: 335m - Churchyard cross, St Swithun's churchyard

Conservation Area	Distance: 950m - Westborough Conservation Area
	% Overlap with Site Boundary (if any):
Registered Park and Garden	Distance: 5219m - Marston Hall
	% Overlap with Site Boundary (if any):
LANDSCAPE	
Tree Preservation Order (TPO)	Distance: 209m - 79-Long Bennington (Elm Close)
, ,	No. of TPO's within Site Boundary (if any): 0
Flood Zone 2	Distance: 6
	% Overlap with Site Boundary (if any): 34
Flood Zone 3	Distance: 47
	% Overlap with Site Boundary (if any): 19
LAND, SOIL, AND WATER RESOURCES	
Agricultural Land Classification – Grade I	% Overlap with Site Boundary (if any): No Overlap with Grade 1 Agricultural Land
Agricultural Land Classification – Grade II	% Overlap with Site Boundary (if any): No Overlap with Grade 2 Agricultural Land
Agricultural Land Classification – Grade III	% Overlap with Site Boundary (if any): 100% - Overlap with Grade 3 Agricultural Land
Mineral Safeguarding Area	% Overlap with Site Boundary (if any):
Mineral Consultation Area	% Overlap with Site Boundary (if any):
River	Distance: 434m
	% Overlap with Site Boundary (if any):
Source Protection Zone	% Overlap with Site Boundary (if any): No overlap with Source Protection Zones
COMMUNITY WELLBEING	
Employment Site	Distance: 2223m - Roseland
	% Overlap with Site Boundary (if any):
Primary Service - Shop	Distance: 1148m
	No. of Shops within Site Boundary (if any): 0
Primary Service – Primary School	Distance: 743m
	No. of Primary Schools within Site Boundary (if any): 0
Primary Service – Secondary School/College	
	No. of Primary Schools within Site Boundary (if any): 0
Primary Service – Secondary School/College  Primary Service – Surgery	No. of Primary Schools within Site Boundary (if any): 0  Distance: 9955m
	No. of Primary Schools within Site Boundary (if any): 0  Distance: 9955m  No. of Secondary Schools/Colleges within Site Boundary (if any): 0
	No. of Primary Schools within Site Boundary (if any): 0  Distance: 9955m  No. of Secondary Schools/Colleges within Site Boundary (if any): 0  Distance: 1610m
Primary Service – Surgery	No. of Primary Schools within Site Boundary (if any): 0  Distance: 9955m  No. of Secondary Schools/Colleges within Site Boundary (if any): 0  Distance: 1610m  No. of Surgeries within Site Boundary (if any): 0
Primary Service – Surgery	No. of Primary Schools within Site Boundary (if any): 0  Distance: 9955m  No. of Secondary Schools/Colleges within Site Boundary (if any): 0  Distance: 1610m  No. of Surgeries within Site Boundary (if any): 0  Distance: 10403m - Grantham Town Centre
Primary Service – Surgery  Town Centre  Open Space	No. of Primary Schools within Site Boundary (if any): 0  Distance: 9955m  No. of Secondary Schools/Colleges within Site Boundary (if any): 0  Distance: 1610m  No. of Surgeries within Site Boundary (if any): 0  Distance: 10403m - Grantham Town Centre  % Overlap with Site Boundary (if any):
Primary Service – Surgery Town Centre	No. of Primary Schools within Site Boundary (if any): 0  Distance: 9955m  No. of Secondary Schools/Colleges within Site Boundary (if any): 0  Distance: 1610m  No. of Surgeries within Site Boundary (if any): 0  Distance: 10403m - Grantham Town Centre  % Overlap with Site Boundary (if any):  Distance: 271m - Parish Church
Primary Service – Surgery  Town Centre  Open Space	No. of Primary Schools within Site Boundary (if any): 0  Distance: 9955m  No. of Secondary Schools/Colleges within Site Boundary (if any): 0  Distance: 1610m  No. of Surgeries within Site Boundary (if any): 0  Distance: 10403m - Grantham Town Centre  % Overlap with Site Boundary (if any):  Distance: 271m - Parish Church
Primary Service – Surgery  Town Centre  Open Space  TRANSPORTATION	No. of Primary Schools within Site Boundary (if any): 0  Distance: 9955m  No. of Secondary Schools/Colleges within Site Boundary (if any): 0  Distance: 1610m  No. of Surgeries within Site Boundary (if any): 0  Distance: 10403m - Grantham Town Centre  % Overlap with Site Boundary (if any):  Distance: 271m - Parish Church  % Overlap with Site Boundary (if any):
Primary Service – Surgery  Town Centre  Open Space  TRANSPORTATION  Bus Route	No. of Primary Schools within Site Boundary (if any): 0  Distance: 9955m  No. of Secondary Schools/Colleges within Site Boundary (if any): 0  Distance: 1610m  No. of Surgeries within Site Boundary (if any): 0  Distance: 10403m - Grantham Town Centre  % Overlap with Site Boundary (if any):  Distance: 271m - Parish Church  % Overlap with Site Boundary (if any):  Distance: 344m  Distance: 401m  No. of Bus Stops within Site Boundary (if any): 0
Primary Service – Surgery  Town Centre  Open Space  TRANSPORTATION  Bus Route	No. of Primary Schools within Site Boundary (if any): 0  Distance: 9955m  No. of Secondary Schools/Colleges within Site Boundary (if any): 0  Distance: 1610m  No. of Surgeries within Site Boundary (if any): 0  Distance: 10403m - Grantham Town Centre % Overlap with Site Boundary (if any):  Distance: 271m - Parish Church % Overlap with Site Boundary (if any):  Distance: 344m  Distance: 401m
Primary Service – Surgery  Town Centre  Open Space  TRANSPORTATION  Bus Route  Bus Stop	No. of Primary Schools within Site Boundary (if any): 0  Distance: 9955m  No. of Secondary Schools/Colleges within Site Boundary (if any): 0  Distance: 1610m  No. of Surgeries within Site Boundary (if any): 0  Distance: 10403m - Grantham Town Centre  % Overlap with Site Boundary (if any):  Distance: 271m - Parish Church  % Overlap with Site Boundary (if any):  Distance: 344m  Distance: 401m  No. of Bus Stops within Site Boundary (if any): 0

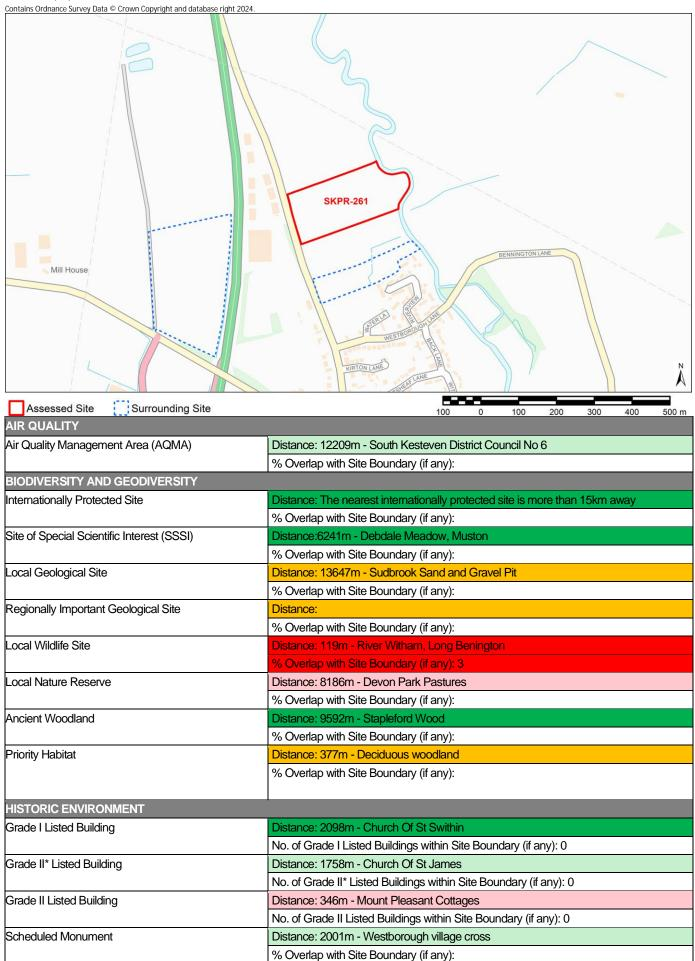
Notes:

\* Distances from sites to constraints have been calculated from a single point at the centre of each site boundary

\*\* % Overlaps and Point Counts have been generated using the full extent of the site boundary of each site

\*\*\* In cases where % Overlap is 0 this means the constraint is adjacent to the site. Sites with no overlaps will be left blank

Site Name Land at Main Rd, Long Bennington, Newark



Conservation Area	Distance: 1800m - Westborough Conservation Area
	% Overlap with Site Boundary (if any):
Registered Park and Garden	Distance: 6172m - Marston Hall
	% Overlap with Site Boundary (if any):
LANDSCAPE	
Tree Preservation Order (TPO)	Distance: 828m - 244- Long Bennington Manor
	No. of TPO's within Site Boundary (if any): 0
Flood Zone 2	Distance: 25
	% Overlap with Site Boundary (if any): 43
Flood Zone 3	Distance: 44
	% Overlap with Site Boundary (if any): 23
LAND, SOIL, AND WATER RESOURCES	
Agricultural Land Classification – Grade I	% Overlap with Site Boundary (if any): No Overlap with Grade 1 Agricultural Land
Agricultural Land Classification – Grade II	% Overlap with Site Boundary (if any): No Overlap with Grade 2 Agricultural Land
Agricultural Land Classification – Grade III	% Overlap with Site Boundary (if any): 100% - Overlap with Grade 3 Agricultural Land
Mineral Safeguarding Area	% Overlap with Site Boundary (if any):
Mineral Consultation Area	% Overlap with Site Boundary (if any):
River	Distance: 104m
	% Overlap with Site Boundary (if any): 10
Source Protection Zone	% Overlap with Site Boundary (if any): No overlap with Source Protection Zones
COMMUNITY WELLBEING	
Employment Site	Distance: 3822m - Roseland
	% Overlap with Site Boundary (if any):
Primary Service - Shop	Distance: 1006m
	No. of Shops within Site Boundary (if any): 0
Primary Service – Primary School	Distance: 1384m
	No. of Primary Schools within Site Boundary (if any): 0
Primary Service – Secondary School/College	Distance: 11758m
	No. of Secondary Schools/Colleges within Site Boundary (if any): 0
Primary Service – Surgery	Distance: 530m
	No. of Surgeries within Site Boundary (if any): 0
Town Centre	Distance: 12274m - Grantham Town Centre
	% Overlap with Site Boundary (if any):
Open Space	Distance: 204m - Long Bennington Recreation Ground
	% Overlap with Site Boundary (if any):
TRANSPORTATION	
Bus Route	Distance: 307m
Bus Stop	Distance: 593m
Bus Stop	
·	No. of Bus Stops within Site Boundary (if any): 0
Bus Stop Train Station	No. of Bus Stops within Site Boundary (if any): 0 Distance: 6915m
·	No. of Bus Stops within Site Boundary (if any): 0

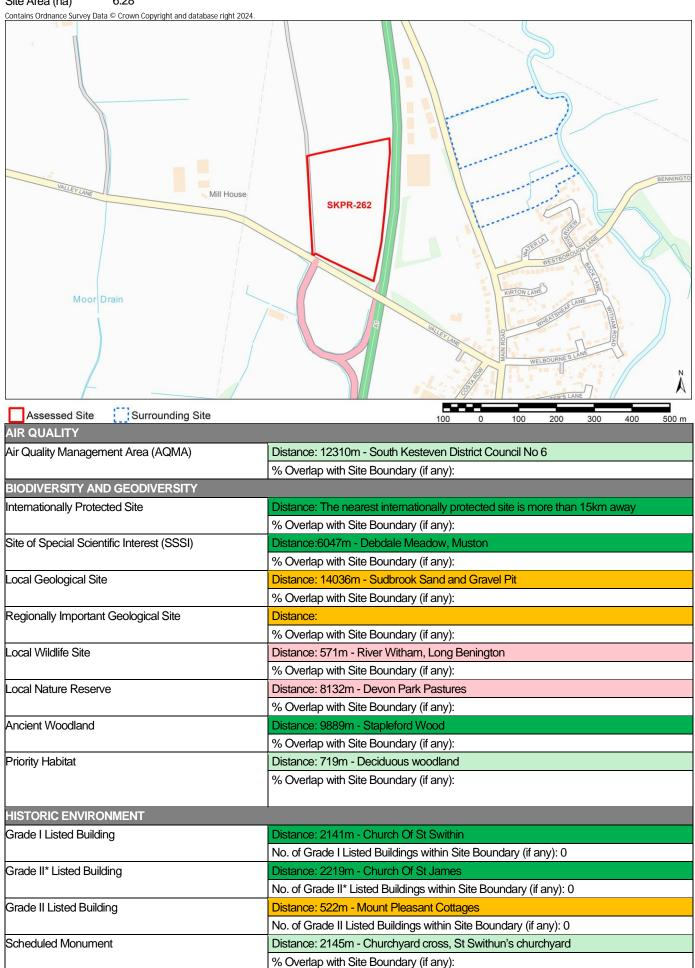
Notes:

\* Distances from sites to constraints have been calculated from a single point at the centre of each site boundary

\*\* % Overlaps and Point Counts have been generated using the full extent of the site boundary of each site

\*\*\* In cases where % Overlap is 0 this means the constraint is adjacent to the site. Sites with no overlaps will be left blank

Site Name Land at Valley Ln, Long Bennington, Newark



Conservation Area	Distance: 2083m - Westborough Conservation Area			
	% Overlap with Site Boundary (if any):			
Registered Park and Garden	Distance: 6497m - Marston Hall			
	% Overlap with Site Boundary (if any):			
LANDSCAPE				
Tree Preservation Order (TPO)	Distance: 657m - 244- Long Bennington Manor			
	No. of TPO's within Site Boundary (if any): 0			
Flood Zone 2	Distance: 367			
	% Overlap with Site Boundary (if any):			
Flood Zone 3	Distance: 431			
	% Overlap with Site Boundary (if any):			
LAND, SOIL, AND WATER RESOURCES				
Agricultural Land Classification – Grade I	% Overlap with Site Boundary (if any): No Overlap with Grade 1 Agricultural Land			
Agricultural Land Classification – Grade II	% Overlap with Site Boundary (if any): 86% - Overlap with Grade 2 Agricultural Land			
Agricultural Land Classification – Grade III	% Overlap with Site Boundary (if any): 14% - Overlap with Grade 3 Agricultural Land			
Mineral Safeguarding Area	% Overlap with Site Boundary (if any):			
Mineral Consultation Area	% Overlap with Site Boundary (if any):			
River	Distance: 556m			
	% Overlap with Site Boundary (if any):			
Source Protection Zone	% Overlap with Site Boundary (if any): No overlap with Source Protection Zones			
COMMUNITY WELLBEING				
Employment Site	Distance: 3512m - Roseland			
	% Overlap with Site Boundary (if any):			
Primary Service - Shop	Distance: 874m			
	No. of Shops within Site Boundary (if any): 0			
Primary Service – Primary School	Distance: 1286m			
	No. of Primary Schools within Site Boundary (if any): 0			
Primary Service – Secondary School/College	Distance: 11888m			
	No. of Secondary Schools/Colleges within Site Boundary (if any): 0			
Primary Service – Surgery	Distance: 421m			
	No. of Surgeries within Site Boundary (if any): 0			
Town Centre	Distance: 12374m - Grantham Town Centre			
	% Overlap with Site Boundary (if any):			
Open Space	Distance: 139m - Long Bennington Recreation Ground			
	% Overlap with Site Boundary (if any):			
TRANSPORTATION				
Bus Route	Distance: 101m			
Bus Stop	Distance: 558m			
	No. of Bus Stops within Site Boundary (if any): 0			
Train Station	Distance: 6585m			
	No. of Train Stations within Site Boundary (if any): 0			

Notes:

\* Distances from sites to constraints have been calculated from a single point at the centre of each site boundary

\*\* % Overlaps and Point Counts have been generated using the full extent of the site boundary of each site

\*\*\* In cases where % Overlap is 0 this means the constraint is **adjacent** to the site. Sites with no overlaps will be left blank

Site Name Roseland Business Park



Pourn Farm	
Assessed Site	200 0 200 400 600 800 1,000 m
AIR QUALITY	
Air Quality Management Area (AQMA)	Distance: 10252m - South Kesteven District Council No 6
	% Overlap with Site Boundary (if any):
BIODIVERSITY AND GEODIVERSITY	
Internationally Protected Site	Distance: The nearest internationally protected site is more than 15km away
	% Overlap with Site Boundary (if any):
Site of Special Scientific Interest (SSSI)	Distance:2561m - Debdale Meadow, Muston
	% Overlap with Site Boundary (if any):
Local Geological Site	Distance: 14038m - Little Ponton Quarry
	% Overlap with Site Boundary (if any):
Regionally Important Geological Site	Distance: 12671m - Harlaxton No 4 (Hungerton) Quarry
	% Overlap with Site Boundary (if any):
Local Wildlife Site	Distance: 3773m - River Witham, Long Benington
	% Overlap with Site Boundary (if any):
Local Nature Reserve	Distance: 10954m - Bingham Linear Park
	% Overlap with Site Boundary (if any):
Ancient Woodland	Distance: 7374m - No Name Associated
	% Overlap with Site Boundary (if any):
Priority Habitat	Distance: 363m - Deciduous woodland
	% Overlap with Site Boundary (if any):
HISTORIC ENVIRONMENT	
Grade I Listed Building	Distance: 2701m - Church Of St Swithin
	No. of Grade I Listed Buildings within Site Boundary (if any): 0
Grade II* Listed Building	Distance: 2349m - Staunton Hall And Service Wing
	No. of Grade II* Listed Buildings within Site Boundary (if any): 0
Grade II Listed Building	Distance: 1520m - Normanton Hall Farmhouse
	No. of Grade II Listed Buildings within Site Boundary (if any): 0
Scheduled Monument	Distance: 1530m - Bennington Grange moated site
	% Overlap with Site Boundary (if any):

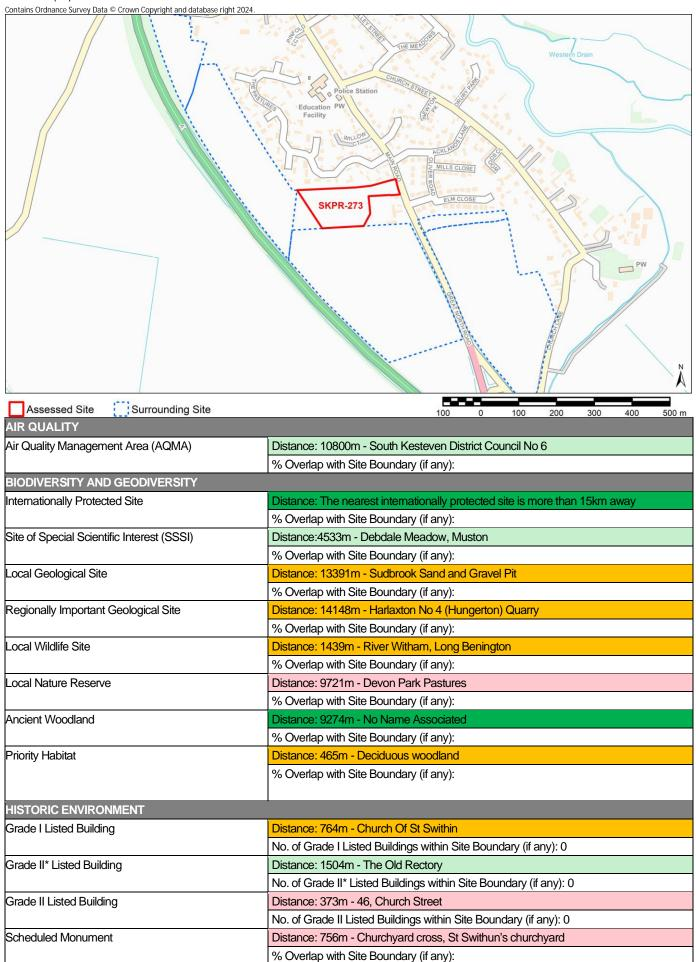
Conservation Area	Distance: 3314m - Westborough Conservation Area				
	% Overlap with Site Boundary (if any):				
Registered Park and Garden	Distance: 6939m - Marston Hall				
	% Overlap with Site Boundary (if any):				
LANDSCAPE					
Tree Preservation Order (TPO)	Distance: 1601m - 192- Long Bennington Sewstem L, 192- Long Bennington Sewstem Lane				
	No. of TPO's within Site Boundary (if any): 0				
Flood Zone 2	Distance: 672				
	% Overlap with Site Boundary (if any):				
Flood Zone 3	Distance: 675				
	% Overlap with Site Boundary (if any):				
LAND, SOIL, AND WATER RESOURCES					
Agricultural Land Classification – Grade I	% Overlap with Site Boundary (if any): No Overlap with Grade 1 Agricultural Land				
Agricultural Land Classification – Grade II	% Overlap with Site Boundary (if any): No Overlap with Grade 2 Agricultural Land				
Agricultural Land Classification – Grade III	% Overlap with Site Boundary (if any): 100% - Overlap with Grade 3 Agricultural Land				
Mineral Safeguarding Area	% Overlap with Site Boundary (if any):				
Mineral Consultation Area	% Overlap with Site Boundary (if any):				
River	Distance: 2827m				
	% Overlap with Site Boundary (if any):				
Source Protection Zone	% Overlap with Site Boundary (if any): No overlap with Source Protection Zones				
COMMUNITY WELLBEING					
Employment Site	Distance: 0m - Roseland				
	% Overlap with Site Boundary (if any): 100				
Primary Service - Shop	Distance: 2984m				
	No. of Shops within Site Boundary (if any): 0				
Primary Service – Primary School	Distance: 2690m				
	No. of Primary Schools within Site Boundary (if any): 0				
Primary Service – Secondary School/College	Distance: 10037m				
	No. of Secondary Schools/Colleges within Site Boundary (if any): 0				
Primary Service – Surgery	Distance: 3436m				
	No. of Surgeries within Site Boundary (if any): 0				
Town Centre	Distance: 10306m - Grantham Town Centre				
	% Overlap with Site Boundary (if any):				
Open Space	Distance: 2550m - Long Bennington CE Primary School				
	% Overlap with Site Boundary (if any):				
TRANSPORTATION					
Bus Route	Distance: 888m				
Bus Stop	Distance: 2698m				
	No. of Bus Stops within Site Boundary (if any): 0				
Train Station	Distance: 3012m				
	No. of Train Stations within Site Boundary (if any): 0				
Public Right of Way (PROW)	Distance: 687m - South West of Long Bennington				

Notes:

\* Distances from sites to constraints have been calculated from a single point at the centre of each site boundary \*\* % Overlaps and Point Counts have been generated using the full extent of the site boundary of each site

<sup>\*\*\*</sup> In cases where % Overlap is 0 this means the constraint is **adjacent** to the site. Sites with no overlaps will be left blank

Site Name Main Road Long Bennington (South)



Conservation Area	Distance: 1251m - Westborough Conservation Area
	% Overlap with Site Boundary (if any):
Registered Park and Garden	Distance: 5634m - Marston Hall
	% Overlap with Site Boundary (if any):
LANDSCAPE	
Tree Preservation Order (TPO)	Distance: 260m - 117-Long Bennington (Acklands Lane)
·	No. of TPO's within Site Boundary (if any): 0
Flood Zone 2	Distance: 355
	% Overlap with Site Boundary (if any):
Flood Zone 3	Distance: 444
	% Overlap with Site Boundary (if any):
LAND, SOIL, AND WATER RESOURCES	
Agricultural Land Classification – Grade I	% Overlap with Site Boundary (if any): No Overlap with Grade 1 Agricultural Land
Agricultural Land Classification – Grade II	% Overlap with Site Boundary (if any): No Overlap with Grade 2 Agricultural Land
Agricultural Land Classification – Grade III	% Overlap with Site Boundary (if any): 100% - Overlap with Grade 3 Agricultural Land
Mineral Safeguarding Area	% Overlap with Site Boundary (if any):
Mineral Consultation Area	% Overlap with Site Boundary (if any):
River	Distance: 514m
	% Overlap with Site Boundary (if any):
Source Protection Zone	% Overlap with Site Boundary (if any): No overlap with Source Protection Zones
COMMUNITY WELLBEING	
Employment Site	Distance: 2262m - Roseland
	% Overlap with Site Boundary (if any):
Primary Service - Shop	Distance: 742m
	No. of Shops within Site Boundary (if any): 0
Primary Service – Primary School	Distance: 336m
	No. of Primary Schools within Site Boundary (if any): 0
Primary Service – Secondary School/College	Distance: 10424m
	No. of Secondary Schools/Colleges within Site Boundary (if any): 0
Primary Service – Surgery	Distance: 1232m
	No. of Surgeries within Site Boundary (if any): 0
Town Centre	Distance: 10863m - Grantham Town Centre
	% Overlap with Site Boundary (if any):
Open Space	Distance: 213m - Long Bennington CE Primary School
	% Overlap with Site Boundary (if any):
TRANSPORTATION	
Bus Route	Distance: 247m
Bus Stop	Distance: 325m
	No. of Bus Stops within Site Boundary (if any): 0
Train Station	Distance: 5424m
	No. of Train Stations within Site Boundary (if any): 0
Public Right of Way (PROW)	Distance: 80m - Long Bennington

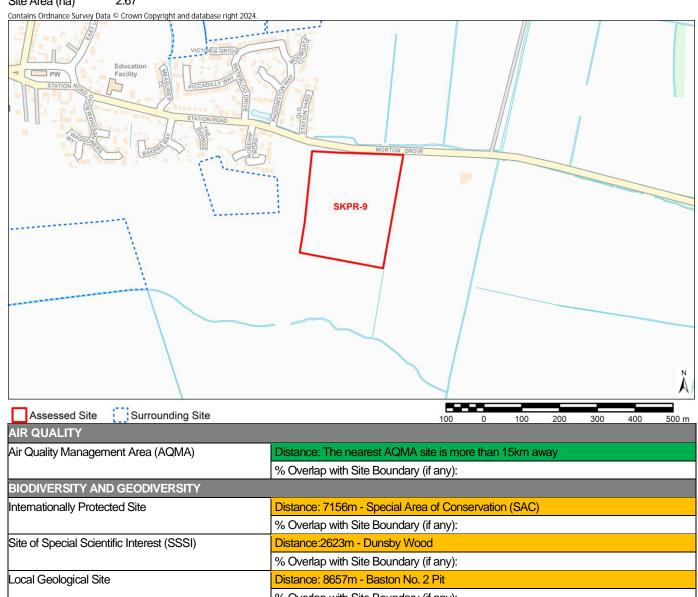
Notes:

\* Distances from sites to constraints have been calculated from a single point at the centre of each site boundary

\*\* % Overlaps and Point Counts have been generated using the full extent of the site boundary of each site

\*\*\* In cases where % Overlap is 0 this means the constraint is **adjacent** to the site. Sites with no overlaps will be left blank

Site Name Land South of Station Road



BIODIVERSITY AND GEODIVERSITY					
Internationally Protected Site	Distance: 7156m - Special Area of Conservation (SAC)				
	% Overlap with Site Boundary (if any):				
Site of Special Scientific Interest (SSSI)	Distance:2623m - Dunsby Wood				
	% Overlap with Site Boundary (if any):				
Local Geological Site	Distance: 8657m - Baston No. 2 Pit				
	% Overlap with Site Boundary (if any):				
Regionally Important Geological Site	Distance: 13922m - Tomling Hole				
	% Overlap with Site Boundary (if any):				
Local Wildlife Site	Distance: 1044m - Gravel Dike				
	% Overlap with Site Boundary (if any):				
Local Nature Reserve	Distance: 9409m - Stanton's Pit				
	% Overlap with Site Boundary (if any):				
Ancient Woodland	Distance: 2339m - Bourne/Fox/Pillow Woods				
	% Overlap with Site Boundary (if any):				
Priority Habitat	Distance: 845m - Coastal and floodplain grazing marsh				
	% Overlap with Site Boundary (if any):				
HISTORIC ENVIRONMENT					
Grade I Listed Building	Distance: 899m - Church Of St John The Baptist				
	No. of Grade I Listed Buildings within Site Boundary (if any): 0				
Grade II* Listed Building	Distance: 1586m - Heggy'S Cottage				
	No. of Grade II* Listed Buildings within Site Boundary (if any): 0				
Grade II Listed Building	Distance: 842m - 2 Barns At Church Farmhouse				
	No. of Grade II Listed Buildings within Site Boundary (if any): 0				
Scheduled Monument	Distance: 1247m - Car Dyke, S of Dyke				
	% Overlap with Site Boundary (if any):				

Conservation Area	Distance: 738m - Morton Conservation Area
	% Overlap with Site Boundary (if any):
Registered Park and Garden	Distance: 5740m - Grimsthorpe Castle
	% Overlap with Site Boundary (if any):
LANDSCAPE	
Tree Preservation Order (TPO)	Distance: 434m - 290- Morton 52 Station Road
, ,	No. of TPO's within Site Boundary (if any): 0
Flood Zone 2	Distance: 137
	% Overlap with Site Boundary (if any): 2
Flood Zone 3	Distance: 138
	% Overlap with Site Boundary (if any): 1
LAND, SOIL, AND WATER RESOURCES	
Agricultural Land Classification – Grade I	% Overlap with Site Boundary (if any): No Overlap with Grade 1 Agricultural Land
Agricultural Land Classification – Grade II	% Overlap with Site Boundary (if any): 100% - Overlap with Grade 2 Agricultural Land
Agricultural Land Classification – Grade III	% Overlap with Site Boundary (if any): No Overlap with Grade 3 Agricultural Land
Mineral Safeguarding Area	% Overlap with Site Boundary (if any):
Mineral Consultation Area	% Overlap with Site Boundary (if any):
River	Distance: 332m
	% Overlap with Site Boundary (if any):
Source Protection Zone	% Overlap with Site Boundary (if any): Direct overlap with Source Protection Zones 2/2c and/or 3
COMMUNITY WELLBEING	
Employment Site	Distance: 3151m - SKLP277
	% Overlap with Site Boundary (if any):
Primary Service - Shop	Distance: 1199m
	No. of Shops within Site Boundary (if any): 0
Primary Service – Primary School	Distance: 700m
	No. of Primary Schools within Site Boundary (if any): 0
Primary Service – Secondary School/College	Distance: 2931m
	No. of Secondary Schools/Colleges within Site Boundary (if any): 0
Primary Service – Surgery	Distance: 2912m
	No. of Surgeries within Site Boundary (if any): 0
Town Centre	Distance: 3322m - Bourne Town Centre
	% Overlap with Site Boundary (if any):
Open Space	Distance: 301m
	% Overlap with Site Boundary (if any):
TRANSPORTATION	
Bus Route	Distance: 886m
Bus Stop	Distance: 372m
	No. of Bus Stops within Site Boundary (if any): 0
Train Station	Distance: 13741m
	No. of Train Stations within Site Boundary (if any): 0
Public Right of Way (PROW)	Distance: 118m - South from Morton Drove towards Dyke

Notes:

\* Distances from sites to constraints have been calculated from a single point at the centre of each site boundary

\*\* % Overlaps and Point Counts have been generated using the full extent of the site boundary of each site

\*\*\* In cases where % Overlap is 0 this means the constraint is **adjacent** to the site. Sites with no overlaps will be left blank

Site Name Land North of Paddington Way



Assessed Site Surrounding Site	100 0 100 200 300 400 500 m
AIR QUALITY	
Air Quality Management Area (AQMA)	Distance: The nearest AQMA site is more than 15km away
	% Overlap with Site Boundary (if any):
BIODIVERSITY AND GEODIVERSITY	
Internationally Protected Site	Distance: 7703m - Special Area of Conservation (SAC)
	% Overlap with Site Boundary (if any):
Site of Special Scientific Interest (SSSI)	Distance:2087m - Dunsby Wood
	% Overlap with Site Boundary (if any):
Local Geological Site	Distance: 9217m - Baston No. 2 Pit
	% Overlap with Site Boundary (if any):
Regionally Important Geological Site	Distance: 13696m - Tomling Hole
	% Overlap with Site Boundary (if any):
Local Wildlife Site	Distance: 1550m - Gravel Dike
	% Overlap with Site Boundary (if any):
Local Nature Reserve	Distance: 9688m - Stanton's Pit
	% Overlap with Site Boundary (if any):
Ancient Woodland	Distance: 2087m - Dunsby Wood
	% Overlap with Site Boundary (if any):
Priority Habitat	Distance: 993m - Traditional orchard
	% Overlap with Site Boundary (if any):
HISTORIC ENVIRONMENT	
Grade I Listed Building	Distance: 706m - Church Of St John The Baptist
	No. of Grade I Listed Buildings within Site Boundary (if any): 0
Grade II* Listed Building	Distance: 1029m - Heggy'S Cottage
	No. of Grade II* Listed Buildings within Site Boundary (if any): 0
Grade II Listed Building	Distance: 666m - The Farmhouse
	No. of Grade II Listed Buildings within Site Boundary (if any): 0
Scheduled Monument	Distance: 1789m - Car Dyke, S of Dyke
	% Overlap with Site Boundary (if any):

Conservation Area	Distance: 490m - Morton Conservation Area				
	% Overlap with Site Boundary (if any):				
Registered Park and Garden	Distance: 5690m - Grimsthorpe Castle				
	% Overlap with Site Boundary (if any):				
LANDSCAPE					
Tree Preservation Order (TPO)	Distance: 421m - 290- Morton 52 Station Road				
	No. of TPO's within Site Boundary (if any): 0				
Flood Zone 2	Distance: 329				
	% Overlap with Site Boundary (if any):				
Flood Zone 3	Distance: 329				
	% Overlap with Site Boundary (if any):				
LAND, SOIL, AND WATER RESOURCES					
Agricultural Land Classification – Grade I	% Overlap with Site Boundary (if any): No Overlap with Grade 1 Agricultural Land				
Agricultural Land Classification – Grade II	% Overlap with Site Boundary (if any): 100% - Overlap with Grade 2 Agricultural Land				
Agricultural Land Classification – Grade III	% Overlap with Site Boundary (if any): No Overlap with Grade 3 Agricultural Land				
Mineral Safeguarding Area	% Overlap with Site Boundary (if any):				
Mineral Consultation Area	% Overlap with Site Boundary (if any):				
River	Distance: 595m				
	% Overlap with Site Boundary (if any):				
Source Protection Zone	% Overlap with Site Boundary (if any): Direct overlap with Source Protection Zones 2/2c and/or 3				
COMMUNITY WELLBEING					
Employment Site	Distance: 3705m - SKLP277				
	% Overlap with Site Boundary (if any):				
Primary Service - Shop	Distance: 1013m				
	No. of Shops within Site Boundary (if any): 0				
Primary Service – Primary School	Distance: 533m				
	No. of Primary Schools within Site Boundary (if any): 0				
Primary Service – Secondary School/College	Distance: 3441m				
	No. of Secondary Schools/Colleges within Site Boundary (if any): 0				
Primary Service – Surgery	Distance: 3383m				
	No. of Surgeries within Site Boundary (if any): 0				
Town Centre	Distance: 3802m - Bourne Town Centre				
	% Overlap with Site Boundary (if any):				
Open Space	Distance: 282m				
	% Overlap with Site Boundary (if any):				
TRANSPORTATION					
Bus Route	Distance: 645m				
Bus Stop	Distance: 342m				
	No. of Bus Stops within Site Boundary (if any): 0				
Train Station	Distance: 13931m				
	No. of Train Stations within Site Boundary (if any): 0				
Public Right of Way (PROW)	Distance: 58m - East of Morton				

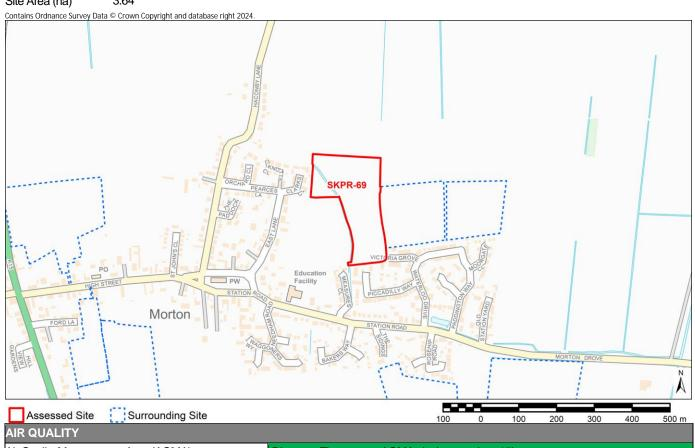
Notes:

\* Distances from sites to constraints have been calculated from a single point at the centre of each site boundary

\*\* % Overlaps and Point Counts have been generated using the full extent of the site boundary of each site

\*\*\* In cases where % Overlap is 0 this means the constraint is adjacent to the site. Sites with no overlaps will be left blank

Site Name Land Lying to the East of East Lane, Morton



Assessed Site Surrounding Site	100 0 100 200 300 400 500 m
AIR QUALITY	
Air Quality Management Area (AQMA)	Distance: The nearest AQMA site is more than 15km away
	% Overlap with Site Boundary (if any):
BIODIVERSITY AND GEODIVERSITY	
Internationally Protected Site	Distance: 7817m - Special Area of Conservation (SAC)
	% Overlap with Site Boundary (if any):
Site of Special Scientific Interest (SSSI)	Distance:1905m - Dunsby Wood
	% Overlap with Site Boundary (if any):
Local Geological Site	Distance: 9341m - Baston No. 2 Pit
	% Overlap with Site Boundary (if any):
Regionally Important Geological Site	Distance: 13379m - Tomling Hole
	% Overlap with Site Boundary (if any):
Local Wildlife Site	Distance: 1770m - Gravel Dike
	% Overlap with Site Boundary (if any):
Local Nature Reserve	Distance: 9489m - Stanton's Pit
	% Overlap with Site Boundary (if any):
Ancient Woodland	Distance: 1905m - Dunsby Wood
	% Overlap with Site Boundary (if any):
Priority Habitat	Distance: 986m - Traditional orchard
	% Overlap with Site Boundary (if any):
HISTORIC ENVIRONMENT	
Grade I Listed Building	Distance: 419m - Church Of St John The Baptist
Grade i Listed Building	No. of Grade I Listed Buildings within Site Boundary (if any): 0
Grade II* Listed Building	Distance: 1016m - Heggy'S Cottage
Grade II Listed Building	No. of Grade II* Listed Buildings within Site Boundary (if any): 0
Grade II Listed Building	Distance: 349m - The Farmhouse
Orace il Listed Dullullig	No. of Grade II Listed Buildings within Site Boundary (if any): 0
Scheduled Monument	Distance: 1855m - Car Dyke, S of Dyke
OG IEGGIEG IVIOLIGITIENT	% Overlap with Site Boundary (if any):
I	70 Overlap with Site Douridary (ii arry).

Train Station	No. of Train Stations within Site Boundary (if any): 0			
Train Station	Distance: 14249m			
	Distance: 14249m			
	No. of Bus Stops within Site Boundary (if any): 0			
Bus Stop	Distance: 374m			
Bus Route	Distance: 346m			
TRANSPORTATION				
	% Overlap with Site Boundary (if any):			
Open Space	Distance: 79m - Station Road Recreation Ground			
	% Overlap with Site Boundary (if any):			
Town Centre	Distance: 3762m - Bourne Town Centre			
	No. of Surgeries within Site Boundary (if any): 0			
Primary Service – Surgery	Distance: 3337m			
	No. of Secondary Schools/Colleges within Site Boundary (if any): 0			
Primary Service – Secondary School/College	Distance: 3438m			
	No. of Primary Schools within Site Boundary (if any): 0			
Primary Service – Primary School	Distance: 300m			
	No. of Shops within Site Boundary (if any): 0			
Primary Service - Shop	Distance: 709m			
	% Overlap with Site Boundary (if any):			
Employment Site	Distance: 3777m - SKLP277			
COMMUNITY WELLBEING				
Source Protection Zone	% Overlap with Site Boundary (if any): Direct overlap with Source Protection Zones 2/2c and/or 3			
	% Overlap with Site Boundary (if any):			
River	Distance: 903m			
Mineral Consultation Area	% Overlap with Site Boundary (if any):			
Agricultural Larid Classification – Grade III  Mineral Safeguarding Area	% Overlap with Site Boundary (if any): No Overlap with Grade 3 Agricultural Land % Overlap with Site Boundary (if any):			
Agricultural Land Classification – Grade II  Agricultural Land Classification – Grade III	% Overlap with Site Boundary (if any): 100% - Overlap with Grade 2 Agricultural Land % Overlap with Site Boundary (if any): No Overlap with Grade 3 Agricultural Land			
Agricultural Land Classification – Grade I Agricultural Land Classification – Grade II	% Overlap with Site Boundary (if any): No Overlap with Grade 1 Agricultural Land % Overlap with Site Boundary (if any): 100% - Overlap with Grade 2 Agricultural Land			
LAND, SOIL, AND WATER RESOURCES	9/ Overdan with Site Poundan (if any): No Overlan with Grade 4 Agricultural Land			
LAND SOIL AND WATER RESOURCES	% Overlap with Site Boundary (if any):			
Flood Zone 3	Distance: 437			
Flood Zono 2	% Overlap with Site Boundary (if any):			
Flood Zone 2	Distance: 435			
	No. of TPO's within Site Boundary (if any): 0			
Tree Preservation Order (TPO)	Distance: 332m - 230- Morton Station Road			
LANDSCAPE				
	% Overlap with Site Boundary (if any):			
Registered Park and Garden	Distance: 5386m - Grimsthorpe Castle			
	% Overlap with Site Boundary (if any):			
	Distance: 181m - Morton Conservation Area			

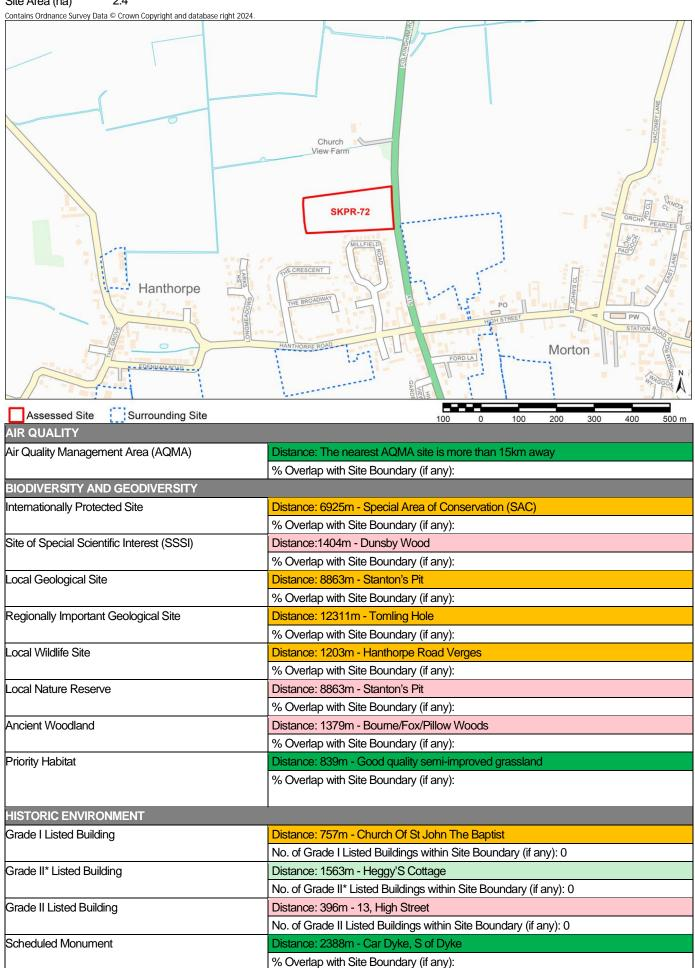
Notes:

\* Distances from sites to constraints have been calculated from a single point at the centre of each site boundary

\*\* % Overlaps and Point Counts have been generated using the full extent of the site boundary of each site

\*\*\* In cases where % Overlap is 0 this means the constraint is **adjacent** to the site. Sites with no overlaps will be left blank

Site Name Land west of Folkingham Road Morton



Train Station	No. of Train Stations within Site Boundary (if any): 0			
I rain Station				
T : 0: ::	Distance: Train station further than 15kmm			
	No. of Bus Stops within Site Boundary (if any): 0			
Bus Stop	Distance: 364m			
Bus Route	Distance: 113m			
TRANSPORTATION				
	% Overlap with Site Boundary (if any):			
Open Space	Distance: 72m - The Crescent Recreation Ground			
	% Overlap with Site Boundary (if any):			
Town Centre	Distance: 3813m - Bourne Town Centre			
	No. of Surgeries within Site Boundary (if any): 0			
Primary Service – Surgery	Distance: 3396m			
-	No. of Secondary Schools/Colleges within Site Boundary (if any): 0			
Primary Service – Secondary School/College	Distance: 3629m			
	No. of Primary Schools within Site Boundary (if any): 0			
Primary Service – Primary School	Distance: 959m			
	No. of Shops within Site Boundary (if any): 0			
Primary Service - Shop	Distance: 368m			
	% Overlap with Site Boundary (if any):			
Employment Site	Distance: 4176m - SKLP277			
COMMUNITY WELLBEING				
Source Protection Zone	% Overlap with Site Boundary (if any): Direct overlap with Source Protection Zones 2/20 and/or 3			
	% Overlap with Site Boundary (if any):			
River	Distance: 1929m			
Mineral Consultation Area	% Overlap with Site Boundary (if any):			
Mineral Safeguarding Area	% Overlap with Site Boundary (if any):			
Agricultural Land Classification – Grade III	% Overlap with Site Boundary (if any): 50% - Overlap with Grade 3 Agricultural Land			
Agricultural Land Classification – Grade II	% Overlap with Site Boundary (if any): 50% - Overlap with Grade 2 Agricultural Land			
Agricultural Land Classification – Grade I	% Overlap with Site Boundary (if any): No Overlap with Grade 1 Agricultural Land			
LAND, SOIL, AND WATER RESOURCES				
	% Overlap with Site Boundary (if any):			
Flood Zone 3	Distance: 385			
	% Overlap with Site Boundary (if any):			
Flood Zone 2	Distance: 374			
, , ,	No. of TPO's within Site Boundary (if any): 0			
Tree Preservation Order (TPO)	Distance: 459m - 165- Morton			
LANDSCAPE				
	% Overlap with Site Boundary (if any):			
Registered Park and Garden	Distance: 4377m - Grimsthorpe Castle			
Conservation Area	Distance: 247m - Morton Conservation Area  % Overlap with Site Boundary (if any):			

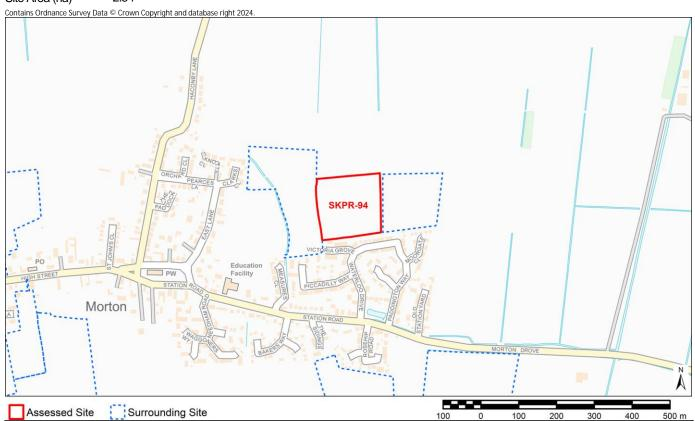
Notes:

\* Distances from sites to constraints have been calculated from a single point at the centre of each site boundary

\*\* % Overlaps and Point Counts have been generated using the full extent of the site boundary of each site

\*\*\* In cases where % Overlap is 0 this means the constraint is **adjacent** to the site. Sites with no overlaps will be left blank

Site Name Land north of Waterloo Drive/Victoria Grove, Morton



Assessed Site Surrounding Site		100	0	100	200	300	400	500 m
AIR QUALITY								
Air Quality Management Area (AQMA)	Distance: The nearest AQMA site	e is more	than 1	5km av	way			
	% Overlap with Site Boundary (if	any):						
BIODIVERSITY AND GEODIVERSITY								
Internationally Protected Site	Distance: 7768m - Special Area of	of Conse	rvation	(SAC)				
	% Overlap with Site Boundary (if	any):						
Site of Special Scientific Interest (SSSI)	Distance:2012m - Dunsby Wood							
	% Overlap with Site Boundary (if	any):						
Local Geological Site	Distance: 9256m - Baston No. 2 F	Pit						
	% Overlap with Site Boundary (if	any):						
Regionally Important Geological Site	Distance: 13536m - Tomling Hole	Э						
	% Overlap with Site Boundary (if	any):						
Local Wildlife Site	Distance: 1640m - Gravel Dike							
	% Overlap with Site Boundary (if	any):						
Local Nature Reserve	Distance: 9567m - Stanton's Pit							
	% Overlap with Site Boundary (if	any):						
Ancient Woodland	Distance: 2011m - Dunsby Wood	k						
	% Overlap with Site Boundary (if	any):						
Priority Habitat	Distance: 1003m - Traditional ord	hard						
	% Overlap with Site Boundary (if a	any):						
HISTORIC ENVIRONMENT								
Grade I Listed Building	Distance: 546m - Church Of St Jo							
	No. of Grade I Listed Buildings with	ithin Site	Bound	ary (if a	any): 0			
Grade II* Listed Building	Distance: 1034m - Heggy'S Cotta	age						
	No. of Grade II* Listed Buildings v	within Site	e Boun	dary (if	any): 0			
Grade II Listed Building	Distance: 504m - The Farmhouse	е						
	No. of Grade II Listed Buildings w	ithin Site	Bound	dary (if	any): 0			
Scheduled Monument	Distance: 1792m - Car Dyke, So	f Dyke						
	% Overlap with Site Boundary (if	any):						

Train Station	No. of Train Stations within Site Boundary (if any): 0
Train Station	Distance: 14092m
	No. of Bus Stops within Site Boundary (if any): 0
Bus Stop	Distance: 297m
Bus Route	Distance: 503m
TRANSPORTATION	
	% Overlap with Site Boundary (if any):
Open Space	Distance: 176m - Station Road Recreation Ground
	% Overlap with Site Boundary (if any):
Town Centre	Distance: 3754m - Bourne Town Centre
	No. of Surgeries within Site Boundary (if any): 0
Primary Service – Surgery	Distance: 3332m
	No. of Secondary Schools/Colleges within Site Boundary (if any): 0
Primary Service – Secondary School/College	Distance: 3411m
	No. of Primary Schools within Site Boundary (if any): 0
Primary Service – Primary School	Distance: 385m
	No. of Shops within Site Boundary (if any): 0
Employment Site  Primary Service - Shop	Distance: 851m
	% Overlap with Site Boundary (if any):
	Distance: 3715m - SKLP277
COMMUNITY WELLBEING	
Source Protection Zone	% Overlap with Site Boundary (if any): Direct overlap with Source Protection Zones 2/2c and/or 3
Course Ducto ties Zene	% Overlap with Site Boundary (if any):
River	Distance: 751m
Mineral Consultation Area	% Overlap with Site Boundary (if any):
Agricultural Larid Classification – Grade III  Mineral Safeguarding Area	% Overlap with Site Boundary (if any): No Overlap with Grade 3 Agricultural Land % Overlap with Site Boundary (if any):
Agricultural Land Classification – Grade II  Agricultural Land Classification – Grade III	% Overlap with Site Boundary (if any): 100% - Overlap with Grade 2 Agricultural Land % Overlap with Site Boundary (if any): No Overlap with Grade 3 Agricultural Land
Agricultural Land Classification – Grade I	% Overlap with Site Boundary (if any): No Overlap with Grade 1 Agricultural Land
LAND, SOIL, AND WATER RESOURCES	Of Orondon with City Downdon, (if only), No Orondon with Orondo 4. A minute well and
LAND SOIL AND WATER RECOURSES	% Overlap with Site Boundary (if any):
Flood Zone 3	Distance: 331
FI 17 0	% Overlap with Site Boundary (if any):
Flood Zone 2	Distance: 331
	No. of TPO's within Site Boundary (if any): 0
Tree Preservation Order (TPO)	Distance: 329m - 230- Morton Station Road
LANDSCAPE	
	% Overlap with Site Boundary (if any):
Registered Park and Garden	Distance: 5528m - Grimsthorpe Castle
	% Overlap with Site Boundary (if any):
	Distance: 327m - Morton Conservation Area

Notes:

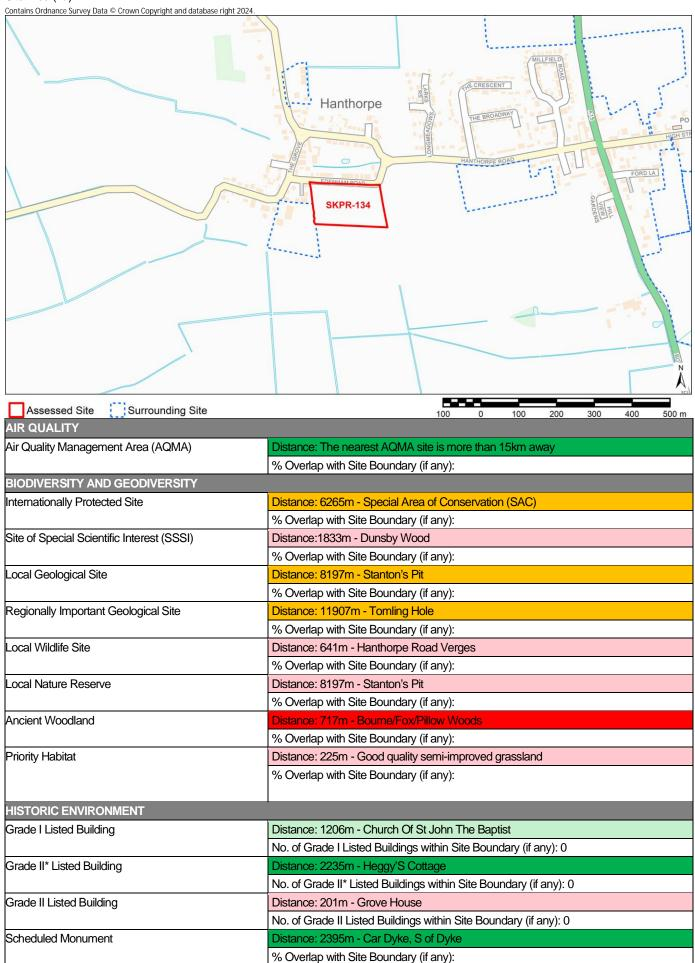
\* Distances from sites to constraints have been calculated from a single point at the centre of each site boundary

\*\* % Overlaps and Point Counts have been generated using the full extent of the site boundary of each site

\*\*\* In cases where % Overlap is 0 this means the constraint is **adjacent** to the site. Sites with no overlaps will be left blank

Site Name Land to the South of Hanthorpe Road, Morton

Site Area (ha) 2.4



Distance: 580m - Morton Conservation Area
% Overlap with Site Boundary (if any):
Distance: 3781m - Grimsthorpe Castle
% Overlap with Site Boundary (if any):
Distance: 159m - 146- Morton
No. of TPO's within Site Boundary (if any): 0
Distance: 565
% Overlap with Site Boundary (if any):
Distance: 568
% Overlap with Site Boundary (if any):
% Overlap with Site Boundary (if any): No Overlap with Grade 1 Agricultural Land
% Overlap with Site Boundary (if any): No Overlap with Grade 2 Agricultural Land
% Overlap with Site Boundary (if any): 100% - Overlap with Grade 3 Agricultural Land
% Overlap with Site Boundary (if any):
% Overlap with Site Boundary (if any):
Distance: 2336m
% Overlap with Site Boundary (if any):
% Overlap with Site Boundary (if any): Direct overlap with Source Protection Zones 2/2c and/or 3
Distance: 4007m - SKLP277
% Overlap with Site Boundary (if any):
Distance: 667m
No. of Shops within Site Boundary (if any): 0
Distance: 1399m
No. of Primary Schools within Site Boundary (if any): 0
Distance: 3354m
No. of Secondary Schools/Colleges within Site Boundary (if any): 0
Distance: 3054m
No. of Surgeries within Site Boundary (if any): 0
Distance: 3450m - Bourne Town Centre
% Overlap with Site Boundary (if any):
Distance: 525m - The Crescent Recreation Ground
% Overlap with Site Boundary (if any):
Distance: 133m
Distance: 133m Distance: 214m
Distance: 214m
Distance: 214m  No. of Bus Stops within Site Boundary (if any): 0
Distance: 214m

Notes:

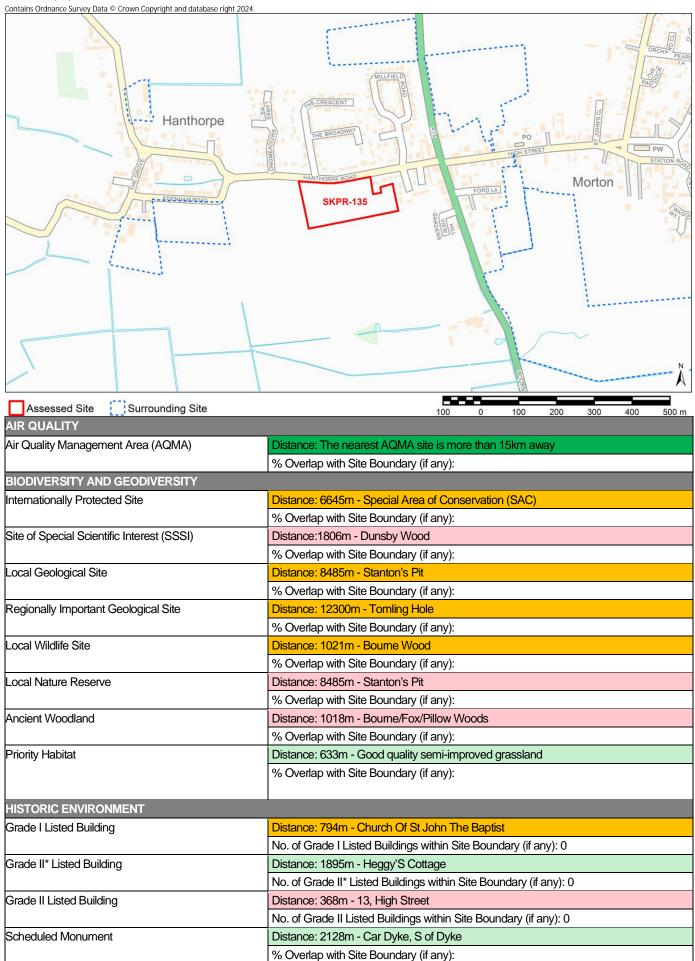
\* Distances from sites to constraints have been calculated from a single point at the centre of each site boundary

\*\* % Overlaps and Point Counts have been generated using the full extent of the site boundary of each site

\*\*\* In cases where % Overlap is 0 this means the constraint is **adjacent** to the site. Sites with no overlaps will be left blank

Site Name Land to the South of Edenham Road, Hanthorpe

Site Area (ha) 2



į	
Conservation Area	Distance: 172m - Morton Conservation Area
	% Overlap with Site Boundary (if any):
Registered Park and Garden	Distance: 4192m - Grimsthorpe Castle
	% Overlap with Site Boundary (if any):
LANDSCAPE	
Tree Preservation Order (TPO)	Distance: 334m - 165- Morton
	No. of TPO's within Site Boundary (if any): 0
Flood Zone 2	Distance: 388
	% Overlap with Site Boundary (if any):
Flood Zone 3	Distance: 395
	% Overlap with Site Boundary (if any):
LAND, SOIL, AND WATER RESOURCES	
Agricultural Land Classification – Grade I	% Overlap with Site Boundary (if any): No Overlap with Grade 1 Agricultural Land
Agricultural Land Classification – Grade II	% Overlap with Site Boundary (if any): No Overlap with Grade 2 Agricultural Land
Agricultural Land Classification – Grade III	% Overlap with Site Boundary (if any): 100% - Overlap with Grade 3 Agricultural Land
Mineral Safeguarding Area	% Overlap with Site Boundary (if any):
Mineral Consultation Area	% Overlap with Site Boundary (if any):
River	Distance: 1941m
	% Overlap with Site Boundary (if any):
Source Protection Zone	% Overlap with Site Boundary (if any): Direct overlap with Source Protection Zones 2/2c and/or 3
COMMUNITY WELLBEING	
Employment Site	Distance: 3839m - SKLP277
	% Overlap with Site Boundary (if any):
Primary Service - Shop	Distance: 258m
·	No. of Shops within Site Boundary (if any): 0
Primary Service – Primary School	Distance: 986m
	No. of Primary Schools within Site Boundary (if any): 0
Primary Service – Secondary School/College	Distance: 3251m
	No. of Secondary Schools/Colleges within Site Boundary (if any): 0
Primary Service – Surgery	Distance: 2998m
control Cangery	No. of Surgeries within Site Boundary (if any): 0
Town Centre	Distance: 3412m - Bourne Town Centre
Tomi Gonale	% Overlap with Site Boundary (if any):
Open Space	Distance: 302m
	% Overlap with Site Boundary (if any):
TRANSPORTATION	70 Overlap with one boardary (if arry).
Bus Route	Distance: 87m
Bus Stop	Distance: 269m
Stop	No. of Bus Stops within Site Boundary (if any): 0
Train Station	Distance: Train station further than 15kmm
Train Station	No. of Train Stations within Site Boundary (if any): 0
Public Right of Way (PROW)	Distance: 52m - Morton - subject to map modification order 30.09.99 LCC
r ublic night of vvay (FNOVV)	Distance. 3211 - Morton - Subject to map modification order 30.09.99 ECC

Notes:

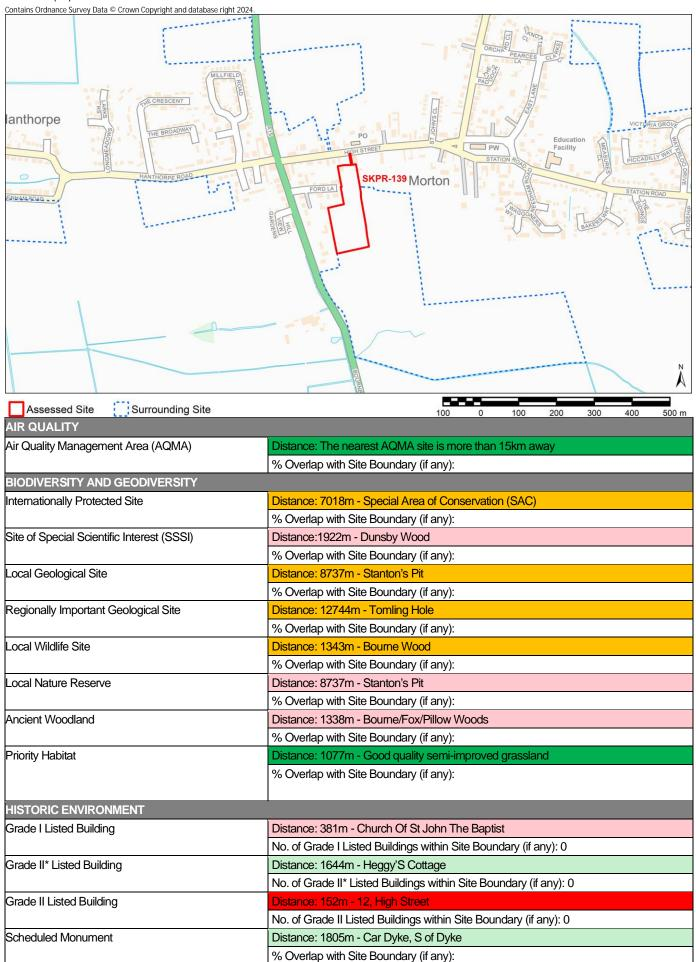
\* Distances from sites to constraints have been calculated from a single point at the centre of each site boundary

\*\* % Overlaps and Point Counts have been generated using the full extent of the site boundary of each site

\*\*\* In cases where % Overlap is 0 this means the constraint is **adjacent** to the site. Sites with no overlaps will be left blank

Site Name Land off Ford Lane, Morton, Bourne

Site Area (ha) 1.65



Conservation Area	Distance: 71m - Morton Conservation Area
	% Overlap with Site Boundary (if any): 18
Registered Park and Garden	Distance: 4619m - Grimsthorpe Castle
	% Overlap with Site Boundary (if any):
LANDSCAPE	
Tree Preservation Order (TPO)	Distance: 133m - 165- Morton
	No. of TPO's within Site Boundary (if any): 0
Flood Zone 2	Distance: 233
	% Overlap with Site Boundary (if any):
Flood Zone 3	Distance: 245
	% Overlap with Site Boundary (if any):
LAND, SOIL, AND WATER RESOURCES	
Agricultural Land Classification – Grade I	% Overlap with Site Boundary (if any): No Overlap with Grade 1 Agricultural Land
Agricultural Land Classification – Grade II	% Overlap with Site Boundary (if any): No Overlap with Grade 2 Agricultural Land
Agricultural Land Classification – Grade III	% Overlap with Site Boundary (if any): 100% - Overlap with Grade 3 Agricultural Land
Mineral Safeguarding Area	% Overlap with Site Boundary (if any):
Mineral Consultation Area	% Overlap with Site Boundary (if any):
River	Distance: 1496m
	% Overlap with Site Boundary (if any):
Source Protection Zone	% Overlap with Site Boundary (if any): Direct overlap with Source Protection Zones 2/2c
	and/or 3
COMMUNITY WELLBEING	
Employment Site	Distance: 3613m - SKLP277
	% Overlap with Site Boundary (if any):
Primary Service - Shop	Distance: 185m
	No. of Shops within Site Boundary (if any): 0
Primary Service – Primary School	Distance: 553m
	No. of Primary Schools within Site Boundary (if any): 0
Primary Service – Secondary School/College	Distance: 3104m
	No. of Secondary Schools/Colleges within Site Boundary (if any): 0
Primary Service – Surgery	Distance: 2908m
	No. of Surgeries within Site Boundary (if any): 0
Town Centre	Distance: 3332m - Bourne Town Centre
	% Overlap with Site Boundary (if any):
Open Space	Distance: 341m - Parish Church
	% Overlap with Site Boundary (if any):
TRANSPORTATION	
Bus Route	Distance: 133m
Bus Stop	Distance: 235m
	No. of Bus Stops within Site Boundary (if any): 0
Train Station	Distance: 14914m
	No. of Train Stations within Site Boundary (if any): 0
Public Right of Way (PROW)	Distance: 65m - Fp Parallel to High Street, Morton

Notes:

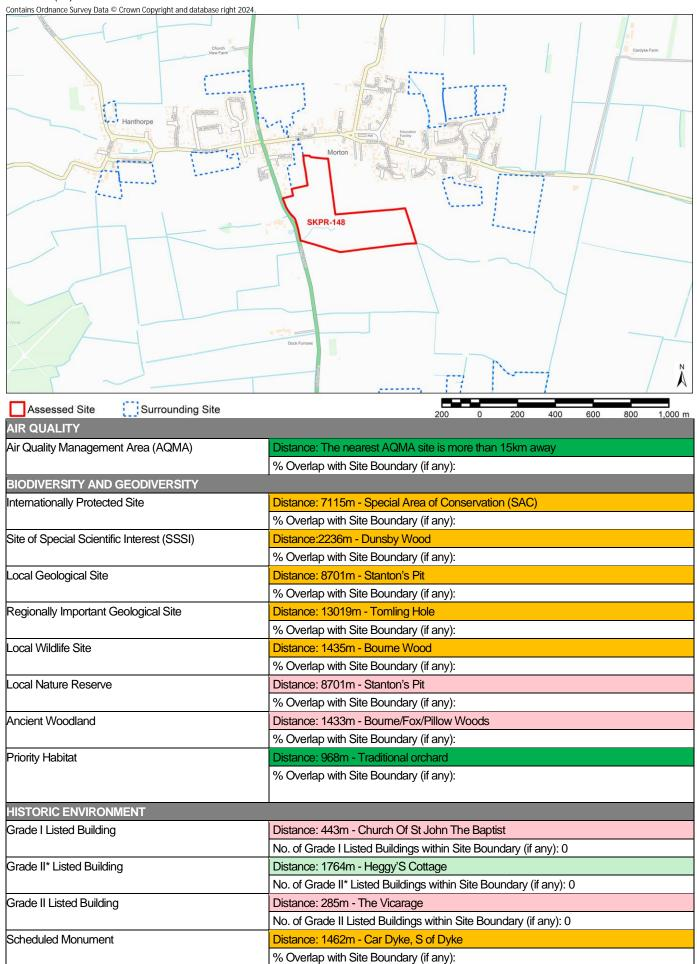
\* Distances from sites to constraints have been calculated from a single point at the centre of each site boundary

\*\* % Overlaps and Point Counts have been generated using the full extent of the site boundary of each site

\*\*\* In cases where % Overlap is 0 this means the constraint is **adjacent** to the site. Sites with no overlaps will be left blank

Site Name Land south of The Grange, High Street

Site Area (ha) 18.39



Distance: 178m - Morton Conservation Area
% Overlap with Site Boundary (if any): 0
Distance: 4807m - Grimsthorpe Castle
% Overlap with Site Boundary (if any):
Distance: 475m - 165- Morton
No. of TPO's within Site Boundary (if any): 0
Distance: 0
% Overlap with Site Boundary (if any): 43
Distance: 10
% Overlap with Site Boundary (if any): 38
% Overlap with Site Boundary (if any): No Overlap with Grade 1 Agricultural Land
% Overlap with Site Boundary (if any): 86% - Overlap with Grade 2 Agricultural Land
% Overlap with Site Boundary (if any): 14% - Overlap with Grade 3 Agricultural Land
% Overlap with Site Boundary (if any):
% Overlap with Site Boundary (if any):
Distance: 1225m
% Overlap with Site Boundary (if any):
% Overlap with Site Boundary (if any): Direct overlap with Source Protection Zones 2/2c and/or 3
Distance: 3290m - SKLP277
% Overlap with Site Boundary (if any):
Distance: 487m
No. of Shops within Site Boundary (if any): 0
Distance: 493m
No. of Primary Schools within Site Boundary (if any): 0
Distance: 2817m
No. of Secondary Schools/Colleges within Site Boundary (if any): 0
Distance: 2652m
No. of Surgeries within Site Boundary (if any): 0
Distance: 3079m - Bourne Town Centre
% Overlap with Site Boundary (if any):
Distance: 414m - Parish Church
% Overlap with Site Boundary (if any):
Distance: 295m
Distance: 428m
No. of Bus Stops within Site Boundary (if any): 0
Distance: 14666m
No. of Train Stations within Site Boundary (if any): 0
Distance: 9m - South of Morton

Notes:

\* Distances from sites to constraints have been calculated from a single point at the centre of each site boundary

\*\* % Overlaps and Point Counts have been generated using the full extent of the site boundary of each site

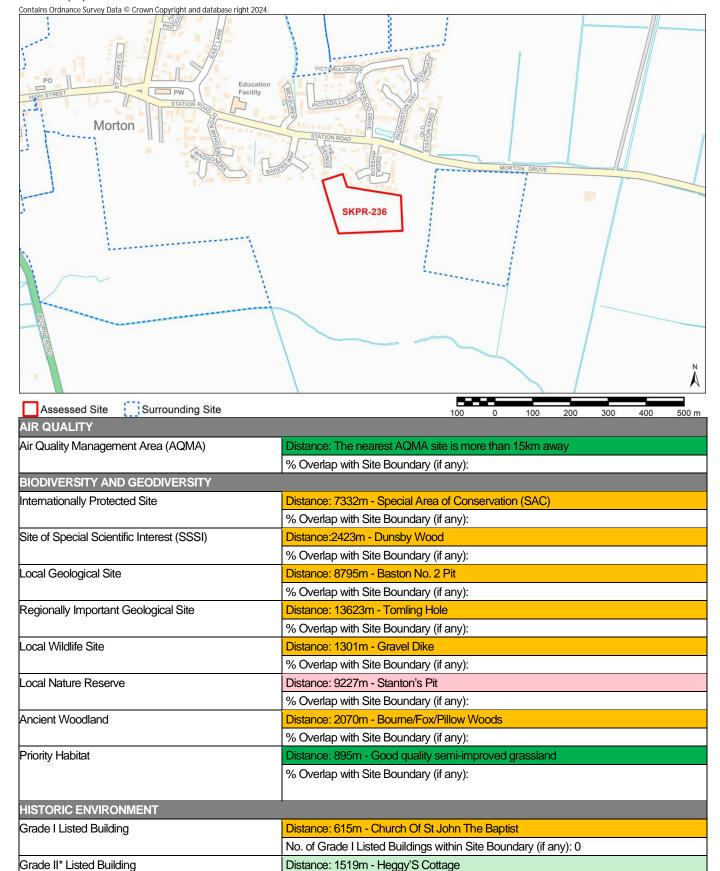
\*\*\* In cases where % Overlap is 0 this means the constraint is **adjacent** to the site. Sites with no overlaps will be left blank

Site Name Land off Rosehip Road, Morton

Site Area (ha) 2.2

Grade II Listed Building

Scheduled Monument



No. of Grade II\* Listed Buildings within Site Boundary (if any): 0

No. of Grade II Listed Buildings within Site Boundary (if any): 0

Distance: 555m - 2 Barns At Church Farmhouse

Distance: 1311m - Car Dyke, S of Dyke % Overlap with Site Boundary (if any):

Conservation Area	Distance: 448m - Morton Conservation Area
	% Overlap with Site Boundary (if any):
Registered Park and Garden	Distance: 5453m - Grimsthorpe Castle
	% Overlap with Site Boundary (if any):
LANDSCAPE	
Tree Preservation Order (TPO)	Distance: 178m - 290- Morton 52 Station Road
	No. of TPO's within Site Boundary (if any): 0
Flood Zone 2	Distance: 190
	% Overlap with Site Boundary (if any):
Flood Zone 3	Distance: 193
	% Overlap with Site Boundary (if any):
LAND, SOIL, AND WATER RESOURCES	
Agricultural Land Classification – Grade I	% Overlap with Site Boundary (if any): No Overlap with Grade 1 Agricultural Land
Agricultural Land Classification – Grade II	% Overlap with Site Boundary (if any): 100% - Overlap with Grade 2 Agricultural Land
Agricultural Land Classification – Grade III	% Overlap with Site Boundary (if any): No Overlap with Grade 3 Agricultural Land
Mineral Safeguarding Area	% Overlap with Site Boundary (if any):
Mineral Consultation Area	% Overlap with Site Boundary (if any):
River	Distance: 631m
	% Overlap with Site Boundary (if any):
Source Protection Zone	% Overlap with Site Boundary (if any): Direct overlap with Source Protection Zones 2/2c and/or 3
COMMUNITY WELLBEING	
Employment Site	Distance: 3235m - SKLP277
	% Overlap with Site Boundary (if any):
Primary Service - Shop	Distance: 906m
	No. of Shops within Site Boundary (if any): 0
Primary Service – Primary School	Distance: 426m
	No. of Primary Schools within Site Boundary (if any): 0
Primary Service – Secondary School/College	Distance: 2930m
	No. of Secondary Schools/Colleges within Site Boundary (if any): 0
Primary Service – Surgery	Distance: 2864m
	No. of Surgeries within Site Boundary (if any): 0
Town Centre	Distance: 3283m - Bourne Town Centre
	% Overlap with Site Boundary (if any):
Open Space	Distance: 186m
	% Overlap with Site Boundary (if any):
TRANSPORTATION	
Bus Route	Distance: 595m
Bus Stop	Distance: 189m
	No. of Bus Stops within Site Boundary (if any): 0
Train Station	Distance: 14039m
	No. of Train Stations within Site Boundary (if any): 0
Public Right of Way (PROW)	Distance: 83m - Fp south off Station Road to Fp19

Notes:

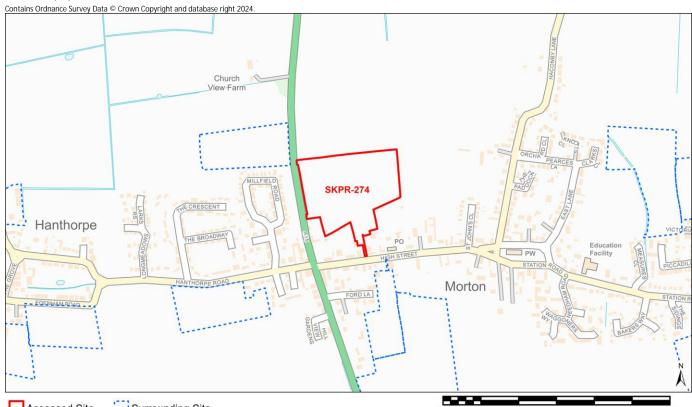
\* Distances from sites to constraints have been calculated from a single point at the centre of each site boundary

\*\* % Overlaps and Point Counts have been generated using the full extent of the site boundary of each site

\*\*\* In cases where % Overlap is 0 this means the constraint is **adjacent** to the site. Sites with no overlaps will be left blank

Site Name Folkingham Road Morton

Site Area (ha) 4.61



Assessed Site Surrounding Site	100 0 100 200 300 400 500 m
AIR QUALITY	
Air Quality Management Area (AQMA)	Distance: The nearest AQMA site is more than 15km away
	% Overlap with Site Boundary (if any):
BIODIVERSITY AND GEODIVERSITY	
nternationally Protected Site	Distance: 7102m - Special Area of Conservation (SAC)
	% Overlap with Site Boundary (if any):
Site of Special Scientific Interest (SSSI)	Distance:1567m - Dunsby Wood
	% Overlap with Site Boundary (if any):
Local Geological Site	Distance: 8943m - Stanton's Pit
	% Overlap with Site Boundary (if any):
Regionally Important Geological Site	Distance: 12598m - Tomling Hole
	% Overlap with Site Boundary (if any):
Local Wildlife Site	Distance: 1435m - Hanthorpe Road Verges
	% Overlap with Site Boundary (if any):
Local Nature Reserve	Distance: 8943m - Stanton's Pit
	% Overlap with Site Boundary (if any):
Ancient Woodland	Distance: 1482m - Bourne/Fox/Pillow Woods
	% Overlap with Site Boundary (if any):
Priority Habitat	Distance: 1040m - Good quality semi-improved grassland
	% Overlap with Site Boundary (if any):
HISTORIC ENVIRONMENT	
Grade I Listed Building	Distance: 462m - Church Of St John The Baptist
, and the second	No. of Grade I Listed Buildings within Site Boundary (if any): 0
Grade II* Listed Building	Distance: 1431m - Heggy'S Cottage
	No. of Grade II* Listed Buildings within Site Boundary (if any): 0
Grade II Listed Building	Distance: 173m - 19, High Street
	No. of Grade II Listed Buildings within Site Boundary (if any): 0
Scheduled Monument	Distance: 2137m - Car Dyke, S of Dyke
	% Overlap with Site Boundary (if any):

Conservation Area	Distance: 77m - Morton Conservation Area
	% Overlap with Site Boundary (if any): 8
Registered Park and Garden	Distance: 4607m - Grimsthorpe Castle
	% Overlap with Site Boundary (if any):
LANDSCAPE	
Tree Preservation Order (TPO)	Distance: 272m - 165- Morton
	No. of TPO's within Site Boundary (if any): 0
Flood Zone 2	Distance: 451
	% Overlap with Site Boundary (if any):
Flood Zone 3	Distance: 498
	% Overlap with Site Boundary (if any):
LAND, SOIL, AND WATER RESOURCES	
Agricultural Land Classification – Grade I	% Overlap with Site Boundary (if any): No Overlap with Grade 1 Agricultural Land
Agricultural Land Classification – Grade II	% Overlap with Site Boundary (if any): 0% - Overlap with Grade 2 Agricultural Land
Agricultural Land Classification – Grade III	% Overlap with Site Boundary (if any): 100% - Overlap with Grade 3 Agricultural Land
Mineral Safeguarding Area	% Overlap with Site Boundary (if any):
Mineral Consultation Area	% Overlap with Site Boundary (if any):
River	Distance: 1636m
	% Overlap with Site Boundary (if any):
Source Protection Zone	% Overlap with Site Boundary (if any): Direct overlap with Source Protection Zones 2/2c and/or 3
COMMUNITY WELLBEING	
Employment Site	Distance: 3965m - SKLP277
	% Overlap with Site Boundary (if any):
Primary Service - Shop	Distance: 196m
	No. of Shops within Site Boundary (if any): 0
Primary Service – Primary School	Distance: 664m
	No. of Primary Schools within Site Boundary (if any): 0
Primary Service – Secondary School/College	Distance: 3459m
	No. of Secondary Schools/Colleges within Site Boundary (if any): 0
Primary Service – Surgery	Distance: 3256m
	No. of Surgeries within Site Boundary (if any): 0
Town Centre	Distance: 3679m - Bourne Town Centre
	% Overlap with Site Boundary (if any):
Open Space	Distance: 141m
·	% Overlap with Site Boundary (if any):
TRANSPORTATION	
Bus Route	Distance: 130m
Bus Stop	Distance: 232m
·	No. of Bus Stops within Site Boundary (if any): 0
Train Station	Distance: Train station further than 15kmm
	No. of Train Stations within Site Boundary (if any): 0
Public Right of Way (PROW)	Distance: 80m - Fp joining 44/45 and 42
J , ( - ,	

Notes:

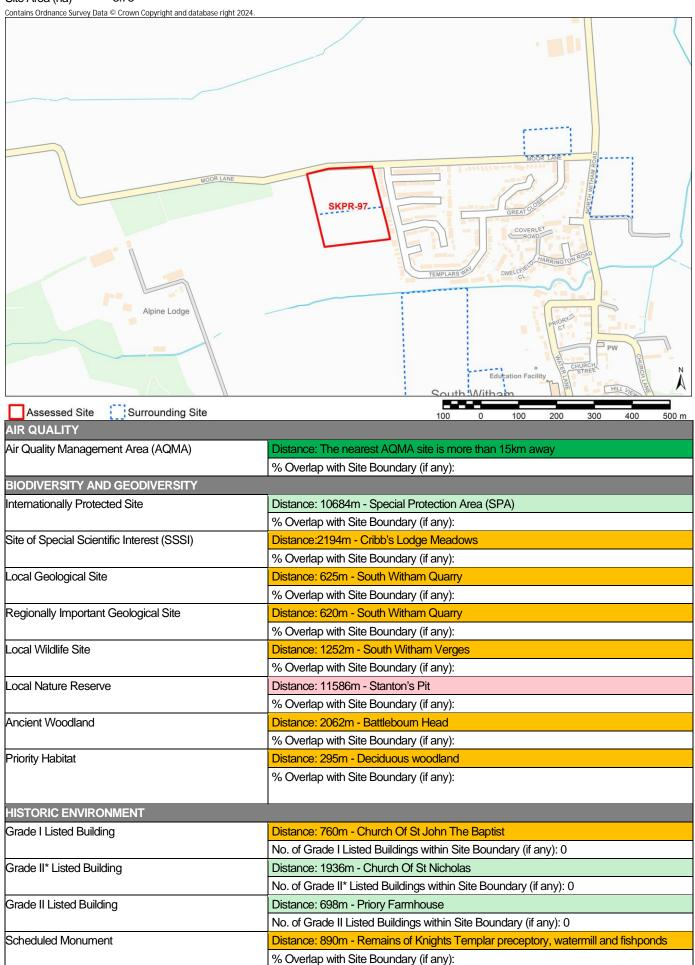
\* Distances from sites to constraints have been calculated from a single point at the centre of each site boundary

\*\* % Overlaps and Point Counts have been generated using the full extent of the site boundary of each site

\*\*\* In cases where % Overlap is 0 this means the constraint is **adjacent** to the site. Sites with no overlaps will be left blank

Site Name Land to South of Moor Lane, South Witham(Larger)

Site Area (ha) 3.75



Conservation Area	Distance: 624m - South Witham Conservation Area
	% Overlap with Site Boundary (if any):
Registered Park and Garden	Distance: 5683m - Easton Park
	% Overlap with Site Boundary (if any):
LANDSCAPE	
Tree Preservation Order (TPO)	Distance: 767m - 252- South Witham Water Lane
	No. of TPO's within Site Boundary (if any): 0
Flood Zone 2	Distance: 219
	% Overlap with Site Boundary (if any):
Flood Zone 3	Distance: 317
	% Overlap with Site Boundary (if any):
LAND, SOIL, AND WATER RESOURCES	
Agricultural Land Classification – Grade I	% Overlap with Site Boundary (if any): No Overlap with Grade 1 Agricultural Land
Agricultural Land Classification – Grade II	% Overlap with Site Boundary (if any): No Overlap with Grade 2 Agricultural Land
Agricultural Land Classification – Grade III	% Overlap with Site Boundary (if any): 100% - Overlap with Grade 3 Agricultural Land
Mineral Safeguarding Area	% Overlap with Site Boundary (if any): Limestone Mineral Safeguarding Area (100% Overlap), South Kesteven - Minerals Safeguarding Area (100% Overlap)
Mineral Consultation Area	% Overlap with Site Boundary (if any):
River	Distance: 218m
	% Overlap with Site Boundary (if any):
Source Protection Zone	% Overlap with Site Boundary (if any): No overlap with Source Protection Zones
COMMUNITY WELLBEING	
Employment Site	Distance: 12782m - SKLP323
	% Overlap with Site Boundary (if any):
Primary Service - Shop	Distance: 336m
	Distance: 336m  No. of Shops within Site Boundary (if any): 0
Primary Service - Shop  Primary Service - Primary School	Distance: 336m  No. of Shops within Site Boundary (if any): 0  Distance: 732m
Primary Service – Primary School	Distance: 336m  No. of Shops within Site Boundary (if any): 0  Distance: 732m  No. of Primary Schools within Site Boundary (if any): 0
	Distance: 336m  No. of Shops within Site Boundary (if any): 0  Distance: 732m  No. of Primary Schools within Site Boundary (if any): 0  Distance: 9445m
Primary Service – Primary School  Primary Service – Secondary School/College	Distance: 336m  No. of Shops within Site Boundary (if any): 0  Distance: 732m  No. of Primary Schools within Site Boundary (if any): 0  Distance: 9445m  No. of Secondary Schools/Colleges within Site Boundary (if any): 0
Primary Service – Primary School	Distance: 336m  No. of Shops within Site Boundary (if any): 0  Distance: 732m  No. of Primary Schools within Site Boundary (if any): 0  Distance: 9445m  No. of Secondary Schools/Colleges within Site Boundary (if any): 0  Distance: 4463m
Primary Service – Primary School  Primary Service – Secondary School/College  Primary Service – Surgery	Distance: 336m  No. of Shops within Site Boundary (if any): 0  Distance: 732m  No. of Primary Schools within Site Boundary (if any): 0  Distance: 9445m  No. of Secondary Schools/Colleges within Site Boundary (if any): 0  Distance: 4463m  No. of Surgeries within Site Boundary (if any): 0
Primary Service – Primary School  Primary Service – Secondary School/College	Distance: 336m  No. of Shops within Site Boundary (if any): 0  Distance: 732m  No. of Primary Schools within Site Boundary (if any): 0  Distance: 9445m  No. of Secondary Schools/Colleges within Site Boundary (if any): 0  Distance: 4463m  No. of Surgeries within Site Boundary (if any): 0  Distance: 0
Primary Service – Primary School  Primary Service – Secondary School/College  Primary Service – Surgery  Town Centre	Distance: 336m  No. of Shops within Site Boundary (if any): 0  Distance: 732m  No. of Primary Schools within Site Boundary (if any): 0  Distance: 9445m  No. of Secondary Schools/Colleges within Site Boundary (if any): 0  Distance: 4463m  No. of Surgeries within Site Boundary (if any): 0  Distance: 0  % Overlap with Site Boundary (if any):
Primary Service – Primary School  Primary Service – Secondary School/College  Primary Service – Surgery	Distance: 336m  No. of Shops within Site Boundary (if any): 0  Distance: 732m  No. of Primary Schools within Site Boundary (if any): 0  Distance: 9445m  No. of Secondary Schools/Colleges within Site Boundary (if any): 0  Distance: 4463m  No. of Surgeries within Site Boundary (if any): 0  Distance: 0  % Overlap with Site Boundary (if any):  Distance: 284m - Great Close Recreation Ground
Primary Service – Primary School  Primary Service – Secondary School/College  Primary Service – Surgery  Town Centre  Open Space	Distance: 336m  No. of Shops within Site Boundary (if any): 0  Distance: 732m  No. of Primary Schools within Site Boundary (if any): 0  Distance: 9445m  No. of Secondary Schools/Colleges within Site Boundary (if any): 0  Distance: 4463m  No. of Surgeries within Site Boundary (if any): 0  Distance: 0  % Overlap with Site Boundary (if any):
Primary Service – Primary School  Primary Service – Secondary School/College  Primary Service – Surgery  Town Centre  Open Space  TRANSPORTATION	Distance: 336m  No. of Shops within Site Boundary (if any): 0  Distance: 732m  No. of Primary Schools within Site Boundary (if any): 0  Distance: 9445m  No. of Secondary Schools/Colleges within Site Boundary (if any): 0  Distance: 4463m  No. of Surgeries within Site Boundary (if any): 0  Distance: 0  % Overlap with Site Boundary (if any):  Distance: 284m - Great Close Recreation Ground  % Overlap with Site Boundary (if any):
Primary Service – Primary School  Primary Service – Secondary School/College  Primary Service – Surgery  Town Centre  Open Space  TRANSPORTATION  Bus Route	Distance: 336m  No. of Shops within Site Boundary (if any): 0  Distance: 732m  No. of Primary Schools within Site Boundary (if any): 0  Distance: 9445m  No. of Secondary Schools/Colleges within Site Boundary (if any): 0  Distance: 4463m  No. of Surgeries within Site Boundary (if any): 0  Distance: 0  % Overlap with Site Boundary (if any):  Distance: 284m - Great Close Recreation Ground  % Overlap with Site Boundary (if any):  Distance: 566m
Primary Service – Primary School  Primary Service – Secondary School/College  Primary Service – Surgery  Town Centre  Open Space  TRANSPORTATION	Distance: 336m  No. of Shops within Site Boundary (if any): 0  Distance: 732m  No. of Primary Schools within Site Boundary (if any): 0  Distance: 9445m  No. of Secondary Schools/Colleges within Site Boundary (if any): 0  Distance: 4463m  No. of Surgeries within Site Boundary (if any): 0  Distance: 0  % Overlap with Site Boundary (if any):  Distance: 284m - Great Close Recreation Ground  % Overlap with Site Boundary (if any):  Distance: 566m  Distance: 121m
Primary Service – Primary School  Primary Service – Secondary School/College  Primary Service – Surgery  Town Centre  Open Space  TRANSPORTATION  Bus Route  Bus Stop	Distance: 336m  No. of Shops within Site Boundary (if any): 0  Distance: 732m  No. of Primary Schools within Site Boundary (if any): 0  Distance: 9445m  No. of Secondary Schools/Colleges within Site Boundary (if any): 0  Distance: 4463m  No. of Surgeries within Site Boundary (if any): 0  Distance: 0  % Overlap with Site Boundary (if any):  Distance: 284m - Great Close Recreation Ground  % Overlap with Site Boundary (if any):  Distance: 566m  Distance: 566m  Distance: 121m  No. of Bus Stops within Site Boundary (if any): 0
Primary Service – Primary School  Primary Service – Secondary School/College  Primary Service – Surgery  Town Centre  Open Space  TRANSPORTATION  Bus Route	Distance: 336m  No. of Shops within Site Boundary (if any): 0  Distance: 732m  No. of Primary Schools within Site Boundary (if any): 0  Distance: 9445m  No. of Secondary Schools/Colleges within Site Boundary (if any): 0  Distance: 4463m  No. of Surgeries within Site Boundary (if any): 0  Distance: 0  % Overlap with Site Boundary (if any):  Distance: 284m - Great Close Recreation Ground  % Overlap with Site Boundary (if any):  Distance: 566m  Distance: 121m  No. of Bus Stops within Site Boundary (if any): 0  Distance: 11054m
Primary Service – Primary School  Primary Service – Secondary School/College  Primary Service – Surgery  Town Centre  Open Space  TRANSPORTATION  Bus Route  Bus Stop	Distance: 336m  No. of Shops within Site Boundary (if any): 0  Distance: 732m  No. of Primary Schools within Site Boundary (if any): 0  Distance: 9445m  No. of Secondary Schools/Colleges within Site Boundary (if any): 0  Distance: 4463m  No. of Surgeries within Site Boundary (if any): 0  Distance: 0  % Overlap with Site Boundary (if any):  Distance: 284m - Great Close Recreation Ground  % Overlap with Site Boundary (if any):  Distance: 566m  Distance: 566m  Distance: 121m  No. of Bus Stops within Site Boundary (if any): 0

Notes:

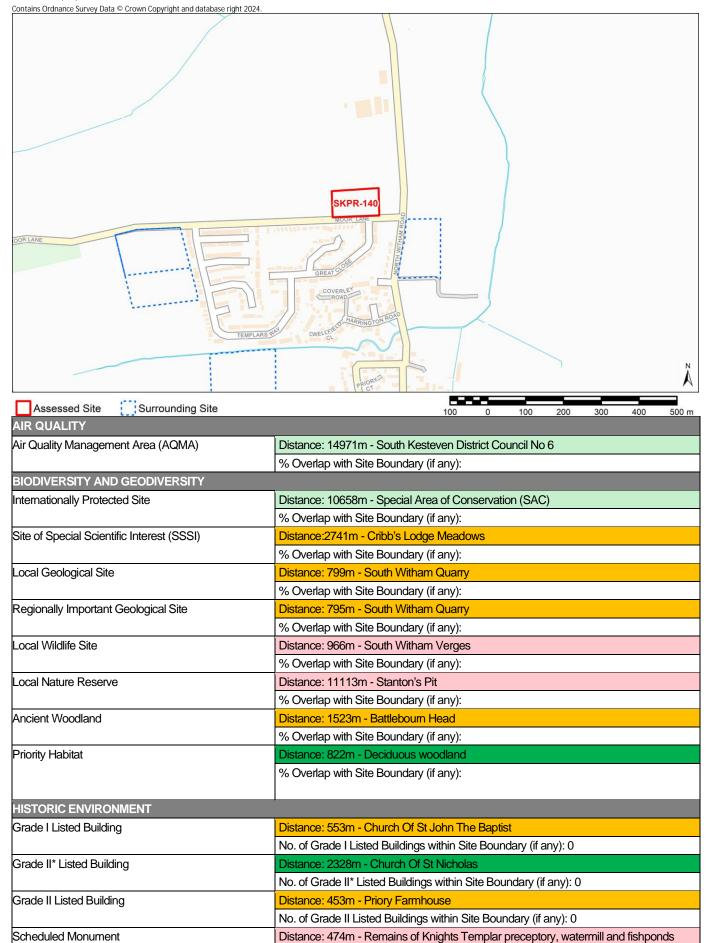
\* Distances from sites to constraints have been calculated from a single point at the centre of each site boundary

\*\* % Overlaps and Point Counts have been generated using the full extent of the site boundary of each site

<sup>\*\*\*</sup> In cases where % Overlap is 0 this means the constraint is **adjacent** to the site. Sites with no overlaps will be left blank

Site Name Moor Lane, South Witham

Site Area (ha) 0.89



% Overlap with Site Boundary (if any):

Conservation Area	Distance: 378m - South Witham Conservation Area
OURSELVALIOTI ATEA	% Overlap with Site Boundary (if any):
Registered Park and Garden	Distance: 5460m - Easton Park
registered Fairk and Garden	% Overlap with Site Boundary (if any):
LANDSCAPE	70 Overlap with Oite Boundary (ii arry).
Tree Preservation Order (TPO)	Distance: 618m - 252- South Witham Water Lane
The Tree valiet ender (11 e)	No. of TPO's within Site Boundary (if any): 0
	The St. II Committee Boundary (in any).
Flood Zone 2	Distance: 307
	% Overlap with Site Boundary (if any):
Flood Zone 3	Distance: 337
	% Overlap with Site Boundary (if any):
LAND, SOIL, AND WATER RESOURCES	7. Cronap man one Dominany (i. any).
Agricultural Land Classification – Grade I	% Overlap with Site Boundary (if any): No Overlap with Grade 1 Agricultural Land
Agricultural Land Classification – Grade II	% Overlap with Site Boundary (if any): No Overlap with Grade 2 Agricultural Land
Agricultural Land Classification – Grade III	% Overlap with Site Boundary (if any): 100% - Overlap with Grade 3 Agricultural Land
Mineral Safeguarding Area	% Overlap with Site Boundary (if any): Limestone Mineral Safeguarding Area (100%
Thin Sai Sai Sgual and gruss	Overlap)
Mineral Consultation Area	% Overlap with Site Boundary (if any):
River	Distance: 337m
	% Overlap with Site Boundary (if any):
Source Protection Zone	% Overlap with Site Boundary (if any): No overlap with Source Protection Zones
COMMUNITY WELLBEING	
	Distance: 12623m - SKLP323
COMMUNITY WELLBEING	
COMMUNITY WELLBEING	Distance: 12623m - SKLP323
COMMUNITY WELLBEING Employment Site	Distance: 12623m - SKLP323 % Overlap with Site Boundary (if any):
COMMUNITY WELLBEING Employment Site	Distance: 12623m - SKLP323 % Overlap with Site Boundary (if any): Distance: 277m
COMMUNITY WELLBEING Employment Site  Primary Service - Shop	Distance: 12623m - SKLP323  % Overlap with Site Boundary (if any): Distance: 277m  No. of Shops within Site Boundary (if any): 0  Distance: 649m  No. of Primary Schools within Site Boundary (if any): 0
COMMUNITY WELLBEING Employment Site  Primary Service - Shop	Distance: 12623m - SKLP323  % Overlap with Site Boundary (if any): Distance: 277m  No. of Shops within Site Boundary (if any): 0 Distance: 649m
COMMUNITY WELLBEING Employment Site  Primary Service - Shop  Primary Service - Primary School	Distance: 12623m - SKLP323  % Overlap with Site Boundary (if any): Distance: 277m  No. of Shops within Site Boundary (if any): 0  Distance: 649m  No. of Primary Schools within Site Boundary (if any): 0
COMMUNITY WELLBEING Employment Site  Primary Service - Shop  Primary Service - Primary School	Distance: 12623m - SKLP323 % Overlap with Site Boundary (if any): Distance: 277m No. of Shops within Site Boundary (if any): 0 Distance: 649m No. of Primary Schools within Site Boundary (if any): 0 Distance: 8907m
COMMUNITY WELLBEING  Employment Site  Primary Service - Shop  Primary Service - Primary School  Primary Service - Secondary School/College	Distance: 12623m - SKLP323  % Overlap with Site Boundary (if any): Distance: 277m  No. of Shops within Site Boundary (if any): 0  Distance: 649m  No. of Primary Schools within Site Boundary (if any): 0  Distance: 8907m  No. of Secondary Schools/Colleges within Site Boundary (if any): 0
COMMUNITY WELLBEING  Employment Site  Primary Service - Shop  Primary Service - Primary School  Primary Service - Secondary School/College	Distance: 12623m - SKLP323 % Overlap with Site Boundary (if any): Distance: 277m No. of Shops within Site Boundary (if any): 0 Distance: 649m No. of Primary Schools within Site Boundary (if any): 0 Distance: 8907m No. of Secondary Schools/Colleges within Site Boundary (if any): 0 Distance: 4199m No. of Surgeries within Site Boundary (if any): 0 Distance: 0
COMMUNITY WELLBEING Employment Site  Primary Service - Shop  Primary Service - Primary School  Primary Service - Secondary School/College  Primary Service - Surgery	Distance: 12623m - SKLP323 % Overlap with Site Boundary (if any): Distance: 277m No. of Shops within Site Boundary (if any): 0 Distance: 649m No. of Primary Schools within Site Boundary (if any): 0 Distance: 8907m No. of Secondary Schools/Colleges within Site Boundary (if any): 0 Distance: 4199m No. of Surgeries within Site Boundary (if any): 0
COMMUNITY WELLBEING Employment Site  Primary Service - Shop  Primary Service - Primary School  Primary Service - Secondary School/College  Primary Service - Surgery	Distance: 12623m - SKLP323 % Overlap with Site Boundary (if any): Distance: 277m No. of Shops within Site Boundary (if any): 0 Distance: 649m No. of Primary Schools within Site Boundary (if any): 0 Distance: 8907m No. of Secondary Schools/Colleges within Site Boundary (if any): 0 Distance: 4199m No. of Surgeries within Site Boundary (if any): 0 Distance: 0
COMMUNITY WELLBEING  Employment Site  Primary Service - Shop  Primary Service - Primary School  Primary Service - Secondary School/College  Primary Service - Surgery  Town Centre  Open Space	Distance: 12623m - SKLP323 % Overlap with Site Boundary (if any): Distance: 277m No. of Shops within Site Boundary (if any): 0 Distance: 649m No. of Primary Schools within Site Boundary (if any): 0 Distance: 8907m No. of Secondary Schools/Colleges within Site Boundary (if any): 0 Distance: 4199m No. of Surgeries within Site Boundary (if any): 0 Distance: 0 % Overlap with Site Boundary (if any):
COMMUNITY WELLBEING  Employment Site  Primary Service - Shop  Primary Service - Primary School  Primary Service - Secondary School/College  Primary Service - Surgery  Town Centre  Open Space  TRANSPORTATION	Distance: 12623m - SKLP323 % Overlap with Site Boundary (if any): Distance: 277m No. of Shops within Site Boundary (if any): 0 Distance: 649m No. of Primary Schools within Site Boundary (if any): 0 Distance: 8907m No. of Secondary Schools/Colleges within Site Boundary (if any): 0 Distance: 4199m No. of Surgeries within Site Boundary (if any): 0 Distance: 0 % Overlap with Site Boundary (if any): Distance: 90m - New Cemetery % Overlap with Site Boundary (if any):
COMMUNITY WELLBEING  Employment Site  Primary Service - Shop  Primary Service - Primary School  Primary Service - Secondary School/College  Primary Service - Surgery  Town Centre  Open Space  TRANSPORTATION  Bus Route	Distance: 12623m - SKLP323 % Overlap with Site Boundary (if any): Distance: 277m No. of Shops within Site Boundary (if any): 0 Distance: 649m No. of Primary Schools within Site Boundary (if any): 0 Distance: 8907m No. of Secondary Schools/Colleges within Site Boundary (if any): 0 Distance: 4199m No. of Surgeries within Site Boundary (if any): 0 Distance: 0 % Overlap with Site Boundary (if any): Distance: 90m - New Cemetery % Overlap with Site Boundary (if any):
COMMUNITY WELLBEING  Employment Site  Primary Service - Shop  Primary Service - Primary School  Primary Service - Secondary School/College  Primary Service - Surgery  Town Centre  Open Space  TRANSPORTATION	Distance: 12623m - SKLP323 % Overlap with Site Boundary (if any):  Distance: 277m  No. of Shops within Site Boundary (if any): 0  Distance: 649m  No. of Primary Schools within Site Boundary (if any): 0  Distance: 8907m  No. of Secondary Schools/Colleges within Site Boundary (if any): 0  Distance: 4199m  No. of Surgeries within Site Boundary (if any): 0  Distance: 0 % Overlap with Site Boundary (if any):  Distance: 90m - New Cemetery % Overlap with Site Boundary (if any):  Distance: 111m  Distance: 169m
COMMUNITY WELLBEING  Employment Site  Primary Service - Shop  Primary Service - Primary School  Primary Service - Secondary School/College  Primary Service - Surgery  Town Centre  Open Space  TRANSPORTATION  Bus Route  Bus Stop	Distance: 12623m - SKLP323 % Overlap with Site Boundary (if any): Distance: 277m No. of Shops within Site Boundary (if any): 0 Distance: 649m No. of Primary Schools within Site Boundary (if any): 0 Distance: 8907m No. of Secondary Schools/Colleges within Site Boundary (if any): 0 Distance: 4199m No. of Surgeries within Site Boundary (if any): 0 Distance: 0 % Overlap with Site Boundary (if any): Distance: 90m - New Cemetery % Overlap with Site Boundary (if any): Distance: 111m Distance: 169m No. of Bus Stops within Site Boundary (if any): 0
COMMUNITY WELLBEING  Employment Site  Primary Service - Shop  Primary Service - Primary School  Primary Service - Secondary School/College  Primary Service - Surgery  Town Centre  Open Space  TRANSPORTATION  Bus Route	Distance: 12623m - SKLP323 % Overlap with Site Boundary (if any): Distance: 277m No. of Shops within Site Boundary (if any): 0 Distance: 649m No. of Primary Schools within Site Boundary (if any): 0 Distance: 8907m No. of Secondary Schools/Colleges within Site Boundary (if any): 0 Distance: 4199m No. of Surgeries within Site Boundary (if any): 0 Distance: 0 % Overlap with Site Boundary (if any): Distance: 90m - New Cemetery % Overlap with Site Boundary (if any): Distance: 111m Distance: 169m No. of Bus Stops within Site Boundary (if any): 0 Distance: 11599m
COMMUNITY WELLBEING  Employment Site  Primary Service - Shop  Primary Service - Primary School  Primary Service - Secondary School/College  Primary Service - Surgery  Town Centre  Open Space  TRANSPORTATION  Bus Route  Bus Stop	Distance: 12623m - SKLP323 % Overlap with Site Boundary (if any): Distance: 277m No. of Shops within Site Boundary (if any): 0 Distance: 649m No. of Primary Schools within Site Boundary (if any): 0 Distance: 8907m No. of Secondary Schools/Colleges within Site Boundary (if any): 0 Distance: 4199m No. of Surgeries within Site Boundary (if any): 0 Distance: 0 % Overlap with Site Boundary (if any): Distance: 90m - New Cemetery % Overlap with Site Boundary (if any): Distance: 111m Distance: 169m No. of Bus Stops within Site Boundary (if any): 0

Notes:

\* Distances from sites to constraints have been calculated from a single point at the centre of each site boundary

\*\* % Overlaps and Point Counts have been generated using the full extent of the site boundary of each site

<sup>\*\*\*</sup> In cases where % Overlap is 0 this means the constraint is **adjacent** to the site. Sites with no overlaps will be left blank

Site Name Land north of Mill Lane / High Street, South Witham.

Site Area (ha) 5.97



Assessed Site Surrounding Site	100 0 100 200 300 400 500 m
AIR QUALITY	100 0 100 200 300 400 300 H
Air Quality Management Area (AQMA)	Distance: The nearest AQMA site is more than 15km away
	% Overlap with Site Boundary (if any):
BIODIVERSITY AND GEODIVERSITY	
Internationally Protected Site	Distance: 10339m - Special Protection Area (SPA)
	% Overlap with Site Boundary (if any):
Site of Special Scientific Interest (SSSI)	Distance:2261m - Cribb's Lodge Meadows
	% Overlap with Site Boundary (if any):
Local Geological Site	Distance: 197m - South Witham Quarry
	% Overlap with Site Boundary (if any):
Regionally Important Geological Site	Distance: 193m - South Witham Quarry
	% Overlap with Site Boundary (if any):
Local Wildlife Site	Distance: 883m - South Witham Verges
	% Overlap with Site Boundary (if any):
Local Nature Reserve	Distance: 11276m - Stanton's Pit
	% Overlap with Site Boundary (if any):
Ancient Woodland	Distance: 1912m - Battlebourn Head
	% Overlap with Site Boundary (if any):
Priority Habitat	Distance: 451m - Deciduous woodland
	% Overlap with Site Boundary (if any):
HISTORIC ENVIRONMENT	
Grade I Listed Building	Distance: 436m - Church Of St John The Baptist
	No. of Grade I Listed Buildings within Site Boundary (if any): 0
Grade II* Listed Building	Distance: 1687m - Church Of St Nicholas
	No. of Grade II* Listed Buildings within Site Boundary (if any): 0
Grade II Listed Building	Distance: 386m - 39 And 41, High Street
	No. of Grade II Listed Buildings within Site Boundary (if any): 0
Scheduled Monument	Distance: 1108m - Remains of Knights Templar preceptory, watermill and fishponds
	% Overlap with Site Boundary (if any):

Conservation Area	Distance: 331m - South Witham Conservation Area
CONSCIVATION TO A	% Overlap with Site Boundary (if any):
Registered Park and Garden	Distance: 6044m - Exton Park
regional and Gardon	% Overlap with Site Boundary (if any):
LANDSCAPE	70 evenup wat elle Bearladiy (il dily).
Tree Preservation Order (TPO)	Distance: 368m - 252- South Witham Water Lane
(,	No. of TPO's within Site Boundary (if any): 0
Flood Zone 2	Distance: 168
	% Overlap with Site Boundary (if any): 3
Flood Zone 3	Distance: 178
	% Overlap with Site Boundary (if any): 0
LAND, SOIL, AND WATER RESOURCES	
Agricultural Land Classification – Grade I	% Overlap with Site Boundary (if any): No Overlap with Grade 1 Agricultural Land
Agricultural Land Classification – Grade II	% Overlap with Site Boundary (if any): No Overlap with Grade 2 Agricultural Land
Agricultural Land Classification – Grade III	% Overlap with Site Boundary (if any): 100% - Overlap with Grade 3 Agricultural Land
Mineral Safeguarding Area	% Overlap with Site Boundary (if any): Limestone Mineral Safeguarding Area (100% Overlap), South Kesteven - Minerals Safeguarding Area (100% Overlap)
Mineral Consultation Area	% Overlap with Site Boundary (if any):
River	Distance: 159m
	% Overlap with Site Boundary (if any): 6
Source Protection Zone	% Overlap with Site Boundary (if any): Direct overlap with Source Protection Zones 2/2c and/or 3
COMMUNITY WELLBEING	
Employment Site	Distance: 13187m - SKLP323
	% Overlap with Site Boundary (if any):
Primary Service - Shop	Distance: 374m
	No. of Shops within Site Boundary (if any): 0
Primary Service – Primary School	Distance: 330m
	No. of Primary Schools within Site Boundary (if any): 0
Primary Service – Secondary School/College	Distance: 9466m
	No. of Secondary Schools/Colleges within Site Boundary (if any): 0
Primary Service – Surgery	Distance: 4810m
	No. of Surgeries within Site Boundary (if any): 0
Town Centre	Distance: 0
	% Overlap with Site Boundary (if any):
Open Space	Distance: 84m - Water Lane Recreation Ground
TRANSPORTATION	% Overlap with Site Boundary (if any): 0
Bus Route	Distance: 319m
Bus Stop	Distance: 381m
	No. of Bus Stops within Site Boundary (if any): 0
Train Station	Distance: 11239m
Train Caucit	No. of Train Stations within Site Boundary (if any): 0
Public Right of Way (PROW)	Distance: 180m - South Witham
i dono ragin di vvay (i radvv)	Distance. 10011 Godat Withdiff

Notes:

\* Distances from sites to constraints have been calculated from a single point at the centre of each site boundary

\*\* % Overlaps and Point Counts have been generated using the full extent of the site boundary of each site

<sup>\*\*\*</sup> In cases where % Overlap is 0 this means the constraint is **adjacent** to the site. Sites with no overlaps will be left blank

Site Name Land east of North Witham Road. South Witham.

Site Area (ha) 1.56



Edi	Pratrion Faculty 12
Assessed Site Surrounding Site	100 0 100 200 300 400 500 m
AIR QUALITY	
Air Quality Management Area (AQMA)	Distance: The nearest AQMA site is more than 15km away
	% Overlap with Site Boundary (if any):
BIODIVERSITY AND GEODIVERSITY	
Internationally Protected Site	Distance: 10492m - Special Area of Conservation (SAC)
	% Overlap with Site Boundary (if any):
Site of Special Scientific Interest (SSSI)	Distance:2851m - Cribb's Lodge Meadows
	% Overlap with Site Boundary (if any):
Local Geological Site	Distance: 760m - South Witham Quarry
	% Overlap with Site Boundary (if any):
Regionally Important Geological Site	Distance: 757m - South Witham Quarry
	% Overlap with Site Boundary (if any):
Local Wildlife Site	Distance: 768m - South Witham Verges
	% Overlap with Site Boundary (if any):
Local Nature Reserve	Distance: 10915m - Stanton's Pit
	% Overlap with Site Boundary (if any):
Ancient Woodland	Distance: 1361m - Battlebourn Head
	% Overlap with Site Boundary (if any):
Priority Habitat	Distance: 745m - Deciduous woodland
	% Overlap with Site Boundary (if any):
HISTORIC ENVIRONMENT	
Grade I Listed Building	Distance: 414m - Church Of St John The Baptist
	No. of Grade I Listed Buildings within Site Boundary (if any): 0
Grade II* Listed Building	Distance: 2326m - Church Of St Nicholas
	No. of Grade II* Listed Buildings within Site Boundary (if any): 0
Grade II Listed Building	Distance: 316m - 14, Church Street
	No. of Grade II Listed Buildings within Site Boundary (if any): 0
Scheduled Monument	Distance: 591m - Remains of Knights Templar preceptory, watermill and fishponds
	% Overlap with Site Boundary (if any):

Conservation Area	Distance: 247m - South Witham Conservation Area
Conservation Area	% Overlap with Site Boundary (if any):
Pegistered Park and Garden	Distance: 5576m - Easton Park
Registered Park and Garden	
LANDSCAPE	% Overlap with Site Boundary (if any):
	Distance: 463m - 252- South Witham Water Lane
Tree Preservation Order (TPO)	
	No. of TPO's within Site Boundary (if any): 0
Flood Zono 2	Distance: 121
Flood Zone 2	
Flood Zone 3	% Overlap with Site Boundary (if any):
	Distance: 125
LAND COULAND WATER RECOURSES	% Overlap with Site Boundary (if any):
LAND, SOIL, AND WATER RESOURCES	
Agricultural Land Classification – Grade I	% Overlap with Site Boundary (if any): No Overlap with Grade 1 Agricultural Land
Agricultural Land Classification – Grade II	% Overlap with Site Boundary (if any): No Overlap with Grade 2 Agricultural Land
Agricultural Land Classification – Grade III	% Overlap with Site Boundary (if any): 100% - Overlap with Grade 3 Agricultural Land
Mineral Safeguarding Area	% Overlap with Site Boundary (if any): Limestone Mineral Safeguarding Area (100% Overlap)
Mineral Consultation Area	% Overlap with Site Boundary (if any):
River	Distance: 173m
	% Overlap with Site Boundary (if any):
Source Protection Zone	% Overlap with Site Boundary (if any): No overlap with Source Protection Zones
COMMUNITY WELLBEING	
Employment Site	Distance: 12754m - SKLP323
	% Overlap with Site Boundary (if any):
Primary Service - Shop	Distance: 374m
	No. of Shops within Site Boundary (if any): 0
Primary Service – Primary School	Distance: 546m
	No. of Primary Schools within Site Boundary (if any): 0
Primary Service – Secondary School/College	Distance: 8827m
	No. of Secondary Schools/Colleges within Site Boundary (if any): 0
Primary Service – Surgery	Distance: 4303m
	No. of Surgeries within Site Boundary (if any): 0
Town Centre	Distance: 0
	% Overlap with Site Boundary (if any):
Open Space	Distance: 67m - New Cemetery
	% Overlap with Site Boundary (if any):
TRANSPORTATION	
Bus Route	Distance: 55m
Bus Stop	Distance: 53m
	No. of Bus Stops within Site Boundary (if any): 0
Train Station	Distance: 11755m
	No. of Train Stations within Site Boundary (if any): 0
Public Right of Way (PROW)	Distance: 71m - Fp from North Witham to South Witham through Temple Hill
r ublic riigili oi vvay (r riovv)	

Notes:

\* Distances from sites to constraints have been calculated from a single point at the centre of each site boundary

\*\* % Overlaps and Point Counts have been generated using the full extent of the site boundary of each site

<sup>\*\*\*</sup> In cases where % Overlap is 0 this means the constraint is **adjacent** to the site. Sites with no overlaps will be left blank

Site Name Land north of Broadgate Road. South Witham.

Site Area (ha) 3.58



Assessed Site Surrounding Site	100 0 100 200 300 400 500 m
AIR QUALITY	
Air Quality Management Area (AQMA)	Distance: The nearest AQMA site is more than 15km away
	% Overlap with Site Boundary (if any):
BIODIVERSITY AND GEODIVERSITY	
Internationally Protected Site	Distance: 10221m - Special Area of Conservation (SAC)
	% Overlap with Site Boundary (if any):
Site of Special Scientific Interest (SSSI)	Distance:2939m - Porter's Lodge Meadows
	% Overlap with Site Boundary (if any):
Local Geological Site	Distance: 739m - South Witham Quarry
	% Overlap with Site Boundary (if any):
Regionally Important Geological Site	Distance: 741m - South Witham Quarry
	% Overlap with Site Boundary (if any):
Local Wildlife Site	Distance: 114m - South Witham Verges
	% Overlap with Site Boundary (if any): 0
Local Nature Reserve	Distance: 10473m - Stanton's Pit
	% Overlap with Site Boundary (if any):
Ancient Woodland	Distance: 1214m - Battlebourn Head
	% Overlap with Site Boundary (if any):
Priority Habitat	Distance: 133m - Good quality semi-improved grassland
	% Overlap with Site Boundary (if any):
HISTORIC ENVIRONMENT	
Grade I Listed Building	Distance: 393m - Church Of St John The Baptist
	No. of Grade I Listed Buildings within Site Boundary (if any): 0
Grade II* Listed Building	Distance: 2161m - Church Of St Nicholas
	No. of Grade II* Listed Buildings within Site Boundary (if any): 0
Grade II Listed Building	Distance: 269m - Tanyard Farmhouse And Barn
	No. of Grade II Listed Buildings within Site Boundary (if any): 0
Scheduled Monument	Distance: 1200m - Remains of Knights Templar preceptory, watermill and fishponds
	% Overlap with Site Boundary (if any):

Conservation Area	Distance: 103m - South Witham Conservation Area
	% Overlap with Site Boundary (if any): 0
Registered Park and Garden	Distance: 6026m - Exton Park
	% Overlap with Site Boundary (if any):
LANDSCAPE	
Tree Preservation Order (TPO)	Distance: 137m - 252- South Witham Water Lane
	No. of TPO's within Site Boundary (if any): 0
Flood Zone 2	Distance: 212
	% Overlap with Site Boundary (if any):
Flood Zone 3	Distance: 329
	% Overlap with Site Boundary (if any):
LAND, SOIL, AND WATER RESOURCES	
Agricultural Land Classification – Grade I	% Overlap with Site Boundary (if any): No Overlap with Grade 1 Agricultural Land
Agricultural Land Classification – Grade II	% Overlap with Site Boundary (if any): No Overlap with Grade 2 Agricultural Land
Agricultural Land Classification – Grade III	% Overlap with Site Boundary (if any): 100% - Overlap with Grade 3 Agricultural Land
Mineral Safeguarding Area	% Overlap with Site Boundary (if any): Limestone Mineral Safeguarding Area (100% Overlap)
Mineral Consultation Area	% Overlap with Site Boundary (if any):
River	Distance: 399m
	% Overlap with Site Boundary (if any):
Source Protection Zone	% Overlap with Site Boundary (if any): Direct overlap with Source Protection Zones 2/2c and/or 3
COMMUNITY WELLBEING	
Employment Site	Distance: 13342m - SKLP323
	% Overlap with Site Boundary (if any):
Primary Service - Shop	Distance: 456m
	No. of Shops within Site Boundary (if any): 0
Primary Service – Primary School	Distance: 475m
	No. of Primary Schools within Site Boundary (if any): 0
Primary Service – Secondary School/College	Distance: 8888m
	No. of Secondary Schools/Colleges within Site Boundary (if any): 0
Primary Service – Surgery	Distance: 4855m
	No. of Surgeries within Site Boundary (if any): 0
Town Centre	Distance: 0
	% Overlap with Site Boundary (if any):
Open Space	Distance: 364m - Parish Church
	% Overlap with Site Boundary (if any):
TRANSPORTATION	
Bus Route	Distance: 369m
Bus Stop	Distance: 445m
	No. of Bus Stops within Site Boundary (if any): 0
Train Station	Distance: 12022m
	No. of Train Stations within Site Boundary (if any): 0
Public Right of Way (PROW)	Distance: 173m - Fp East of South Witham Centre
rublic Right of vvay (PROVV)	Distance. 173m - FP East of South Witham Centre

Notes:

\* Distances from sites to constraints have been calculated from a single point at the centre of each site boundary \*\* % Overlaps and Point Counts have been generated using the full extent of the site boundary of each site

<sup>\*\*\*</sup> In cases where % Overlap is 0 this means the constraint is **adjacent** to the site. Sites with no overlaps will be left blank