

# Sustainability Appraisal (SA) for the South Kesteven Local Plan Review

SA Report Technical Annex: Site Assessments

South Kesteven District Council

February 2024

Delivering a better world

## Quality information

| Prepared by                     | Checked by                         | Verified by        | Approved by        |
|---------------------------------|------------------------------------|--------------------|--------------------|
| R.P.                            | B.B.                               | A.P.               | N.C.B.             |
| Senior Environmental<br>Planner | Technical Director                 | Technical Director | Technical Director |
| V.C.<br>Senior GIS Consultant   | S.M<br>Principal GIS<br>Consultant |                    |                    |

## **Revision History**

| Revision | Revision date                  | Details                  | Authorized                     | Name   | Position              |
|----------|--------------------------------|--------------------------|--------------------------------|--------|-----------------------|
| V1.0     | 3 <sup>rd</sup> February 2023  | Draft for client comment | 3 <sup>rd</sup> February 2023  | N.C.B. | Technical<br>Director |
| V2.0     | 27 <sup>th</sup> February 2024 | Regulation 18 version    | 28 <sup>th</sup> February 2024 | N.C.B. | Technical<br>Director |

Prepared for: South Kesteven District Council

Prepared by:

AECOM Limited Aldgate Tower 2 Leman Street London E1 8FA United Kingdom aecom.com

## © 2024 AECOM Limited. All Rights Reserved.

This document has been prepared by AECOM Limited ("AECOM") for sole use of our client (the "Client") in accordance with generally accepted consultancy principles, the budget for fees and the terms of reference agreed between AECOM and the Client. Any information provided by third parties and referred to herein has not been checked or verified by AECOM, unless otherwise expressly stated in the document. No third party may rely upon this document without the prior and express written agreement of AECOM.

## **Table of Contents**

| 1.    | Purpose of this Technical Annex                    | 1      |
|-------|--|--------|
| 2.    | Sites assessed                                     | 2      |
| 3.    | Methodology for the site assessment and criteria u | ısed 4 |
| Intro | oduction   | 4      |
| Ass   | sumptions and limitations                          | 4      |
|       | ntification of 'RAG' rules                         |        |
| Eva   | Iuation of constraints and opportunities           | 6      |
| 4.    | Site assessment sheets                             |        |

## **1. Purpose of this Technical Annex**

- 1.1 This Sustainability Appraisal (SA) Report Technical Annex accompanies the Interim SA Report accompanying the Regulation 18 version of the South Kesteven Local Plan Review (*"The Regulation 18 Draft Local Plan Consultation"*).
- 1.2 South Kesteven District Council is currently undertaking an early review of the South Kesteven Local Plan 2011-2036 ("the Adopted Local Plan")<sup>1</sup>. The Local Plan Review<sup>2</sup>, which will cover the period to 2041, will replace the existing planning policies in the Adopted Local Plan and will be the key planning policy document for the district over the next 20 years.
- 1.3 The Local Plan Review enables South Kesteven District Council to consider whether its local housing need has changed upon considering the changes to national planning guidance. It will also set the planning framework for the district, covering issues such as housing provision, the economy, retail and town centres, infrastructure provision and the environment.
- 1.4 An SA process is being undertaken to support the development of the Local Plan Review. This is with a view to informing and influencing the development of the plan and maximising its contribution to sustainable development.
- 1.5 The Technical Annex therefore presents a key element of the appraisal undertaken as part of the SA process, through presenting an assessment of the available sites in the district for development. This is with a view to informing the choice of sites to be allocated through the Local Plan Review.

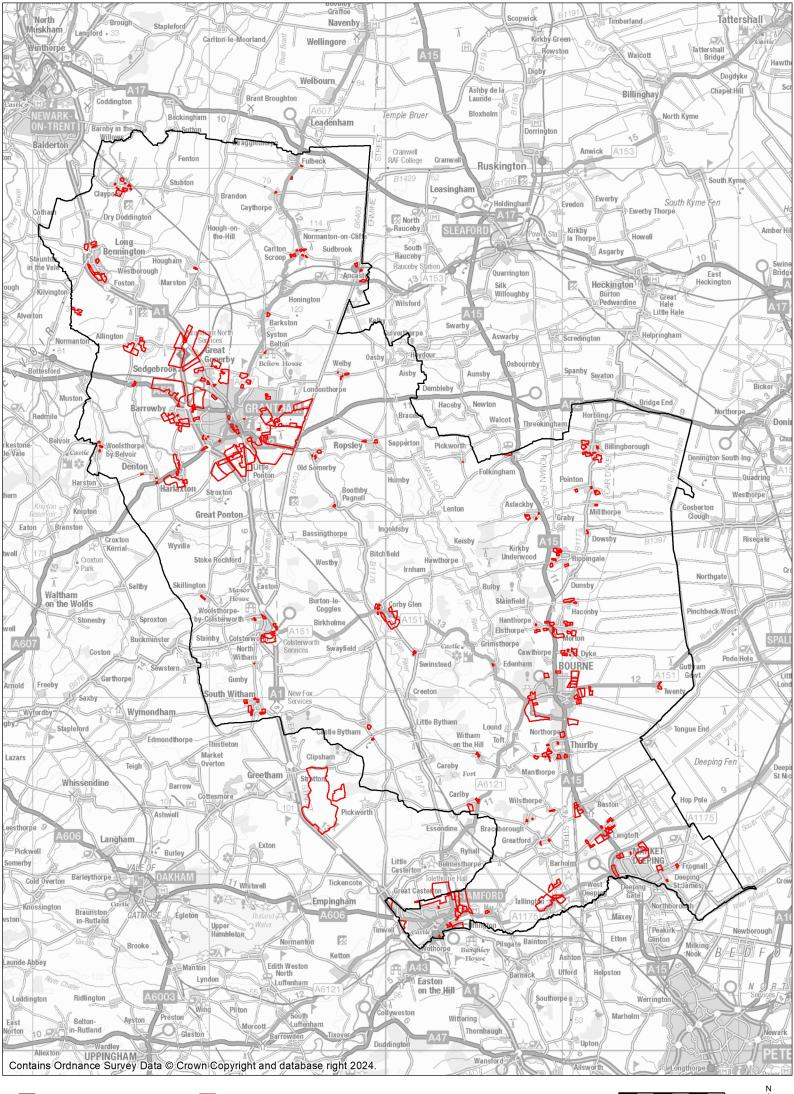
<sup>&</sup>lt;sup>1</sup> South Kesteven District Council (2020): 'South Kesteven Local Plan 2011-2036', accessible here

<sup>&</sup>lt;sup>2</sup> South Kesteven District Council (2024): 'South Kesteven Local Plan Review 2041', accessible here

## 2. Sites assessed

- 2.1 A range of potential sites for allocation through the Local Plan Review have been identified by South Kesteven District Council.
- 2.2 As a first stage in identifying the sites to be allocated in the Local Plan Review, developers, landowners, town and parish councils, and other interested parties were invited to submit sites for inclusion in the plan through a 'call for sites' process.
- 2.3 Subsequent to the 'call for sites' process, 289 sites are being considered for the Local Plan Review through an updated Strategic Housing Land Availability Assessment (SHLAA)<sup>3</sup> process undertaken to support the Local Plan Review. These sites are being assessed to support the choice of housing and employment allocations taken forward through the Local Plan Review.
- 2.4 To support the consideration of sites identified through the SHLAA, a separate assessment of each of the sites available within South Kesteven has been undertaken through the SA process, with the aim of informing the proposed allocation of sites through the Local Plan Review. A total of 289 sites were assessed in February 2024, and are shown in the figure below.
- 2.5 Evaluating the constraints and opportunities on each site, the sites were appraised through the SA against a set of consistent criteria which were developed specifically for the SA process. Based on these criteria, 'red/amber/green' (RAG) rules were applied to each site for each criterion to provide an indication of site constraints and opportunities and the relative sustainability merits of the sites.

<sup>&</sup>lt;sup>3</sup> South Kesteven District Council (2023): 'SHLAA Update', accessible here



A

0 1 2 3 4 5



# 3. Methodology for the site assessment and criteria used

## Introduction

3.1 The assumptions and limitations of the proposed approach to the SA site assessment process are presented below. This is followed by the identification of 'RAG' rules, and a summary of the criteria proposed for evaluating the constraints and opportunities for each site (see **Table 3.1**).

## **Assumptions and limitations**

- 3.2 The aim of the assessment is to provide a high-level indication of potential impacts, with a view to assisting South Kesteven District Council with their shortlisting / allocation identification process. More detailed assessments of the shortlisted sites will follow, to be presented within the full SA Report accompanying the Regulation 19 version of the Local Plan Review.
- 3.3 All distances to the nearest feature are straight line distances calculated from the centre of the site.
- 3.4 As percentage overlaps are calculated using the polygons (i.e., the areas) of the site, and the distance between the site and each feature has been calculated from the site centre, there will be instances where there are overlaps, even though the straight-line distances may say that the site is several metres away.
- 3.5 Due to the need to ensure the efficiency and accuracy of the tool, search areas have been limited for the purposes of the assessment process. For national datasets (i.e., Special Protection Areas, Special Areas of Conservation, Sites of Special Scientific Interest etc.) the limit of the study area is 15 km from each of the sites.
- 3.6 Landscape Capacity / Sensitivity layers and Historic Environment Record layers<sup>4</sup> are excluded from the assessment (as these were either not available at the time of completing the assessment, or the evidence base was being revised or updated at the time of completing the assessment). It is anticipated that these layers will be considered later in the SA process (once the data is available, and after the sites have been shortlisted / identified for potential allocation through the Local Plan Review).
- 3.7 It is recognised that for some features, none of the potential site options might be considered as being 'constrained', particularly if the nearest feature is a considerable distance from the site boundary. However, for the purposes of the assessment, the RAG rules are still applied. In this instance, a 'dark red' rating would represent one of the least well-performing sites in the context of the available site options within South Kesteven District, but in actuality, an allocation at this location would not necessarily have a significant impact. In this way, it is intended that the assessment conclusions provide a more

<sup>&</sup>lt;sup>4</sup> Historic Environmental Records (HER) contain information with respect to the non-designated heritage assets and areas which may be present within a given location (in-situ) or recorded as being found and removed from a given location (ex-situ). The <u>Lincolnshire HER</u> contains records for South Kesteven and will be reviewed in further detail during the next stages of the SA process to consider the possible archaeological significance of potential site allocations.

informative approach as opposed to giving a 'green' rating to all site options (as this would contribute less to the overall discussion / narrative).<sup>5</sup>

3.8 The assessment is shaped by the availability of recent data for some of the local layers. The 'year of last known update' to the local layers has been included within **Table 3.1** below, for reference. Where possible, South Kesteven District Council have undertaken a review of their local layers prior to the SA site assessment process, updating where appropriate to reflect the latest available knowledge (e.g., of local services and facilities).

## Identification of 'RAG' rules

- 3.9 Five 'RAG' rules have been applied, as follows:
  - Dark Red: Least well-performing sites (of sites being considered).
  - Light Red: Less well-performing sites (of sites being considered).
  - Yellow: Middle ranking sites (of sites being considered).
  - Light Green: Better performing sites (of sites being considered); and
  - **Dark Green**: Best performing sites (of sites being considered) and/or not constrained.

## 3.10 General 'rules of thumb':

- Any site that directly overlaps with a feature has been given either a 'dark red' or 'dark green' scoring (indicating major positive or negative impact), depending on the criteria. For example, direct overlap with a listed building or priority habitat has the potential to have major negative impacts if development is taken forward. Comparatively, direct overlap with a bus stop or public right of way has the potential for major positive impacts if development is taken forward (assumption here that these features would be retained or enhanced through new development proposals as per current local policy provisions for the design of new development areas).
- Any site that is considerable distance from a feature (i.e., no feature within the 15 km distance surrounding the site boundary, which is the radius applied for the purposes of the analysis) will also either be given a 'dark red' or 'dark green' scoring (indicating a major positive or negative impact).
- For the remaining RAG rules (light red, yellow, light green), consideration has been given to the spread of the data. Professional judgement has been applied (supported by evidence, where possible), and the distance thresholds included for reference within **Table 3.1** below (i.e., light red = more than 100m and up to 500m from the feature, yellow = more than 500m and up to 1000m from the feature, etc.)
- 3.11 The limitations of a pure distance-based analysis are acknowledged, and it is recognised that distance between a site and a feature is not the only

<sup>&</sup>lt;sup>5</sup> For some of the features, 'light green' and 'dark green' RAG ratings have not been applied. This is to reflect the fact that while a site may not be constrained by a particular feature, an allocation would not necessarily deliver positive benefits in this instance. For example, sites which are not constrained by RIGS, LGS, TPO, ALC, SPZ, MSA, and MCA would help to safeguard these features, but not necessarily deliver wider positive benefits which would merit a 'green' rating. In this respect, a 'yellow' rating has been applied to sites which are not constrained by these features. For some of the socio-economic considerations, sites within proximity or accessible to key services and facilities have been provided with green RAG ratings given the clear positive benefits of locating sites in such locations.

determining factor which may have a bearing on the significance of any impacts. In this way, the results of the assessment seek to provide a high-level indication of what potential impacts may occur if the sites are taken forward as allocations, with a view to aiding the site sifting process from a long list of sites (i.e., those included in this assessment) to a short-list of sites (i.e., those which will be considered in further detail by South Kesteven District Council through their ongoing discussions / engagement events and through the next stages of the SA process).

## **Evaluation of constraints and opportunities**

3.12 The following criteria are proposed for evaluating the constraints and opportunities, utilising the 'RAG' approach to scorings. The criteria are organised by the 'themes' which are being considered through the SA process.

## Table 3.1: Criteria used to evaluate the constraints and opportunities

| Criteria  | 'RAG' rules  |  |
|---|--|--|
| Air Quality   |  |  |
| Air Quality Management Areas<br>(AQMA)  | Dark Red = direct overlap with an AQMA or up to 1,000m distance from an AQMA.                      |  |
| Layer provided by South Kesteven District Council (SKDC); year of last            | Light Red = more than 1,000m and up to 3,000m distance from an AQMA.                               |  |
| known update is 2018.   | Yellow = more than 3,000m and up to 10,000m distance from an AQMA.                                 |  |
|   | Light Green = more than 10,000m and up to 15,000m distance from an AQMA.                           |  |
|   | Dark Green = the nearest AQMA site is greater than 15,000m away.                                   |  |
| Biodiversity and Geodiversity   |  |  |
| Internationally Protected Sites   | Dark Red = up to 3,000m distance from an internationally protected site.                           |  |
| (Ramsar Sites, Special Areas of<br>Conservation, and Special Protection<br>Areas) | Light Red = more than 3,000m and up to 5,000m distance from an internationally protected site.     |  |
| Nationally available dataset.   | Yellow = more than 5,000m and up to 10,000m distance from an internationally protected site.       |  |
|   | Light Green = more than 10,000m and up to 15,000m distance from an internationally protected site. |  |
|   | Dark Green = the nearest internationally protected site is greater than 15,000m away.              |  |
| Sites of Special Scientific Interest (SSSI)                                       | Dark Red = direct overlap with an SSSI or up to 1,000m distance from an SSSI.                      |  |
| Nationally available dataset.   | Light Red = more than 1,000m and up to 2,000m distance from an SSSI.                               |  |
|   | Yellow = more than 2,000m and up to 4,000m distance from an SSSI.                                  |  |

| Criteria  | 'RAG' rules   |
|---|---|
|   | Light Green = more than 4,000m and up to 5,000m distance from an SSSI.  |
|   | Dark Green = more than 5,000m distance from an SSSI   |
| Local Geological Sites (LGS)<br>Layer provided by SKDC; year of last                                    | Dark Red = direct overlap with a local geological site or up to 100m distance from a local geological site.                               |
| known update is 2020.   | Yellow = all other sites.   |
| Regionally Important Geological<br>Sites (RIGS)<br>Layer provided by SKDC; year of last                 | Dark Red = direct overlap with a regionally important geological site or up to 100m distance from a regionally important geological site. |
| known update is 2020.   | Yellow = all other sites.   |
| Local Wildlife Sites (LWS)<br>Layer provided by SKDC; year of last                                      | Dark Red = direct overlap with a local wildlife site or up to 500m distance from a local wildlife site.                                   |
| known update is 2020.   | Light Red = more than 500m and up to 1,000m distance from a local wildlife site.  |
|   | Yellow = more than 1,000m and up to 1,750m distance from a local wildlife site.   |
|   | Light Green = more than 1,750m and up to 2,500m distance from a local wildlife site.  |
|   | Dark Green = more than 2,500m distance from a local wildlife site.  |
| Local Nature Reserves (LNR)<br>(N.B. Access to nature the key   | Dark Red = The nearest local nature reserve is more than 15,000m away.  |
| consideration with this layer – closer<br>the site is to a local nature reserve                         | Light Red = more than 10,000m and up to 15,000m distance from a local nature reserve.   |
| suggests more opportunities for<br>accessing, appreciating, and<br>understanding nature – aligning with | Yellow = more than 6,000m and up to 10,000m distance from a local nature reserve.   |
| the purpose of these designations)<br>Nationally available dataset.                                     | Light Green = more than 3,000m and up to 6,000m distance from a local nature reserve.   |
|   | Dark Green = up to 3,000m distance from a local nature reserve.   |
| Ancient Woodland<br>Nationally available dataset.   | Dark Red = direct overlap with ancient woodland or up to 750m distance from an area of ancient woodland.                                  |
| INALIONALLY AVAIIADIE UALASEL.  | Light Red = more than 750m and up to 1,500m distance from an area of ancient woodland.  |
|   | Yellow = more than 1,500m and up to 3,000m distance from an area of ancient woodland.   |
|   | Light Green = more than 3,000m and up to 5,000m distance from an area of ancient woodland.  |
|   | Dark Green = more than 5,000m distance from an area of ancient woodland.  |

| Criteria   | 'RAG' rules  |
|--|--|
| <b>Priority Habitat</b><br>Nationally available dataset. | Dark Red = direct overlap with (or adjacent to) an area of priority habitat.   |
|  | Light Red = up to 250m distance from an area of priority habitat.  |
|  | Yellow = more than 250m and up to 500m distance from an area of priority habitat.                                    |
|  | Light Green = more than 500m and up to 750m distance from an area of priority habitat.                               |
|  | Dark Green = more than 750m distance from an area of priority habitat.   |
| Historic Environment                                     |  |
| Grade I Listed Buildings Nationally available dataset.   | Dark Red = up to 250m distance from a Grade I listed building.   |
|  | Light Red = more than 250m and up to 500m distance from a Grade I listed building.                                   |
|  | Yellow = more than 500m and up to 1,000m distance from a Grade I listed building.                                    |
|  | Light Green = more than 1,000m and up to 2,000m distance from a Grade I listed building.                             |
|  | Dark Green = more than 2,000m distance from a Grade I listed building.   |
| Grade II* Listed Buildings Nationally available dataset. | Dark Red = up to 250m distance from a Grade II* listed building.   |
|  | Light Red = more than 250m and up to 500m distance from a Grade II* listed building.                                 |
|  | Yellow = more than 500m and up to 1,000m distance from a Grade II* listed building.                                  |
|  | Light Green = more than 1,000m and up to 2,000m distance from a Grade II* listed building.                           |
|  | Dark Green = more than 2,000m distance from a Grade II* listed building.   |
| Grade II Listed Buildings Nationally available dataset.  | Dark Red = direct overlap with a Grade II listed building or<br>up to 200m distance from a Grade II listed building. |
|  | Light Red = more than 200m and up to 400m distance from a Grade II listed building.                                  |
|  | Yellow = more than 400m and up to 600m distance from a Grade II listed building.                                     |
|  | Light Green = more than 600m and up to 1,000m distance from a Grade II listed building.                              |
|  | Dark Green = more than 1,000m distance from a Grade II listed building.  |

| Criteria   | 'RAG' rules   |
|--|---|
| Scheduled Monuments<br>Nationally available dataset.   | Dark Red = direct overlap with a scheduled monument or up to 400m distance from a scheduled monument.   |
|  | Light Red = more than 400m and up to 800m distance from a scheduled monument.   |
|  | Yellow = more than 800m and up to 1,500m distance from a scheduled monument.  |
|  | Light Green = more than 1,500m and up to 2,250m distance from a scheduled monument.   |
|  | Dark Green = more than 2,250m distance from a scheduled monument.   |
| Conservation Areas<br>(N.B. Whilst many of the available   | Dark Red = direct overlap with (or adjacent to) a conservation area.  |
| site options are located within or   | Light Red = up to 400m distance from a conservation area.   |
| adjacent to a conservation area, this<br>does not preclude high quality<br>development taking place which  | Yellow = more than 400m and up to 1,000m distance from a conservation area.   |
| reinforces the special historic interest of the area)  | Light Green = more than 1,000m and up to 2,500m distance from a conservation area.  |
| Layer provided by SKDC; year of last update is 2024.   | Dark Green = more than 2,500m distance from a conservation area.  |
| Registered Historic Parks and<br>Gardens<br>Layer provided by SKDC; year of last   | Dark Red = direct overlap with a registered historic park<br>and garden or up to 500m distance from a registered<br>historic park and garden. |
| known update is 2021.  | Light Red = more than 500m and up to 2,000m distance from a registered historic park and garden.  |
|  | Yellow = more than 2,000m and up to 4,000m distance from a registered historic park and garden.   |
|  | Light Green = more than 4,000m and up to 6,000m distance from a registered historic park and garden.  |
|  | Dark Green = more than 6,000m distance from a registered historic park and garden.  |
| Landscape  |   |
| Tree Preservation Orders (TPO)   | Dark Red = There is at least one tree with a TPO designation intersecting with the site boundary.   |
| (N.B. It is anticipated that trees with<br>TPO designations will be<br>incorporated into the design of any<br>new development areas which come<br>forward) | Light Red = up to 50m distance from the nearest TPO designation.  |
|  | Yellow = all other sites  |
| Layer provided by SKDC; year of last known update is 2022.   |   |
|  |   |

| Criteria   | 'RAG' rules  |  |
|--|--|--|
| Climate Change   |  |  |
| Flood Zone 2<br>Nationally available dataset.                    | Dark Red = direct overlap with an area of land within Flood Zone 2.                                |  |
|  | Light Red = up to 250m distance from an area of land within Flood Zone 2.                          |  |
|  | Yellow = more than 250m and up to 500m distance from an area of land within Flood Zone 2.          |  |
|  | Light Green = more than 500m and up to 1,000m distance from an area of land within Flood Zone 2.   |  |
|  | Dark Green = more than 1,000m distance from an area of land within Flood Zone 2.                   |  |
| Flood Zone 3<br>Nationally available dataset.                    | Dark Red = direct overlap with an area of land within Flood Zone 3.                                |  |
|  | Light Red = up to 250m distance from an area of land within Flood Zone 3.                          |  |
|  | Yellow = more than 250m and up to 500m distance from an area of land within Flood Zone 3.          |  |
|  | Light Green = more than 500m and up to 1,000m distance from an area of land within Flood Zone 3.   |  |
|  | Dark Green = more than 1,000m distance from an area of land within Flood Zone 3.                   |  |
| Land, Soil, and Water Resource                                   | ces .  |  |
| Grade 1 Agricultural Land (ALC)                                  | Dark Red = direct overlap with areas of Grade 1 agricultural land.                                 |  |
| Nationally available dataset.                                    | Yellow = all other sites.  |  |
| Grade 2 Agricultural Land (ALC)                                  | Dark Red = direct overlap with areas of Grade 2 agricultural land.                                 |  |
| Nationally available dataset.                                    | Yellow = all other sites.  |  |
| Grade 3 Agricultural Land (ALC)<br>Nationally available dataset. | Dark Red = greater than 50% and up to 100% direct overlap with areas of Grade 3 agricultural land. |  |
|  | Light Red = greater than 0% and up to 50% direct overlap with areas of Grade 3 agricultural land.  |  |
|  | Yellow = all other sites.  |  |
| Mineral Safeguarding Areas (MSA)                                 | Dark Red = 100% direct overlap with a mineral safeguarding area.                                   |  |
| Layer provided by SKDC; year of last known update is 2015.       | Light Red = more than 0% and up to 99% overlap with a mineral safeguarding area.                   |  |
|  | Yellow = all other sites.  |  |
| Mineral Consultation Areas (MCA)                                 | Dark Red = direct overlap with a mineral consultation area.  |  |

| Criteria   | 'RAG' rules  |
|--|--|
| Layer provided by SKDC; year of last known update is 2017.   | Yellow = all other sites.  |
| Water Resources<br>(N.B. Key consideration to the RAG<br>rules is associated with potential<br>disturbance to watercourses resulting<br>from new development areas (e.g.,<br>from surface-water run-off,<br>construction activities and noise,<br>impacts to wildlife/habitats along the<br>river corridor etc.), rather than the<br>health benefits associated with living<br>close to green and blue<br>infrastructure).<br>Layer provided by SKDC; year of last<br>known update is 2016.<br>Groundwater Source Protection | <ul> <li>Dark Red = direct overlap with a river (i.e., there is a watercourse passing through the site boundary).</li> <li>Light Red = up to 400m distance from a river.</li> <li>Yellow = more than 400m and up to 800m distance from a river.</li> <li>Light Green = more than 800m and up to 1,500m distance from a river.</li> <li>Dark Green = more than 1,500m distance from a river.</li> </ul>   |
| Zones (SPZ)<br>Nationally available dataset.   | <ul> <li>(N.B. recognising that the site may also overlap with source protection zone 2/2c and/or 3).</li> <li>Light Red = direct overlap with source protection zone 2/2c and/or 3 (N.B. these sites do not overlap with source protection zone 1).</li> <li>Yellow = all other sites.</li> </ul>   |
| Community Wellbeing  |  |
| Employment Sites<br>Layer provided by SKDC; year of last<br>known update is 2020.  | <ul> <li>Dark Red = more than 10,000m distance from an employment site.</li> <li>Light Red = more than 6,000m and up to 10,000m distance from an employment site.</li> <li>Yellow = more than 3,000m and up to 6,000m distance from an employment site.</li> <li>Light Green = up to 3,000m distance from an employment site.</li> <li>Dark Green = The site is currently in employment use (i.e., the site directly overlaps with an area of employment land).</li> <li><i>N.B. It is acknowledged that if the site(s) were taken forward for alternative uses, this could potentially result in the loss of employment land and lead to significant negative impacts.</i></li> </ul> |
| Primary Services: Shops<br>Layer provided by SKDC; year of last<br>known update is 2022.   | <ul> <li>Dark Red = more than 2,000m distance from a shop.</li> <li>Light Red = more than 1,000m and up to 2,000m distance from a shop.</li> <li>Yellow = more than 500m and up to 1,000m distance from a shop.</li> <li>Light Green = more than 250m and up to 500m distance from a shop.</li> </ul>  |

| Criteria   | 'RAG' rules  |
|--|--|
|  | Dark Green = The site directly overlaps with a shop, or the site is up to 250m distance from a shop. <i>N.B. It is acknowledged that if the site(s) which directly overlap with a shop are taken forward for alternative uses, this could potentially result in the loss of this community service and lead to significant negative impacts.</i>   |
| Primary Services: Primary<br>Schools                       | Dark Red = more than 3,500m distance from a primary school.  |
| Layer provided by SKDC; year of last known update is 2022. | Light Red = more than 2,000m and up to 3,500m distance from a primary school.  |
|  | Yellow = more than 1,000m and up to 2,000m distance from a primary school.   |
|  | Light Green = more than 500m and up to 1,000m distance from a primary school.  |
|  | Dark Green = up to 500m distance from a primary school.  |
| Primary Services: Secondary<br>Schools                     | Dark Red = more than 8,000m distance from a secondary school.  |
| Layer provided by SKDC; year of last known update is 2022. | Light Red = more than 4,000m and up to 8,000m distance from a secondary school.  |
|  | Yellow = more than 2,000m and up to 4,000m distance from a secondary school.   |
|  | Light Green = more than 1,000m and up to 2,000m distance from a secondary school.  |
|  | Dark Green = up to 1,000m distance from a secondary school.  |
| Primary Services: Surgeries                                | Dark Red = more than 5,000m distance from a surgery.   |
| Layer provided by SKDC; year of last known update is 2022. | Light Red = more than 3,000m and up to 5,000m distance from a surgery.   |
|  | Yellow = more than 1,500m and up to 3,000m distance from a surgery.  |
|  | Light Green = more than 750m and up to 1,500m distance from a surgery.   |
|  | Dark Green = The site directly overlaps with a surgery, or<br>the site is up to 750m distance from a surgery. <i>N.B. It is</i><br><i>acknowledged that if the site(s) which directly overlap with</i><br><i>a surgery are taken forward for alternative uses, this could</i><br><i>potentially result in the loss of this community service and</i><br><i>lead to significant negative impacts.</i> |
| Town Centre Boundary                                       | Dark Red = more than 10,000m distance from a town centre boundary.   |
| Layer provided by SKDC; year of last known update is 2020. | Light Red = more than 5,000m and up to 10,000m distance from a town centre boundary.   |

| Criteria   | 'RAG' rules  |
|--|--|
|  | Yellow = more than 3,000m and up to 5,000m distance from a town centre boundary.   |
|  | Light Green = more than 1,500m and up to 3,000m distance from a town centre boundary.  |
|  | Dark Green = direct overlap with a town centre boundary or up to 1,500m distance from a town centre boundary.  |
| Green Infrastructure – Open<br>Spaces                      | Dark Red = more than 800m distance from an area of open space.   |
| Layer provided by SKDC; year of last known update is 2008. | Light Red = more than 400m and up to 800m distance from an area of open space.   |
|  | Yellow = more than 200m and up to 400m distance from an area of open space.  |
|  | Light Green = up to 200m distance from an area of open space.  |
|  | Dark Green = direct overlap with (or adjacent to) an area of<br>open space. <i>N.B. It is acknowledged that if the site(s)</i><br>which directly overlap with an open space are taken<br>forward for alternative uses, this could potentially result in<br>the loss of this community service and lead to significant<br>negative impacts. |
| Transportation   |  |
| Bus Routes Layer provided by SKDC; year of last            | Dark Red = more than 1,000m distance from the nearest bus route.   |
| known update is 2008.                                      | Light Red = more than 500m and up to 1,000m distance from the nearest bus route.   |
|  | Yellow = more than 250m and up to 500m distance from the nearest bus route.  |
|  | Light Green = more than 100m and up to 250m distance from the nearest bus route.   |
|  | Dark Green = up to 100m distance from the nearest bus route.   |
| Bus Stops  | Dark Red = more than 800m distance from the nearest bus stop.  |
| Layer provided by SKDC; year of last known update is 2006. | Light Red = more than 600m and up to 800m distance from the nearest bus stop.  |
|  | Yellow = more than 400m and up to 600m distance from the nearest bus stop.   |
|  | Light Green = more than 200m and up to 400m distance from the nearest bus stop.  |
|  | Dark Green = direct overlap with a bus stop (e.g., there is a bus stop within the site boundary) or up to 200m distance from the nearest bus stop.   |

| Criteria   | 'RAG' rules  |
|--|--|
| Train Stations<br>Nationally available dataset.  | <ul> <li>Dark Red = more than 10,000m distance from the nearest train station.</li> <li>Light Red = more than 6,000m and up to 10,000m distance from the nearest train station.</li> <li>Yellow = more than 3,000m and up to 6,000m distance from the nearest train station.</li> <li>Light Green = more than 1,000m and up to 3,000m distance from a train station.</li> <li>Dark Green = direct overlap with a train station (e.g., there is a train station within the site boundary) or up to 1,000m distance from the nearest train station.</li> </ul> |
| SKDC Public Rights of Way<br>Layer provided by SKDC; year of last<br>known update is 2021. | Dark Red = more than 600m distance from the nearest<br>PRoW.<br>Light Red = more than 400m and up to 600m distance from<br>the nearest PRoW.<br>Yellow = more than 200m and up to 400m distance from<br>the nearest PRoW.<br>Light Green = more than 100m and up to 200m distance<br>from the nearest PRoW.<br>Dark Green = up to 100m distance from the nearest PRoW.   |

## 4. Site assessment sheets

- 4.1 The findings of the site assessments have been presented below in a series of assessment sheets (pro-forma). These set out the assessment findings through a consistent approach which highlights the key constraints and opportunities associated with each site.
- 4.2 The pro-forma have been organised based on the emerging settlement hierarchy for the Local Plan Review, for ease of reference. Specifically: sub-regional centres, market towns, larger villages, smaller villages, and countryside.

| AECOM ID   | SKDC Site Code | Location | Site Name   |
|------------|----------------|----------|---|
| Sub-Region | al Centre      |          |   |
| 001        | SKPR-17        | Grantham | Land at Trent Road  |
| 002        | SKPR-18        | Grantham | Land at Greyfairs   |
| 003        | SKPR-20        | Grantham | Land at Shaw Road (Larch Close)                           |
| 004        | SKPR-21        | Grantham | Woodlines Timber  |
| 005        | SKPR-22        | Grantham | Stonebridge Road, Police Houses                           |
| 006        | SKPR-30        | Grantham | Swingbridge Surgery, Swingbridge Road                     |
| 007        | SKPR-31        | Grantham | Manor Farm, Manthorpe                                     |
| 008        | SKPR-49        | Grantham | Land at the Haverlands, Gonerby Hill Foot<br>Grantham     |
| 009        | SKPR-57        | Grantham | Land at Great Gonerby                                     |
| 010        | SKPR-62        | Grantham | The Grantham Church (VA) High School<br>Playing Fields    |
| 011        | SKPR-65        | Grantham | Prince William of Gloucester Barracks                     |
| 012        | SKPR-73        | Grantham | Land South of Eastwood Drive and north of Bridge End Road |
| 013        | SKPR-80        | Grantham | Land at Tennyson Avenue                                   |
| 014        | SKPR-81        | Grantham | Land off Turnor Road                                      |
| 015        | SKPR-82        | Grantham | Land at Heath Farm (South of Harrowby Lane)               |
| 016        | SKPR-89        | Grantham | Site to the south of Maltings Lane                        |
| 017        | SKPR-96        | Grantham | Land to the North of Harrowby Lane (Larger)               |
| 018        | SKPR-98        | Grantham | Land to the North of Harrowby Lane (Smaller)              |
| 019        | SKPR-100       | Grantham | Land South of Gonerby Lane, West of the A1, Gonerby Moor  |
| 020        | SKPR-101       | Grantham | Land North of A52, West of the A1                         |
| 021        | SKPR-104       | Grantham | Land North of Gorse Lane                                  |
| 022        | SKPR-107       | Grantham | Land off Glaisdale Gardens, Manthorpe                     |

## Table 4.1: Site assessment sheets

| AECOM ID   | SKDC Site Code | Location | Site Name  |
|------------|----------------|----------|--|
| 023        | SKPR-115       | Grantham | Land to the South of Barrowby Road/The<br>Heathers Care Home |
| 024        | SKPR-116       | Grantham | Land further South of Barrowby Road                          |
| 025        | SKPR-117       | Grantham | Land to the East of Sheepwash Lane                           |
| 026        | SKPR-141       | Grantham | The Former Grantham Church High School, Queensway            |
| 027        | SKPR-175       | Grantham | Land to the rear of Grantham Fire Station,<br>Harlaxton Road |
| 028        | SKPR-179       | Grantham | Land North of Cold Harbour Lane,<br>Grantham                 |
| 029        | SKPR-182       | Grantham | Grantham Oakdale, Gonerby Moor                               |
| 030        | SKPR-185       | Grantham | Land off Gonerby Lane and Great North<br>Road, Gonerby Moor  |
| 031        | SKPR-187       | Grantham | Land at Somerby Hill   |
| 032        | SKPR-189       | Grantham | Gorse Lane, Grantham - East                                  |
| 033        | SKPR-190       | Grantham | Gorse Lane, Grantham - West                                  |
| 034        | SKPR-202       | Grantham | Land at Gonerby Lane, Gonerby Moor                           |
| 035        | SKPR-205       | Grantham | Land at Belton Lane, Manthorpe                               |
| 036        | SKPR-215       | Grantham | Land at Mow Beck   |
| 037        | SKPR-220       | Grantham | Land North of Gorse Lane and west of the B1174               |
| 038        | SKPR-234       | Grantham | Land to the South of Gorse Lane                              |
| 039        | SKPR-235       | Grantham | Land East of B1174 at Spittlegate Level                      |
| 040        | SKPR-238       | Grantham | Land North of Somerby Hill, west of PWOG Barracks            |
| 041        | SKPR-259       | Grantham | Land Southeast of Houghton Road                              |
| 042        | SKPR-263       | Grantham | Stornoway, Gorse Lane  |
| 043        | SKPR-268       | Grantham | Land at Grantham   |
| 044        | SKPR-269       | Grantham | Land at Heath Farm (South of Harrowby Lane)                  |
| 045        | SKPR-278       | Grantham | Spitalgate Heath Garden Village                              |
| 046        | SKPR-279       | Grantham | Rectory Farm Grantham (Phase 2)                              |
| 047        | SKPR-280       | Grantham | Rectory Farm Grantham (Phase 3)                              |
| 048        | SKPR-286       | Grantham | Grantham Southern Gateway Strategy<br>Employment Opportunity |
| Market Tow | ns             |          |  |
| 049        | SKPR-7         | Bourne   | Land to the South west of Raymond Mays Way                   |
| 050        | SKPR-53        | Bourne   | Land at Mill Drove   |
| 051        | SKPR-59        | Bourne   | Adjacent to Park Farm  |
| 052        | SKPR-60        | Bourne   | Land South off Milestone Road                                |
|            |                |          |  |

| AECOM ID | SKDC Site Code | Location     | Site Name   |
|----------|----------------|--------------|---|
| 053      | SKPR-83        | Bourne       | Land North of Mill Drove                                    |
| 054      | SKPR-84        | Bourne       | Land west of Meadow Drove                                   |
| 055      | SKPR-99        | Bourne       | Land to the South of Mill Drove and West of<br>Meadow Drove |
| 056      | SKPR-111       | Bourne       | Land at Beaufort Drive                                      |
| 057      | SKPR-131       | Bourne       | Land to the West of Meadow Drove                            |
| 058      | SKPR-132       | Bourne       | Land to the South of Spalding Road (A151)                   |
| 059      | SKPR-133       | Bourne       | Land to the South of The Slipe                              |
| 060      | SKPR-150       | Bourne       | Land off The Slipe, South Fen                               |
| 061      | SKPR-156       | Bourne       | Land at North Road  |
| 062      | SKPR-240       | Bourne       | Elsea Park Phase 10b  |
| 063      | SKPR-246       | Bourne       | Land Off Spalding Road                                      |
| 064      | SKPR-285       | Bourne       | Land South of Spalding Road                                 |
| 065      | SKPR-289       | Bourne       | Land North of Bourne Eau and East of Car<br>Dyke            |
| 066      | SKPR-19        | Stamford     | Land at Kesteven Road                                       |
| 067      | SKPR-28        | Stamford     | St Martins Park, Barnack Road                               |
| 068      | SKPR-38        | Stamford     | Brownlow Street Light Industrial Estate                     |
| 069      | SKPR-66        | Stamford     | Church View   |
| 070      | SKPR-76        | Stamford     | Land at Adelaide Street (Cherryholt Lane)                   |
| 071      | SKPR-87        | Stamford     | Newstead Farm (Larger)                                      |
| 072      | SKPR-88        | Stamford     | Newstead Farm (Smaller)                                     |
| 073      | SKPR-93        | Stamford     | Land North of Uffington Road                                |
| 074      | SKPR-119       | Stamford     | Cherryholt Road Paddock                                     |
| 075      | SKPR-167       | Stamford     | Cherryholt House and Land                                   |
| 076      | SKPR-171       | Stamford     | Land at Priory Road/Uffington Road                          |
| 077      | SKPR-224       | Stamford     | Land at Kettering Road                                      |
| 078      | SKPR-266       | Stamford     | Stamford Gateway (Exeter Fields)                            |
| 079      | SKPR-281       | Stamford     | Stamford North  |
| 080      | SKPR-282       | Stamford     | Stamford East   |
| 081      | SKPR-288       | Stamford     | Land East of Ryhall Road Stamford                           |
| 082      | SKPR-23        | The Deepings | Land at Wellington Way                                      |
| 083      | SKPR-26        | The Deepings | Priory Farm Land, Deeping St James                          |
| 084      | SKPR-36        | The Deepings | Land at Towngate West                                       |
| 085      | SKPR-37        | The Deepings | Land at Linchfield Road                                     |
| 086      | SKPR-55        | The Deepings | Land at Peterborough Road                                   |
| 087      | SKPR-144       | The Deepings | Land to the West Millfield Road/East of A15                 |

| AECOM ID     | SKDC Site Code | Location       | Site Name  |
|--------------|----------------|----------------|--|
| 088          | SKPR-248       | The Deepings   | Land on the North Side of Spalding Road,<br>Deeping St James |
| 089          | SKPR-284       | The Deepings   | Extension to Northfields Industrial Estate                   |
| Larger Villa | ges            |                |  |
| 090          | SKPR-58        | Ancaster       | Land East of Ermine Street                                   |
| 091          | SKPR-168       | Ancaster       | Land to the North of Wilsford Lane                           |
| 092          | SKPR-271       | Ancaster       | Wilsford Lane (South)  |
| 093          | SKPR-283       | Ancaster       | Land off St Martin's Way, Ancaster                           |
| 094          | SKPR-242       | Barkston       | Land East of Honington Road                                  |
| 095          | SKPR-12        | Barrowby       | Land on the East Side of The Drift                           |
| 096          | SKPR-67        | Barrowby       | Land South of Low Road                                       |
| 097          | SKPR-70        | Barrowby       | Land South of Casthorpe Road                                 |
| 098          | SKPR-138       | Barrowby       | Land to the West of The Drift / North of Chilvers Close      |
| 099          | SKPR-206       | Barrowby       | Land off Casthorpe Road                                      |
| 100          | SKPR-208       | Barrowby       | Land South East of Rectory Lane                              |
| 101          | SKPR-256       | Barrowby       | Land East of Low Road  |
| 102          | SKPR-265       | Barrowby       | Land North / South of Casthorpe Road                         |
| 103          | SKLP-272       | Barrowby       | Low Road, Barrowby   |
| 104          | SKPR-68        | Baston         | Greatford Road   |
| 105          | SKPR-109       | Baston         | Land fronting Deeping Road (A15)                             |
| 106          | SKPR-110       | Baston         | Land fronting Greatford Road (A15)                           |
| 107          | SKPR-204       | Baston         | Land fronting Greatford Road, Baston Lincs                   |
| 108          | SKPR-2         | Billingborough | Land at 5 Pointon Road                                       |
| 109          | SKPR-61        | Billingborough | Site of former Aveland School, Birthorpe Road                |
| 110          | SKPR-92        | Billingborough | Piper Holt Farm  |
| 111          | SKPR-102       | Billingborough | Land to the South of Folkingham Road                         |
| 112          | SKPR-103       | Billingborough | Land to the West of Pointon Road                             |
| 113          | SKPR-203       | Billingborough | Land at Hurn Farm  |
| 114          | SKPR-252       | Billingborough | Land East of the B1177 South of Billingborough               |
| 115          | SKPR-126       | Caythorpe      | Land to the East of Waterloo Close                           |
| 116          | SKPR-5         | Claypole       | Barnby Lane  |
| 117          | SKPR-51        | Claypole       | Land to the north of Doddington Lane (Larger)                |
| 118          | SKPR-54        | Claypole       | Land at Doddington Lane                                      |
| 119          | SKPR-125       | Claypole       | Land to the east of Rectory Lane                             |
| 120          | SKPR-172       | Claypole       | The Grove Farm 150 Main Street                               |

| AECOM ID | SKDC Site Code | Location      | Site Name   |
|----------|----------------|---------------|---|
| 121      | SKPR-188       | Claypole      | Land off Chapel Lane  |
| 122      | SKPR-191       | Claypole      | Land at Oster Fen Lane  |
| 123      | SKPR-196       | Claypole      | Land off Mainstreet   |
| 124      | SKPR-197       | Claypole      | Gordon House Farm   |
| 125      | SKPR-249       | Claypole      | Land to the North of Land North of<br>Doddington Lane (Smaller) |
| 126      | SKPR-78        | Colsterworth  | Land at Old Post Lane   |
| 127      | SKPR-120       | Colsterworth  | Land at Bourne Road   |
| 128      | SKPR-127       | Colsterworth  | Land to the East of Stamford Road Close                         |
| 129      | SKPR-219       | Colsterworth  | Land adjacent to the A1 and to the rear of 68 Bourne Road       |
| 130      | SKPR-230       | Colsterworth  | Land East of the A1 and North of A151<br>Bourne Road            |
| 131      | SKPR-232       | Colsterworth  | Land South of Bourne Road and East of<br>Stamford Road          |
| 132      | SKPR-237       | Colsterworth  | Land to the East of Bridge End                                  |
| 133      | SKPR-129       | Corby Glen    | Land to the East of Church Street                               |
| 134      | SKPR-146       | Corby Glen    | Land adjacent to Hill House, Tanner's Lane                      |
| 135      | SKPR-147       | Corby Glen    | Land off Tanner's Lane  |
| 136      | SKPR-163       | Corby Glen    | Land South of Station Road                                      |
| 137      | SKPR-233       | Corby Glen    | Land fronting Bourne and Swinstead Roads<br>East of Corby Glen  |
| 138      | SKPR-247       | Corby Glen    | Land North of Bourne Road                                       |
| 139      | SKPR-258       | Corby Glen    | Land off The Green  |
| 140      | SKPR-39        | Great Gonerby | Land South of Grantham Road                                     |
| 141      | SKPR-40        | Great Gonerby | Newark Hill   |
| 142      | SKRP-41        | Great Gonerby | Land fronting the B1174 Gonerby Moor                            |
| 143      | SKPR-183       | Great Gonerby | Land North of Belton Lane                                       |
| 144      | SKPR-241       | Great Gonerby | Land off Church Lane  |
| 145      | SKPR-251       | Great Gonerby | Land Adjacent to 61 Belton Lane                                 |
| 146      | SKPR-13        | Harlaxton     | Land to the West of The Drift                                   |
| 147      | SKPR-74        | Harlaxton     | Land West of The Drift  |
| 148      | SKPR-128       | Harlaxton     | Land to the West of Trotters Lane                               |
| 149      | SKPR-198       | Harlaxton     | Land off Swinhill   |
| 150      | SKPR-250       | Harlaxton     | Land East of Swine Hill   |
| 151      | SKPR-64        | Langtoft      | Former Gravel Works, Stowe Road                                 |
| 152      | SKPR-71        | Langtoft      | Land North of Dickens Close, Stowe Road                         |
| 153      | SKPR-136       | Langtoft      | Land to the East of Peterborough Road                           |

| AECOM ID | SKDC Site Code | Location        | Site Name  |
|----------|----------------|-----------------|--|
| 154      | SKPR-137       | Langtoft        | Land to the North of Langtoft Outgang<br>Road/Barn Owl Close |
| 155      | SKPR-169       | Langtoft        | Land West of New Road  |
| 156      | SKPR-170       | Langtoft        | Land off East Road   |
| 157      | SKPR-199       | Langtoft        | Land at Bourne Road  |
| 158      | SKPR-227       | Langtoft        | Land West of A15   |
| 159      | SKPR-228       | Langtoft        | Land West of A15, Langtoft (Site 2)                          |
| 160      | SKPR-244       | Langtoft        | Land at New Road and Cloven Ends                             |
| 161      | SKPR-245       | Langtoft        | Land at Cloven Ends  |
| 162      | SKPR-257       | Langtoft        | Land at Gee's Farm   |
| 163      | SKPR-14        | Long Bennington | Warren Field, Main Road                                      |
| 164      | SKPR-15        | Long Bennington | Land Between Pastures and A1                                 |
| 165      | SKPR-16        | Long Bennington | Long Field   |
| 166      | SKPR-91        | Long Bennington | Land to the East of Main Road                                |
| 167      | SKPR-95        | Long Bennington | Land South of Vicarage Lane                                  |
| 168      | SKPR-105       | Long Bennington | Land East of Dysart Grange                                   |
| 169      | SKPR-260       | Long Bennington | Land at Great North Rd, Long Bennington, Newark              |
| 170      | SKPR-261       | Long Bennington | Land at Main Rd, Long Bennington, Newark                     |
| 171      | SKPR-262       | Long Bennington | Land at Valley Ln, Long Bennington, Newark                   |
| 172      | SKPR-287       | Long Bennington | Roseland Business Park                                       |
| 173      | SKPR-273       | Long Bennington | Main Road Long Bennington (South)                            |
| 174      | SKPR-9         | Morton          | Land South of Station Road                                   |
| 175      | SKPR-10        | Morton          | Land North of Paddington Way                                 |
| 176      | SKPR-69        | Morton          | Land Lying to the East of East Lane                          |
| 177      | SKPR-72        | Morton          | Land West of Folkingham Road                                 |
| 178      | SKPR-94        | Morton          | Land North of Waterloo Drive/Victoria Grove                  |
| 179      | SKPR-134       | Morton          | Land to the South of Hanthorpe Road                          |
| 180      | SKPR-135       | Morton          | Land to the South of Edenham Road,<br>Hanthorpe              |
| 181      | SKPR-139       | Morton          | Land off Ford Lane   |
| 182      | SKPR-148       | Morton          | Land south of The Grange, High Street                        |
| 183      | SKPR-236       | Morton          | Land off Rosehip Road  |
| 184      | SKPR-274       | Morton          | Folkingham Road Morton                                       |
| 185      | SKPR-97        | South Witham    | Land to South of Moor Lane (Larger)                          |
| 186      | SKPR-140       | South Witham    | Moor Lane  |
| 187      | SKPR-192       | South Witham    | Land North of Mill Lane / High Street                        |
| 188      | SKPR-193       | South Witham    | Land East of North Witham Road                               |

| AECOM ID      | SKDC Site Code | Location        | Site Name  |
|---------------|----------------|-----------------|--|
| 189           | SKPR-194       | South Witham    | Land North of Broadgate Road   |
| 190           | SKPR-195       | South Witham    | Land South of Broadgate Road   |
| 191           | SKPR-267       | South Witham    | Land to South of Moor Lane (Smaller)   |
| 192           | SKPR-275       | South Witham    | Thistleton Lane and Mill Lane South Witham                                     |
| 193           | SKPR-276       | South Witham    | Land North of High Street South Witham   |
| 194           | SKPR-56        | Thurlby         | Land at Obthorpe Lane  |
| 195           | SKPR-63        | Thurlby         | Thurlby Highways Depot, Station Road   |
| 196           | SKPR-149       | Thurlby         | Land off Bourne Road, Northorpe, Bourne,<br>Lincolnshire, adjacent to PE10 0HT |
| 197           | SKPR-154       | Thurlby         | Land North of Swallow Hill   |
| 198           | SKPR-155       | Thurlby         | Land South-West of Swallow Hill  |
| 199           | SKPR-165       | Thurlby         | Land South of Northorpe (Road)   |
| 200           | SKPR-166       | Thurlby         | Land West of Northorpe   |
| 201           | SKPR-173       | Thurlby         | Land West of Northorpe Lane  |
| 202           | SKPR-277       | Thurlby         | Part of Elm Farm Yard Thurlby  |
| Smaller Villa | ages           |                 |  |
| 203           | SKPR-85        | Allington       | White Rose Farmyard  |
| 204           | SKPR-221       | Allington       | Land to the West of Sedgebrook Road  |
| 205           | SKPR-222       | Allington       | Land to the South of Peach Lane/East of Sedgebrook Road                        |
| 206           | SKPR-223       | Allington       | Land to the East of Back Lane  |
| 207           | SKPR-142       | Aslackby        | Land to the North of Temple Road   |
| 208           | SKPR-143       | Aslackby        | Land South East of Sovereign Street  |
| 209           | SKPR-162       | Aslackby        | Land West of Aslackby  |
| 210           | SKPR-32        | Belton          | Belton Farmyard  |
| 211           | SKPR-201       | Boothby Pagnell | Land off School Lane and Main Street   |
| 212           | SKPR-174       | Braceborough    | Bob Story Grain Store  |
| 213           | SKPR-176       | Braceborough    | Land West of Ivy Farm  |
| 214           | SKPR-77        | Carlby          | Land at Grange Farm  |
| 215           | SKPR-152       | Carlby          | Land off High Street   |
| 216           | SKPR-42        | Carlton Scroop  | Carlton Scroop Area B  |
| 217           | SKPR-43        | Carlton Scroop  | Carlton Scroop Area C  |
| 218           | SKPR-44        | Carlton Scroop  | Carlton Scroop Area D  |
| 219           | SKPR-45        | Carlton Scroop  | Carlton Scroop Area E  |
| 220           | SKPR-47        | Carlton Scroop  | Carlton Scroop Area F  |
| 221           | SKPR-48        | Carlton Scroop  | Carlton Scroop Area G  |
| 222           | SKPR-239       | Carlton Scroop  | Land South of Charity Street   |
| 223           | SKPR-75        | Castle Bytham   | Land West of Hollywell Road  |

| AECOM ID | SKDC Site Code | Location      | Site Name   |
|----------|----------------|---------------|---|
| 224      | SKPR-145       | Castle Bytham | Land off Station Road                                   |
| 225      | SKPR-216       | Denton        | The Sawmill   |
| 226      | SKPR-217       | Denton        | Land Opposite Pendle                                    |
| 227      | SKPR-218       | Denton        | The Works Site, Main Street                             |
| 228      | SKPR-184       | Dowsby        | Land at Spinney Farm                                    |
| 229      | SKPR-1         | Dyke          | Land Rear of Comile Bank - Parallel To<br>Redmile Close |
| 230      | SKPR-157       | Dyke          | Land North-East of Dyke Village                         |
| 231      | SKPR-158       | Dyke          | Land North-West of Stubbs Close                         |
| 232      | SKPR-159       | Dyke          | Land South-West of Dyke                                 |
| 233      | SKPR-160       | Dyke          | Land rear of The Wishing Well                           |
| 234      | SKPR-209       | Edenham       | Former Coal Yard Edenham                                |
| 235      | SKPR-151       | Folkingham    | Land off Walcot Lane                                    |
| 236      | SKPR-52        | Frognall      | Land off Spalding Road                                  |
| 237      | SKPR-46        | Fulbeck       | Rutland Field   |
| 238      | SKPR-200       | Fulbeck       | Land North of South Heath Lane                          |
| 239      | SKPR-130       | Greatford     | Land to the South of Baston Road                        |
| 240      | SKPR-177       | Greatford     | Manor Farm Grain Stores                                 |
| 241      | SKPR-112       | Haconby       | Land at Chapel Street                                   |
| 242      | SKPR-153       | Haconby       | Land off North of Haconby                               |
| 243      | SKPR-11        | Hanthorpe     | Hanthorpe Farmyard, Stainfield Road                     |
| 244      | SKPR-27        | Hanthorpe     | Brackens Farmyard                                       |
| 245      | SKPR-121       | Hougham       | Land to the South of Main Street                        |
| 246      | SKPR-178       | North Witham  | Land West of Old Post Lane                              |
| 247      | SKPR-181       | Old Somerby   | Old Somerby - Site 3                                    |
| 248      | SKPR-254       | Old Somerby   | Old Somerby - Site 2/2A                                 |
| 249      | SKPR-255       | Old Somerby   | Old Somerby - Site 1                                    |
| 250      | SKPR-29        | Pickworth     | Land South of Pickworth                                 |
| 251      | SKPR-8         | Pointon       | Land At Millthorpe Drove                                |
| 252      | SKPR-50        | Pointon       | Pointon Farm Yard                                       |
| 253      | SKPR-123       | Pointon       | Land to the South of West Road                          |
| 254      | SKPR-161       | Pointon       | Land off Fen Road                                       |
| 255      | SKPR-164       | Pointon       | Land South of Fen Road                                  |
| 256      | SKPR-3         | Rippingdale   | Rear of 87 Station Street                               |
| 257      | SKPR-4         | Rippingdale   | Land off Doctors Lane                                   |
| 258      | SKPR-24        | Rippingdale   | Land to the West of Brambling Walk                      |
| 259      | SKPR-86        | Rippingdale   | White Rose Farmyard                                     |

| 263       SKPR-264       Rippingdale       Land at 16 High Street, Rippingdale         264       SKPR-270       Rippingdale       Land off Brambling Walk         265       SKPR-79       Ropsley       Land at Ropsley         266       SKPR-243       Ropsley       Land off Braceby Road         267       SKPR-210       Swinstead       Land South West of Skillington         268       SKPR-210       Swinstead       Land North of the High Street /B1176         269       SKPR-211       Swinstead       Land to the North of Tallington         270       SKPR-90       Tallington       Land to the North of Tallington         271       SKPR-186       Twenty       Twenty Farm         272       SKPR-180       Uffington       Land to the North of West Hall Farm         274       SKPR-122       Welby       Land to the south of Main Street, Welby         275       SKPR-213       Welby       Land west of Wagon & Horses, Welby         276       SKPR-214       Welby       Land sottom Street         279       SKPR-260       Witham-on-the-Hill       Land at Bottom Street         280       SKPR-33       Woolsthorpe       Woolsthorpe: Area (A)         281       SKPR-34       Woolsthorpe       Woolst  | AECOM ID     | SKDC Site Code      | Location           | Site Name  |
|--|--------------|---------------------|--------------------|--|
| 262       SKPR-229       Rippingdale       Land at 16 High Street, Rippingdale (Larg         263       SKPR-264       Rippingdale       Land at 16 High Street, Rippingdale         264       SKPR-270       Rippingdale       Land at Ropsley         266       SKPR-79       Ropsley       Land at Ropsley         266       SKPR-243       Ropsley       Land off Braceby Road         267       SKPR-210       Swinstead       Land of the West of Skillington         268       SKPR-210       Swinstead       Land North of the High Street /B1176         270       SKPR-211       Swinstead       Land North of Tallington         271       SKPR-186       Twenty       Twenty Farm         272       SKPR-186       Twenty       Twenty Farm         273       SKPR-122       Welby       Land to the North of West Hall Farm         274       SKPR-212       Welby       Land North of Main Street, Welby         275       SKPR-213       Welby       Land North of Main Street, Welby         276       SKPR-214       Welby       Land off Em Ave         279       SKPR-26       Witham-on-the-Hill       Land off Em Ave         279       SKPR-27       Witham-on-the-Hill       Land off Em Ave <tr< td=""><td>260</td><td>SKPR-118</td><td>Rippingdale</td><td></td></tr<> | 260          | SKPR-118            | Rippingdale        |  |
| 263       SKPR-264       Rippingdale       Land at 16 High Street, Rippingdale         264       SKPR-270       Rippingdale       Land off Brambling Walk         265       SKPR-79       Ropsley       Land off Braceby Road         266       SKPR-243       Ropsley       Land off Braceby Road         267       SKPR-231       Skillington       Land to the West of Skillington         268       SKPR-210       Swinstead       Land South West of Skillington         269       SKPR-211       Swinstead       Land North of the High Street /B1176         270       SKPR-90       Tallington       Land to the North of Tallington         271       SKPR-186       Twenty       Twenty Farm         272       SKPR-180       Uffington       Land to the North of West Hall Farm         273       SKPR-122       Welby       Land to the south of Main Street, Welby         276       SKPR-213       Welby       Land West of Wagon & Horses, Welby         277       SKPR-207       Witham-on-the-Hill       Land at Bottom Street         280       SKPR-25       Woolsthorpe       Land on the South Side of Cliff Road         281       SKPR-33       Woolsthorpe       Woolsthorpe: Area (G)         282       SKPR-34       Wo   | 261          | SKPR-124            | Rippingdale        | Land South of High Street                                      |
| 264SKPR-270RippingdaleLand off Brambling Walk265SKPR-79RopsleyLand at Ropsley266SKPR-243RopsleyLand off Braceby Road267SKPR-231SkillingtonLand to the West of Skillington268SKPR-210SwinsteadLand South West of the High Street /B117269SKPR-211SwinsteadLand North of the High Street /B1176270SKPR-90TallingtonLand to the North of Tallington271SKPR-186TwentyTwenty Farm273SKPR-180UffingtonLand to the North of West Hall Farm274SKPR-122WelbyLand to the south of Main Street, Welby275SKPR-213WelbyLand North of Main Street, Welby276SKPR-213WelbyLand West of Wagon & Horses, Welby277SKPR-214WelbyLand off Elm Ave279SKPR-207Witham-on-the-HillLand off Elm Ave279SKPR-25WoolsthorpeLand on the South Side of Cliff Road281SKPR-33WoolsthorpeWoolsthorpe: Area (A)282SKPR-35WoolsthorpeLand East of School Lane284SKPR-113SedgebrookLand South of Abbey Lane285SKPR-114SedgebrookLand South of Abbey Lane286SKPR-253WilshorpeLand to the South of Church Farm286SKPR-106RutlandWoolfox, near Clipsham289SKPR-108RutlandLand west of Ryhall Road and to the north <td>262</td> <td>SKPR-229</td> <td>Rippingdale</td> <td>Land at 16 High Street, Rippingdale (Larger)</td>   | 262          | SKPR-229            | Rippingdale        | Land at 16 High Street, Rippingdale (Larger)                   |
| 265SKPR-79RopsleyLand at Ropsley266SKPR-243RopsleyLand off Braceby Road267SKPR-231SkillingtonLand to the West of Skillington268SKPR-210SwinsteadLand South West of the High Street /B117269SKPR-211SwinsteadLand North of the High Street /B1176270SKPR-90TallingtonLand to the North of Tallington271SKPR-186TwentyTwenty Farm273SKPR-186TwentyTwenty Farm274SKPR-122WelbyLand to the North of Main Street, Welby275SKPR-212WelbyLand West of Wagon & Horses, Welby276SKPR-213WelbyLand West of Wagon & Horses, Welby277SKPR-214WelbyLand off Elm Ave279SKPR-226Witham-on-the-HillLand off Elm Ave279SKPR-25WoolsthorpeLand on the South Side of Cliff Road281SKPR-33WoolsthorpeWoolsthorpe: Area (A)282SKPR-34WoolsthorpeWoolsthorpe: Area (C)Sites in the Open CountrysideZadgebrookLand East of School Lane285SKPR-113SedgebrookLand South of Abbey Lane286SKPR-253WilshorpeLand to the South of Church FarmSites submitted within Rutland County CouncilZand to the South of Church Farm289SKPR-108RutlandLand Weolfox, near Clipsham289SKPR-108RutlandLand west of Ryhall Road and to the north <td>263</td> <td>SKPR-264</td> <td>Rippingdale</td> <td>Land at 16 High Street, Rippingdale</td>   | 263          | SKPR-264            | Rippingdale        | Land at 16 High Street, Rippingdale                            |
| 266SKPR-243RopsleyLand off Braceby Road267SKPR-231SkillingtonLand to the West of Skillington268SKPR-210SwinsteadLand South West of the High Street /B117269SKPR-211SwinsteadLand North of the High Street /B1176270SKPR-90TallingtonLand to the North of Tallington271SKPR-225TallingtonLand East of Barholm Road272SKPR-186TwentyTwenty Farm273SKPR-180UffingtonLand to the North of West Hall Farm274SKPR-122WelbyLand to the south of Main Street, Welby275SKPR-212WelbyLand West of Wagon & Horses, Welby276SKPR-213WelbyLand West of Wagon & Horses, Welby277SKPR-214WelbyLand on the South Street, Welby278SKPR-207Witham-on-the-HillLand off Elm Ave279SKPR-226Witham-on-the-HillLand on the South Side of Cliff Road281SKPR-33WoolsthorpeWoolsthorpe: Area (A)282SKPR-34WoolsthorpeWoolsthorpe: Area (C)Sites in the Open CountrysideLand East of School Lane286SKPR-113SedgebrookLand East of School Lane286SKPR-253WilsthorpeLand At Little Casterton Road288SKPR-6RutlandLand At Little Casterton Road289SKPR-108RutlandLand west of Ryhall Road and to the north   | 264          | SKPR-270            | Rippingdale        | Land off Brambling Walk  |
| 267SKPR-231SkillingtonLand to the West of Skillington268SKPR-210SwinsteadLand South West of the High Street /B117269SKPR-211SwinsteadLand North of the High Street /B1176270SKPR-90TallingtonLand to the North of Tallington271SKPR-225TallingtonLand East of Barholm Road272SKPR-186TwentyTwenty Farm273SKPR-180UffingtonLand to the North of West Hall Farm274SKPR-122WelbyLand to the south of Main Street, Welby275SKPR-212WelbyLand North of Main Street, Welby276SKPR-213WelbyLand North of Main Street, Welby277SKPR-214WelbyLand West of Wagon & Horses, Welby278SKPR-207Witham-on-the-HillLand ot the South Side of Cliff Road281SKPR-25WoolsthorpeLand on the South Side of Cliff Road281SKPR-33WoolsthorpeWoolsthorpe: Area (A)282SKPR-34WoolsthorpeWoolsthorpe: Area (C)Sites in the Open CountrysideLand South of Abbey Lane284SKPR-113SedgebrookLand East of School Lane285SKPR-253WilsthorpeLand South of Abbey Lane286SKPR-253WilsthorpeLand At Little Casterton Road288SKPR-106RutlandWoolfox, near Clipsham289SKPR-108RutlandLand west of Ryhall Road and to the north   | 265          | SKPR-79             | Ropsley            | Land at Ropsley  |
| 268SKPR-210SwinsteadLand South West of the High Street /B117269SKPR-211SwinsteadLand North of the High Street /B1176270SKPR-90TallingtonLand to the North of Tallington271SKPR-225TallingtonLand East of Barholm Road272SKPR-186TwentyTwenty Farm273SKPR-180UffingtonLand to the North of West Hall Farm274SKPR-122WelbyLand to the south of Main Street, Welby275SKPR-212WelbyLand North of Main Street, Welby276SKPR-213WelbyLand North of Main Street, Welby277SKPR-214WelbyLand West of Wagon & Horses, Welby278SKPR-207Witham-on-the-HillLand off Elm Ave279SKPR-25WoolsthorpeLand on the South Side of Cliff Road281SKPR-33WoolsthorpeWoolsthorpe: Area (A)282SKPR-34WoolsthorpeWoolsthorpe: Area (B)283SKPR-113SedgebrookLand South of Abbey Lane284SKPR-114SedgebrookLand South of Abbey Lane285SKPR-14SedgebrookLand South of Abbey Lane286SKPR-6RutlandWoolfox, near Clipsham289SKPR-108RutlandLand west of Ryhall Road and to the north   | 266          | SKPR-243            | Ropsley            | Land off Braceby Road  |
| 269SKPR-211SwinsteadLand North of the High Street /B1176270SKPR-90TallingtonLand to the North of Tallington271SKPR-225TallingtonLand East of Barholm Road272SKPR-186TwentyTwenty Farm273SKPR-180UffingtonLand to the North of West Hall Farm274SKPR-122WelbyLand to the south of Main Street, Welby275SKPR-212WelbyLand North of Main Street, Welby276SKPR-213WelbyLand North of Main Street, Welby277SKPR-214WelbyLand West of Wagon & Horses, Welby278SKPR-207Witham-on-the-HillLand at Bottom Street280SKPR-25WoolsthorpeLand on the South Side of Cliff Road281SKPR-33WoolsthorpeWoolsthorpe: Area (A)282SKPR-34WoolsthorpeWoolsthorpe: Area (B)283SKPR-35WoolsthorpeLand South of Abbey Lane284SKPR-113SedgebrookLand South of Abbey Lane285SKPR-114SedgebrookLand South of Abbey Lane286SKPR-25WilsthorpeLand to the South of Church Farm300SKPR-106RutlandWoolfox, near Clipsham289SKPR-108RutlandLand west of Ryhall Road and to the north   | 267          | SKPR-231            | Skillington        | Land to the West of Skillington                                |
| 270SKPR-90TallingtonLand to the North of Tallington271SKPR-225TallingtonLand East of Barholm Road272SKPR-186TwentyTwenty Farm273SKPR-180UffingtonLand to the North of West Hall Farm274SKPR-122WelbyLand to the south of Main Street, Welby275SKPR-212WelbyLand North of Main Street, Welby276SKPR-213WelbyLand North of Main Street, Welby277SKPR-214WelbyLand West of Wagon & Horses, Welby278SKPR-207Witham-on-the-HillLand off Elm Ave279SKPR-226Witham-on-the-HillLand on the South Side of Cliff Road281SKPR-33WoolsthorpeLand on the South Side of Cliff Road282SKPR-34WoolsthorpeWoolsthorpe: Area (A)283SKPR-35WoolsthorpeWoolThorpe: Area (C)Sites in the Open CountrysideLand South of Abbey Lane286SKPR-253WilsthorpeLand South of Abbey Lane286SKPR-253WilsthorpeLand to the South of Church FarmSites submitted within Rutland County CouncilLand At Little Casterton Road288SKPR-106RutlandWoolfox, near Clipsham289SKPR-108RutlandLand west of Ryhall Road and to the north  | 268          | SKPR-210            | Swinstead          | Land South West of the High Street /B1176                      |
| 271SKPR-225TallingtonLand East of Barholm Road272SKPR-186TwentyTwenty Farm273SKPR-180UffingtonLand to the North of West Hall Farm274SKPR-122WelbyLand to the south of Main Street, Welby275SKPR-212WelbyChurch Lane, Welby276SKPR-213WelbyLand North of Main Street, Welby277SKPR-214WelbyLand West of Wagon & Horses, Welby278SKPR-207Witham-on-the-HillLand off Elm Ave279SKPR-226Witham-on-the-HillLand at Bottom Street280SKPR-25WoolsthorpeLand on the South Side of Cliff Road281SKPR-33WoolsthorpeWoolsthorpe: Area (A)282SKPR-34WoolsthorpeWoolsthorpe: Area (B)283SKPR-35WoolsthorpeLand East of School Lane284SKPR-113SedgebrookLand South of Abbey Lane285SKPR-253WilsthorpeLand to the South of Church FarmSites submitted within Rutland County Council287SKPR-6288SKPR-106RutlandLand At Little Casterton Road289SKPR-108RutlandLand west of Ryhall Road and to the north  | 269          | SKPR-211            | Swinstead          | Land North of the High Street /B1176                           |
| 272SKPR-186TwentyTwenty Farm273SKPR-180UffingtonLand to the North of West Hall Farm274SKPR-122WelbyLand to the south of Main Street, Welby275SKPR-212WelbyChurch Lane, Welby276SKPR-213WelbyLand North of Main Street, Welby277SKPR-214WelbyLand West of Wagon & Horses, Welby278SKPR-207Witham-on-the-HillLand off Elm Ave279SKPR-226Witham-on-the-HillLand on the South Side of Cliff Road281SKPR-33WoolsthorpeWoolsthorpe: Area (A)282SKPR-34WoolsthorpeWoolSthorpe: Area (B)283SKPR-35WoolsthorpeLand East of School Lane284SKPR-113SedgebrookLand South of Abbey Lane285SKPR-253WilsthorpeLand to the South of Church FarmSites submitted within Rutland County CouncilLand At Little Casterton Road286SKPR-106RutlandWoolfox, near Clipsham289SKPR-108RutlandLand west of Ryhall Road and to the north   | 270          | SKPR-90             | Tallington         | Land to the North of Tallington                                |
| 273SKPR-180UffingtonLand to the North of West Hall Farm274SKPR-122WelbyLand to the south of Main Street, Welby275SKPR-212WelbyChurch Lane, Welby276SKPR-213WelbyLand North of Main Street, Welby277SKPR-214WelbyLand West of Wagon & Horses, Welby278SKPR-207Witham-on-the-HillLand off Elm Ave279SKPR-226Witham-on-the-HillLand at Bottom Street280SKPR-25WoolsthorpeLand on the South Side of Cliff Road281SKPR-33WoolsthorpeWoolsthorpe: Area (A)282SKPR-34WoolsthorpeWoolsthorpe: Area (B)283SKPR-113SedgebrookLand East of School Lane284SKPR-114SedgebrookLand South of Abbey Lane286SKPR-253WilsthorpeLand to the South of Church FarmSites submitted within Rutland County CouncilZand to the South of Church Farm288SKPR-106RutlandLand At Little Casterton Road289SKPR-108RutlandLand west of Ryhall Road and to the north   | 271          | SKPR-225            | Tallington         | Land East of Barholm Road                                      |
| 274SKPR-122WelbyLand to the south of Main Street, Welby275SKPR-212WelbyChurch Lane, Welby276SKPR-213WelbyLand North of Main Street, Welby277SKPR-214WelbyLand West of Wagon & Horses, Welby278SKPR-207Witham-on-the-HillLand off Elm Ave279SKPR-226Witham-on-the-HillLand at Bottom Street280SKPR-25WoolsthorpeLand on the South Side of Cliff Road281SKPR-33WoolsthorpeWoolsthorpe: Area (A)282SKPR-34WoolsthorpeWoolsthorpe: Area (B)283SKPR-35WoolsthorpeWoolThorpe: Area (C)Sites in the Open Countryside284SKPR-113SedgebrookLand East of School Lane285SKPR-253WilsthorpeLand to the South of Church FarmSites submitted within Rutland County CouncilLand At Little Casterton Road288SKPR-106RutlandLand west of Ryhall Road and to the north   | 272          | SKPR-186            | Twenty             | Twenty Farm  |
| 275SKPR-212WelbyChurch Lane, Welby276SKPR-213WelbyLand North of Main Street, Welby277SKPR-214WelbyLand West of Wagon & Horses, Welby278SKPR-207Witham-on-the-HillLand off Elm Ave279SKPR-226Witham-on-the-HillLand at Bottom Street280SKPR-25WoolsthorpeLand on the South Side of Cliff Road281SKPR-33WoolsthorpeWoolsthorpe: Area (A)282SKPR-34WoolsthorpeWoolsthorpe: Area (B)283SKPR-35WoolsthorpeWoolThorpe: Area (C)Sites in the Open Countryside284SKPR-113284SKPR-113SedgebrookLand South of Abbey Lane286SKPR-253WilsthorpeLand to the South of Church FarmSites submitted within Rutland County Council287SKPR-6288SKPR-106RutlandLand At Little Casterton Road289SKPR-108RutlandLand west of Ryhall Road and to the north  | 273          | SKPR-180            | Uffington          | Land to the North of West Hall Farm                            |
| 276SKPR-213WelbyLand North of Main Street, Welby277SKPR-214WelbyLand West of Wagon & Horses, Welby278SKPR-207Witham-on-the-HillLand off Elm Ave279SKPR-226Witham-on-the-HillLand at Bottom Street280SKPR-25WoolsthorpeLand on the South Side of Cliff Road281SKPR-33WoolsthorpeWoolsthorpe: Area (A)282SKPR-34WoolsthorpeWoolsthorpe: Area (B)283SKPR-35WoolsthorpeWoolThorpe: Area (C)Sites in the Open CountrysideEand Suth of Abbey Lane286SKPR-253WilsthorpeLand to the South of Church FarmSites submitted within Rutland County Council287SKPR-6288SKPR-106RutlandLand At Little Casterton Road289SKPR-108RutlandLand west of Ryhall Road and to the north   | 274          | SKPR-122            | Welby              | Land to the south of Main Street, Welby                        |
| 277SKPR-214WelbyLand West of Wagon & Horses, Welby278SKPR-207Witham-on-the-HillLand off Elm Ave279SKPR-226Witham-on-the-HillLand at Bottom Street280SKPR-25WoolsthorpeLand on the South Side of Cliff Road281SKPR-33WoolsthorpeWoolsthorpe: Area (A)282SKPR-34WoolsthorpeWoolsthorpe: Area (B)283SKPR-35WoolsthorpeWoolThorpe: Area (C)Sites in the Open Countryside284SKPR-113SedgebrookLand East of School Lane285SKPR-114SedgebrookLand South of Abbey Lane286SKPR-253WilsthorpeLand to the South of Church FarmSites submitted within Rutland County Council287SKPR-6RutlandLand At Little Casterton Road288SKPR-106RutlandWoolfox, near Clipsham289SKPR-108RutlandLand west of Ryhall Road and to the north   | 275          | SKPR-212            | Welby              | Church Lane, Welby   |
| 278SKPR-207Witham-on-the-HillLand off Elm Ave279SKPR-226Witham-on-the-HillLand at Bottom Street280SKPR-25WoolsthorpeLand on the South Side of Cliff Road281SKPR-33WoolsthorpeWoolsthorpe: Area (A)282SKPR-34WoolsthorpeWoolsthorpe: Area (B)283SKPR-35WoolsthorpeWoolThorpe: Area (C)Sites in the Open Countryside284SKPR-113SedgebrookLand East of School Lane285SKPR-114SedgebrookLand South of Abbey Lane286SKPR-253WilsthorpeLand to the South of Church FarmSites submitted within Rutland County Council287SKPR-6RutlandLand At Little Casterton Road288SKPR-106RutlandWoolfox, near Clipsham289SKPR-108RutlandLand west of Ryhall Road and to the north   | 276          | SKPR-213            | Welby              | Land North of Main Street, Welby                               |
| 279SKPR-226Witham-on-the-HillLand at Bottom Street280SKPR-25WoolsthorpeLand on the South Side of Cliff Road281SKPR-33WoolsthorpeWoolsthorpe: Area (A)282SKPR-34WoolsthorpeWoolsthorpe: Area (B)283SKPR-35WoolsthorpeWoolThorpe: Area (C)Sites in the Open Countryside284SKPR-113Sedgebrook285SKPR-114Sedgebrook286SKPR-253Wilsthorpe286SKPR-253WilsthorpeLand to the South of Church FarmSites submitted within Rutland County Council287SKPR-6Rutland288SKPR-106Rutland289SKPR-108RutlandLand west of Ryhall Road and to the north  | 277          | SKPR-214            | Welby              | Land West of Wagon & Horses, Welby                             |
| 280SKPR-25WoolsthorpeLand on the South Side of Cliff Road281SKPR-33WoolsthorpeWoolsthorpe: Area (A)282SKPR-34WoolsthorpeWoolsthorpe: Area (B)283SKPR-35WoolsthorpeWoolThorpe: Area (C)Sites in the Open Countryside284SKPR-113Sedgebrook285SKPR-114Sedgebrook286SKPR-253Wilsthorpe286SKPR-253WilsthorpeLand to the South of Church FarmSites submitted within Rutland County Council287SKPR-6Rutland288SKPR-106Rutland289SKPR-108RutlandLand west of Ryhall Road and to the north  | 278          | SKPR-207            | Witham-on-the-Hill | Land off Elm Ave   |
| 281SKPR-33WoolsthorpeWoolsthorpe: Area (A)282SKPR-34WoolsthorpeWoolsthorpe: Area (B)283SKPR-35WoolsthorpeWoolThorpe: Area (C)Sites in the Open Countryside284SKPR-113Sedgebrook285SKPR-114Sedgebrook286SKPR-253WilsthorpeLand to the South of Church FarmSites submitted within Rutland County Council287SKPR-6Rutland288SKPR-106Rutland289SKPR-108RutlandLand west of Ryhall Road and to the north  | 279          | SKPR-226            | Witham-on-the-Hill | Land at Bottom Street  |
| 282SKPR-34WoolsthorpeWoolsthorpe: Area (B)283SKPR-35WoolsthorpeWoolThorpe: Area (C)Sites in the Open Countryside284SKPR-113SedgebrookLand East of School Lane285SKPR-114SedgebrookLand South of Abbey Lane286SKPR-253WilsthorpeLand to the South of Church FarmSites submitted within Rutland County Council287SKPR-6RutlandLand At Little Casterton Road288SKPR-106RutlandWoolfox, near Clipsham289SKPR-108RutlandLand west of Ryhall Road and to the north   | 280          | SKPR-25             | Woolsthorpe        | Land on the South Side of Cliff Road                           |
| 283SKPR-35WoolsthorpeWoolThorpe: Area (C)Sites in the Open Countryside284SKPR-113SedgebrookLand East of School Lane285SKPR-114SedgebrookLand South of Abbey Lane286SKPR-253WilsthorpeLand to the South of Church FarmSites submitted within Rutland County CouncilLand At Little Casterton Road287SKPR-6RutlandLand At Little Casterton Road288SKPR-106RutlandWoolfox, near Clipsham289SKPR-108RutlandLand west of Ryhall Road and to the north  | 281          | SKPR-33             | Woolsthorpe        | Woolsthorpe: Area (A)  |
| Sites in the Open Countryside         284       SKPR-113       Sedgebrook       Land East of School Lane         285       SKPR-114       Sedgebrook       Land South of Abbey Lane         286       SKPR-253       Wilsthorpe       Land to the South of Church Farm         Sites submitted within Rutland County Council         287       SKPR-6       Rutland       Land At Little Casterton Road         288       SKPR-106       Rutland       Woolfox, near Clipsham         289       SKPR-108       Rutland       Land west of Ryhall Road and to the north   | 282          | SKPR-34             | Woolsthorpe        | Woolsthorpe: Area (B)  |
| 284SKPR-113SedgebrookLand East of School Lane285SKPR-114SedgebrookLand South of Abbey Lane286SKPR-253WilsthorpeLand to the South of Church FarmSites submitted within Rutland County Council287SKPR-6Rutland288SKPR-106Rutland289SKPR-108Rutland289SKPR-108Rutland   | 283          | SKPR-35             | Woolsthorpe        | WoolThorpe: Area (C)   |
| 285SKPR-114SedgebrookLand South of Abbey Lane286SKPR-253WilsthorpeLand to the South of Church FarmSites submitted within Rutland County Council287SKPR-6RutlandLand At Little Casterton Road288SKPR-106RutlandWoolfox, near Clipsham289SKPR-108RutlandLand west of Ryhall Road and to the north  | Sites in the | Open Countryside    |                    |  |
| 286       SKPR-253       Wilsthorpe       Land to the South of Church Farm         Sites submitted within Rutland County Council       287       SKPR-6       Rutland       Land At Little Casterton Road         288       SKPR-106       Rutland       Woolfox, near Clipsham         289       SKPR-108       Rutland       Land west of Ryhall Road and to the north   | 284          | SKPR-113            | Sedgebrook         | Land East of School Lane                                       |
| Sites submitted within Rutland County Council         287       SKPR-6       Rutland       Land At Little Casterton Road         288       SKPR-106       Rutland       Woolfox, near Clipsham         289       SKPR-108       Rutland       Land west of Ryhall Road and to the north  | 285          | SKPR-114            | Sedgebrook         | Land South of Abbey Lane                                       |
| 287SKPR-6RutlandLand At Little Casterton Road288SKPR-106RutlandWoolfox, near Clipsham289SKPR-108RutlandLand west of Ryhall Road and to the north   | 286          | SKPR-253            | Wilsthorpe         | Land to the South of Church Farm                               |
| 288SKPR-106RutlandWoolfox, near Clipsham289SKPR-108RutlandLand west of Ryhall Road and to the north  | Sites submi  | tted within Rutland | County Council     |  |
| 289 SKPR-108 Rutland Land west of Ryhall Road and to the north   | 287          | SKPR-6              | Rutland            | Land At Little Casterton Road                                  |
|  | 288          | SKPR-106            | Rutland            | Woolfox, near Clipsham   |
|  | 289          | SKPR-108            | Rutland            | Land west of Ryhall Road and to the north of STM1-H1, Stamford |

## <u>SKPR-17</u>

| Site Name      | Land at Trent Road |
|----------------|--------------------|
| Site Area (ha) | 0.32               |

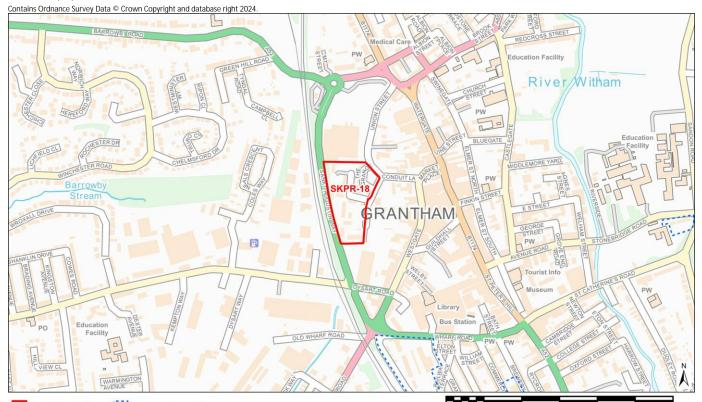
| Character Starts         Besiden Park           Earles field         Earles field           Earles field         Earles field </th <th></th> <th></th>   |  |   |
|--|--|---|
| Assessed Site       Surrounding Site         AR QUALITY         Air Quality Management Area (AQMA)       Distance: 1415m - South Kesteven District Council No 6         % Overlap with Site Boundary (if any):         BIODIVERSITY AND GEODIVERSITY         Internationally Protected Site       Distance: The nearest internationally protected site is more than 15km away         % Overlap with Site Boundary (if any):       Distance: 4239m - Woodnook Valley         % Overlap with Site Boundary (if any):       Distance: 3020m - Little Ponton Quary         % Overlap with Site Boundary (if any):       Local Geological Site         Øistance: 3974m - Harlaxton No 4 (H-Ingerton) Quary       % Overlap with Site Boundary (if any):         Local Wildlife Site       Distance: 1659m - Harlaxton No 4 (H-Ingerton) Quary         % Overlap with Site Boundary (if any):       Distance: 1659m - Harlaxton Wood         % Overlap with Site Boundary (if any):       Distance: 1659m - Harlaxton Wood         % Overlap with Site Boundary (if any):       Distance: The nearest LNR is more than 15km away         % Overlap with Site Boundary (if any):       Distance: 1659m - Harlaxton Wood         % Overlap with Site Boundary (if any):       Distance: The nearest LNR is more than 15km away         % Overlap with Site Boundary (if any):       Distance: 1659m - Harlaxton Wood         % Overlap with Site Boundary (if any):       Distance: 462m - Deciduous  |  | e ducation<br>Facility<br>Belling<br>Belling<br>Belling<br>Belling<br>Belling<br>Belling<br>Belling<br>Belling<br>Belling<br>Belling<br>Belling<br>Belling<br>Belling<br>Belling<br>Belling<br>Belling<br>Belling<br>Belling<br>Belling<br>Belling<br>Belling<br>Belling<br>Belling<br>Belling<br>Belling<br>Belling<br>Belling<br>Belling<br>Belling<br>Belling<br>Belling<br>Belling<br>Belling<br>Belling<br>Belling<br>Belling<br>Belling<br>Belling<br>Belling<br>Belling<br>Belling<br>Belling<br>Belling<br>Belling<br>Belling<br>Belling<br>Belling<br>Belling<br>Belling<br>Belling<br>Belling<br>Belling<br>Belling<br>Belling<br>Belling<br>Belling<br>Belling<br>Belling<br>Belling<br>Belling<br>Belling<br>Belling<br>Belling<br>Belling<br>Belling<br>Belling<br>Belling<br>Belling<br>Belling<br>Belling<br>Belling<br>Belling<br>Belling<br>Belling<br>Belling<br>Belling<br>Belling<br>Belling<br>Belling<br>Belling<br>Belling<br>Belling<br>Belling<br>Belling<br>Belling<br>Belling<br>Belling<br>Belling<br>Belling<br>Belling<br>Belling<br>Belling<br>Belling<br>Belling<br>Belling<br>Belling<br>Belling<br>Belling<br>Belling<br>Belling<br>Belling<br>Belling<br>Belling<br>Belling<br>Belling<br>Belling<br>Belling<br>Belling<br>Belling<br>Belling<br>Belling<br>Belling<br>Belling<br>Belling<br>Belling<br>Belling<br>Belling<br>Belling<br>Belling<br>Belling<br>Belling<br>Belling<br>Belling<br>Belling<br>Belling<br>Belling<br>Belling<br>Belling<br>Belling<br>Belling<br>Belling<br>Belling<br>Belling<br>Belling<br>Belling<br>Belling<br>Belling<br>Belling<br>Belling<br>Belling<br>Belling<br>Belling<br>Belling<br>Belling<br>Belling<br>Belling<br>Belling<br>Belling<br>Belling<br>Belling<br>Belling<br>Belling<br>Belling<br>Belling<br>Belling<br>Belling<br>Belling<br>Belling<br>Belling<br>Belling<br>Belling<br>Belling<br>Belling<br>Belling<br>Belling<br>Belling<br>Belling<br>Belling<br>Belling<br>Belling<br>Belling<br>Belling<br>Belling<br>Belling<br>Belling<br>Belling<br>Belling<br>Belling<br>Belling<br>Belling<br>Belling<br>Belling<br>Belling<br>Belling<br>Belling<br>Belling<br>Belling<br>Belling<br>Belling<br>Belling<br>Belling<br>Belling<br>Belling<br>Belling<br>Belling<br>Belling<br>Belling<br>Belling<br>Belling<br>Belling<br>Belling<br>Belling<br>Belling<br>Belling<br>Belling<br>Belling<br>Belling<br>Belling<br>Belling<br>Belling<br>Belling<br>Belling<br>Belling<br>Belling<br>Belling<br>Belling<br>Belling<br>Belling<br>Belling<br>Belling<br>Belling<br>Belling<br>Belling<br>Belling<br>Belling<br>Belling<br>Belling<br>Belling<br>Belling<br>Belling<br>Belling<br>Belling<br>Belling<br>Belling<br>Belling<br>Belling<br>Belling<br>Belling<br>Belling<br>Belling<br>Belling<br>Belling<br>Belling<br>Belling<br>Belling<br>Belling<br>Belling<br>Belling<br>Belling<br>Belling<br>Belling<br>Belling<br>Belling<br>Be |
| AIR QUALITY         Distance: 1415m - South Kesteven District Council No 6           Air Quality Management Area (AQMA)         Distance: 1415m - South Kesteven District Council No 6           % Overlap with Site Boundary (if any):         BIODIVERSITY AND GEODIVERSITY           Internationally Protected Site         Distance: The nearest internationally protected site is more than 15km away           % Overlap with Site Boundary (if any):         Distance: 3802m - Woodnook Valley           % Overlap with Site Boundary (if any):         Distance: 3802m - Little Ponton Quarry           % Overlap with Site Boundary (if any):         Distance: 3974m - Harlaxton No 4 (Hungerton) Quarry           % Overlap with Site Boundary (if any):         Distance: 3659m - Harlaxton No 4 (Hungerton) Quarry           % Overlap with Site Boundary (if any):         Distance: 1659m - Harlaxton No 4           Local Wildlife Site         Distance: 1659m - Harlaxton No 4           % Overlap with Site Boundary (if any):         Distance: 1659m - Harlaxton Wood           % Overlap with Site Boundary (if any):         Distance: 1659m - Harlaxton Wood           % Overlap with Site Boundary (if any):         Distance: 1659m - Harlaxton Wood           % Overlap with Site Boundary (if any):         Distance: 1659m - Harlaxton Wood           % Overlap with Site Boundary (if any):         Distance: 1659m - Harlaxton Wood           % Overlap with Site Boundary (if any):         Distance: 1659m - Har  |  | CAP 13 Education  |
| Air Quality Management Area (AQMA)       Distance: 1415m - South Kesteven District Council No 6         % Overlap with Site Boundary (if any):         BIODIVERSITY AND GEODIVERSITY         Internationally Protected Site       Distance: The nearest internationally protected site is more than 15km away         % Overlap with Site Boundary (if any):       Distance: 4239m - Woodnook Valley         % Overlap with Site Boundary (if any):       Distance: 3802m - Little Ponton Quarry         % Overlap with Site Boundary (if any):       Distance: 3802m - Little Ponton Quarry         % Overlap with Site Boundary (if any):       Distance: 3802m - Little Ponton Quarry         % Overlap with Site Boundary (if any):       Distance: 3974m - Harlaxton No 4 (Hungerton) Quarry         % Overlap with Site Boundary (if any):       Distance: 1659m - Harlaxton No 4 (Hungerton) Quarry         % Overlap with Site Boundary (if any):       Distance: 1659m - Harlaxton No 4 (Hungerton) Quarry         % Overlap with Site Boundary (if any):       Distance: 1659m - Harlaxton Wood         % Overlap with Site Boundary (if any):       Distance: 1659m - Harlaxton Wood         Ancient Woodland       Distance: 1659m - Harlaxton Wood         % Overlap with Site Boundary (if any):       Distance: 1659m - Harlaxton Wood         Priority Habitat       Distance: 1626m - Deciduous woodland         % Overlap with Site Boundary (if any):       Distance: 1626m - Deciduous woodland  |  | 100 0 100 200 300 400 500 m   |
| % Overlap with Site Boundary (if any):         BIODIVERSITY AND GEODIVERSITY         Internationally Protected Site       Distance: The nearest internationally protected site is more than 15km away         % Overlap with Site Boundary (if any):       Site of Special Scientific Interest (SSSI)         Distance: 4239m - Woodnook Valley       % Overlap with Site Boundary (if any):         Local Geological Site       Distance: 3802m - Little Ponton Quarry         % Overlap with Site Boundary (if any):       Distance: 3802m - Little Ponton Quarry         % Overlap with Site Boundary (if any):       Distance: 3974m - Harlaxton No 4 (Hungerton) Quarry         % Overlap with Site Boundary (if any):       Distance: 1659m - Harlaxton Wood         Local Nature Reserve       Distance: 1659m - Harlaxton Wood         % Overlap with Site Boundary (if any):       Distance: 1659m - Harlaxton Wood         Ancient Woodland       Distance: 1659m - Harlaxton Wood         % Overlap with Site Boundary (if any):       Distance: 1659m - Harlaxton Wood         % Overlap with Site Boundary (if any):       Distance: 1659m - Harlaxton Wood         % Overlap with Site Boundary (if any):       Distance: 1659m - Harlaxton Wood         % Overlap with Site Boundary (if any):       Distance: 1659m - Harlaxton Wood         % Overlap with Site Boundary (if any):       Distance: 4659m - Deciduous woodland         % Overlap with Site Boundary (if any):<   |  |   |
| BIODIVERSITY AND GEODIVERSITY           Internationally Protected Site         Distance: The nearest internationally protected site is more than 15km away<br>% Overlap with Site Boundary (if any):           Site of Special Scientific Interest (SSSI)         Distance: 4239m - Woodnook Valley<br>% Overlap with Site Boundary (if any):           Local Geological Site         Distance: 3802m - Little Ponton Quarry<br>% Overlap with Site Boundary (if any):           Regionally Important Geological Site         Distance: 3974m - Harlaxton No 4 (Hungerton) Quarry<br>% Overlap with Site Boundary (if any):           Local Wildlife Site         Distance: 1659m - Harlaxton Wood   | Air Quality Management Area (AQMA)   |   |
| Internationally Protected Site         Distance: The nearest internationally protected site is more than 15km away           % Overlap with Site Boundary (if any):         Distance:4239m - Woodnook Valley           % Overlap with Site Boundary (if any):         Distance:4239m - Woodnook Valley           % Overlap with Site Boundary (if any):         Distance:3022m - Little Ponton Quarry           % Overlap with Site Boundary (if any):         Distance: 3974m - Harlaxton No 4 (Hungerton) Quarry           % Overlap with Site Boundary (if any):         Distance: 1659m - Harlaxton No 4 (Hungerton) Quarry           % Overlap with Site Boundary (if any):         Distance: 1659m - Harlaxton Wood           Local Wildlife Site         Distance: The nearest LNR is more than 15km away           % Overlap with Site Boundary (if any):         Dostance: 1659m - Harlaxton Wood           Local Nature Reserve         Distance: 1659m - Harlaxton Wood           % Overlap with Site Boundary (if any):         Distance: 1659m - Harlaxton Wood           Ancient Woodland         Distance: 1659m - Harlaxton Wood           % Overlap with Site Boundary (if any):         Distance: 462m - Deciduous woodland           % Overlap with Site Boundary (if any):         Distance: 1659m - Harlaxton Wood           % Overlap with Site Boundary (if any):         Distance: 462m - Deciduous woodland           % Overlap with Site Boundary (if any):         Distance: 1846m - Angel And Royal Hotel </th <th></th> <th>% Overlap with Site Boundary (if any):</th> |  | % Overlap with Site Boundary (if any):  |
| % Overlap with Site Boundary (if any):         Site of Special Scientific Interest (SSSI)         Distance:4239m - Woodnook Valley         % Overlap with Site Boundary (if any):         Local Geological Site         Distance:3802m - Little Ponton Quarry         % Overlap with Site Boundary (if any):         Regionally Important Geological Site         Distance:3974m - Harlaxton No 4 (Hungerton) Quarry         % Overlap with Site Boundary (if any):         Local Wildlife Site         Distance: 1659m - Harlaxton Wood         % Overlap with Site Boundary (if any):         Local Nature Reserve         Distance: 1659m - Harlaxton Wood         % Overlap with Site Boundary (if any):         Local Nature Reserve         Distance: 1659m - Harlaxton Wood         % Overlap with Site Boundary (if any):         Ancient Woodland       Distance: 1659m - Harlaxton Wood         % Overlap with Site Boundary (if any):         Priority Habitat       Distance: 1659m - Harlaxton Wood         % Overlap with Site Boundary (if any):         Itstop: Local Villoling       Distance: 1659m - Harlaxton Wood         % Overlap with Site Boundary (if any):       Distance: 1659m - Harlaxton Wood         % Overlap with Site Boundary (if any):       Distance: 1659m - Harlaxton Wood         % Overlap with Site   |  |   |
| Site of Special Scientific Interest (SSSI)       Distance:4239m - Woodnook Valley         % Overlap with Site Boundary (if any):       Distance: 3802m - Little Ponton Quarry         % Overlap with Site Boundary (if any):       Distance: 3802m - Little Ponton Quarry         % Overlap with Site Boundary (if any):       Distance: 3974m - Harlaxton No 4 (Hungerton) Quarry         % Overlap with Site Boundary (if any):       Distance: 1659m - Harlaxton No 4 (Hungerton) Quarry         % Overlap with Site Boundary (if any):       Distance: 1659m - Harlaxton Wood         % Overlap with Site Boundary (if any):       Distance: 1659m - Harlaxton Wood         % Overlap with Site Boundary (if any):       Distance: 1659m - Harlaxton Wood         Ancient Woodland       Distance: 1659m - Harlaxton Wood         % Overlap with Site Boundary (if any):       Distance: 1659m - Harlaxton Wood         % Overlap with Site Boundary (if any):       Distance: 1659m - Harlaxton Wood         % Overlap with Site Boundary (if any):       Distance: 1659m - Harlaxton Wood         % Overlap with Site Boundary (if any):       Distance: 462m - Deciduous woodland         % Overlap with Site Boundary (if any):       Distance: 462m - Deciduous woodland         % Overlap with Site Boundary (if any):       Distance: 1846m - Angel And Royal Hotel         No. of Grade I Listed Building       Distance: 1793m - George Hotel         No. of Grade II Listed Buildings within Site  | Internationally Protected Site   |   |
| % Overlap with Site Boundary (if any):         Local Geological Site       Distance: 3802m - Little Ponton Quarry         % Overlap with Site Boundary (if any):         Regionally Important Geological Site       Distance: 3974m - Harlaxton No 4 (Hungerton) Quarry         % Overlap with Site Boundary (if any):         Local Wildlife Site       Distance: 1659m - Harlaxton No 4 (Hungerton) Quarry         % Overlap with Site Boundary (if any):         Local Nature Reserve       Distance: 1659m - Harlaxton Wood         % Overlap with Site Boundary (if any):         Local Nature Reserve       Distance: The nearest LNR is more than 15km away         % Overlap with Site Boundary (if any):         Ancient Woodland       Distance: 1659m - Harlaxton Wood         % Overlap with Site Boundary (if any):         Priority Habitat       Distance: 1659m - Harlaxton Wood         % Overlap with Site Boundary (if any):         Priority Habitat       Distance: 1659m - Harlaxton Wood         % Overlap with Site Boundary (if any):         HISTORIC ENVIRONMENT         Grade I Listed Building       Distance: 1846m - Angel And Royal Hotel         No. of Grade I Listed Building       Distance: 1793m - George Hotel         No. of Grade II* Listed Buildings within Site Boundary (if any): 0       Distance: 1793m - George Hotel         No. of Grade II Listed Buildings within Site   | Site of Spacial Scientific Interact (SSSI)   |   |
| Local Geological Site         Distance: 3802m - Little Ponton Quary           % Overlap with Site Boundary (if any):           Regionally Important Geological Site         Distance: 3974m - Harlaxton No 4 (Hungerton) Quary           % Overlap with Site Boundary (if any):         Distance: 1659m - Harlaxton Wood           % Overlap with Site Boundary (if any):         Distance: 1659m - Harlaxton Wood           % Overlap with Site Boundary (if any):         Distance: 1659m - Harlaxton Wood           % Overlap with Site Boundary (if any):         Distance: The nearest LNR is more than 15km away           % Overlap with Site Boundary (if any):         Distance: 1659m - Harlaxton Wood           Ancient Woodland         Distance: 1659m - Harlaxton Wood           % Overlap with Site Boundary (if any):         Distance: 1659m - Harlaxton Wood           % Overlap with Site Boundary (if any):         Distance: 1659m - Harlaxton Wood           % Overlap with Site Boundary (if any):         Overlap with Site Boundary (if any):           Priority Habitat         Distance: 1659m - Deciduous woodland           % Overlap with Site Boundary (if any):         Overlap with Site Boundary (if any):           Grade I Listed Building         Distance: 1846m - Angel And Royal Hotel           No. of Grade I Listed Buildings within Site Boundary (if any): 0         Distance: 1793m - George Hotel           No. of Grade II* Listed Buildings within Site Boundary (if any): 0 <td>Sile of Special Scientific Interest (SSSI)</td> <td></td>          | Sile of Special Scientific Interest (SSSI)   |   |
| % Overlap with Site Boundary (if any):         Regionally Important Geological Site       Distance: 3974m - Harlaxton No 4 (Hungerton) Quarry         % Overlap with Site Boundary (if any):       Distance: 1659m - Harlaxton Wood         Local Wildlife Site       Distance: 1659m - Harlaxton Wood         % Overlap with Site Boundary (if any):       Distance: 1659m - Harlaxton Wood         Local Nature Reserve       Distance: The nearest LNR is more than 15km away         % Overlap with Site Boundary (if any):       Distance: 1659m - Harlaxton Wood         Ancient Woodland       Distance: 1659m - Harlaxton Wood         % Overlap with Site Boundary (if any):       Distance: 1659m - Harlaxton Wood         Priority Habitat       Distance: 462m - Deciduous woodland         % Overlap with Site Boundary (if any):       Distance: 462m - Deciduous woodland         % Overlap with Site Boundary (if any):       Distance: 1846m - Angel And Royal Hotel         Reader Listed Building       Distance: 1846m - Angel And Royal Hotel         No. of Grade I Listed Buildings within Site Boundary (if any): 0       Grade I Listed Building         Grade II* Listed Building       Distance: 1793m - George Hotel         No. of Grade II Listed Buildings within Site Boundary (if any): 0       Grade II* Listed Buildings within Site Boundary (if any): 0   | Local Geological Site  |   |
| Regionally Important Geological Site       Distance: 3974m - Harlaxton No 4 (Hungerton) Quarry         % Overlap with Site Boundary (if any):         Local Wildlife Site       Distance: 1659m - Harlaxton Wood         % Overlap with Site Boundary (if any):         Local Nature Reserve       Distance: The nearest LNR is more than 15km away         % Overlap with Site Boundary (if any):         Ancient Woodland       Distance: 1659m - Harlaxton Wood         % Overlap with Site Boundary (if any):         Priority Habitat       Distance: 1659m - Harlaxton Wood         % Overlap with Site Boundary (if any):         Priority Habitat       Distance: 1659m - Harlaxton Wood         % Overlap with Site Boundary (if any):         Priority Habitat       Distance: 1659m - Deciduous woodland         % Overlap with Site Boundary (if any):         HISTORIC ENVIRONMENT         Grade I Listed Building       Distance: 1846m - Angel And Royal Hotel         No. of Grade I Listed Buildings within Site Boundary (if any): 0       Grade I Listed Buildings within Site Boundary (if any): 0         Grade II* Listed Building       Distance: 1793m - George Hotel       No. of Grade II* Listed Buildings within Site Boundary (if any): 0         Grade II Listed Building       Distance: 1052m - Harlaxton Lower Lodge Farmhouse       Distance: 1052m - Harlaxton Lower Lodge Farmhouse  |  |   |
| % Overlap with Site Boundary (if any):         Local Wildlife Site       Distance: 1659m - Harlaxton Wood         % Overlap with Site Boundary (if any):         Local Nature Reserve       Distance: The nearest LNR is more than 15km away         % Overlap with Site Boundary (if any):         Ancient Woodland       Distance: 1659m - Harlaxton Wood         % Overlap with Site Boundary (if any):         Ancient Woodland       Distance: 1659m - Harlaxton Wood         % Overlap with Site Boundary (if any):         Priority Habitat       Distance: 462m - Deciduous woodland         % Overlap with Site Boundary (if any):         Priority Habitat       Distance: 462m - Deciduous woodland         % Overlap with Site Boundary (if any):         HISTORIC ENVIRONMENT         Grade I Listed Building       Distance: 1846m - Angel And Royal Hotel         No. of Grade I Listed Buildings within Site Boundary (if any): 0       Distance: 1793m - George Hotel         No. of Grade II* Listed Building       Distance: 1793m - George Hotel         No. of Grade II* Listed Building       Distance: 1052m - Harlaxton Lower Lodge Farmhouse  | Regionally Important Geological Site   |   |
| Local Wildlife Site       Distance: 1659m - Harlaxton Wood         % Overlap with Site Boundary (if any):         Local Nature Reserve       Distance: The nearest LNR is more than 15km away         % Overlap with Site Boundary (if any):         Ancient Woodland       Distance: 1659m - Harlaxton Wood         % Overlap with Site Boundary (if any):         Priority Habitat       Distance: 1659m - Harlaxton Wood         % Overlap with Site Boundary (if any):         Priority Habitat       Distance: 462m - Deciduous woodland         % Overlap with Site Boundary (if any):         HISTORIC ENVIRONMENT         Grade I Listed Building         Distance: 1793m - George Hotel         No. of Grade I Listed Buildings within Site Boundary (if any): 0         Grade II Listed Building       Distance: 1793m - George Hotel         No. of Grade II* Listed Buildings within Site Boundary (if any): 0         Grade II Listed Building       Distance: 1052m - Harlaxton Lower Lodge Farmhouse  |  |   |
| % Overlap with Site Boundary (if any):         Local Nature Reserve       Distance: The nearest LNR is more than 15km away         % Overlap with Site Boundary (if any):         Ancient Woodland       Distance: 1659m - Harlaxton Wood         % Overlap with Site Boundary (if any):         Priority Habitat       Distance: 462m - Deciduous woodland         % Overlap with Site Boundary (if any):         Priority Habitat       Distance: 462m - Deciduous woodland         % Overlap with Site Boundary (if any):         HISTORIC ENVIRONMENT         Grade I Listed Building       Distance: 1846m - Angel And Royal Hotel         No. of Grade I Listed Building       Distance: 1793m - George Hotel         No. of Grade II* Listed Building       Distance: 1793m - George Hotel         No. of Grade II* Listed Building       Distance: 1793m - George Hotel         No. of Grade II* Listed Building       Distance: 1793m - George Hotel         No. of Grade II* Listed Buildings within Site Boundary (if any): 0       Distance: 1052m - Harlaxton Lower Lodge Farmhouse   | I ocal Wildlife Site   |   |
| Local Nature Reserve       Distance: The nearest LNR is more than 15km away         % Overlap with Site Boundary (if any):         Ancient Woodland       Distance: 1659m - Harlaxton Wood         % Overlap with Site Boundary (if any):         Priority Habitat       Distance: 462m - Deciduous woodland         % Overlap with Site Boundary (if any):         Priority Habitat       Distance: 462m - Deciduous woodland         % Overlap with Site Boundary (if any):         HISTORIC ENVIRONMENT         Grade I Listed Building         Distance: 1846m - Angel And Royal Hotel         No. of Grade I Listed Building         Distance: 1793m - George Hotel         No. of Grade II* Listed Building         Distance: 1793m - George Hotel         No. of Grade II* Listed Buildings within Site Boundary (if any): 0         Grade II Listed Building       Distance: 1793m - George Hotel         No. of Grade II* Listed Buildings within Site Boundary (if any): 0         Grade II Listed Building       Distance: 1052m - Harlaxton Lower Lodge Farmhouse  |  |   |
| % Overlap with Site Boundary (if any):         Ancient Woodland       Distance: 1659m - Harlaxton Wood         % Overlap with Site Boundary (if any):         Priority Habitat       Distance: 462m - Deciduous woodland         % Overlap with Site Boundary (if any):         Priority Habitat       Distance: 462m - Deciduous woodland         % Overlap with Site Boundary (if any):         HISTORIC ENVIRONMENT         Grade I Listed Building         Distance: 1846m - Angel And Royal Hotel         No. of Grade I Listed Buildings within Site Boundary (if any): 0         Grade II* Listed Building       Distance: 1793m - George Hotel         No. of Grade II Listed Buildings within Site Boundary (if any): 0       Distance: 1793m - George Hotel         No. of Grade II * Listed Buildings within Site Boundary (if any): 0       Distance: 1793m - George Hotel         No. of Grade II * Listed Buildings within Site Boundary (if any): 0       Distance: 1793m - George Hotel  | Local Nature Reserve   |   |
| Ancient Woodland       Distance: 1659m - Harlaxton Wood         % Overlap with Site Boundary (if any):         Priority Habitat       Distance: 462m - Deciduous woodland         % Overlap with Site Boundary (if any):         HISTORIC ENVIRONMENT         Grade I Listed Building         Distance: 1846m - Angel And Royal Hotel         No. of Grade I Listed Building         Distance: 1793m - George Hotel         No. of Grade II* Listed Building         Distance: 1792m - George Hotel         No. of Grade II* Listed Buildings within Site Boundary (if any): 0         Distance: 1052m - Harlaxton Lower Lodge Farmhouse   |  |   |
| % Overlap with Site Boundary (if any):         Priority Habitat       Distance: 462m - Deciduous woodland         % Overlap with Site Boundary (if any):         % Overlap with Site Boundary (if any):         HISTORIC ENVIRONMENT         Grade I Listed Building         Distance: 1846m - Angel And Royal Hotel         No. of Grade I Listed Buildings within Site Boundary (if any): 0         Grade II* Listed Building         Distance: 1793m - George Hotel         No. of Grade II* Listed Buildings within Site Boundary (if any): 0         Grade II Listed Building   | Anaiont Woodland   |   |
| Priority Habitat       Distance: 462m - Deciduous woodland         % Overlap with Site Boundary (if any):       %         HISTORIC ENVIRONMENT       Distance: 1846m - Angel And Royal Hotel         Grade I Listed Building       Distance: 1846m - Angel And Royal Hotel         No. of Grade I Listed Buildings within Site Boundary (if any): 0         Grade II* Listed Building       Distance: 1793m - George Hotel         No. of Grade II* Listed Buildings within Site Boundary (if any): 0       Distance: 1052m - Harlaxton Lower Lodge Farmhouse  |  |   |
| % Overlap with Site Boundary (if any):         HISTORIC ENVIRONMENT         Grade I Listed Building       Distance: 1846m - Angel And Royal Hotel         No. of Grade I Listed Buildings within Site Boundary (if any): 0         Grade II* Listed Building       Distance: 1793m - George Hotel         No. of Grade II* Listed Buildings within Site Boundary (if any): 0         Grade II Listed Building       Distance: 1052m - Harlaxton Lower Lodge Farmhouse  |  | % Overlap with Site Boundary (if any):  |
| HISTORIC ENVIRONMENT         Grade I Listed Building       Distance: 1846m - Angel And Royal Hotel         No. of Grade I Listed Buildings within Site Boundary (if any): 0         Grade II* Listed Building       Distance: 1793m - George Hotel         No. of Grade II* Listed Buildings within Site Boundary (if any): 0         Grade II Listed Building       Distance: 1052m - Harlaxton Lower Lodge Farmhouse   |  |   |
| Grade I Listed Building       Distance: 1846m - Angel And Royal Hotel         No. of Grade I Listed Buildings within Site Boundary (if any): 0         Grade II* Listed Building       Distance: 1793m - George Hotel         No. of Grade II* Listed Buildings within Site Boundary (if any): 0         Grade II Listed Building       Distance: 1793m - George Hotel         No. of Grade II* Listed Buildings within Site Boundary (if any): 0         Grade II Listed Building       Distance: 1052m - Harlaxton Lower Lodge Farmhouse   |  | Distance: 462m - Deciduous woodland   |
| No. of Grade I Listed Buildings within Site Boundary (if any): 0         Grade II* Listed Building       Distance: 1793m - George Hotel         No. of Grade II* Listed Buildings within Site Boundary (if any): 0         Grade II Listed Building       Distance: 1052m - Harlaxton Lower Lodge Farmhouse  |  | Distance: 462m - Deciduous woodland   |
| Grade II* Listed Building       Distance: 1793m - George Hotel         No. of Grade II* Listed Buildings within Site Boundary (if any): 0         Grade II Listed Building         Distance: 1052m - Harlaxton Lower Lodge Farmhouse   | Priority Habitat   | Distance: 462m - Deciduous woodland   |
| No. of Grade II* Listed Buildings within Site Boundary (if any): 0           Grade II Listed Building         Distance: 1052m - Harlaxton Lower Lodge Farmhouse  | Priority Habitat<br>HISTORIC ENVIRONMENT   | Distance: 462m - Deciduous woodland<br>% Overlap with Site Boundary (if any):   |
| Grade II Listed Building Distance: 1052m - Harlaxton Lower Lodge Farmhouse   | Priority Habitat<br>HISTORIC ENVIRONMENT   | Distance: 462m - Deciduous woodland         % Overlap with Site Boundary (if any):         Distance: 1846m - Angel And Royal Hotel  |
|  | Priority Habitat<br>HISTORIC ENVIRONMENT<br>Grade I Listed Building  | Distance: 462m - Deciduous woodland         % Overlap with Site Boundary (if any):         Distance: 1846m - Angel And Royal Hotel         No. of Grade I Listed Buildings within Site Boundary (if any): 0   |
| No. of Grade II Listed Buildings within Site Boundary (if any): 0  | Priority Habitat<br>HISTORIC ENVIRONMENT<br>Grade I Listed Building  | Distance: 462m - Deciduous woodland         % Overlap with Site Boundary (if any):         Distance: 1846m - Angel And Royal Hotel         No. of Grade I Listed Buildings within Site Boundary (if any): 0         Distance: 1793m - George Hotel  |
|  | Priority Habitat<br>HISTORIC ENVIRONMENT<br>Grade I Listed Building<br>Grade II* Listed Building                             | Distance: 462m - Deciduous woodland         % Overlap with Site Boundary (if any):         Distance: 1846m - Angel And Royal Hotel         No. of Grade I Listed Buildings within Site Boundary (if any): 0         Distance: 1793m - George Hotel         No. of Grade II* Listed Buildings within Site Boundary (if any): 0   |
| Scheduled Monument         Distance: 1725m - Conduit House, Market Place   | Priority Habitat<br>HISTORIC ENVIRONMENT<br>Grade I Listed Building<br>Grade II* Listed Building<br>Grade II Listed Building | Distance: 462m - Deciduous woodland         % Overlap with Site Boundary (if any):         Distance: 1846m - Angel And Royal Hotel         No. of Grade I Listed Buildings within Site Boundary (if any): 0         Distance: 1793m - George Hotel         No. of Grade II* Listed Buildings within Site Boundary (if any): 0         Distance: 1052m - Harlaxton Lower Lodge Farmhouse         No. of Grade II Listed Buildings within Site Boundary (if any): 0   |
| % Overlap with Site Boundary (if any):   | Priority Habitat<br>HISTORIC ENVIRONMENT<br>Grade I Listed Building<br>Grade II* Listed Building<br>Grade II Listed Building | Distance: 462m - Deciduous woodland         % Overlap with Site Boundary (if any):         Distance: 1846m - Angel And Royal Hotel         No. of Grade I Listed Buildings within Site Boundary (if any): 0         Distance: 1793m - George Hotel         No. of Grade II* Listed Buildings within Site Boundary (if any): 0         Distance: 1052m - Harlaxton Lower Lodge Farmhouse         No. of Grade II Listed Buildings within Site Boundary (if any): 0         Distance: 1725m - Conduit House, Market Place   |

| Conservation Area                            | Distance: 1436m - Grantham Conservation Area                                       |
|--|--|
|  | % Overlap with Site Boundary (if any):   |
| Registered Park and Garden                   | Distance: 1400m - Harlaxton Manor  |
|  | % Overlap with Site Boundary (if any):   |
| LANDSCAPE                                    |  |
| Tree Preservation Order (TPO)                | Distance: 558m - 7-Grantham (Dysart Road)  |
|  | No. of TPO's within Site Boundary (if any): 0                                      |
|  |  |
| Flood Zone 2                                 | Distance: 499  |
|  | % Overlap with Site Boundary (if any):   |
| Flood Zone 3                                 | Distance: 501  |
|  | % Overlap with Site Boundary (if any):   |
| LAND, SOIL, AND WATER RESOURCES              |  |
| Agricultural Land Classification – Grade I   | % Overlap with Site Boundary (if any): No Overlap with Grade 1 Agricultural Land   |
| Agricultural Land Classification – Grade II  | % Overlap with Site Boundary (if any): 0% - Overlap with Grade 2 Agricultural Land |
| Agricultural Land Classification – Grade III | % Overlap with Site Boundary (if any): No Overlap with Grade 3 Agricultural Land   |
| Mineral Safeguarding Area                    | % Overlap with Site Boundary (if any):   |
| Mineral Consultation Area                    | % Overlap with Site Boundary (if any):   |
|  |  |
| River  | Distance: 477m   |
|  | % Overlap with Site Boundary (if any):   |
| Source Protection Zone                       | % Overlap with Site Boundary (if any): No overlap with Source Protection Zones     |
| COMMUNITY WELLBEING                          |  |
| Employment Site                              | Distance: 1533m - SKLP323  |
|  | % Overlap with Site Boundary (if any):   |
| Primary Service - Shop                       | Distance: 118m   |
|  | No. of Shops within Site Boundary (if any): 0                                      |
| Primary Service – Primary School             | Distance: 76m  |
|  | No. of Primary Schools within Site Boundary (if any): 0                            |
| Primary Service – Secondary School/College   | Distance: 518m   |
|  | No. of Secondary Schools/Colleges within Site Boundary (if any): 0                 |
| Primary Service – Surgery                    | Distance: 151m   |
|  | No. of Surgeries within Site Boundary (if any): 0                                  |
| Town Centre                                  | Distance: 1433m - Grantham Town Centre   |
|  | % Overlap with Site Boundary (if any):   |
| Open Space                                   | Distance: 54m - Trent Road/Shaw Road   |
|  | % Overlap with Site Boundary (if any):   |
| TRANSPORTATION                               |  |
| Bus Route                                    | Distance: 577m   |
| Bus Stop                                     | Distance: 143m   |
|  | No. of Bus Stops within Site Boundary (if any): 0                                  |
| Train Station                                | Distance: 1485m  |
|  | No. of Train Stations within Site Boundary (if any): 0                             |
| Public Right of Way (PROW)                   | Distance: 70m - No name associated   |

## <u>SKPR-18</u>

| Site Name Land at Greyfa | irs |
|--------------------------|-----|
|--------------------------|-----|

Site Area (ha) 2



| Assessed Site                              | 100 0 100 200 300 400 500 m   |
|--|---|
| AIR QUALITY                                |   |
| Air Quality Management Area (AQMA)         | Distance: 229m - South Kesteven District Council No 6                       |
|  | % Overlap with Site Boundary (if any):                                      |
| BIODIVERSITY AND GEODIVERSITY              |   |
| Internationally Protected Site             | Distance: The nearest internationally protected site is more than 15km away |
|  | % Overlap with Site Boundary (if any):                                      |
| Site of Special Scientific Interest (SSSI) | Distance:4202m - Woodnook Valley  |
|  | % Overlap with Site Boundary (if any):                                      |
| Local Geological Site                      | Distance: 3793m - Little Ponton Quarry                                      |
|  | % Overlap with Site Boundary (if any):                                      |
| Regionally Important Geological Site       | Distance: 5376m - Harlaxton No 4 (Hungerton) Quarry                         |
|  | % Overlap with Site Boundary (if any):                                      |
| Local Wildlife Site                        | Distance: 858m - Queen Elizabeth Park                                       |
|  | % Overlap with Site Boundary (if any):                                      |
| Local Nature Reserve                       | Distance: The nearest LNR is more than 15km away                            |
|  | % Overlap with Site Boundary (if any):                                      |
| Ancient Woodland                           | Distance: 2946m - Harlaxton Wood  |
|  | % Overlap with Site Boundary (if any):                                      |
| Priority Habitat                           | Distance: 562m - Deciduous woodland   |
|  | % Overlap with Site Boundary (if any):                                      |
|  |   |
| HISTORIC ENVIRONMENT                       |   |
| Grade I Listed Building                    | Distance: 270m - Angel And Royal Hotel                                      |
|  | No. of Grade I Listed Buildings within Site Boundary (if any): 0            |
| Grade II* Listed Building                  | Distance: 266m - George Hotel   |
|  | No. of Grade II* Listed Buildings within Site Boundary (if any): 0          |
| Grade II Listed Building                   | Distance: 158m - 1 And 1A, Market Place                                     |
|  | No. of Grade II Listed Buildings within Site Boundary (if any): 0           |
| Scheduled Monument                         | Distance: 148m - Conduit House, Market Place                                |
|  | % Overlap with Site Boundary (if any):                                      |

| Conservation Area                            | Distance: 122m - Grantham Conservation Area                                      |
|--|--|
|  | % Overlap with Site Boundary (if any):   |
| Registered Park and Garden                   | Distance: 2366m - Belton House   |
|  | % Overlap with Site Boundary (if any):   |
| LANDSCAPE                                    |  |
| Tree Preservation Order (TPO)                | Distance: 253m - 6- Grantham (Watergate)   |
|  | No. of TPO's within Site Boundary (if any): 0                                    |
|  |  |
| Flood Zone 2                                 | Distance: 144  |
|  | % Overlap with Site Boundary (if any):   |
| Flood Zone 3                                 | Distance: 287  |
|  | % Overlap with Site Boundary (if any):   |
| LAND, SOIL, AND WATER RESOURCES              |  |
| Agricultural Land Classification – Grade I   | % Overlap with Site Boundary (if any): No Overlap with Grade 1 Agricultural Land |
| Agricultural Land Classification – Grade II  | % Overlap with Site Boundary (if any): No Overlap with Grade 2 Agricultural Land |
| Agricultural Land Classification – Grade III | % Overlap with Site Boundary (if any): No Overlap with Grade 3 Agricultural Land |
| Mineral Safeguarding Area                    | % Overlap with Site Boundary (if any):   |
| Mineral Consultation Area                    | % Overlap with Site Boundary (if any):   |
|  |  |
| River  | Distance: 98m  |
|  | % Overlap with Site Boundary (if any): 7   |
| Source Protection Zone                       | % Overlap with Site Boundary (if any): No overlap with Source Protection Zones   |
| COMMUNITY WELLBEING                          |  |
| Employment Site                              | Distance: 2076m - SKLP323  |
|  | % Overlap with Site Boundary (if any):   |
| Primary Service - Shop                       | Distance: 147m   |
|  | No. of Shops within Site Boundary (if any): 0                                    |
| Primary Service – Primary School             | Distance: 449m   |
|  | No. of Primary Schools within Site Boundary (if any): 0                          |
| Primary Service – Secondary School/College   | Distance: 546m   |
|  | No. of Secondary Schools/Colleges within Site Boundary (if any): 0               |
| Primary Service – Surgery                    | Distance: 303m   |
|  | No. of Surgeries within Site Boundary (if any): 0                                |
| Town Centre                                  | Distance: 56m - Grantham Town Centre   |
|  | % Overlap with Site Boundary (if any): 2   |
| Open Space                                   | Distance: 273m - Campbell Close/Tyndal Road                                      |
|  | % Overlap with Site Boundary (if any):   |
| TRANSPORTATION                               |  |
| Bus Route                                    | Distance: 223m   |
| Bus Stop                                     | Distance: 249m   |
|  | No. of Bus Stops within Site Boundary (if any): 0                                |
| Train Station                                | Distance: 722m   |
|  | No. of Train Stations within Site Boundary (if any): 0                           |
| Public Right of Way (PROW)                   | Distance: 606m - Station Road to Huntingtower Road                               |

### <u>SKPR-20</u>

Site Name

Land at Shaw Road (Larch Close)

Site Area (ha)

0.66 Contains Ordnance Survey Data © Crown Copyright and database right 2024.

| Contains Ordnance Survey Data © Crown Copyright and database right 2   |   |
|--|---|
| Barrowby<br>Lodge  | Education<br>Becliny<br>Berlesfield<br>Berlesfield<br>Berlesfield<br>Berlesfield<br>Berlesfield<br>Berlesfield<br>Berlesfield<br>Berlesfield<br>Berlesfield<br>Berlesfield<br>Berlesfield<br>Berlesfield<br>Berlesfield<br>Berlesfield<br>Berlesfield<br>Berlesfield<br>Berlesfield<br>Berlesfield<br>Berlesfield<br>Berlesfield<br>Berlesfield<br>Berlesfield<br>Berlesfield<br>Berlesfield<br>Berlesfield<br>Berlesfield<br>Berlesfield<br>Berlesfield<br>Berlesfield<br>Berlesfield<br>Berlesfield<br>Berlesfield<br>Berlesfield<br>Berlesfield<br>Berlesfield<br>Berlesfield<br>Berlesfield<br>Berlesfield<br>Berlesfield<br>Berlesfield<br>Berlesfield<br>Berlesfield<br>Berlesfield<br>Berlesfield<br>Berlesfield<br>Berlesfield<br>Berlesfield<br>Berlesfield<br>Berlesfield<br>Berlesfield<br>Berlesfield<br>Berlesfield<br>Berlesfield<br>Berlesfield<br>Berlesfield<br>Berlesfield<br>Berlesfield<br>Berlesfield<br>Berlesfield<br>Berlesfield<br>Berlesfield<br>Berlesfield<br>Berlesfield<br>Berlesfield<br>Berlesfield<br>Berlesfield<br>Berlesfield<br>Berlesfield<br>Berlesfield<br>Berlesfield<br>Berlesfield<br>Berlesfield<br>Berlesfield<br>Berlesfield<br>Berlesfield<br>Berlesfield<br>Berlesfield<br>Berlesfield<br>Berlesfield<br>Berlesfield<br>Berlesfield<br>Berlesfield<br>Berlesfield<br>Berlesfield<br>Berlesfield<br>Berlesfield<br>Berlesfield<br>Berlesfield<br>Berlesfield<br>Berlesfield<br>Berlesfield<br>Berlesfield<br>Berlesfield<br>Berlesfield<br>Berlesfield<br>Berlesfield<br>Berlesfield<br>Berlesfield<br>Berlesfield<br>Berlesfield<br>Berlesfield<br>Berlesfield<br>Berlesfield<br>Berlesfield<br>Berlesfield<br>Berlesfield<br>Berlesfield<br>Berlesfield<br>Berlesfield<br>Berlesfield<br>Berlesfield<br>Berlesfield<br>Berlesfield<br>Berlesfield<br>Berlesfield<br>Berlesfield<br>Berlesfield<br>Berlesfield<br>Berlesfield<br>Berlesfield<br>Berlesfield<br>Berlesfield<br>Berlesfield<br>Berlesfield<br>Berlesfield<br>Berlesfield<br>Berlesfield<br>Berlesfield<br>Berlesfield<br>Berlesfield<br>Berlesfield<br>Berlesfield<br>Berlesfield<br>Berlesfield<br>Berlesfield<br>Berlesfield<br>Berlesfield<br>Berlesfield<br>Berlesfield<br>Berlesfield<br>Berlesfield<br>Berlesfield<br>Berlesfield<br>Berlesfield<br>Berlesfield<br>Berlesfield<br>Berlesfield<br>Berlesfield<br>Berlesfield<br>Berlesfield<br>Berlesfield<br>Berlesfield<br>Berlesfield<br>Berlesfield<br>Berlesfield<br>Berlesfield<br>Berlesfield<br>Berlesfield<br>Berlesfield<br>Berlesfield<br>Berlesfield<br>Berlesfield<br>Berlesfield<br>Berlesfield<br>Berlesfield<br>Berlesfield<br>Berlesfield<br>Berlesfield<br>Berlesfield |
|  | The UNREASED THE  |
| Assessed Site Surrounding Site   | 100 0 100 200 300 400 500 m   |
| AIR QUALITY  |   |
| Air Quality Management Area (AQMA)   | Distance: 1688m - South Kesteven District Council No 6  |
|  | % Overlap with Site Boundary (if any):  |
| BIODIVERSITY AND GEODIVERSITY  |   |
| Internationally Protected Site   | Distance: The nearest internationally protected site is more than 15km away   |
|  | 0/ Overlap with Site Devenden (if any)  |
|  | % Overlap with Site Boundary (if any):  |
| Site of Special Scientific Interest (SSSI)   | Distance:4454m - Woodnook Valley  |
|  | Distance:4454m - Woodnook Valley<br>% Overlap with Site Boundary (if any):  |
| Site of Special Scientific Interest (SSSI)<br>Local Geological Site  | Distance:4454m - Woodnook Valley         % Overlap with Site Boundary (if any):         Distance: 4019m - Little Ponton Quarry  |
| Local Geological Site  | Distance:4454m - Woodnook Valley         % Overlap with Site Boundary (if any):         Distance: 4019m - Little Ponton Quarry         % Overlap with Site Boundary (if any):   |
|  | Distance:4454m - Woodnook Valley         % Overlap with Site Boundary (if any):         Distance: 4019m - Little Ponton Quarry         % Overlap with Site Boundary (if any):         Distance: 3870m - Harlaxton No 4 (Hungerton) Quarry   |
| Local Geological Site<br>Regionally Important Geological Site  | Distance:4454m - Woodnook Valley         % Overlap with Site Boundary (if any):         Distance: 4019m - Little Ponton Quarry         % Overlap with Site Boundary (if any):         Distance: 3870m - Harlaxton No 4 (Hungerton) Quarry         % Overlap with Site Boundary (if any):  |
| Local Geological Site  | Distance:4454m - Woodnook Valley         % Overlap with Site Boundary (if any):         Distance: 4019m - Little Ponton Quarry         % Overlap with Site Boundary (if any):         Distance: 3870m - Harlaxton No 4 (Hungerton) Quarry         % Overlap with Site Boundary (if any):         Distance: 1652m - Harlaxton Wood   |
| Local Geological Site<br>Regionally Important Geological Site<br>Local Wildlife Site   | Distance:4454m - Woodnook Valley         % Overlap with Site Boundary (if any):         Distance: 4019m - Little Ponton Quarry         % Overlap with Site Boundary (if any):         Distance: 3870m - Harlaxton No 4 (Hungerton) Quarry         % Overlap with Site Boundary (if any):         Distance: 1652m - Harlaxton Wood         % Overlap with Site Boundary (if any):  |
| Local Geological Site<br>Regionally Important Geological Site  | Distance:4454m - Woodnook Valley         % Overlap with Site Boundary (if any):         Distance: 4019m - Little Ponton Quarry         % Overlap with Site Boundary (if any):         Distance: 3870m - Harlaxton No 4 (Hungerton) Quarry         % Overlap with Site Boundary (if any):         Distance: 1652m - Harlaxton Wood         % Overlap with Site Boundary (if any):         Distance: 1652m - Harlaxton Wood         % Overlap with Site Boundary (if any):         Distance: The nearest LNR is more than 15km away   |
| Local Geological Site<br>Regionally Important Geological Site<br>Local Wildlife Site<br>Local Nature Reserve   | Distance:4454m - Woodnook Valley         % Overlap with Site Boundary (if any):         Distance: 4019m - Little Ponton Quarry         % Overlap with Site Boundary (if any):         Distance: 3870m - Harlaxton No 4 (Hungerton) Quarry         % Overlap with Site Boundary (if any):         Distance: 1652m - Harlaxton Wood         % Overlap with Site Boundary (if any):         Distance: 1652m - Harlaxton Wood         % Overlap with Site Boundary (if any):         Distance: The nearest LNR is more than 15km away         % Overlap with Site Boundary (if any):  |
| Local Geological Site<br>Regionally Important Geological Site<br>Local Wildlife Site   | Distance:4454m - Woodnook Valley         % Overlap with Site Boundary (if any):         Distance: 4019m - Little Ponton Quarry         % Overlap with Site Boundary (if any):         Distance: 3870m - Harlaxton No 4 (Hungerton) Quarry         % Overlap with Site Boundary (if any):         Distance: 1652m - Harlaxton Wood         % Overlap with Site Boundary (if any):         Distance: 1652m - Harlaxton Wood         % Overlap with Site Boundary (if any):         Distance: The nearest LNR is more than 15km away         % Overlap with Site Boundary (if any):         Distance: 1652m - Harlaxton Wood   |
| Local Geological Site<br>Regionally Important Geological Site<br>Local Wildlife Site<br>Local Nature Reserve<br>Ancient Woodland   | Distance:4454m - Woodnook Valley         % Overlap with Site Boundary (if any):         Distance: 4019m - Little Ponton Quarry         % Overlap with Site Boundary (if any):         Distance: 3870m - Harlaxton No 4 (Hungerton) Quarry         % Overlap with Site Boundary (if any):         Distance: 1652m - Harlaxton Wood         % Overlap with Site Boundary (if any):         Distance: 1652m - Harlaxton Wood         % Overlap with Site Boundary (if any):         Distance: The nearest LNR is more than 15km away         % Overlap with Site Boundary (if any):  |
| Local Geological Site<br>Regionally Important Geological Site<br>Local Wildlife Site<br>Local Nature Reserve   | Distance:4454m - Woodnook Valley         % Overlap with Site Boundary (if any):         Distance: 4019m - Little Ponton Quarry         % Overlap with Site Boundary (if any):         Distance: 3870m - Harlaxton No 4 (Hungerton) Quarry         % Overlap with Site Boundary (if any):         Distance: 1652m - Harlaxton Wood         % Overlap with Site Boundary (if any):         Distance: The nearest LNR is more than 15km away         % Overlap with Site Boundary (if any):         Distance: 1652m - Harlaxton Wood         % Overlap with Site Boundary (if any):         Distance: The nearest LNR is more than 15km away         % Overlap with Site Boundary (if any):         Distance: 1652m - Harlaxton Wood         % Overlap with Site Boundary (if any):         Distance: 1652m - Harlaxton Wood         % Overlap with Site Boundary (if any):  |
| Local Geological Site<br>Regionally Important Geological Site<br>Local Wildlife Site<br>Local Nature Reserve<br>Ancient Woodland   | Distance:4454m - Woodnook Valley         % Overlap with Site Boundary (if any):         Distance: 4019m - Little Ponton Quarry         % Overlap with Site Boundary (if any):         Distance: 3870m - Harlaxton No 4 (Hungerton) Quarry         % Overlap with Site Boundary (if any):         Distance: 1652m - Harlaxton Wood         % Overlap with Site Boundary (if any):         Distance: The nearest LNR is more than 15km away         % Overlap with Site Boundary (if any):         Distance: 1652m - Harlaxton Wood         % Overlap with Site Boundary (if any):         Distance: 1652m - Harlaxton Wood         % Overlap with Site Boundary (if any):         Distance: 1652m - Harlaxton Wood         % Overlap with Site Boundary (if any):         Distance: 1652m - Harlaxton Wood         % Overlap with Site Boundary (if any):         Distance: 486m - Deciduous woodland  |
| Local Geological Site<br>Regionally Important Geological Site<br>Local Wildlife Site<br>Local Nature Reserve<br>Ancient Woodland   | Distance:4454m - Woodnook Valley         % Overlap with Site Boundary (if any):         Distance: 4019m - Little Ponton Quarry         % Overlap with Site Boundary (if any):         Distance: 3870m - Harlaxton No 4 (Hungerton) Quarry         % Overlap with Site Boundary (if any):         Distance: 1652m - Harlaxton Wood         % Overlap with Site Boundary (if any):         Distance: The nearest LNR is more than 15km away         % Overlap with Site Boundary (if any):         Distance: 1652m - Harlaxton Wood         % Overlap with Site Boundary (if any):         Distance: 1652m - Harlaxton Wood         % Overlap with Site Boundary (if any):         Distance: 1652m - Harlaxton Wood         % Overlap with Site Boundary (if any):         Distance: 1652m - Harlaxton Wood         % Overlap with Site Boundary (if any):         Distance: 486m - Deciduous woodland  |
| Local Geological Site<br>Regionally Important Geological Site<br>Local Wildlife Site<br>Local Nature Reserve<br>Ancient Woodland<br>Priority Habitat   | Distance:4454m - Woodnook Valley         % Overlap with Site Boundary (if any):         Distance: 4019m - Little Ponton Quarry         % Overlap with Site Boundary (if any):         Distance: 3870m - Harlaxton No 4 (Hungerton) Quarry         % Overlap with Site Boundary (if any):         Distance: 1652m - Harlaxton Wood         % Overlap with Site Boundary (if any):         Distance: The nearest LNR is more than 15km away         % Overlap with Site Boundary (if any):         Distance: 1652m - Harlaxton Wood         % Overlap with Site Boundary (if any):         Distance: 1652m - Harlaxton Wood         % Overlap with Site Boundary (if any):         Distance: 1652m - Harlaxton Wood         % Overlap with Site Boundary (if any):         Distance: 1652m - Harlaxton Wood         % Overlap with Site Boundary (if any):         Distance: 486m - Deciduous woodland  |
| Local Geological Site<br>Regionally Important Geological Site<br>Local Wildlife Site<br>Local Nature Reserve<br>Ancient Woodland<br>Priority Habitat<br>HISTORIC ENVIRONMENT                                 | Distance:4454m - Woodnook Valley         % Overlap with Site Boundary (if any):         Distance: 4019m - Little Ponton Quarry         % Overlap with Site Boundary (if any):         Distance: 3870m - Harlaxton No 4 (Hungerton) Quarry         % Overlap with Site Boundary (if any):         Distance: 1652m - Harlaxton Wood         % Overlap with Site Boundary (if any):         Distance: The nearest LNR is more than 15km away         % Overlap with Site Boundary (if any):         Distance: 1652m - Harlaxton Wood         % Overlap with Site Boundary (if any):         Distance: The nearest LNR is more than 15km away         % Overlap with Site Boundary (if any):         Distance: 1652m - Harlaxton Wood         % Overlap with Site Boundary (if any):         Distance: 486m - Deciduous woodland         % Overlap with Site Boundary (if any):         Distance: 486m - Deciduous woodland         % Overlap with Site Boundary (if any):  |
| Local Geological Site<br>Regionally Important Geological Site<br>Local Wildlife Site<br>Local Nature Reserve<br>Ancient Woodland<br>Priority Habitat<br>HISTORIC ENVIRONMENT                                 | Distance: 4454m - Woodnook Valley         % Overlap with Site Boundary (if any):         Distance: 4019m - Little Ponton Quarry         % Overlap with Site Boundary (if any):         Distance: 3870m - Harlaxton No 4 (Hungerton) Quarry         % Overlap with Site Boundary (if any):         Distance: 1652m - Harlaxton Wood         % Overlap with Site Boundary (if any):         Distance: 1652m - Harlaxton Wood         % Overlap with Site Boundary (if any):         Distance: The nearest LNR is more than 15km away         % Overlap with Site Boundary (if any):         Distance: 1652m - Harlaxton Wood         % Overlap with Site Boundary (if any):         Distance: 1652m - Harlaxton Wood         % Overlap with Site Boundary (if any):         Distance: 1652m - Harlaxton Wood         % Overlap with Site Boundary (if any):         Distance: 486m - Deciduous woodland         % Overlap with Site Boundary (if any):         Distance: 2103m - Angel And Royal Hotel         No. of Grade I Listed Buildings within Site Boundary (if any): 0         Distance: 2042m - Gateway And Screen Wall 1200 Metres North West Of Harlaxton Manor   |
| Local Geological Site Regionally Important Geological Site Local Wildlife Site Local Nature Reserve Ancient Woodland Priority Habitat HISTORIC ENVIRONMENT Grade I Listed Building Grade II* Listed Building | Distance:4454m - Woodnook Valley         % Overlap with Site Boundary (if any):         Distance: 4019m - Little Ponton Quarry         % Overlap with Site Boundary (if any):         Distance: 3870m - Harlaxton No 4 (Hungerton) Quarry         % Overlap with Site Boundary (if any):         Distance: 1652m - Harlaxton Wood         % Overlap with Site Boundary (if any):         Distance: 1652m - Harlaxton Wood         % Overlap with Site Boundary (if any):         Distance: The nearest LNR is more than 15km away         % Overlap with Site Boundary (if any):         Distance: 1652m - Harlaxton Wood         % Overlap with Site Boundary (if any):         Distance: 1652m - Harlaxton Wood         % Overlap with Site Boundary (if any):         Distance: 1652m - Harlaxton Wood         % Overlap with Site Boundary (if any):         Distance: 486m - Deciduous woodland         % Overlap with Site Boundary (if any):         Distance: 2103m - Angel And Royal Hotel         No. of Grade I Listed Buildings within Site Boundary (if any): 0         Distance: 2042m - Gateway And Screen Wall 1200 Metres North West Of Harlaxton Manor         No. of Grade II* Listed Buildings within Site Boundary (if any): 0   |
| Local Geological Site Regionally Important Geological Site Local Wildlife Site Local Nature Reserve Ancient Woodland Priority Habitat HISTORIC ENVIRONMENT Grade I Listed Building                           | Distance:4454m - Woodnook Valley         % Overlap with Site Boundary (if any):         Distance: 4019m - Little Ponton Quarry         % Overlap with Site Boundary (if any):         Distance: 3870m - Harlaxton No 4 (Hungerton) Quarry         % Overlap with Site Boundary (if any):         Distance: 1652m - Harlaxton Wood         % Overlap with Site Boundary (if any):         Distance: 1652m - Harlaxton Wood         % Overlap with Site Boundary (if any):         Distance: The nearest LNR is more than 15km away         % Overlap with Site Boundary (if any):         Distance: 1652m - Harlaxton Wood         % Overlap with Site Boundary (if any):         Distance: 1652m - Harlaxton Wood         % Overlap with Site Boundary (if any):         Distance: 1652m - Harlaxton Wood         % Overlap with Site Boundary (if any):         Distance: 486m - Deciduous woodland         % Overlap with Site Boundary (if any):         Distance: 2103m - Angel And Royal Hotel         No. of Grade I Listed Buildings within Site Boundary (if any): 0         Distance: 2042m - Gateway And Screen Wall 1200 Metres North West Of Harlaxton Manor         No. of Grade II* Listed Buildings within Site Boundary (if any): 0         Distance: 811m - Harlaxton Lower Lodge Farmhouse  |
| Local Geological Site Regionally Important Geological Site Local Wildlife Site Local Nature Reserve Ancient Woodland Priority Habitat HISTORIC ENVIRONMENT Grade I Listed Building Grade II* Listed Building | Distance:4454m - Woodnook Valley         % Overlap with Site Boundary (if any):         Distance: 4019m - Little Ponton Quarry         % Overlap with Site Boundary (if any):         Distance: 3870m - Harlaxton No 4 (Hungerton) Quarry         % Overlap with Site Boundary (if any):         Distance: 1652m - Harlaxton Wood         % Overlap with Site Boundary (if any):         Distance: 1652m - Harlaxton Wood         % Overlap with Site Boundary (if any):         Distance: The nearest LNR is more than 15km away         % Overlap with Site Boundary (if any):         Distance: 1652m - Harlaxton Wood         % Overlap with Site Boundary (if any):         Distance: 1652m - Harlaxton Wood         % Overlap with Site Boundary (if any):         Distance: 1652m - Harlaxton Wood         % Overlap with Site Boundary (if any):         Distance: 486m - Deciduous woodland         % Overlap with Site Boundary (if any):         Distance: 2103m - Angel And Royal Hotel         No. of Grade I Listed Buildings within Site Boundary (if any): 0         Distance: 2042m - Gateway And Screen Wall 1200 Metres North West Of Harlaxton Manor         No. of Grade II* Listed Buildings within Site Boundary (if any): 0   |

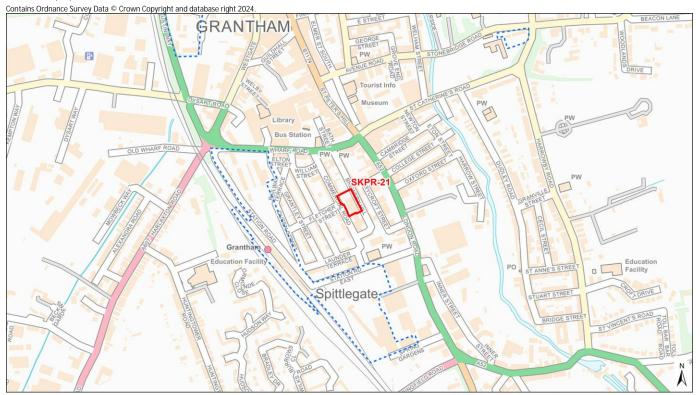
| 1  |  |
|--|--|
|  | % Overlap with Site Boundary (if any):   |
| Conservation Area                            | Distance: 1628m - Barrowby Conservation Area   |
|  | % Overlap with Site Boundary (if any):   |
| Registered Park and Garden                   | Distance: 1277m - Harlaxton Manor  |
|  | % Overlap with Site Boundary (if any):   |
| LANDSCAPE                                    |  |
| Tree Preservation Order (TPO)                | Distance: 563m - 7-Grantham (Dysart Road)  |
|  | No. of TPO's within Site Boundary (if any): 0  |
|  |  |
| Flood Zone 2                                 | Distance: 575  |
|  | % Overlap with Site Boundary (if any):   |
| Flood Zone 3                                 | Distance: 576  |
|  | % Overlap with Site Boundary (if any):   |
| LAND, SOIL, AND WATER RESOURCES              |  |
| Agricultural Land Classification – Grade I   | % Overlap with Site Boundary (if any): No Overlap with Grade 1 Agricultural Land     |
| Agricultural Land Classification – Grade II  | % Overlap with Site Boundary (if any): 100% - Overlap with Grade 2 Agricultural Land |
| Agricultural Land Classification – Grade III | % Overlap with Site Boundary (if any): No Overlap with Grade 3 Agricultural Land     |
| Mineral Safeguarding Area                    | % Overlap with Site Boundary (if any):   |
| Mineral Consultation Area                    | % Overlap with Site Boundary (if any):   |
|  |  |
| River  | Distance: 519m   |
|  | % Overlap with Site Boundary (if any):   |
| Source Protection Zone                       | % Overlap with Site Boundary (if any): No overlap with Source Protection Zones       |
|  |  |
| COMMUNITY WELLBEING                          |  |
| Employment Site                              | Distance: 1624m - SKLP323  |
|  | % Overlap with Site Boundary (if any):   |
| Primary Service - Shop                       | Distance: 393m   |
|  | No. of Shops within Site Boundary (if any): 0  |
| Primary Service – Primary School             | Distance: 316m   |
| .,   | No. of Primary Schools within Site Boundary (if any): 0                              |
| Primary Service – Secondary School/College   | Distance: 693m   |
| · ·······                                    | No. of Secondary Schools/Colleges within Site Boundary (if any): 0                   |
| Primary Service – Surgery                    | Distance: 197m   |
|  | No. of Surgeries within Site Boundary (if any): 0                                    |
| Town Centre                                  | Distance: 1708m - Grantham Town Centre   |
|  | % Overlap with Site Boundary (if any):   |
| Open Space                                   | Distance: 5m - Trent Road/Shaw Road  |
| oponopuo                                     | % Overlap with Site Boundary (if any): 99  |
| TRANSPORTATION                               |  |
| Bus Route                                    | Distance: 653m   |
| Bus Stop                                     | Distance: 198m   |
|  | No. of Bus Stops within Site Boundary (if any): 0                                    |
| Train Station                                | Distance: 1775m  |
| Train Station                                |  |
|  | No. of Train Stations within Site Boundary (if any): 0                               |
| Public Right of Way (PROW)                   | Distance: 194m - W of Grantham   |

Notes: \* Distances from sites to constraints have been calculated from a single point at the centre of each site boundary \*\* % Overlaps and Point Counts have been generated using the full extent of the site boundary of each site

\*\*\* In cases where % Overlap is 0 this means the constraint is adjacent to the site. Sites with no overlaps will be left blank

## <u>SKPR-21</u>

| Site Name      | Woodlines Timber |
|----------------|------------------|
| Site Area (ha) | 0.25             |



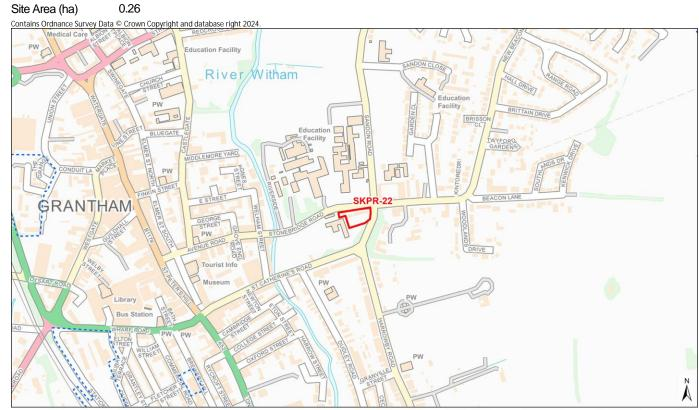
| Assessed Site                              | 100 0 100 200 300 400 500 m   |
|--|---|
| AIR QUALITY                                |   |
| Air Quality Management Area (AQMA)         | Distance: 104m - South Kesteven District Council No 6                       |
|  | % Overlap with Site Boundary (if any):                                      |
| BIODIVERSITY AND GEODIVERSITY              |   |
| Internationally Protected Site             | Distance: The nearest internationally protected site is more than 15km away |
|  | % Overlap with Site Boundary (if any):                                      |
| Site of Special Scientific Interest (SSSI) | Distance:3540m - Woodnook Valley  |
|  | % Overlap with Site Boundary (if any):                                      |
| Local Geological Site                      | Distance: 3136m - Little Ponton Quarry                                      |
|  | % Overlap with Site Boundary (if any):                                      |
| Regionally Important Geological Site       | Distance: 5115m - Harlaxton No 4 (Hungerton) Quarry                         |
|  | % Overlap with Site Boundary (if any):                                      |
| Local Wildlife Site                        | Distance: 907m - Aveling Barford's Industrial Site                          |
|  | % Overlap with Site Boundary (if any):                                      |
| Local Nature Reserve                       | Distance: The nearest LNR is more than 15km away                            |
|  | % Overlap with Site Boundary (if any):                                      |
| Ancient Woodland                           | Distance: 2699m - Harlaxton Wood  |
|  | % Overlap with Site Boundary (if any):                                      |
| Priority Habitat                           | Distance: 407m - No main habitat but additional habitats present            |
|  | % Overlap with Site Boundary (if any):                                      |
| HISTORIC ENVIRONMENT                       |   |
| Grade I Listed Building                    | Distance: 626m - Angel And Royal Hotel                                      |
|  | No. of Grade I Listed Buildings within Site Boundary (if any): 0            |
| Grade II* Listed Building                  | Distance: 525m - George Hotel   |
|  | No. of Grade II* Listed Buildings within Site Boundary (if any): 0          |
| Grade II Listed Building                   | Distance: 125m - 12, London Road  |
|  | No. of Grade II Listed Buildings within Site Boundary (if any): 0           |
| Scheduled Monument                         | Distance: 608m - Conduit House, Market Place                                |
|  | % Overlap with Site Boundary (if any):                                      |

| Conservation Area                            | Distance: 84m - Grantham Conservation Area                                       |
|--|--|
|  | % Overlap with Site Boundary (if any):   |
| Registered Park and Garden                   | Distance: 2590m - Belton House   |
|  | % Overlap with Site Boundary (if any):   |
| LANDSCAPE                                    |  |
| Tree Preservation Order (TPO)                | Distance: 176m - 282- Grantham London Road                                       |
|  | No. of TPO's within Site Boundary (if any): 0                                    |
|  |  |
| Flood Zone 2                                 | Distance: 238  |
|  | % Overlap with Site Boundary (if any):   |
| Flood Zone 3                                 | Distance: 304  |
|  | % Overlap with Site Boundary (if any):   |
| LAND, SOIL, AND WATER RESOURCES              |  |
| Agricultural Land Classification – Grade I   | % Overlap with Site Boundary (if any): No Overlap with Grade 1 Agricultural Land |
| Agricultural Land Classification – Grade II  | % Overlap with Site Boundary (if any): No Overlap with Grade 2 Agricultural Land |
| Agricultural Land Classification – Grade III | % Overlap with Site Boundary (if any): No Overlap with Grade 3 Agricultural Land |
| Mineral Safeguarding Area                    | % Overlap with Site Boundary (if any):   |
| Mineral Consultation Area                    | % Overlap with Site Boundary (if any):   |
|  |  |
| River  | Distance: 311m   |
|  | % Overlap with Site Boundary (if any):   |
| Source Protection Zone                       | % Overlap with Site Boundary (if any): No overlap with Source Protection Zones   |
| COMMUNITY WELLBEING                          |  |
| Employment Site                              | Distance: 1486m - SKLP323  |
|  | % Overlap with Site Boundary (if any):   |
| Primary Service - Shop                       | Distance: 73m  |
|  | No. of Shops within Site Boundary (if any): 0                                    |
| Primary Service – Primary School             | Distance: 468m   |
|  | No. of Primary Schools within Site Boundary (if any): 0                          |
| Primary Service – Secondary School/College   | Distance: 649m   |
|  | No. of Secondary Schools/Colleges within Site Boundary (if any): 0               |
| Primary Service – Surgery                    | Distance: 176m   |
|  | No. of Surgeries within Site Boundary (if any): 0                                |
| Town Centre                                  | Distance: 82m - Grantham Town Centre   |
|  | % Overlap with Site Boundary (if any):   |
| Open Space                                   | Distance: 190m - Grantham Bowls Club   |
|  | % Overlap with Site Boundary (if any):   |
| TRANSPORTATION                               |  |
| Bus Route                                    | Distance: 33m  |
| Bus Stop                                     | Distance: 143m   |
|  | No. of Bus Stops within Site Boundary (if any): 0                                |
| Train Station                                | Distance: 248m   |
|  | No. of Train Stations within Site Boundary (if any): 0                           |
|  |  |

### <u>SKPR-22</u>

Site Name

Stonebridge Road, Police Houses



| Assessed Site                              | 100 0 100 200 300 400 500 m   |
|--|---|
| AIR QUALITY                                |   |
| Air Quality Management Area (AQMA)         | Distance: 460m - South Kesteven District Council No 6                       |
|  | % Overlap with Site Boundary (if any):                                      |
| BIODIVERSITY AND GEODIVERSITY              |   |
| Internationally Protected Site             | Distance: The nearest internationally protected site is more than 15km away |
|  | % Overlap with Site Boundary (if any):                                      |
| Site of Special Scientific Interest (SSSI) | Distance:3689m - Woodnook Valley  |
|  | % Overlap with Site Boundary (if any):                                      |
| Local Geological Site                      | Distance: 3354m - Little Ponton Quarry                                      |
|  | % Overlap with Site Boundary (if any):                                      |
| Regionally Important Geological Site       | Distance: 5714m - Harlaxton No 4 (Hungerton) Quarry                         |
|  | % Overlap with Site Boundary (if any):                                      |
| Local Wildlife Site                        | Distance: 830m - River Witham, Queen Elizabeth Park                         |
|  | % Overlap with Site Boundary (if any):                                      |
| Local Nature Reserve                       | Distance: The nearest LNR is more than 15km away                            |
|  | % Overlap with Site Boundary (if any):                                      |
| Ancient Woodland                           | Distance: 3307m - Harlaxton Wood  |
|  | % Overlap with Site Boundary (if any):                                      |
| Priority Habitat                           | Distance: 142m - No main habitat but additional habitats present            |
|  | % Overlap with Site Boundary (if any):                                      |
| HISTORIC ENVIRONMENT                       |   |
| Grade I Listed Building                    | Distance: 550m - Grantham House   |
|  | No. of Grade I Listed Buildings within Site Boundary (if any): 0            |
| Grade II* Listed Building                  | Distance: 532m - Garden Wall And Doorway At Grantham House                  |
|  | No. of Grade II* Listed Buildings within Site Boundary (if any): 0          |
| Grade II Listed Building                   | Distance: 64m - Stonebridge House   |
|  | No. of Grade II Listed Buildings within Site Boundary (if any): 0           |
| Scheduled Monument                         | Distance: 696m - Grantham market cross                                      |
|  | % Overlap with Site Boundary (if any):                                      |

| Conservation Area                            | Distance: 0m - St Annes Conservation Area  |
|--|--|
|  | % Overlap with Site Boundary (if any): 100                                       |
| Registered Park and Garden                   | Distance: 2025m - Belton House   |
|  | % Overlap with Site Boundary (if any):   |
| LANDSCAPE                                    |  |
| Tree Preservation Order (TPO)                | Distance: 30m - TPO-365  |
|  | No. of TPO's within Site Boundary (if any): 0                                    |
|  |  |
| Flood Zone 2                                 | Distance: 195  |
|  | % Overlap with Site Boundary (if any):   |
| Flood Zone 3                                 | Distance: 208  |
|  | % Overlap with Site Boundary (if any):   |
| LAND, SOIL, AND WATER RESOURCES              |  |
| Agricultural Land Classification – Grade I   | % Overlap with Site Boundary (if any): No Overlap with Grade 1 Agricultural Land |
| Agricultural Land Classification – Grade II  | % Overlap with Site Boundary (if any): No Overlap with Grade 2 Agricultural Land |
| Agricultural Land Classification – Grade III | % Overlap with Site Boundary (if any): No Overlap with Grade 3 Agricultural Land |
| Mineral Safeguarding Area                    | % Overlap with Site Boundary (if any):   |
| Mineral Consultation Area                    | % Overlap with Site Boundary (if any):   |
|  |  |
| River  | Distance: 192m   |
|  | % Overlap with Site Boundary (if any):   |
| Source Protection Zone                       | % Overlap with Site Boundary (if any): No overlap with Source Protection Zones   |
|  |  |
| COMMUNITY WELLBEING                          |  |
| Employment Site                              | Distance: 1930m - SKLP323  |
|  | % Overlap with Site Boundary (if any):   |
| Primary Service - Shop                       | Distance: 547m   |
|  | No. of Shops within Site Boundary (if any): 0                                    |
| Primary Service – Primary School             | Distance: 434m   |
|  | No. of Primary Schools within Site Boundary (if any): 0                          |
| Primary Service – Secondary School/College   | Distance: 178m   |
|  | No. of Secondary Schools/Colleges within Site Boundary (if any): 0               |
| Primary Service – Surgery                    | Distance: 464m   |
|  | No. of Surgeries within Site Boundary (if any): 0                                |
| Town Centre                                  | Distance: 270m - Grantham Town Centre  |
|  | % Overlap with Site Boundary (if any):   |
| Open Space                                   | Distance: 144m - Stonebridge Close   |
|  | % Overlap with Site Boundary (if any):   |
| TRANSPORTATION                               |  |
| Bus Route                                    | Distance: 8m   |
|  | Distance: 302m   |
| Bus Stop                                     |  |
| Bus Stop                                     |  |
|  | No. of Bus Stops within Site Boundary (if any): 0                                |
| Bus Stop<br>Train Station                    | No. of Bus Stops within Site Boundary (if any): 0<br>Distance: 866m              |
|  | No. of Bus Stops within Site Boundary (if any): 0                                |

# <u>SKPR-30</u>

Site Name

Swingbridge Surgery, Swingbridge Road

Site Area (ha)

0.39

Contains Ordnance Survey Data © Crown Copyright and database right 2024. L rrowby odge DER MEDWy Earlesfield CEYN Educa Facilit Mov Beck FAL NONE VT ROA SKPR-30 Fire Stati Edu Facility PWC NA

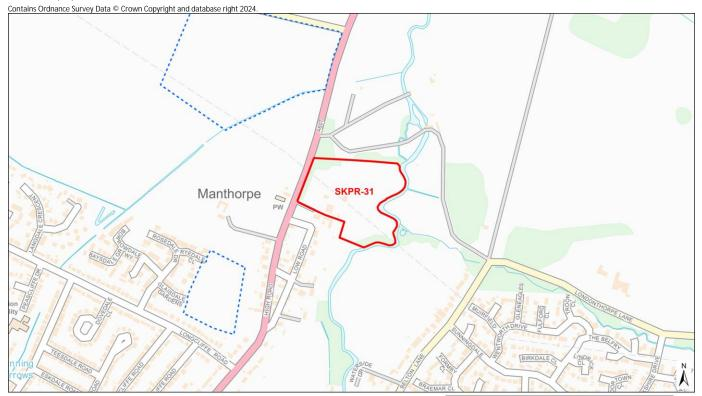
| Assessed Site                              | 100 0 100 200 300 400 500 m   |
|--|---|
| AIR QUALITY                                |   |
| Air Quality Management Area (AQMA)         | Distance: 1575m - South Kesteven District Council No 6                      |
|  | % Overlap with Site Boundary (if any):                                      |
| BIODIVERSITY AND GEODIVERSITY              |   |
| Internationally Protected Site             | Distance: The nearest internationally protected site is more than 15km away |
|  | % Overlap with Site Boundary (if any):                                      |
| Site of Special Scientific Interest (SSSI) | Distance:4263m - Woodnook Valley  |
|  | % Overlap with Site Boundary (if any):                                      |
| Local Geological Site                      | Distance: 3827m - Little Ponton Quarry                                      |
|  | % Overlap with Site Boundary (if any):                                      |
| Regionally Important Geological Site       | Distance: 3829m - Harlaxton No 4 (Hungerton) Quarry                         |
|  | % Overlap with Site Boundary (if any):                                      |
| Local Wildlife Site                        | Distance: 1545m - Harlaxton Wood  |
|  | % Overlap with Site Boundary (if any):                                      |
| Local Nature Reserve                       | Distance: The nearest LNR is more than 15km away                            |
|  | % Overlap with Site Boundary (if any):                                      |
| Ancient Woodland                           | Distance: 1545m - Harlaxton Wood  |
|  | % Overlap with Site Boundary (if any):                                      |
| Priority Habitat                           | Distance: 361m - Deciduous woodland   |
|  | % Overlap with Site Boundary (if any):                                      |
| HISTORIC ENVIRONMENT                       |   |
| Grade I Listed Building                    | Distance: 2011m - Angel And Royal Hotel                                     |
|  | No. of Grade I Listed Buildings within Site Boundary (if any): 0            |
| Grade II* Listed Building                  | Distance: 1956m - George Hotel  |
|  | No. of Grade II* Listed Buildings within Site Boundary (if any): 0          |
| Grade II Listed Building                   | Distance: 888m - Harlaxton Lower Lodge Farmhouse                            |
|  | No. of Grade II Listed Buildings within Site Boundary (if any): 0           |
| Scheduled Monument                         | Distance: 1890m - Conduit House, Market Place                               |
|  | % Overlap with Site Boundary (if any):                                      |

| Conservation Area                            | Distance: 1597m - Grantham Conservation Area   |
|--|--|
|  | % Overlap with Site Boundary (if any):   |
| Registered Park and Garden                   | Distance: 1246m - Harlaxton Manor  |
|  | % Overlap with Site Boundary (if any):   |
| LANDSCAPE                                    |  |
| Tree Preservation Order (TPO)                | Distance: 645m - 154- Grantham Mow Beck  |
|  | No. of TPO's within Site Boundary (if any): 0  |
|  |  |
| Flood Zone 2                                 | Distance: 432  |
|  | % Overlap with Site Boundary (if any):   |
| Flood Zone 3                                 | Distance: 434  |
|  | % Overlap with Site Boundary (if any):   |
| LAND, SOIL, AND WATER RESOURCES              |  |
| Agricultural Land Classification – Grade I   | % Overlap with Site Boundary (if any): No Overlap with Grade 1 Agricultural Land     |
| Agricultural Land Classification – Grade II  | % Overlap with Site Boundary (if any): 100% - Overlap with Grade 2 Agricultural Land |
| Agricultural Land Classification – Grade III | % Overlap with Site Boundary (if any): No Overlap with Grade 3 Agricultural Land     |
| Mineral Safeguarding Area                    | % Overlap with Site Boundary (if any):   |
| Mineral Consultation Area                    | % Overlap with Site Boundary (if any):   |
| River  | Distance: 415m   |
|  | % Overlap with Site Boundary (if any):   |
| Source Protection Zone                       | % Overlap with Site Boundary (if any): No overlap with Source Protection Zones       |
| COMMUNITY WELLBEING                          |  |
| Employment Site                              | Distance: 1469m - SKLP323  |
|  | % Overlap with Site Boundary (if any):   |
| Primary Service - Shop                       | Distance: 227m   |
|  | No. of Shops within Site Boundary (if any): 0  |
| Primary Service – Primary School             | Distance: 230m   |
|  | No. of Primary Schools within Site Boundary (if any): 0                              |
| Primary Service – Secondary School/College   | Distance: 671m   |
|  | No. of Secondary Schools/Colleges within Site Boundary (if any): 0                   |
| Primary Service – Surgery                    | Distance: 15m  |
|  | No. of Surgeries within Site Boundary (if any): 1                                    |
| Town Centre                                  | Distance: 1592m - Grantham Town Centre   |
|  | % Overlap with Site Boundary (if any):   |
| Open Space                                   | Distance: 28m - Trent Road/Shaw Road   |
|  | % Overlap with Site Boundary (if any): 1   |
| TRANSPORTATION                               |  |
| Bus Route                                    | Distance: 516m   |
| Bus Stop                                     | Distance: 195m   |
|  | No. of Bus Stops within Site Boundary (if any): 0                                    |
| Train Station                                | Distance: 1628m  |
|  | No. of Train Stations within Site Boundary (if any): 0                               |
| Public Right of Way (PROW)                   | Distance: 228m - No name associated  |

# <u>SKPR-31</u>

Site Name Manor Farm, Manthorpe 4.6

Site Area (ha)



| Assessed Site                              | 100 0 100 200 300 400 500 m   |
|--|---|
| AIR QUALITY                                |   |
| Air Quality Management Area (AQMA)         | Distance: 1525m - South Kesteven District Council No 6                      |
|  | % Overlap with Site Boundary (if any):                                      |
| BIODIVERSITY AND GEODIVERSITY              |   |
| Internationally Protected Site             | Distance: The nearest internationally protected site is more than 15km away |
|  | % Overlap with Site Boundary (if any):                                      |
| Site of Special Scientific Interest (SSSI) | Distance:5376m - Honington Camp   |
|  | % Overlap with Site Boundary (if any):                                      |
| Local Geological Site                      | Distance: 5299m - Little Ponton Quarry                                      |
|  | % Overlap with Site Boundary (if any):                                      |
| Regionally Important Geological Site       | Distance: 7682m - Harlaxton No 4 (Hungerton) Quarry                         |
|  | % Overlap with Site Boundary (if any):                                      |
| Local Wildlife Site                        | Distance: 235m - Belton Park and Golf Course                                |
|  | % Overlap with Site Boundary (if any):                                      |
| Local Nature Reserve                       | Distance: The nearest LNR is more than 15km away                            |
|  | % Overlap with Site Boundary (if any):                                      |
| Ancient Woodland                           | Distance: 3913m - Minnetts Wood   |
|  | % Overlap with Site Boundary (if any):                                      |
| Priority Habitat                           | Distance: 140m - Deciduous woodland   |
|  | % Overlap with Site Boundary (if any):                                      |
| HISTORIC ENVIRONMENT                       |   |
| Grade I Listed Building                    | Distance: 387m - South Gates To Belton Park                                 |
|  | No. of Grade I Listed Buildings within Site Boundary (if any): 0            |
| Grade II* Listed Building                  | Distance: 272m - The Mill   |
|  | No. of Grade II* Listed Buildings within Site Boundary (if any): 0          |
| Grade II Listed Building                   | Distance: 113m - Manor Farmhouse  |
|  | No. of Grade II Listed Buildings within Site Boundary (if any): 0           |
| Scheduled Monument                         | Distance: 2169m - Grantham market cross                                     |
|  | % Overlap with Site Boundary (if any):                                      |

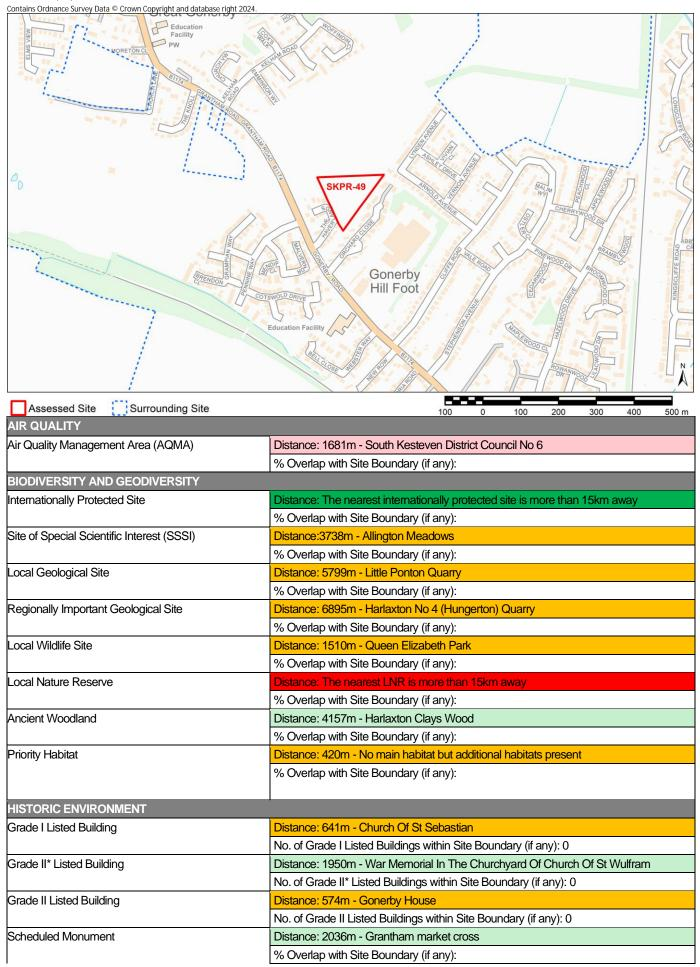
| Conservation Area                            | Distance: 70m - Manthorpe Conservation Area  |
|--|--|
|  | % Overlap with Site Boundary (if any): 0   |
| Registered Park and Garden                   | Distance: 235m - Belton House  |
|  | % Overlap with Site Boundary (if any):   |
| LANDSCAPE                                    |  |
| Tree Preservation Order (TPO)                | Distance: 160m - TPO-401   |
|  | No. of TPO's within Site Boundary (if any): 0  |
|  |  |
| Flood Zone 2                                 | Distance: 0  |
|  | % Overlap with Site Boundary (if any): 69  |
| Flood Zone 3                                 | Distance: 0  |
|  | % Overlap with Site Boundary (if any): 54  |
| LAND, SOIL, AND WATER RESOURCES              |  |
| Agricultural Land Classification – Grade I   | % Overlap with Site Boundary (if any): No Overlap with Grade 1 Agricultural Land     |
| Agricultural Land Classification – Grade II  | % Overlap with Site Boundary (if any): No Overlap with Grade 2 Agricultural Land     |
| Agricultural Land Classification – Grade III | % Overlap with Site Boundary (if any): 100% - Overlap with Grade 3 Agricultural Land |
| Mineral Safeguarding Area                    | % Overlap with Site Boundary (if any):   |
| Mineral Consultation Area                    | % Overlap with Site Boundary (if any):   |
| River  | Distance: 47m  |
|  | % Overlap with Site Boundary (if any): 16  |
| Source Protection Zone                       | % Overlap with Site Boundary (if any): No overlap with Source Protection Zones       |
| COMMUNITY WELLBEING                          |  |
| Employment Site                              | Distance: 4042m - SKLP323  |
|  | % Overlap with Site Boundary (if any):   |
| Primary Service - Shop                       | Distance: 976m   |
|  | No. of Shops within Site Boundary (if any): 0  |
| Primary Service – Primary School             | Distance: 664m   |
|  | No. of Primary Schools within Site Boundary (if any): 0                              |
| Primary Service – Secondary School/College   | Distance: 1190m  |
|  | No. of Secondary Schools/Colleges within Site Boundary (if any): 0                   |
| Primary Service – Surgery                    | Distance: 1362m  |
|  | No. of Surgeries within Site Boundary (if any): 0                                    |
| Town Centre                                  | Distance: 1924m - Grantham Town Centre   |
|  | % Overlap with Site Boundary (if any):   |
| Open Space                                   | Distance: 168m - Parish Church   |
|  | % Overlap with Site Boundary (if any):   |
| TRANSPORTATION                               |  |
| Bus Route                                    | Distance: 146m   |
| Bus Stop                                     | Distance: 166m   |
|  | No. of Bus Stops within Site Boundary (if any): 0                                    |
| Train Station                                | Distance: 2838m  |
|  | No. of Train Stations within Site Boundary (if any): 0                               |
| Public Right of Way (PROW)                   | Distance: 237m - West of Manthorpe SK93 NW   |

### <u>SKPR-49</u>

Site Name Land at the Haverlands, Gonerby Hill Foot Grantham

1.26

Site Area (ha)



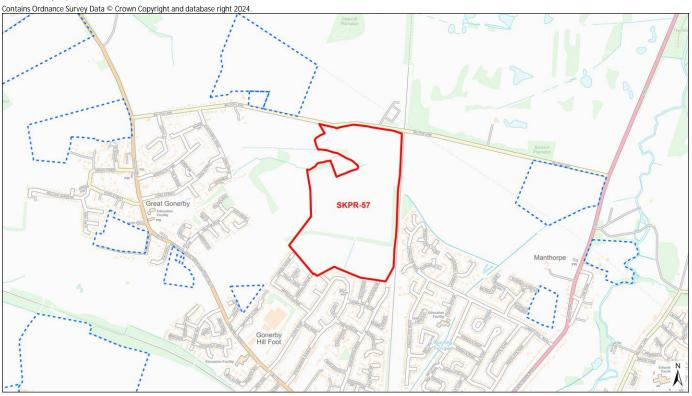
| Conservation Area   | Distance: 554m - Great Gonerby Conservation Area   |
|---|--|
|   | % Overlap with Site Boundary (if any):   |
| Registered Park and Garden  | Distance: 2183m - Belton House   |
|   | % Overlap with Site Boundary (if any):   |
| LANDSCAPE   |  |
| Tree Preservation Order (TPO)   | Distance: 389m - 194- Grantham (Cliffe Road)   |
|   | No. of TPO's within Site Boundary (if any): 0  |
|   |  |
| Flood Zone 2  | Distance: 1524   |
|   | % Overlap with Site Boundary (if any):   |
| Flood Zone 3  | Distance: 1538   |
|   | % Overlap with Site Boundary (if any):   |
| LAND, SOIL, AND WATER RESOURCES   |  |
| Agricultural Land Classification – Grade I  | % Overlap with Site Boundary (if any): No Overlap with Grade 1 Agricultural Land   |
| Agricultural Land Classification – Grade II   | % Overlap with Site Boundary (if any): No Overlap with Grade 2 Agricultural Land   |
| Agricultural Land Classification – Grade III  | % Overlap with Site Boundary (if any): 0% - Overlap with Grade 3 Agricultural Land   |
| Mineral Safeguarding Area   | % Overlap with Site Boundary (if any):   |
| Mineral Consultation Area   | % Overlap with Site Boundary (if any):   |
|   |  |
| River   | Distance: 1595m  |
|   | % Overlap with Site Boundary (if any):   |
| Source Protection Zone  | % Overlap with Site Boundary (if any): No overlap with Source Protection Zones   |
|   |  |
| COMMUNITY WELLBEING   |  |
| Employment Site   | Distance: 4083m - SKLP323  |
|   | % Overlap with Site Boundary (if any):   |
| Primary Service - Shop  | Distance: 383m   |
|   | No. of Shops within Site Boundary (if any): 0  |
| Primary Service – Primary School  | Distance: 324m   |
|   | No. of Primary Schools within Site Boundary (if any): 0  |
| Primary Service – Secondary School/College  |  |
| ,   | Distance: 1253m  |
| ,   | Distance: 1253m<br>No. of Secondary Schools/Colleges within Site Boundary (if any): 0  |
| Primary Service – Surgery   |  |
|   | No. of Secondary Schools/Colleges within Site Boundary (if any): 0   |
|   | No. of Secondary Schools/Colleges within Site Boundary (if any): 0<br>Distance: 1431m  |
| Primary Service – Surgery   | No. of Secondary Schools/Colleges within Site Boundary (if any): 0         Distance: 1431m         No. of Surgeries within Site Boundary (if any): 0   |
| Primary Service – Surgery   | No. of Secondary Schools/Colleges within Site Boundary (if any): 0         Distance: 1431m         No. of Surgeries within Site Boundary (if any): 0         Distance: 1749m - Grantham Town Centre  |
| Primary Service – Surgery<br>Town Centre  | No. of Secondary Schools/Colleges within Site Boundary (if any): 0         Distance: 1431m         No. of Surgeries within Site Boundary (if any): 0         Distance: 1749m - Grantham Town Centre         % Overlap with Site Boundary (if any):   |
| Primary Service – Surgery<br>Town Centre  | No. of Secondary Schools/Colleges within Site Boundary (if any): 0         Distance: 1431m         No. of Surgeries within Site Boundary (if any): 0         Distance: 1749m - Grantham Town Centre         % Overlap with Site Boundary (if any):         Distance: 129m - Orchard Close  |
| Primary Service – Surgery<br>Town Centre<br>Open Space  | No. of Secondary Schools/Colleges within Site Boundary (if any): 0         Distance: 1431m         No. of Surgeries within Site Boundary (if any): 0         Distance: 1749m - Grantham Town Centre         % Overlap with Site Boundary (if any):         Distance: 129m - Orchard Close  |
| Primary Service – Surgery<br>Town Centre<br>Open Space<br>TRANSPORTATION                          | No. of Secondary Schools/Colleges within Site Boundary (if any): 0         Distance: 1431m         No. of Surgeries within Site Boundary (if any): 0         Distance: 1749m - Grantham Town Centre         % Overlap with Site Boundary (if any):         Distance: 129m - Orchard Close         % Overlap with Site Boundary (if any):   |
| Primary Service – Surgery<br>Town Centre<br>Open Space<br>TRANSPORTATION<br>Bus Route             | No. of Secondary Schools/Colleges within Site Boundary (if any): 0         Distance: 1431m         No. of Surgeries within Site Boundary (if any): 0         Distance: 1749m - Grantham Town Centre         % Overlap with Site Boundary (if any):         Distance: 129m - Orchard Close         % Overlap with Site Boundary (if any):         Distance: 154m  |
| Primary Service – Surgery<br>Town Centre<br>Open Space<br>TRANSPORTATION<br>Bus Route             | No. of Secondary Schools/Colleges within Site Boundary (if any): 0         Distance: 1431m         No. of Surgeries within Site Boundary (if any): 0         Distance: 1749m - Grantham Town Centre         % Overlap with Site Boundary (if any):         Distance: 129m - Orchard Close         % Overlap with Site Boundary (if any):         Distance: 129m - Orchard Close         % Overlap with Site Boundary (if any):         Distance: 154m         Distance: 268m |
| Primary Service – Surgery<br>Town Centre<br>Open Space<br>TRANSPORTATION<br>Bus Route<br>Bus Stop | No. of Secondary Schools/Colleges within Site Boundary (if any): 0         Distance: 1431m         No. of Surgeries within Site Boundary (if any): 0         Distance: 1749m - Grantham Town Centre         % Overlap with Site Boundary (if any):         Distance: 129m - Orchard Close         % Overlap with Site Boundary (if any):         Distance: 154m         Distance: 268m         No. of Bus Stops within Site Boundary (if any): 0                             |

# <u>SKPR-57</u>

Site Name Land at Great Gonerby, Grantham

Site Area (ha)

34.9



| Assessed Site                              | 200 0 200 400 600 800 1.000 m   |
|--|---|
| AIR QUALITY                                |   |
| Air Quality Management Area (AQMA)         | Distance: 1787m - South Kesteven District Council No 6                      |
|  | % Overlap with Site Boundary (if any):                                      |
| BIODIVERSITY AND GEODIVERSITY              |   |
| Internationally Protected Site             | Distance: The nearest internationally protected site is more than 15km away |
|  | % Overlap with Site Boundary (if any):                                      |
| Site of Special Scientific Interest (SSSI) | Distance:4014m - Allington Meadows  |
|  | % Overlap with Site Boundary (if any):                                      |
| Local Geological Site                      | Distance: 5991m - Little Ponton Quarry                                      |
|  | % Overlap with Site Boundary (if any):                                      |
| Regionally Important Geological Site       | Distance: 7488m - Harlaxton No 4 (Hungerton) Quarry                         |
|  | % Overlap with Site Boundary (if any):                                      |
| Local Wildlife Site                        | Distance: 1312m - Belton Park and Golf Course                               |
|  | % Overlap with Site Boundary (if any):                                      |
| Local Nature Reserve                       | Distance: The nearest LNR is more than 15km away                            |
|  | % Overlap with Site Boundary (if any):                                      |
| Ancient Woodland                           | Distance: 4507m - Minnetts Wood   |
|  | % Overlap with Site Boundary (if any):                                      |
| Priority Habitat                           | Distance: 172m - Deciduous woodland   |
|  | % Overlap with Site Boundary (if any): Deciduous woodland (3% Overlap)      |
| HISTORIC ENVIRONMENT                       |   |
| Grade I Listed Building                    | Distance: 1074m - Church Of St Sebastian                                    |
|  | No. of Grade I Listed Buildings within Site Boundary (if any): 0            |
| Grade II* Listed Building                  | Distance: 1572m - The Mill  |
|  | No. of Grade II* Listed Buildings within Site Boundary (if any): 0          |
| Grade II Listed Building                   | Distance: 707m - Manor Farm   |
|  | No. of Grade II Listed Buildings within Site Boundary (if any): 0           |
| Scheduled Monument                         | Distance: 2289m - Grantham market cross                                     |
|  | % Overlap with Site Boundary (if any):                                      |

| Conservation Area                            | Distance: 980m - Great Gonerby Conservation Area                                     |
|--|--|
|  | % Overlap with Site Boundary (if any):   |
| Registered Park and Garden                   | Distance: 1562m - Belton House   |
|  | % Overlap with Site Boundary (if any):   |
| LANDSCAPE                                    |  |
| Tree Preservation Order (TPO)                | Distance: 338m - TPO-401   |
|  | No. of TPO's within Site Boundary (if any): 0  |
|  |  |
| Flood Zone 2                                 | Distance: 1288   |
|  | % Overlap with Site Boundary (if any):   |
| Flood Zone 3                                 | Distance: 1298   |
|  | % Overlap with Site Boundary (if any):   |
| LAND, SOIL, AND WATER RESOURCES              |  |
| Agricultural Land Classification – Grade I   | % Overlap with Site Boundary (if any): No Overlap with Grade 1 Agricultural Land     |
| Agricultural Land Classification – Grade II  | % Overlap with Site Boundary (if any): No Overlap with Grade 2 Agricultural Land     |
| Agricultural Land Classification – Grade III | % Overlap with Site Boundary (if any): 100% - Overlap with Grade 3 Agricultural Land |
| Mineral Safeguarding Area                    | % Overlap with Site Boundary (if any):   |
| Mineral Consultation Area                    | % Overlap with Site Boundary (if any):   |
|  |  |
| River  | Distance: 1387m  |
|  | % Overlap with Site Boundary (if any):   |
| Source Protection Zone                       | % Overlap with Site Boundary (if any): No overlap with Source Protection Zones       |
| COMMUNITY WELLBEING                          |  |
| Employment Site                              | Distance: 4385m - SKLP323  |
|  | % Overlap with Site Boundary (if any):   |
| Primary Service - Shop                       | Distance: 965m   |
|  | No. of Shops within Site Boundary (if any): 0  |
| Primary Service – Primary School             | Distance: 795m   |
|  | No. of Primary Schools within Site Boundary (if any): 0                              |
| Primary Service – Secondary School/College   | Distance: 1222m  |
|  | No. of Secondary Schools/Colleges within Site Boundary (if any): 0                   |
| Primary Service – Surgery                    | Distance: 1477m  |
|  | No. of Surgeries within Site Boundary (if any): 0                                    |
| Town Centre                                  | Distance: 2035m - Grantham Town Centre   |
|  | % Overlap with Site Boundary (if any):   |
| Open Space                                   | Distance: 399m - Lyndon/Vernon Ave   |
|  | % Overlap with Site Boundary (if any): 0   |
| TRANSPORTATION                               |  |
| Bus Route                                    | Distance: 880m   |
| Pue Stop                                     | Distance: 382m   |
| Bus Stop                                     |  |
| Bus Stop                                     | No. of Bus Stops within Site Boundary (if any): 0                                    |
| Train Station                                | No. of Bus Stops within Site Boundary (if any): 0<br>Distance: 3034m                 |
| -  |  |

# <u>SKPR-62</u>

Site Area (ha)

Site Name

The Grantham Church (VA) High School Playing Fields 4.2

| Site Area (ha) 4.2<br>Contains Ordnance Survey Data © Crown Copyright and database right 2024.   |  |
|--|--|
| Contains ordinance survey bala & crown copyright and database right 2024.  |  |
|  |  |
| BIRKDALE CL CL CK  |  |
| MEMAR CL   | C E Woodland   |
| ANE  | SUNNINGO.  |
| Education<br>Facility  | WARREN WAY   |
|  | PORTRUSHOR   |
| OB B G T SEARCH SEARCH I   |  |
| MELON II A   |  |
| OUEENSWAY  | TOWN CARD  |
| The state of the s | A BOBROOK  |
| HOBAD CLOSE  |  |
| PRINCESS DRIVE   | SKPR-62  |
| and another water and  |  |
| A A A A A A A A A A A A A A A A A A A  | DICKENS<br>ROAD  |
|  |  |
| CALLER CLOSE   | ELLIOT   |
|  |  |
| Cherry W Cherry  | HARROWEY LANE  |
| Orchard  | THE THE  |
|  | Education Facility   |
| 100 100 100 100 100 100 100 100 100 100  | THE REAL AND A AND |
| Assessed Site  | 100 0 100 200 300 400 500 m  |
| AIR QUALITY  |  |
| Air Quality Management Area (AQMA)   | Distance: 1834m - South Kesteven District Council No 6   |
|  | % Overlap with Site Boundary (if any):   |
| BIODIVERSITY AND GEODIVERSITY  |  |
|  |  |
| Internationally Protected Site   | Distance: The nearest internationally protected site is more than 15km away  |
| Internationally Protected Site   | Distance: The nearest internationally protected site is more than 15km away<br>% Overlap with Site Boundary (if any):  |
| -  | % Overlap with Site Boundary (if any):   |
| Internationally Protected Site Site of Special Scientific Interest (SSSI)  | % Overlap with Site Boundary (if any):<br>Distance:4459m - Woodnook Valley   |
| Site of Special Scientific Interest (SSSI)   | % Overlap with Site Boundary (if any):         Distance:4459m - Woodnook Valley         % Overlap with Site Boundary (if any):   |
| -  | % Overlap with Site Boundary (if any):         Distance:4459m - Woodnook Valley         % Overlap with Site Boundary (if any):         Distance: 4314m - Little Ponton Quarry  |
| Site of Special Scientific Interest (SSSI)<br>Local Geological Site  | % Overlap with Site Boundary (if any):         Distance:4459m - Woodnook Valley         % Overlap with Site Boundary (if any):         Distance: 4314m - Little Ponton Quarry         % Overlap with Site Boundary (if any):   |
| Site of Special Scientific Interest (SSSI)   | % Overlap with Site Boundary (if any):         Distance:4459m - Woodnook Valley         % Overlap with Site Boundary (if any):         Distance: 4314m - Little Ponton Quarry         % Overlap with Site Boundary (if any):         Distance: 7470m - Harlaxton No 4 (Hungerton) Quarry   |
| Site of Special Scientific Interest (SSSI)<br>Local Geological Site<br>Regionally Important Geological Site  | % Overlap with Site Boundary (if any):         Distance:4459m - Woodnook Valley         % Overlap with Site Boundary (if any):         Distance: 4314m - Little Ponton Quarry         % Overlap with Site Boundary (if any):         Distance: 7470m - Harlaxton No 4 (Hungerton) Quarry         % Overlap with Site Boundary (if any):  |
| Site of Special Scientific Interest (SSSI)<br>Local Geological Site  | % Overlap with Site Boundary (if any):         Distance:4459m - Woodnook Valley         % Overlap with Site Boundary (if any):         Distance: 4314m - Little Ponton Quarry         % Overlap with Site Boundary (if any):         Distance: 7470m - Harlaxton No 4 (Hungerton) Quarry         % Overlap with Site Boundary (if any):         Distance: 556m - Belton Park and Golf Course   |
| Site of Special Scientific Interest (SSSI)<br>Local Geological Site<br>Regionally Important Geological Site<br>Local Wildlife Site   | % Overlap with Site Boundary (if any):         Distance:4459m - Woodnook Valley         % Overlap with Site Boundary (if any):         Distance: 4314m - Little Ponton Quarry         % Overlap with Site Boundary (if any):         Distance: 7470m - Harlaxton No 4 (Hungerton) Quarry         % Overlap with Site Boundary (if any):         Distance: 556m - Belton Park and Golf Course         % Overlap with Site Boundary (if any):  |
| Site of Special Scientific Interest (SSSI)<br>Local Geological Site<br>Regionally Important Geological Site  | % Overlap with Site Boundary (if any):         Distance:4459m - Woodnook Valley         % Overlap with Site Boundary (if any):         Distance: 4314m - Little Ponton Quarry         % Overlap with Site Boundary (if any):         Distance: 7470m - Harlaxton No 4 (Hungerton) Quarry         % Overlap with Site Boundary (if any):         Distance: 556m - Belton Park and Golf Course         % Overlap with Site Boundary (if any):         Distance: 556m - Belton Park and Golf Course         % Overlap with Site Boundary (if any):         Distance: The nearest LNR is more than 15km away   |
| Site of Special Scientific Interest (SSSI)<br>Local Geological Site<br>Regionally Important Geological Site<br>Local Wildlife Site<br>Local Nature Reserve   | % Overlap with Site Boundary (if any):         Distance:4459m - Woodnook Valley         % Overlap with Site Boundary (if any):         Distance: 4314m - Little Ponton Quarry         % Overlap with Site Boundary (if any):         Distance: 7470m - Harlaxton No 4 (Hungerton) Quarry         % Overlap with Site Boundary (if any):         Distance: 556m - Belton Park and Golf Course         % Overlap with Site Boundary (if any):         Distance: The nearest LNR is more than 15km away         % Overlap with Site Boundary (if any):  |
| Site of Special Scientific Interest (SSSI)<br>Local Geological Site<br>Regionally Important Geological Site<br>Local Wildlife Site   | % Overlap with Site Boundary (if any):         Distance:4459m - Woodnook Valley         % Overlap with Site Boundary (if any):         Distance: 4314m - Little Ponton Quarry         % Overlap with Site Boundary (if any):         Distance: 7470m - Harlaxton No 4 (Hungerton) Quarry         % Overlap with Site Boundary (if any):         Distance: 7470m - Harlaxton No 4 (Hungerton) Quarry         % Overlap with Site Boundary (if any):         Distance: 556m - Belton Park and Golf Course         % Overlap with Site Boundary (if any):         Distance: The nearest LNR is more than 15km away         % Overlap with Site Boundary (if any):         Distance: 3644m - Ropsley Rise Wood   |
| Site of Special Scientific Interest (SSSI) Local Geological Site Regionally Important Geological Site Local Wildlife Site Local Nature Reserve Ancient Woodland  | % Overlap with Site Boundary (if any):         Distance:4459m - Woodnook Valley         % Overlap with Site Boundary (if any):         Distance: 4314m - Little Ponton Quarry         % Overlap with Site Boundary (if any):         Distance: 7470m - Harlaxton No 4 (Hungerton) Quarry         % Overlap with Site Boundary (if any):         Distance: 7470m - Harlaxton No 4 (Hungerton) Quarry         % Overlap with Site Boundary (if any):         Distance: 556m - Belton Park and Golf Course         % Overlap with Site Boundary (if any):         Distance: The nearest LNR is more than 15km away         % Overlap with Site Boundary (if any):         Distance: 3644m - Ropsley Rise Wood         % Overlap with Site Boundary (if any):  |
| Site of Special Scientific Interest (SSSI)<br>Local Geological Site<br>Regionally Important Geological Site<br>Local Wildlife Site<br>Local Nature Reserve   | % Overlap with Site Boundary (if any):         Distance:4459m - Woodnook Valley         % Overlap with Site Boundary (if any):         Distance: 4314m - Little Ponton Quarry         % Overlap with Site Boundary (if any):         Distance: 7470m - Harlaxton No 4 (Hungerton) Quarry         % Overlap with Site Boundary (if any):         Distance: 556m - Belton Park and Golf Course         % Overlap with Site Boundary (if any):         Distance: The nearest LNR is more than 15km away         % Overlap with Site Boundary (if any):         Distance: 3644m - Ropsley Rise Wood         % Overlap with Site Boundary (if any):         Distance: 658m - Deciduous woodland   |
| Site of Special Scientific Interest (SSSI) Local Geological Site Regionally Important Geological Site Local Wildlife Site Local Nature Reserve Ancient Woodland  | % Overlap with Site Boundary (if any):         Distance:4459m - Woodnook Valley         % Overlap with Site Boundary (if any):         Distance: 4314m - Little Ponton Quarry         % Overlap with Site Boundary (if any):         Distance: 7470m - Harlaxton No 4 (Hungerton) Quarry         % Overlap with Site Boundary (if any):         Distance: 7470m - Harlaxton No 4 (Hungerton) Quarry         % Overlap with Site Boundary (if any):         Distance: 556m - Belton Park and Golf Course         % Overlap with Site Boundary (if any):         Distance: The nearest LNR is more than 15km away         % Overlap with Site Boundary (if any):         Distance: 3644m - Ropsley Rise Wood         % Overlap with Site Boundary (if any):  |
| Site of Special Scientific Interest (SSSI) Local Geological Site Regionally Important Geological Site Local Wildlife Site Local Nature Reserve Ancient Woodland Priority Habitat   | % Overlap with Site Boundary (if any):         Distance:4459m - Woodnook Valley         % Overlap with Site Boundary (if any):         Distance: 4314m - Little Ponton Quarry         % Overlap with Site Boundary (if any):         Distance: 7470m - Harlaxton No 4 (Hungerton) Quarry         % Overlap with Site Boundary (if any):         Distance: 556m - Belton Park and Golf Course         % Overlap with Site Boundary (if any):         Distance: The nearest LNR is more than 15km away         % Overlap with Site Boundary (if any):         Distance: 3644m - Ropsley Rise Wood         % Overlap with Site Boundary (if any):         Distance: 658m - Deciduous woodland   |
| Site of Special Scientific Interest (SSSI) Local Geological Site Regionally Important Geological Site Local Wildlife Site Local Nature Reserve Ancient Woodland Priority Habitat HISTORIC ENVIRONMENT  | % Overlap with Site Boundary (if any):         Distance:4459m - Woodnook Valley         % Overlap with Site Boundary (if any):         Distance: 4314m - Little Ponton Quarry         % Overlap with Site Boundary (if any):         Distance: 7470m - Harlaxton No 4 (Hungerton) Quarry         % Overlap with Site Boundary (if any):         Distance: 7470m - Harlaxton No 4 (Hungerton) Quarry         % Overlap with Site Boundary (if any):         Distance: 556m - Belton Park and Golf Course         % Overlap with Site Boundary (if any):         Distance: The nearest LNR is more than 15km away         % Overlap with Site Boundary (if any):         Distance: 3644m - Ropsley Rise Wood         % Overlap with Site Boundary (if any):         Distance: 658m - Deciduous woodland         % Overlap with Site Boundary (if any):   |
| Site of Special Scientific Interest (SSSI) Local Geological Site Regionally Important Geological Site Local Wildlife Site Local Nature Reserve Ancient Woodland Priority Habitat   | % Overlap with Site Boundary (if any):         Distance: 4459m - Woodnook Valley         % Overlap with Site Boundary (if any):         Distance: 4314m - Little Ponton Quarry         % Overlap with Site Boundary (if any):         Distance: 7470m - Harlaxton No 4 (Hungerton) Quarry         % Overlap with Site Boundary (if any):         Distance: 7470m - Harlaxton No 4 (Hungerton) Quarry         % Overlap with Site Boundary (if any):         Distance: 556m - Belton Park and Golf Course         % Overlap with Site Boundary (if any):         Distance: The nearest LNR is more than 15km away         % Overlap with Site Boundary (if any):         Distance: 3644m - Ropsley Rise Wood         % Overlap with Site Boundary (if any):         Distance: 658m - Deciduous woodland         % Overlap with Site Boundary (if any):         Distance: 658m - Deciduous woodland         % Overlap with Site Boundary (if any):         Distance: 1069m - South Gates To Belton Park  |
| Site of Special Scientific Interest (SSSI) Local Geological Site Regionally Important Geological Site Local Wildlife Site Local Nature Reserve Ancient Woodland Priority Habitat HISTORIC ENVIRONMENT Grade I Listed Building  | % Overlap with Site Boundary (if any):         Distance:4459m - Woodnook Valley         % Overlap with Site Boundary (if any):         Distance: 4314m - Little Ponton Quarry         % Overlap with Site Boundary (if any):         Distance: 7470m - Harlaxton No 4 (Hungerton) Quarry         % Overlap with Site Boundary (if any):         Distance: 56m - Belton Park and Golf Course         % Overlap with Site Boundary (if any):         Distance: 556m - Belton Park and Golf Course         % Overlap with Site Boundary (if any):         Distance: The nearest LNR is more than 15km away         % Overlap with Site Boundary (if any):         Distance: 3644m - Ropsley Rise Wood         % Overlap with Site Boundary (if any):         Distance: 658m - Deciduous woodland         % Overlap with Site Boundary (if any):         Distance: 658m - Deciduous woodland         % Overlap with Site Boundary (if any):         Distance: 1069m - South Gates To Belton Park         No. of Grade I Listed Buildings within Site Boundary (if any): 0  |
| Site of Special Scientific Interest (SSSI) Local Geological Site Regionally Important Geological Site Local Wildlife Site Local Nature Reserve Ancient Woodland Priority Habitat HISTORIC ENVIRONMENT  | % Overlap with Site Boundary (if any):         Distance:4459m - Woodnook Valley         % Overlap with Site Boundary (if any):         Distance: 4314m - Little Ponton Quarry         % Overlap with Site Boundary (if any):         Distance: 7470m - Harlaxton No 4 (Hungerton) Quarry         % Overlap with Site Boundary (if any):         Distance: 7470m - Harlaxton No 4 (Hungerton) Quarry         % Overlap with Site Boundary (if any):         Distance: 556m - Belton Park and Golf Course         % Overlap with Site Boundary (if any):         Distance: The nearest LNR is more than 15km away         % Overlap with Site Boundary (if any):         Distance: 3644m - Ropsley Rise Wood         % Overlap with Site Boundary (if any):         Distance: 658m - Deciduous woodland         % Overlap with Site Boundary (if any):         Distance: 658m - Deciduous woodland         % Overlap with Site Boundary (if any):         Distance: 1069m - South Gates To Belton Park         No. of Grade I Listed Buildings within Site Boundary (if any): 0         Distance: 1243m - Archway At Harrowby Hall   |
| Site of Special Scientific Interest (SSSI) Local Geological Site Regionally Important Geological Site Local Wildlife Site Local Nature Reserve Ancient Woodland Priority Habitat HISTORIC ENVIRONMENT Grade I Listed Building Grade II* Listed Building  | % Overlap with Site Boundary (if any):         Distance:4459m - Woodnook Valley         % Overlap with Site Boundary (if any):         Distance: 4314m - Little Ponton Quarry         % Overlap with Site Boundary (if any):         Distance: 7470m - Harlaxton No 4 (Hungerton) Quarry         % Overlap with Site Boundary (if any):         Distance: 7470m - Harlaxton No 4 (Hungerton) Quarry         % Overlap with Site Boundary (if any):         Distance: 556m - Belton Park and Golf Course         % Overlap with Site Boundary (if any):         Distance: The nearest LNR is more than 15km away         % Overlap with Site Boundary (if any):         Distance: 3644m - Ropsley Rise Wood         % Overlap with Site Boundary (if any):         Distance: 658m - Deciduous woodland         % Overlap with Site Boundary (if any):         Distance: 1069m - South Gates To Belton Park         No. of Grade I Listed Buildings within Site Boundary (if any): 0         Distance: 1243m - Archway At Harrowby Hall         No. of Grade II* Listed Buildings within Site Boundary (if any): 0   |
| Site of Special Scientific Interest (SSSI) Local Geological Site Regionally Important Geological Site Local Wildlife Site Local Nature Reserve Ancient Woodland Priority Habitat HISTORIC ENVIRONMENT Grade I Listed Building  | % Overlap with Site Boundary (if any):         Distance:4459m - Woodnook Valley         % Overlap with Site Boundary (if any):         Distance: 4314m - Little Ponton Quarry         % Overlap with Site Boundary (if any):         Distance: 7470m - Harlaxton No 4 (Hungerton) Quarry         % Overlap with Site Boundary (if any):         Distance: 7470m - Harlaxton No 4 (Hungerton) Quarry         % Overlap with Site Boundary (if any):         Distance: 556m - Belton Park and Golf Course         % Overlap with Site Boundary (if any):         Distance: The nearest LNR is more than 15km away         % Overlap with Site Boundary (if any):         Distance: The nearest LNR is more than 15km away         % Overlap with Site Boundary (if any):         Distance: 3644m - Ropsley Rise Wood         % Overlap with Site Boundary (if any):         Distance: 658m - Deciduous woodland         % Overlap with Site Boundary (if any):         Distance: 1069m - South Gates To Belton Park         No. of Grade I Listed Buildings within Site Boundary (if any): 0         Distance: 1243m - Archway At Harrowby Hall         No. of Grade II* Listed Buildings within Site Boundary (if any): 0         Distance: 1093m - South Lodge To Belton Park Londonthorpe   |
| Site of Special Scientific Interest (SSSI) Local Geological Site Regionally Important Geological Site Local Wildlife Site Local Nature Reserve Ancient Woodland Priority Habitat HISTORIC ENVIRONMENT Grade I Listed Building Grade II* Listed Building Grade II Listed Building   | % Overlap with Site Boundary (if any):         Distance:4459m - Woodnook Valley         % Overlap with Site Boundary (if any):         Distance: 4314m - Little Ponton Quarry         % Overlap with Site Boundary (if any):         Distance: 7470m - Harlaxton No 4 (Hungerton) Quarry         % Overlap with Site Boundary (if any):         Distance: 7470m - Harlaxton No 4 (Hungerton) Quarry         % Overlap with Site Boundary (if any):         Distance: 556m - Belton Park and Golf Course         % Overlap with Site Boundary (if any):         Distance: The nearest LNR is more than 15km away         % Overlap with Site Boundary (if any):         Distance: The nearest LNR is more than 15km away         % Overlap with Site Boundary (if any):         Distance: 3644m - Ropsley Rise Wood         % Overlap with Site Boundary (if any):         Distance: 658m - Deciduous woodland         % Overlap with Site Boundary (if any):         Distance: 1069m - South Gates To Belton Park         No. of Grade I Listed Buildings within Site Boundary (if any): 0         Distance: 1243m - Archway At Harrowby Hall         No. of Grade II* Listed Buildings within Site Boundary (if any): 0         Distance: 1093m - South Lodge To Belton Park Londonthorpe         No. of Grade II Listed Buildings within Site Boundary (if any): 0   |
| Site of Special Scientific Interest (SSSI) Local Geological Site Regionally Important Geological Site Local Wildlife Site Local Nature Reserve Ancient Woodland Priority Habitat HISTORIC ENVIRONMENT Grade I Listed Building Grade II* Listed Building  | % Overlap with Site Boundary (if any):         Distance:4459m - Woodnook Valley         % Overlap with Site Boundary (if any):         Distance: 4314m - Little Ponton Quarry         % Overlap with Site Boundary (if any):         Distance: 7470m - Harlaxton No 4 (Hungerton) Quarry         % Overlap with Site Boundary (if any):         Distance: 7470m - Harlaxton No 4 (Hungerton) Quarry         % Overlap with Site Boundary (if any):         Distance: 556m - Belton Park and Golf Course         % Overlap with Site Boundary (if any):         Distance: The nearest LNR is more than 15km away         % Overlap with Site Boundary (if any):         Distance: The nearest LNR is more than 15km away         % Overlap with Site Boundary (if any):         Distance: 3644m - Ropsley Rise Wood         % Overlap with Site Boundary (if any):         Distance: 658m - Deciduous woodland         % Overlap with Site Boundary (if any):         Distance: 1069m - South Gates To Belton Park         No. of Grade I Listed Buildings within Site Boundary (if any): 0         Distance: 1243m - Archway At Harrowby Hall         No. of Grade II* Listed Buildings within Site Boundary (if any): 0         Distance: 1093m - South Lodge To Belton Park Londonthorpe   |
| Site of Special Scientific Interest (SSSI) Local Geological Site Regionally Important Geological Site Local Wildlife Site Local Nature Reserve Ancient Woodland Priority Habitat HISTORIC ENVIRONMENT Grade I Listed Building Grade II* Listed Building Grade II Listed Building   | % Overlap with Site Boundary (if any):         Distance:4459m - Woodnook Valley         % Overlap with Site Boundary (if any):         Distance: 4314m - Little Ponton Quarry         % Overlap with Site Boundary (if any):         Distance: 7470m - Harlaxton No 4 (Hungerton) Quarry         % Overlap with Site Boundary (if any):         Distance: 7470m - Harlaxton No 4 (Hungerton) Quarry         % Overlap with Site Boundary (if any):         Distance: 556m - Belton Park and Golf Course         % Overlap with Site Boundary (if any):         Distance: The nearest LNR is more than 15km away         % Overlap with Site Boundary (if any):         Distance: The nearest LNR is more than 15km away         % Overlap with Site Boundary (if any):         Distance: 3644m - Ropsley Rise Wood         % Overlap with Site Boundary (if any):         Distance: 658m - Deciduous woodland         % Overlap with Site Boundary (if any):         Distance: 1069m - South Gates To Belton Park         No. of Grade I Listed Buildings within Site Boundary (if any): 0         Distance: 1243m - Archway At Harrowby Hall         No. of Grade II* Listed Buildings within Site Boundary (if any): 0         Distance: 1093m - South Lodge To Belton Park Londonthorpe         No. of Grade II Listed Buildings within Site Boundary (if any): 0   |

| Conservation Area                            | Distance: 1338m - Manthorpe Conservation Area                                       |
|--|---|
|  | % Overlap with Site Boundary (if any):  |
| Registered Park and Garden                   | Distance: 513m - Belton House   |
|  | % Overlap with Site Boundary (if any):  |
| LANDSCAPE                                    |   |
| Tree Preservation Order (TPO)                | Distance: 228m - 294- Grantham Londonthorpe Laned                                   |
|  | No. of TPO's within Site Boundary (if any): 0                                       |
|  |   |
| Flood Zone 2                                 | Distance: 289   |
|  | % Overlap with Site Boundary (if any):  |
| Flood Zone 3                                 | Distance: 293   |
|  | % Overlap with Site Boundary (if any):  |
| LAND, SOIL, AND WATER RESOURCES              |   |
| Agricultural Land Classification – Grade I   | % Overlap with Site Boundary (if any): No Overlap with Grade 1 Agricultural Land    |
| Agricultural Land Classification – Grade II  | % Overlap with Site Boundary (if any): No Overlap with Grade 2 Agricultural Land    |
| Agricultural Land Classification – Grade III | % Overlap with Site Boundary (if any): 56% - Overlap with Grade 3 Agricultural Land |
| Mineral Safeguarding Area                    | % Overlap with Site Boundary (if any):  |
| Mineral Consultation Area                    | % Overlap with Site Boundary (if any):  |
|  |   |
| River  | Distance: 295m  |
|  | % Overlap with Site Boundary (if any):  |
| Source Protection Zone                       | % Overlap with Site Boundary (if any): No overlap with Source Protection Zones      |
|  |   |
| COMMUNITY WELLBEING                          |   |
| Employment Site                              | Distance: 3515m - SKLP323   |
|  | % Overlap with Site Boundary (if any):  |
| Primary Service - Shop                       | Distance: 307m  |
|  | No. of Shops within Site Boundary (if any): 0                                       |
| Primary Service – Primary School             | Distance: 398m  |
|  | No. of Primary Schools within Site Boundary (if any): 0                             |
| Primary Service – Secondary School/College   | Distance: 1033m   |
|  | No. of Secondary Schools/Colleges within Site Boundary (if any): 0                  |
| Primary Service – Surgery                    | Distance: 275m  |
|  | No. of Surgeries within Site Boundary (if any): 0                                   |
| Town Centre                                  | Distance: 2066m - Grantham Town Centre  |
|  | % Overlap with Site Boundary (if any):  |
| Open Space                                   | Distance: 0m - Grantham Church HS   |
|  | % Overlap with Site Boundary (if any): 92   |
| TRANSPORTATION                               |   |
| Bus Route                                    | Distance: 258m  |
| Bus Stop                                     | Distance: 278m  |
|  | No. of Bus Stops within Site Boundary (if any): 0                                   |
| Train Station                                | Distance: 2677m   |
|  | No. of Train Stations within Site Boundary (if any): 0                              |
| Public Right of Way (PROW)                   | Distance: 39m - No name associated  |

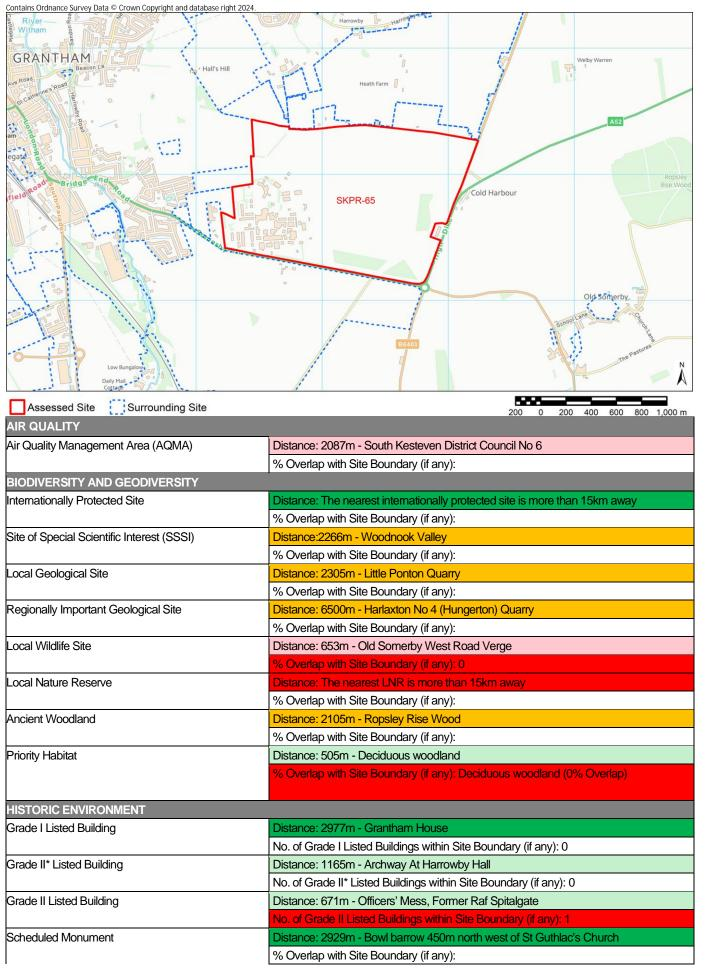
### <u>SKPR-65</u>

Site Name

Prince William of Gloucester Barracks, Grantham

Site Area (ha)

188.2



| Conservation Area                            | Distance: 2009m - St Annes Conservation Area  |
|--|---|
|  | % Overlap with Site Boundary (if any):  |
| Registered Park and Garden                   | Distance: 2713m - Belton House  |
|  | % Overlap with Site Boundary (if any):  |
| LANDSCAPE                                    |   |
| Tree Preservation Order (TPO)                | Distance: 1098m - 86-Grantham (Harrowby Hall)   |
|  | No. of TPO's within Site Boundary (if any): 0   |
|  |   |
| Flood Zone 2                                 | Distance: 1731  |
|  | % Overlap with Site Boundary (if any):  |
| Flood Zone 3                                 | Distance: 1734  |
|  | % Overlap with Site Boundary (if any):  |
| LAND, SOIL, AND WATER RESOURCES              |   |
| Agricultural Land Classification – Grade I   | % Overlap with Site Boundary (if any): No Overlap with Grade 1 Agricultural Land                    |
| Agricultural Land Classification – Grade II  | % Overlap with Site Boundary (if any): 4% - Overlap with Grade 2 Agricultural Land                  |
| Agricultural Land Classification – Grade III | % Overlap with Site Boundary (if any): 5% - Overlap with Grade 3 Agricultural Land                  |
| Mineral Safeguarding Area                    | % Overlap with Site Boundary (if any): Limestone Mineral Safeguarding Area (100%<br>Overlap)        |
| Mineral Consultation Area                    | % Overlap with Site Boundary (if any):  |
| River  | Distance: 1729m   |
|  | % Overlap with Site Boundary (if any):  |
| Source Protection Zone                       | % Overlap with Site Boundary (if any): Direct overlap with Source Protection Zones 2/20<br>and/or 3 |
| COMMUNITY WELLBEING                          |   |
| Employment Site                              | Distance: 2599m - SKLP323   |
|  | % Overlap with Site Boundary (if any):  |
| Primary Service - Shop                       | Distance: 2169m   |
|  | No. of Shops within Site Boundary (if any): 0   |
| Primary Service – Primary School             | Distance: 1988m   |
|  | No. of Primary Schools within Site Boundary (if any): 0   |
| Primary Service – Secondary School/College   | Distance: 2314m   |
|  | No. of Secondary Schools/Colleges within Site Boundary (if any): 0                                  |
| Primary Service – Surgery                    | Distance: 2181m   |
|  | No. of Surgeries within Site Boundary (if any): 0   |
| Town Centre                                  | Distance: 2575m - Grantham Town Centre  |
|  | % Overlap with Site Boundary (if any):  |
| Open Space                                   | Distance: 1052m - Kesteven RFC  |
|  | % Overlap with Site Boundary (if any):  |
| TRANSPORTATION                               |   |
| Bus Route                                    | Distance: 607m  |
| Bus Stop                                     | Distance: 841m  |
|  | No. of Bus Stops within Site Boundary (if any): 1   |
| Train Station                                | Distance: 2876m   |
|  | No. of Train Stations within Site Boundary (if any): 0  |
| Public Right of Way (PROW)                   | Distance: 568m - Harowby Hall along Turnor Road   |

# <u>SKPR-73</u>

Site Name

Land south of Eastwood Drive and north of Bridge End Road 1.29

Site Area (ha)



| Assessed Site                              | 100 0 100 200 300 400 500 m   |
|--|---|
| AIR QUALITY                                |   |
| Air Quality Management Area (AQMA)         | Distance: 802m - South Kesteven District Council No 6                       |
|  | % Overlap with Site Boundary (if any):                                      |
| BIODIVERSITY AND GEODIVERSITY              |   |
| Internationally Protected Site             | Distance: The nearest internationally protected site is more than 15km away |
|  | % Overlap with Site Boundary (if any):                                      |
| Site of Special Scientific Interest (SSSI) | Distance:2275m - Woodnook Valley  |
|  | % Overlap with Site Boundary (if any):                                      |
| Local Geological Site                      | Distance: 2007m - Little Ponton Quarry                                      |
|  | % Overlap with Site Boundary (if any):                                      |
| Regionally Important Geological Site       | Distance: 5406m - Harlaxton No 4 (Hungerton) Quarry                         |
|  | % Overlap with Site Boundary (if any):                                      |
| Local Wildlife Site                        | Distance: 707m - Aveling Barford's Industrial Site                          |
|  | % Overlap with Site Boundary (if any):                                      |
| Local Nature Reserve                       | Distance: The nearest LNR is more than 15km away                            |
|  | % Overlap with Site Boundary (if any):                                      |
| Ancient Woodland                           | Distance: 2623m - Ponton Park Wood  |
|  | % Overlap with Site Boundary (if any):                                      |
| Priority Habitat                           | Distance: 403m - Deciduous woodland   |
|  | % Overlap with Site Boundary (if any):                                      |
| HISTORIC ENVIRONMENT                       |   |
| Grade I Listed Building                    | Distance: 1989m - Grantham House  |
|  | No. of Grade I Listed Buildings within Site Boundary (if any): 0            |
| Grade II* Listed Building                  | Distance: 1317m - Harrowby Hall   |
|  | No. of Grade II* Listed Buildings within Site Boundary (if any): 0          |
| Grade II Listed Building                   | Distance: 565m - St Vincent'S House   |
|  | No. of Grade II Listed Buildings within Site Boundary (if any): 0           |
| Scheduled Monument                         | Distance: 2030m - Grantham market cross                                     |
|  | % Overlap with Site Boundary (if any):                                      |

| Conservation Area                            | Distance: 862m - St Annes Conservation Area  |
|--|--|
|  | % Overlap with Site Boundary (if any):   |
| Registered Park and Garden                   | Distance: 2874m - Belton House   |
|  | % Overlap with Site Boundary (if any):   |
| LANDSCAPE                                    |  |
| Tree Preservation Order (TPO)                | Distance: 520m - T18/0005-Grantham (Highfield House)   |
|  | No. of TPO's within Site Boundary (if any): 0  |
|  |  |
| Flood Zone 2                                 | Distance: 427  |
|  | % Overlap with Site Boundary (if any):   |
| Flood Zone 3                                 | Distance: 467  |
|  | % Overlap with Site Boundary (if any):   |
| LAND, SOIL, AND WATER RESOURCES              |  |
| Agricultural Land Classification – Grade I   | % Overlap with Site Boundary (if any): No Overlap with Grade 1 Agricultural Land                 |
| Agricultural Land Classification – Grade II  | % Overlap with Site Boundary (if any): No Overlap with Grade 2 Agricultural Land                 |
| Agricultural Land Classification – Grade III | % Overlap with Site Boundary (if any): 100% - Overlap with Grade 3 Agricultural Land             |
| Mineral Safeguarding Area                    | % Overlap with Site Boundary (if any): Limestone Mineral Safeguarding Area (100%<br>Overlap)     |
| Mineral Consultation Area                    | % Overlap with Site Boundary (if any):   |
| River  | Distance: 453m   |
|  | % Overlap with Site Boundary (if any):   |
| Source Protection Zone                       | % Overlap with Site Boundary (if any): Direct overlap with Source Protection Zones 2/2c and/or 3 |
| COMMUNITY WELLBEING                          |  |
| Employment Site                              | Distance: 1411m - SKLP323  |
|  | % Overlap with Site Boundary (if any):   |
| Primary Service - Shop                       | Distance: 951m   |
|  | No. of Shops within Site Boundary (if any): 0  |
| Primary Service – Primary School             | Distance: 850m   |
|  | No. of Primary Schools within Site Boundary (if any): 0  |
| Primary Service – Secondary School/College   | Distance: 1592m  |
|  | No. of Secondary Schools/Colleges within Site Boundary (if any): 0                               |
| Primary Service – Surgery                    | Distance: 1340m  |
|  | No. of Surgeries within Site Boundary (if any): 0  |
| Town Centre                                  | Distance: 1407m - Grantham Town Centre   |
|  | % Overlap with Site Boundary (if any):   |
| Open Space                                   | Distance: 361m - Bridge End Grove  |
|  | % Overlap with Site Boundary (if any):   |
| TRANSPORTATION                               |  |
| Bus Route                                    | Distance: 63m  |
| Bus Stop                                     | Distance: 116m   |
|  | No. of Bus Stops within Site Boundary (if any): 0  |
| Train Station                                | Distance: 1616m  |
|  | No. of Train Stations within Site Boundary (if any): 0   |
| Public Right of Way (PROW)                   | Distance: 855m - Hall's Hill   |

# <u>SKPR-80</u>

Site Name

Land at Tennyson Avenue, Grantham

4.41

Site Area (ha)

Contains Ordnance Survey Data © Crown Copyright and database right 2024. ELLIOT DRYDEN CLOSE PIPAS PO Cherry Orchard PW Education Facility 7 RPE ROI 0 KIPLINC Facility LERM (F) SKPR-80 BEDFO awn ORIVE Education Facility BRIS N

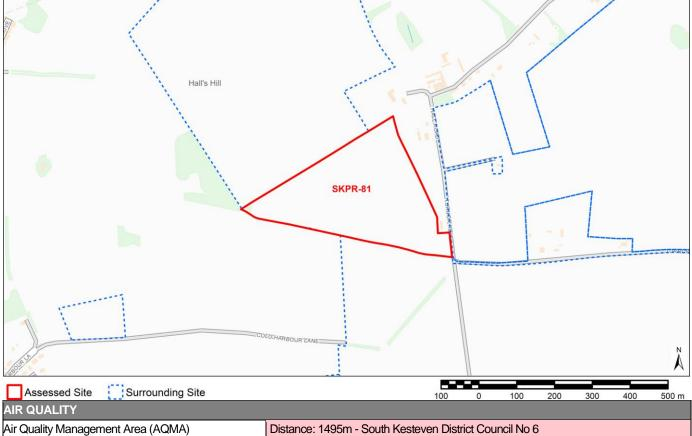
| Assessed Site                              | 100 0 100 200 300 400 500 m   |
|--|---|
| AIR QUALITY                                |   |
| Air Quality Management Area (AQMA)         | Distance: 1501m - South Kesteven District Council No 6                      |
|  | % Overlap with Site Boundary (if any):                                      |
| BIODIVERSITY AND GEODIVERSITY              |   |
| Internationally Protected Site             | Distance: The nearest internationally protected site is more than 15km away |
|  | % Overlap with Site Boundary (if any):                                      |
| Site of Special Scientific Interest (SSSI) | Distance:3820m - Woodnook Valley  |
|  | % Overlap with Site Boundary (if any):                                      |
| Local Geological Site                      | Distance: 3633m - Little Ponton Quarry                                      |
|  | % Overlap with Site Boundary (if any):                                      |
| Regionally Important Geological Site       | Distance: 6752m - Harlaxton No 4 (Hungerton) Quarry                         |
|  | % Overlap with Site Boundary (if any):                                      |
| Local Wildlife Site                        | Distance: 1001m - Alma Park   |
|  | % Overlap with Site Boundary (if any):                                      |
| Local Nature Reserve                       | Distance: The nearest LNR is more than 15km away                            |
|  | % Overlap with Site Boundary (if any):                                      |
| Ancient Woodland                           | Distance: 3555m - Ropsley Rise Wood   |
|  | % Overlap with Site Boundary (if any):                                      |
| Priority Habitat                           | Distance: 611m - Deciduous woodland   |
|  | % Overlap with Site Boundary (if any):                                      |
| HISTORIC ENVIRONMENT                       |   |
| Grade I Listed Building                    | Distance: 1508m - Grantham House  |
|  | No. of Grade I Listed Buildings within Site Boundary (if any): 0            |
| Grade II* Listed Building                  | Distance: 749m - Harrowby Hall  |
|  | No. of Grade II* Listed Buildings within Site Boundary (if any): 0          |
| Grade II Listed Building                   | Distance: 822m - Beacon Cottage   |
|  | No. of Grade II Listed Buildings within Site Boundary (if any): 0           |
| Scheduled Monument                         | Distance: 1794m - Grantham market cross                                     |
|  | % Overlap with Site Boundary (if any):                                      |

| Conservation Area                            | Distance: 851m - St Annes Conservation Area  |
|--|--|
|  | % Overlap with Site Boundary (if any):   |
| Registered Park and Garden                   | Distance: 1214m - Belton House   |
|  | % Overlap with Site Boundary (if any):   |
| LANDSCAPE                                    |  |
| Tree Preservation Order (TPO)                | Distance: 617m - 86-Grantham (Harrowby Hall)   |
|  | No. of TPO's within Site Boundary (if any): 0  |
|  |  |
| Flood Zone 2                                 | Distance: 849  |
|  | % Overlap with Site Boundary (if any):   |
| Flood Zone 3                                 | Distance: 850  |
|  | % Overlap with Site Boundary (if any):   |
| LAND, SOIL, AND WATER RESOURCES              |  |
| Agricultural Land Classification – Grade I   | % Overlap with Site Boundary (if any): No Overlap with Grade 1 Agricultural Land             |
| Agricultural Land Classification – Grade II  | % Overlap with Site Boundary (if any): No Overlap with Grade 2 Agricultural Land             |
| Agricultural Land Classification – Grade III | % Overlap with Site Boundary (if any): No Overlap with Grade 3 Agricultural Land             |
| Mineral Safeguarding Area                    | % Overlap with Site Boundary (if any): Limestone Mineral Safeguarding Area (100%<br>Overlap) |
| Mineral Consultation Area                    | % Overlap with Site Boundary (if any):   |
|  |  |
| River  | Distance: 825m   |
|  | % Overlap with Site Boundary (if any):   |
| Source Protection Zone                       | % Overlap with Site Boundary (if any): No overlap with Source Protection Zones               |
| COMMUNITY WELLBEING                          |  |
| Employment Site                              | Distance: 2779m - SKLP323  |
|  | % Overlap with Site Boundary (if any):   |
| Primary Service - Shop                       | Distance: 427m   |
|  | No. of Shops within Site Boundary (if any): 0  |
| Primary Service – Primary School             | Distance: 550m   |
|  | No. of Primary Schools within Site Boundary (if any): 0                                      |
| Primary Service – Secondary School/College   | Distance: 537m   |
|  | No. of Secondary Schools/Colleges within Site Boundary (if any): 0                           |
| Primary Service – Surgery                    | Distance: 466m   |
|  | No. of Surgeries within Site Boundary (if any): 0  |
| Town Centre                                  | Distance: 1460m - Grantham Town Centre   |
|  | % Overlap with Site Boundary (if any):   |
| Open Space                                   | Distance: 130m - Uplands Drive   |
|  | % Overlap with Site Boundary (if any):   |
| TRANSPORTATION                               |  |
| Bus Route                                    | Distance: 352m   |
| Bus Stop                                     | Distance: 381m   |
|  | No. of Bus Stops within Site Boundary (if any): 0  |
| Train Station                                | Distance: 2032m  |
|  | No. of Train Stations within Site Boundary (if any): 0                                       |
| Public Right of Way (PROW)                   | Distance: 78m - Back of Brittain Lane/Uplands Drive  |

# <u>SKPR-81</u>

| Site Name      | Land off Turnor Road |
|----------------|----------------------|
| Site Area (ha) | 9.52                 |

Contains Ordnance Survey Data © Crown Copyright and database right 2024



|  | Distance. 140011 Court Courter District Courter 1400                        |
|--|---|
|  | % Overlap with Site Boundary (if any):                                      |
| BIODIVERSITY AND GEODIVERSITY              |   |
| Internationally Protected Site             | Distance: The nearest internationally protected site is more than 15km away |
|  | % Overlap with Site Boundary (if any):                                      |
| Site of Special Scientific Interest (SSSI) | Distance:2961m - Woodnook Valley  |
|  | % Overlap with Site Boundary (if any):                                      |
| Local Geological Site                      | Distance: 2834m - Little Ponton Quarry                                      |
|  | % Overlap with Site Boundary (if any):                                      |
| Regionally Important Geological Site       | Distance: 6435m - Harlaxton No 4 (Hungerton) Quarry                         |
|  | % Overlap with Site Boundary (if any):                                      |
| Local Wildlife Site                        | Distance: 1138m - Alma Park   |
|  | % Overlap with Site Boundary (if any):                                      |
| Local Nature Reserve                       | Distance: The nearest LNR is more than 15km away                            |
|  | % Overlap with Site Boundary (if any):                                      |
| Ancient Woodland                           | Distance: 2884m - Ropsley Rise Wood   |
|  | % Overlap with Site Boundary (if any):                                      |
| Priority Habitat                           | Distance: 317m - Deciduous woodland   |
|  | % Overlap with Site Boundary (if any): Deciduous woodland (0% Overlap)      |
| HISTORIC ENVIRONMENT                       |   |
| Grade I Listed Building                    | Distance: 2039m - Grantham House  |
|  | No. of Grade I Listed Buildings within Site Boundary (if any): 0            |
| Grade II* Listed Building                  | Distance: 284m - Harrowby Hall  |
|  | No. of Grade II* Listed Buildings within Site Boundary (if any): 0          |
| Grade II Listed Building                   | Distance: 717m - Officers' Mess, Former Raf Spitalgate                      |
|  | No. of Grade II Listed Buildings within Site Boundary (if any): 0           |
| Scheduled Monument                         | Distance: 2234m - Grantham market cross                                     |
|  | % Overlap with Site Boundary (if any):                                      |

| Conservation Area                            | Distance: 1180m - St Annes Conservation Area   |
|--|--|
|  | % Overlap with Site Boundary (if any):   |
| Registered Park and Garden                   | Distance: 1983m - Belton House   |
|  | % Overlap with Site Boundary (if any):   |
| LANDSCAPE                                    |  |
| Tree Preservation Order (TPO)                | Distance: 275m - 86-Grantham (Harrowby Hall)   |
|  | No. of TPO's within Site Boundary (if any): 0  |
|  |  |
| Flood Zone 2                                 | Distance: 1328   |
|  | % Overlap with Site Boundary (if any):   |
| Flood Zone 3                                 | Distance: 1359   |
|  | % Overlap with Site Boundary (if any):   |
| LAND, SOIL, AND WATER RESOURCES              |  |
| Agricultural Land Classification – Grade I   | % Overlap with Site Boundary (if any): No Overlap with Grade 1 Agricultural Land                 |
| Agricultural Land Classification – Grade II  | % Overlap with Site Boundary (if any): 100% - Overlap with Grade 2 Agricultural Land             |
| Agricultural Land Classification – Grade III | % Overlap with Site Boundary (if any): No Overlap with Grade 3 Agricultural Land                 |
| Mineral Safeguarding Area                    | % Overlap with Site Boundary (if any): Limestone Mineral Safeguarding Area (100%<br>Overlap)     |
| Mineral Consultation Area                    | % Overlap with Site Boundary (if any):   |
|  |  |
| River  | Distance: 1349m  |
|  | % Overlap with Site Boundary (if any):   |
| Source Protection Zone                       | % Overlap with Site Boundary (if any): Direct overlap with Source Protection Zones 2/2c and/or 3 |
| COMMUNITY WELLBEING                          |  |
| Employment Site                              | Distance: 2416m - SKLP323  |
|  | % Overlap with Site Boundary (if any):   |
| Primary Service - Shop                       | Distance: 1236m  |
|  | No. of Shops within Site Boundary (if any): 0  |
| Primary Service – Primary School             | Distance: 1139m  |
|  | No. of Primary Schools within Site Boundary (if any): 0  |
| Primary Service – Secondary School/College   | Distance: 1299m  |
|  | No. of Secondary Schools/Colleges within Site Boundary (if any): 0                               |
| Primary Service – Surgery                    | Distance: 1256m  |
|  | No. of Surgeries within Site Boundary (if any): 0  |
| Town Centre                                  | Distance: 1730m - Grantham Town Centre   |
|  | % Overlap with Site Boundary (if any):   |
| Open Space                                   | Distance: 723m - Kenilworth Road   |
|  | % Overlap with Site Boundary (if any):   |
| TRANSPORTATION                               |  |
| Bus Route                                    | Distance: 839m   |
| Bus Stop                                     | Distance: 726m   |
|  | No. of Bus Stops within Site Boundary (if any): 0  |
| Train Station                                | Distance: 2159m  |
|  | No. of Train Stations within Site Boundary (if any): 0   |
| Public Right of Way (PROW)                   | Distance: 114m - Halls Hill  |

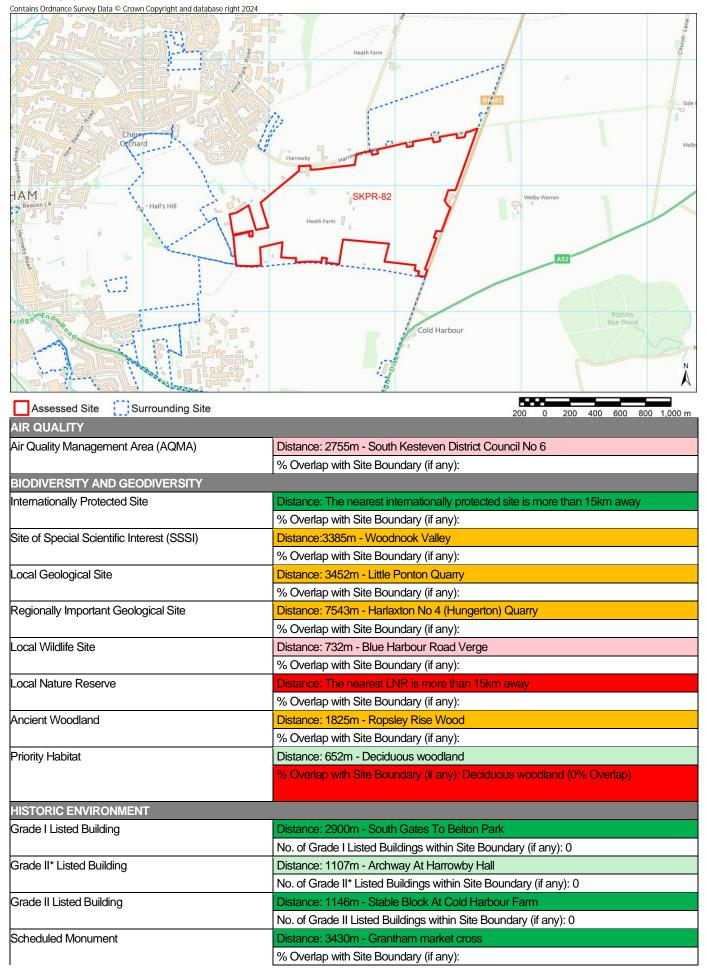
### SKPR-82

Site Name Land at Hea

Land at Heath Farm (South of Harrowby Lane)

Site Area (ha)

112.3



| Conservation Area                            | Distance: 2028m - Londonthorpe Conservation Area   |
|--|--|
|  | % Overlap with Site Boundary (if any):   |
| Registered Park and Garden                   | Distance: 1879m - Belton House   |
|  | % Overlap with Site Boundary (if any):   |
| LANDSCAPE                                    |  |
| Tree Preservation Order (TPO)                | Distance: 927m - 86-Grantham (Harrowby Hall)   |
|  | No. of TPO's within Site Boundary (if any): 0  |
|  |  |
| Flood Zone 2                                 | Distance: 1489   |
|  | % Overlap with Site Boundary (if any):   |
| Flood Zone 3                                 | Distance: 1489   |
|  | % Overlap with Site Boundary (if any):   |
| LAND, SOIL, AND WATER RESOURCES              |  |
| Agricultural Land Classification – Grade I   | % Overlap with Site Boundary (if any): No Overlap with Grade 1 Agricultural Land             |
| Agricultural Land Classification – Grade II  | % Overlap with Site Boundary (if any): 91% - Overlap with Grade 2 Agricultural Land          |
| Agricultural Land Classification – Grade III | % Overlap with Site Boundary (if any): 9% - Overlap with Grade 3 Agricultural Land           |
| Mineral Safeguarding Area                    | % Overlap with Site Boundary (if any): Limestone Mineral Safeguarding Area (100%<br>Overlap) |
| Mineral Consultation Area                    | % Overlap with Site Boundary (if any):   |
| River  | Distance: 1460m  |
|  | % Overlap with Site Boundary (if any):   |
| Source Protection Zone                       | % Overlap with Site Boundary (if any): Direct overlap with Source Protection Zones 2/2c      |
|  | and/or 3   |
| COMMUNITY WELLBEING                          |  |
| Employment Site                              | Distance: 3569m - SKLP323  |
|  | % Overlap with Site Boundary (if any):   |
| Primary Service - Shop                       | Distance: 1761m  |
|  | No. of Shops within Site Boundary (if any): 0  |
| Primary Service – Primary School             | Distance: 1474m  |
|  | No. of Primary Schools within Site Boundary (if any): 0                                      |
| Primary Service – Secondary School/College   | Distance: 2280m  |
|  | No. of Secondary Schools/Colleges within Site Boundary (if any): 0                           |
| Primary Service – Surgery                    | Distance: 1755m  |
|  | No. of Surgeries within Site Boundary (if any): 0  |
| Town Centre                                  | Distance: 2968m - Grantham Town Centre   |
|  | % Overlap with Site Boundary (if any):   |
| Open Space                                   | Distance: 945m - Fifth Avenue (South)  |
|  | % Overlap with Site Boundary (if any):   |
| TRANSPORTATION                               |  |
| Bus Route                                    | Distance: 424m   |
| Bus Stop                                     | Distance: 1071m  |
|  | No. of Bus Stops within Site Boundary (if any): 0  |
| Train Station                                | Distance: 3425m  |
|  | No. of Train Stations within Site Boundary (if any): 0                                       |
| Public Right of Way (PROW)                   | Distance: 100m - No name associated  |

# <u>SKPR-89</u>

Site Name

Site to the south of Maltings Lane

3.5

Site Area (ha) Containa Orda ruou Doto @ Crow

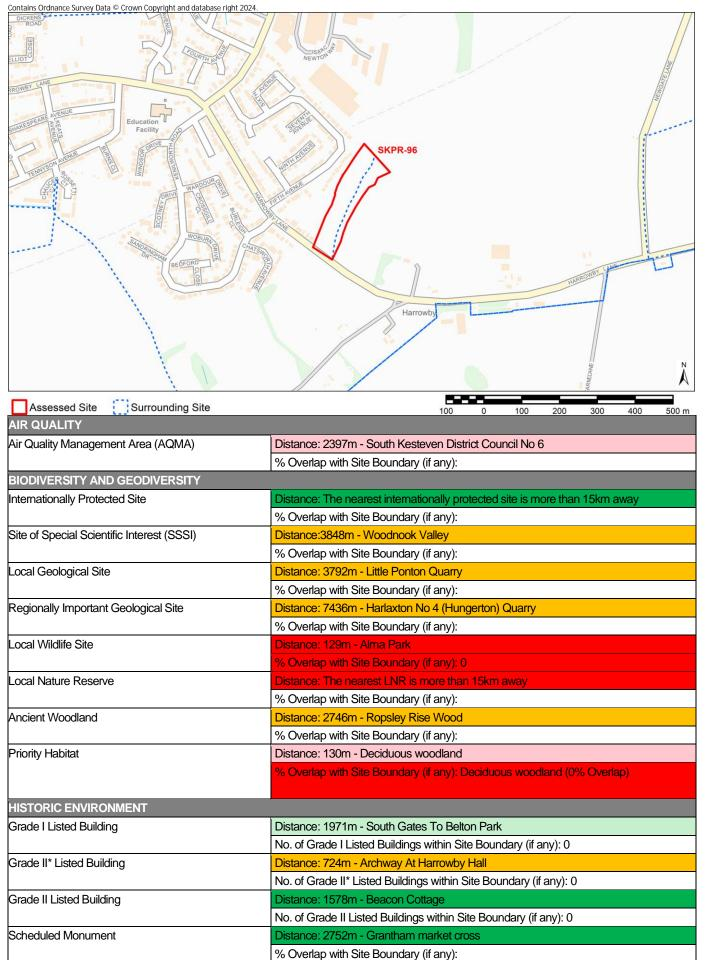
| Contains Ordnance Survey Data © Crown Copyright and database right 2024.   |  |
|--|--|
|  | SKPR-89  |
| HELMSLEY<br>HELMSLEY<br>HELMSLEY<br>HELMSLEY<br>HELMSLEY<br>HELMSLEY<br>HELMSLEY<br>HELMSLEY<br>HELMSLEY<br>HELMSLEY<br>HELMSLEY<br>HELMSLEY<br>HELMSLEY<br>HELMSLEY<br>HELMSLEY<br>HELMSLEY<br>HELMSLEY<br>HELMSLEY<br>HELMSLEY<br>HELMSLEY<br>HELMSLEY<br>HELMSLEY<br>HELMSLEY<br>HELMSLEY<br>HELMSLEY<br>HELMSLEY<br>HELMSLEY<br>HELMSLEY<br>HELMSLEY<br>HELMSLEY<br>HELMSLEY<br>HELMSLEY<br>HELMSLEY<br>HELMSLEY<br>HELMSLEY<br>HELMSLEY<br>HELMSLEY<br>HELMSLEY<br>HELMSLEY<br>HELMSLEY<br>HELMSLEY<br>HELMSLEY<br>HELMSLEY<br>HELMSLEY<br>HELMSLEY<br>HELMSLEY<br>HELMSLEY<br>HELMSLEY<br>HELMSLEY<br>HELMSLEY<br>HELMSLEY<br>HELMSLEY<br>HELMSLEY<br>HELMSLEY<br>HELMSLEY<br>HELMSLEY<br>HELMSLEY<br>HELMSLEY<br>HELMSLEY<br>HELMSLEY<br>HELMSLEY<br>HELMSLEY<br>HELMSLEY<br>HELMSLEY<br>HELMSLEY<br>HELMSLEY<br>HELMSLEY<br>HELMSLEY<br>HELMSLEY<br>HELMSLEY<br>HELMSLEY<br>HELMSLEY<br>HELMSLEY<br>HELMSLEY<br>HELMSLEY<br>HELMSLEY<br>HELMSLEY<br>HELMSLEY<br>HELMSLEY<br>HELMSLEY<br>HELMSLEY<br>HELMSLEY<br>HELMSLEY<br>HELMSLEY<br>HELMSLEY<br>HELMSLEY<br>HELMSLEY<br>HELMSLEY<br>HELMSLEY<br>HELMSLEY<br>HELMSLEY<br>HELMSLEY<br>HELMSLEY<br>HELMSLEY<br>HELMSLEY<br>HELMSLEY<br>HELMSLEY<br>HELMSLEY<br>HELMSLEY<br>HELMSLEY<br>HELMSLEY<br>HELMSLEY<br>HELMSLEY<br>HELMSLEY<br>HELMSLEY<br>HELMSLEY<br>HELMSLEY<br>HELMSLEY<br>HELMSLEY<br>HELMSLEY<br>HELMSLEY<br>HELMSLEY<br>HELMSLEY<br>HELMSLEY<br>HELMSLEY<br>HELMSLEY<br>HELMSLEY<br>HELMSLEY<br>HELMSLEY<br>HELMSLEY<br>HELMSLEY<br>HELMSLEY<br>HELMSLEY<br>HELMSLEY<br>HELMSLEY<br>HELMSLEY<br>HELMSLEY<br>HELMSLEY<br>HELMSLEY<br>HELMSLEY<br>HELMSLEY<br>HELMSLEY<br>HELMSLEY<br>HELMSLEY<br>HELMSLEY<br>HELMSLEY<br>HELMSLEY<br>HELMSLEY<br>HELMSLEY<br>HELMSLEY<br>HELMSLEY<br>HELMSLEY<br>HELMSLEY<br>HELMSLEY<br>HELMSLEY<br>HELMSLEY<br>HELMSLEY<br>HELMSLEY<br>HELMSLEY<br>HELMSLEY<br>HELMSLEY<br>HELMSLEY<br>HELMSLEY<br>HELMSLEY<br>HELMSLEY<br>HELMSLEY<br>HELMSLEY<br>HELMSLEY<br>HELMSLEY<br>HELMSLEY<br>HELMSLEY<br>HELMSLEY<br>HELMSLEY<br>HELMSLEY<br>HELMSLEY<br>HELMSLEY<br>HELMSLEY<br>HELMSLEY<br>HELMSLEY<br>HELMSLEY<br>HELMSLEY<br>HELMSLEY<br>HELMSLEY<br>HELMSLEY<br>HELMSLEY<br>HELMSLEY<br>HELMSLEY<br>HELMSLEY<br>HELMSLEY<br>HELMSLEY<br>HELMSLEY<br>HELMSLEY<br>HELMSLEY<br>HELMSLEY<br>HELMSLEY<br>HELMSLEY<br>HELMSLEY<br>HELMSLEY<br>HELMSLEY<br>HELMSLEY<br>HELMSLEY<br>HELMSLEY<br>HELMSLEY<br>HELMSLEY<br>HELMSLEY<br>HELMSLEY<br>HELMSLEY<br>HELMSLEY<br>HELMSLEY<br>HELMSLEY<br>HELMSLEY<br>HELMSLEY<br>HELMSLEY<br>HELMSLEY<br>HELMSL | AMARIES A<br>MONTOORS AND A CONTROL OF A CONTR |
| Assessed Site Surrounding Site   | 100 0 100 200 300 400 500 m  |
| AIR QUALITY  |  |
| Air Quality Management Area (AQMA)   | Distance: 1128m - South Kesteven District Council No 6   |
|  | % Overlap with Site Boundary (if any):   |
| BIODIVERSITY AND GEODIVERSITY  |  |
| Internationally Protected Site   | Distance: The nearest internationally protected site is more than 15km away  |
| Cite of Coopiel Coloratific Interpet (CCCI)  | % Overlap with Site Boundary (if any):   |
| Site of Special Scientific Interest (SSSI)   | Distance:4113m - Allington Meadows   |
| Least Casteriast Cite  | % Overlap with Site Boundary (if any):   |
| Local Geological Site  | Distance: 5216m - Little Ponton Quarry   |
|  | % Overlap with Site Boundary (if any):   |
| Regionally Important Geological Site   | Distance: 6220m - Harlaxton No 4 (Hungerton) Quarry  |
|  | 0/ Overlap with Site Boundary (if any):  |
| Local Wildlife Site  | % Overlap with Site Boundary (if any):   |
| Local Wildlife Site  | Distance: 1354m - Queen Elizabeth Park   |
|  | Distance: 1354m - Queen Elizabeth Park         % Overlap with Site Boundary (if any):  |
| Local Wildlife Site<br>Local Nature Reserve  | Distance: 1354m - Queen Elizabeth Park         % Overlap with Site Boundary (if any):         Distance: The nearest LNR is more than 15km away   |
| Local Nature Reserve   | Distance: 1354m - Queen Elizabeth Park         % Overlap with Site Boundary (if any):         Distance: The nearest LNR is more than 15km away         % Overlap with Site Boundary (if any):  |
| Local Nature Reserve   | Distance: 1354m - Queen Elizabeth Park         % Overlap with Site Boundary (if any):         Distance: The nearest LNR is more than 15km away         % Overlap with Site Boundary (if any):         Distance: 3733m - Harlaxton Clays Wood   |
| Local Nature Reserve<br>Ancient Woodland   | Distance: 1354m - Queen Elizabeth Park         % Overlap with Site Boundary (if any):         Distance: The nearest LNR is more than 15km away         % Overlap with Site Boundary (if any):         Distance: 3733m - Harlaxton Clays Wood         % Overlap with Site Boundary (if any):  |
|  | Distance: 1354m - Queen Elizabeth Park         % Overlap with Site Boundary (if any):         Distance: The nearest LNR is more than 15km away         % Overlap with Site Boundary (if any):         Distance: 3733m - Harlaxton Clays Wood   |
| Local Nature Reserve<br>Ancient Woodland<br>Priority Habitat   | Distance: 1354m - Queen Elizabeth Park         % Overlap with Site Boundary (if any):         Distance: The nearest LNR is more than 15km away         % Overlap with Site Boundary (if any):         Distance: 3733m - Harlaxton Clays Wood         % Overlap with Site Boundary (if any):         Distance: 404m - No main habitat but additional habitats present   |
| Local Nature Reserve<br>Ancient Woodland<br>Priority Habitat<br>HISTORIC ENVIRONMENT   | Distance: 1354m - Queen Elizabeth Park         % Overlap with Site Boundary (if any):         Distance: The nearest LNR is more than 15km away         % Overlap with Site Boundary (if any):         Distance: 3733m - Harlaxton Clays Wood         % Overlap with Site Boundary (if any):         Distance: 404m - No main habitat but additional habitats present         % Overlap with Site Boundary (if any):  |
| Local Nature Reserve<br>Ancient Woodland<br>Priority Habitat   | Distance: 1354m - Queen Elizabeth Park         % Overlap with Site Boundary (if any):         Distance: The nearest LNR is more than 15km away         % Overlap with Site Boundary (if any):         Distance: 3733m - Harlaxton Clays Wood         % Overlap with Site Boundary (if any):         Distance: 404m - No main habitat but additional habitats present         % Overlap with Site Boundary (if any):         Distance: 404m - No main habitat but additional habitats present         % Overlap with Site Boundary (if any):         Distance: 1188m - Church Of St Sebastian   |
| Local Nature Reserve Ancient Woodland Priority Habitat HISTORIC ENVIRONMENT Grade I Listed Building  | Distance: 1354m - Queen Elizabeth Park         % Overlap with Site Boundary (if any):         Distance: The nearest LNR is more than 15km away         % Overlap with Site Boundary (if any):         Distance: 3733m - Harlaxton Clays Wood         % Overlap with Site Boundary (if any):         Distance: 404m - No main habitat but additional habitats present         % Overlap with Site Boundary (if any):         Distance: 404m - No main habitat but additional habitats present         % Overlap with Site Boundary (if any):         Distance: 1188m - Church Of St Sebastian         No. of Grade I Listed Buildings within Site Boundary (if any): 0  |
| Local Nature Reserve<br>Ancient Woodland<br>Priority Habitat<br>HISTORIC ENVIRONMENT   | Distance: 1354m - Queen Elizabeth Park         % Overlap with Site Boundary (if any):         Distance: The nearest LNR is more than 15km away         % Overlap with Site Boundary (if any):         Distance: 3733m - Harlaxton Clays Wood         % Overlap with Site Boundary (if any):         Distance: 404m - No main habitat but additional habitats present         % Overlap with Site Boundary (if any):         Distance: 404m - No main habitat but additional habitats present         % Overlap with Site Boundary (if any):         Distance: 1188m - Church Of St Sebastian         No. of Grade I Listed Buildings within Site Boundary (if any): 0         Distance: 1469m - War Memorial In The Churchyard Of Church Of St Wulfram   |
| Local Nature Reserve Ancient Woodland Priority Habitat HISTORIC ENVIRONMENT Grade I Listed Building Grade II* Listed Building  | Distance: 1354m - Queen Elizabeth Park         % Overlap with Site Boundary (if any):         Distance: The nearest LNR is more than 15km away         % Overlap with Site Boundary (if any):         Distance: 3733m - Harlaxton Clays Wood         % Overlap with Site Boundary (if any):         Distance: 404m - No main habitat but additional habitats present         % Overlap with Site Boundary (if any):         Distance: 404m - No main habitat but additional habitats present         % Overlap with Site Boundary (if any):         Distance: 1188m - Church Of St Sebastian         No. of Grade I Listed Buildings within Site Boundary (if any): 0         Distance: 1469m - War Memorial In The Churchyard Of Church Of St Wulfram         No. of Grade II* Listed Buildings within Site Boundary (if any): 0  |
| Local Nature Reserve Ancient Woodland Priority Habitat HISTORIC ENVIRONMENT Grade I Listed Building  | Distance: 1354m - Queen Elizabeth Park         % Overlap with Site Boundary (if any):         Distance: The nearest LNR is more than 15km away         % Overlap with Site Boundary (if any):         Distance: 3733m - Harlaxton Clays Wood         % Overlap with Site Boundary (if any):         Distance: 404m - No main habitat but additional habitats present         % Overlap with Site Boundary (if any):         Distance: 404m - No main habitat but additional habitats present         % Overlap with Site Boundary (if any):         Distance: 1188m - Church Of St Sebastian         No. of Grade I Listed Buildings within Site Boundary (if any): 0         Distance: 1469m - War Memorial In The Churchyard Of Church Of St Wulfram         No. of Grade II* Listed Buildings within Site Boundary (if any): 0         Distance: 458m - Gonerby House   |
| Local Nature Reserve Ancient Woodland Priority Habitat HISTORIC ENVIRONMENT Grade I Listed Building Grade II* Listed Building  | Distance: 1354m - Queen Elizabeth Park         % Overlap with Site Boundary (if any):         Distance: The nearest LNR is more than 15km away         % Overlap with Site Boundary (if any):         Distance: 3733m - Harlaxton Clays Wood         % Overlap with Site Boundary (if any):         Distance: 404m - No main habitat but additional habitats present         % Overlap with Site Boundary (if any):         Distance: 404m - No main habitat but additional habitats present         % Overlap with Site Boundary (if any):         Distance: 1188m - Church Of St Sebastian         No. of Grade I Listed Buildings within Site Boundary (if any): 0         Distance: 1469m - War Memorial In The Churchyard Of Church Of St Wulfram         No. of Grade II* Listed Buildings within Site Boundary (if any): 0         Distance: 458m - Gonerby House         No. of Grade II Listed Buildings within Site Boundary (if any): 0   |
| Local Nature Reserve Ancient Woodland Priority Habitat HISTORIC ENVIRONMENT Grade I Listed Building Grade II* Listed Building Grade II Listed Building   | Distance: 1354m - Queen Elizabeth Park         % Overlap with Site Boundary (if any):         Distance: The nearest LNR is more than 15km away         % Overlap with Site Boundary (if any):         Distance: 3733m - Harlaxton Clays Wood         % Overlap with Site Boundary (if any):         Distance: 404m - No main habitat but additional habitats present         % Overlap with Site Boundary (if any):         Distance: 404m - No main habitat but additional habitats present         % Overlap with Site Boundary (if any):         Distance: 1188m - Church Of St Sebastian         No. of Grade I Listed Buildings within Site Boundary (if any): 0         Distance: 1469m - War Memorial In The Churchyard Of Church Of St Wulfram         No. of Grade II* Listed Buildings within Site Boundary (if any): 0         Distance: 458m - Gonerby House   |

| Conservation Area                            | Distance: 904m - Grantham Conservation Area  |
|--|--|
|  | % Overlap with Site Boundary (if any):   |
| Registered Park and Garden                   | Distance: 2351m - Belton House   |
|  | % Overlap with Site Boundary (if any):   |
| LANDSCAPE                                    |  |
| Tree Preservation Order (TPO)                | Distance: 349m - 121 - Grantham(Gonerby House)                                       |
|  | No. of TPO's within Site Boundary (if any): 0  |
|  |  |
| Flood Zone 2                                 | Distance: 1087   |
|  | % Overlap with Site Boundary (if any):   |
| Flood Zone 3                                 | Distance: 1123   |
|  | % Overlap with Site Boundary (if any):   |
| LAND, SOIL, AND WATER RESOURCES              |  |
| Agricultural Land Classification – Grade I   | % Overlap with Site Boundary (if any): No Overlap with Grade 1 Agricultural Land     |
| Agricultural Land Classification – Grade II  | % Overlap with Site Boundary (if any): No Overlap with Grade 2 Agricultural Land     |
| Agricultural Land Classification – Grade III | % Overlap with Site Boundary (if any): 100% - Overlap with Grade 3 Agricultural Land |
| Mineral Safeguarding Area                    | % Overlap with Site Boundary (if any):   |
| Mineral Consultation Area                    | % Overlap with Site Boundary (if any):   |
|  |  |
| River  | Distance: 1118m  |
|  | % Overlap with Site Boundary (if any):   |
| Source Protection Zone                       | % Overlap with Site Boundary (if any): No overlap with Source Protection Zones       |
| COMMUNITY WELLBEING                          |  |
| Employment Site                              | Distance: 3456m - SKLP323  |
|  | % Overlap with Site Boundary (if any):   |
| Primary Service - Shop                       | Distance: 340m   |
|  | No. of Shops within Site Boundary (if any): 0  |
| Primary Service – Primary School             | Distance: 363m   |
|  | No. of Primary Schools within Site Boundary (if any): 0                              |
| Primary Service – Secondary School/College   | Distance: 1100m  |
|  | No. of Secondary Schools/Colleges within Site Boundary (if any): 0                   |
| Primary Service – Surgery                    | Distance: 1154m  |
|  | No. of Surgeries within Site Boundary (if any): 0                                    |
| Town Centre                                  | Distance: 1191m - Grantham Town Centre   |
|  | % Overlap with Site Boundary (if any):   |
| Open Space                                   | Distance: 0m - California Gardens  |
|  | % Overlap with Site Boundary (if any): 87  |
| TRANSPORTATION                               |  |
| Bus Route                                    | Distance: 280m   |
| Bus Stop                                     | Distance: 319m   |
|  | No. of Bus Stops within Site Boundary (if any): 0                                    |
| Train Station                                | Distance: 2133m  |
|  | No. of Train Stations within Site Boundary (if any): 0                               |
| Public Right of Way (PROW)                   | Distance: 1037m - Great Gonerby  |

### SKPR-96

Site Area (ha)

2.25



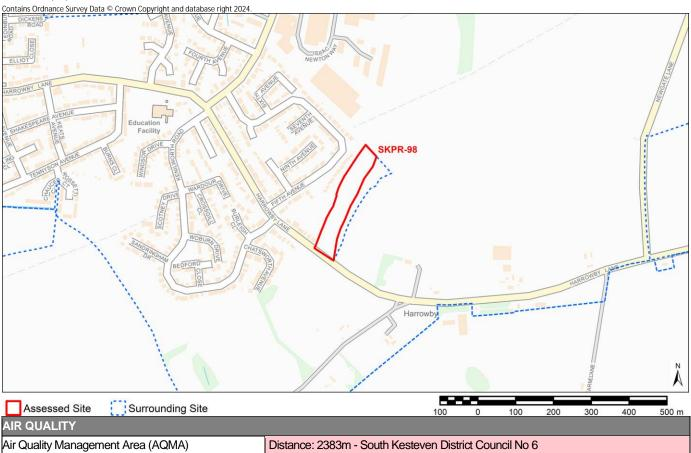
| Conservation Area                            | Distance: 1814m - St Annes Conservation Area   |
|--|--|
|  | % Overlap with Site Boundary (if any):   |
| Registered Park and Garden                   | Distance: 1084m - Belton House   |
|  | % Overlap with Site Boundary (if any):   |
| LANDSCAPE                                    |  |
| Tree Preservation Order (TPO)                | Distance: 402m - 86-Grantham (Harrowby Hall)   |
|  | No. of TPO's within Site Boundary (if any): 0  |
|  |  |
| Flood Zone 2                                 | Distance: 572  |
|  | % Overlap with Site Boundary (if any):   |
| Flood Zone 3                                 | Distance: 572  |
|  | % Overlap with Site Boundary (if any):   |
| LAND, SOIL, AND WATER RESOURCES              |  |
| Agricultural Land Classification – Grade I   | % Overlap with Site Boundary (if any): No Overlap with Grade 1 Agricultural Land     |
| Agricultural Land Classification – Grade II  | % Overlap with Site Boundary (if any): No Overlap with Grade 2 Agricultural Land     |
| Agricultural Land Classification – Grade III | % Overlap with Site Boundary (if any): 100% - Overlap with Grade 3 Agricultural Land |
| Mineral Safeguarding Area                    | % Overlap with Site Boundary (if any): Limestone Mineral Safeguarding Area (100%     |
|  | Overlap)   |
| Mineral Consultation Area                    | % Overlap with Site Boundary (if any):   |
|  |  |
| River  | Distance: 543m   |
|  | % Overlap with Site Boundary (if any):   |
| Source Protection Zone                       | % Overlap with Site Boundary (if any): No overlap with Source Protection Zones       |
| COMMUNITY WELLBEING                          |  |
| Employment Site                              | Distance: 3412m - SKLP323  |
|  | % Overlap with Site Boundary (if any):   |
| Primary Service - Shop                       | Distance: 852m   |
|  | No. of Shops within Site Boundary (if any): 0  |
| Primary Service – Primary School             | Distance: 551m   |
|  | No. of Primary Schools within Site Boundary (if any): 0                              |
| Primary Service – Secondary School/College   | Distance: 1494m  |
|  | No. of Secondary Schools/Colleges within Site Boundary (if any): 0                   |
| Primary Service – Surgery                    | Distance: 840m   |
|  | No. of Surgeries within Site Boundary (if any): 0                                    |
| Town Centre                                  | Distance: 2380m - Grantham Town Centre   |
|  | % Overlap with Site Boundary (if any):   |
| Open Space                                   | Distance: 36m - Fifth Avenue (South)   |
|  | % Overlap with Site Boundary (if any): 0   |
| TRANSPORTATION                               |  |
| Bus Route                                    | Distance: 99m  |
| Bus Stop                                     | Distance: 154m   |
|  | No. of Bus Stops within Site Boundary (if any): 0                                    |
| Train Station                                | Distance: 2915m  |
|  | No. of Train Stations within Site Boundary (if any): 0                               |
| Public Right of Way (PROW)                   | Distance: 626m - RUPP Hall's Hill to back of School                                  |

## <u>SKPR-98</u>

Site Name Land to the North of Harrowby Lane (Smaller)

Site Area (ha)

1.65



| All Quality Management Alea (AQMA)         | Distance. 200011- Outimesteven Distinct Council No 0                        |
|--|---|
|  | % Overlap with Site Boundary (if any):                                      |
| BIODIVERSITY AND GEODIVERSITY              |   |
| Internationally Protected Site             | Distance: The nearest internationally protected site is more than 15km away |
|  | % Overlap with Site Boundary (if any):                                      |
| Site of Special Scientific Interest (SSSI) | Distance:3843m - Woodnook Valley  |
|  | % Overlap with Site Boundary (if any):                                      |
| Local Geological Site                      | Distance: 3785m - Little Ponton Quarry                                      |
|  | % Overlap with Site Boundary (if any):                                      |
| Regionally Important Geological Site       | Distance: 7423m - Harlaxton No 4 (Hungerton) Quarry                         |
|  | % Overlap with Site Boundary (if any):                                      |
| Local Wildlife Site                        | Distance: 143m - Alma Park  |
|  | % Overlap with Site Boundary (if any): 0                                    |
| Local Nature Reserve                       | Distance: The nearest LNR is more than 15km away                            |
|  | % Overlap with Site Boundary (if any):                                      |
| Ancient Woodland                           | Distance: 2756m - Ropsley Rise Wood   |
|  | % Overlap with Site Boundary (if any):                                      |
| Priority Habitat                           | Distance: 143m - Deciduous woodland   |
|  | % Overlap with Site Boundary (if any): Deciduous woodland (0% Overlap)      |
| HISTORIC ENVIRONMENT                       |   |
| Grade I Listed Building                    | Distance: 1964m - South Gates To Belton Park                                |
|  | No. of Grade I Listed Buildings within Site Boundary (if any): 0            |
| Grade II* Listed Building                  | Distance: 713m - Archway At Harrowby Hall                                   |
|  | No. of Grade II* Listed Buildings within Site Boundary (if any): 0          |
| Grade II Listed Building                   | Distance: 1564m - Beacon Cottage  |
|  | No. of Grade II Listed Buildings within Site Boundary (if any): 0           |
| Scheduled Monument                         | Distance: 2737m - Grantham market cross                                     |
|  | % Overlap with Site Boundary (if any):                                      |

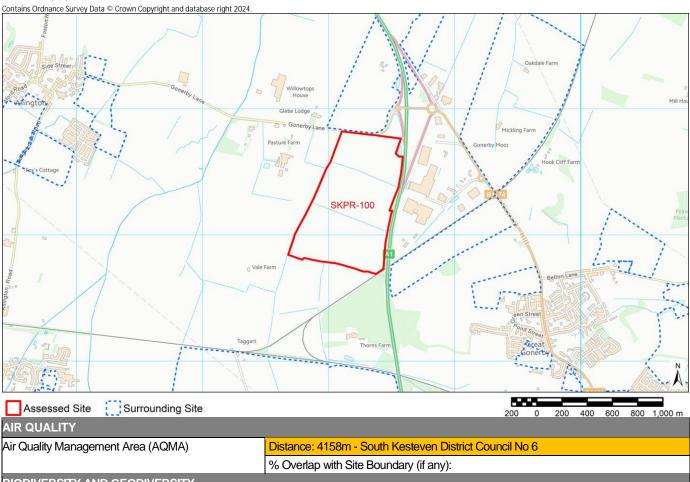
| Conservation Area                            | Distance: 1800m - St Annes Conservation Area   |
|--|--|
|  | % Overlap with Site Boundary (if any):   |
| Registered Park and Garden                   | Distance: 1086m - Belton House   |
|  | % Overlap with Site Boundary (if any):   |
| LANDSCAPE                                    |  |
| Tree Preservation Order (TPO)                | Distance: 389m - 86-Grantham (Harrowby Hall)   |
|  | No. of TPO's within Site Boundary (if any): 0  |
|  |  |
| Flood Zone 2                                 | Distance: 567  |
|  | % Overlap with Site Boundary (if any):   |
| Flood Zone 3                                 | Distance: 567  |
|  | % Overlap with Site Boundary (if any):   |
| LAND, SOIL, AND WATER RESOURCES              |  |
| Agricultural Land Classification – Grade I   | % Overlap with Site Boundary (if any): No Overlap with Grade 1 Agricultural Land             |
| Agricultural Land Classification – Grade II  | % Overlap with Site Boundary (if any): No Overlap with Grade 2 Agricultural Land             |
| Agricultural Land Classification – Grade III | % Overlap with Site Boundary (if any): 100% - Overlap with Grade 3 Agricultural Land         |
| Mineral Safeguarding Area                    | % Overlap with Site Boundary (if any): Limestone Mineral Safeguarding Area (100%<br>Overlap) |
| Mineral Consultation Area                    | % Overlap with Site Boundary (if any):   |
|  |  |
| River  | Distance: 538m   |
|  | % Overlap with Site Boundary (if any):   |
| Source Protection Zone                       | % Overlap with Site Boundary (if any): No overlap with Source Protection Zones               |
| COMMUNITY WELLBEING                          |  |
| Employment Site                              | Distance: 3399m - SKLP323  |
|  | % Overlap with Site Boundary (if any):   |
| Primary Service - Shop                       | Distance: 840m   |
|  | No. of Shops within Site Boundary (if any): 0  |
| Primary Service – Primary School             | Distance: 540m   |
|  | No. of Primary Schools within Site Boundary (if any): 0                                      |
| Primary Service – Secondary School/College   | Distance: 1480m  |
|  | No. of Secondary Schools/Colleges within Site Boundary (if any): 0                           |
| Primary Service – Surgery                    | Distance: 829m   |
|  | No. of Surgeries within Site Boundary (if any): 0  |
| Town Centre                                  | Distance: 2365m - Grantham Town Centre   |
|  | % Overlap with Site Boundary (if any):   |
| Open Space                                   | Distance: 24m - Fifth Avenue (South)   |
|  | % Overlap with Site Boundary (if any): 0   |
| TRANSPORTATION                               |  |
| Bus Route                                    | Distance: 85m  |
| Bus Stop                                     | Distance: 141m   |
|  | No. of Bus Stops within Site Boundary (if any): 0  |
| Train Station                                | Distance: 2900m  |
|  | No. of Train Stations within Site Boundary (if any): 0                                       |
| Public Right of Way (PROW)                   | Distance: 611m - RUPP Hall's Hill to back of School  |

## **SKPR-100**

Site Name

Site Area (ha)

Land South of Gonerby Lane, West of the A1, Gonerby Moor 63.7



| BIODIVERSITY AND GEODIVERSITY              |   |
|--|---|
| Internationally Protected Site             | Distance: The nearest internationally protected site is more than 15km away |
|  | % Overlap with Site Boundary (if any):                                      |
| Site of Special Scientific Interest (SSSI) | Distance:1168m - Allington Meadows  |
|  | % Overlap with Site Boundary (if any):                                      |
| Local Geological Site                      | Distance: 8211m - Little Ponton Quarry                                      |
|  | % Overlap with Site Boundary (if any):                                      |
| Regionally Important Geological Site       | Distance: 8323m - Harlaxton No 4 (Hungerton) Quarry                         |
|  | % Overlap with Site Boundary (if any):                                      |
| Local Wildlife Site                        | Distance: 2598m - Barrowby Grassland  |
|  | % Overlap with Site Boundary (if any):                                      |
| Local Nature Reserve                       | Distance: The nearest LNR is more than 15km away                            |
|  | % Overlap with Site Boundary (if any):                                      |
| Ancient Woodland                           | Distance: 4356m - Harlaxton Clays Wood                                      |
|  | % Overlap with Site Boundary (if any):                                      |
| Priority Habitat                           | Distance: 774m - Deciduous woodland   |
|  | % Overlap with Site Boundary (if any):                                      |
| HISTORIC ENVIRONMENT                       |   |
| Grade I Listed Building                    | Distance: 1949m - Church Of St Sebastian                                    |
|  | No. of Grade I Listed Buildings within Site Boundary (if any): 0            |
| Grade II* Listed Building                  | Distance: 2700m - Sedgebrook Manor House                                    |
|  | No. of Grade II* Listed Buildings within Site Boundary (if any): 0          |
| Grade II Listed Building                   | Distance: 1536m - Sutton House  |
|  | No. of Grade II Listed Buildings within Site Boundary (if any): 0           |
| Scheduled Monument                         | Distance: 2691m - Allington village cross                                   |
|  | % Overlap with Site Boundary (if any):                                      |

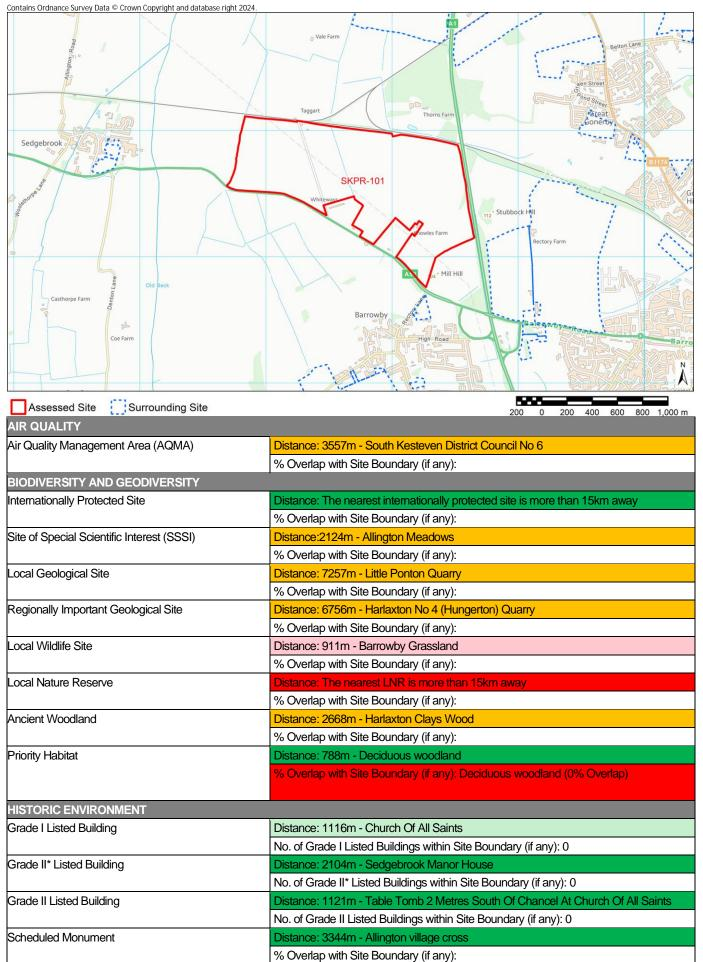
| Conservation Area                            | Distance: 1500m - Great Gonerby Conservation Area                                    |
|--|--|
|  | % Overlap with Site Boundary (if any):   |
| Registered Park and Garden                   | Distance: 4187m - Belton House   |
|  | % Overlap with Site Boundary (if any):   |
| LANDSCAPE                                    |  |
| Tree Preservation Order (TPO)                | Distance: 1605m - 231- Great Gonerby Green Street                                    |
|  | No. of TPO's within Site Boundary (if any): 0  |
|  |  |
| Flood Zone 2                                 | Distance: 760  |
|  | % Overlap with Site Boundary (if any):   |
| Flood Zone 3                                 | Distance: 760  |
|  | % Overlap with Site Boundary (if any):   |
| LAND, SOIL, AND WATER RESOURCES              |  |
| Agricultural Land Classification – Grade I   | % Overlap with Site Boundary (if any): No Overlap with Grade 1 Agricultural Land     |
| Agricultural Land Classification – Grade II  | % Overlap with Site Boundary (if any): No Overlap with Grade 2 Agricultural Land     |
| Agricultural Land Classification – Grade III | % Overlap with Site Boundary (if any): 100% - Overlap with Grade 3 Agricultural Land |
| Mineral Safeguarding Area                    | % Overlap with Site Boundary (if any):   |
| Mineral Consultation Area                    | % Overlap with Site Boundary (if any):   |
|  |  |
| River  | Distance: 1144m  |
|  | % Overlap with Site Boundary (if any):   |
| Source Protection Zone                       | % Overlap with Site Boundary (if any): No overlap with Source Protection Zones       |
| COMMUNITY WELLBEING                          |  |
| Employment Site                              | Distance: 5994m - Roseland   |
|  | % Overlap with Site Boundary (if any):   |
| Primary Service - Shop                       | Distance: 1847m  |
|  | No. of Shops within Site Boundary (if any): 0  |
| Primary Service – Primary School             | Distance: 1922m  |
|  | No. of Primary Schools within Site Boundary (if any): 0                              |
| Primary Service – Secondary School/College   | Distance: 3838m  |
|  | No. of Secondary Schools/Colleges within Site Boundary (if any): 0                   |
| Primary Service – Surgery                    | Distance: 4019m  |
|  | No. of Surgeries within Site Boundary (if any): 0                                    |
| Town Centre                                  | Distance: 4221m - Grantham Town Centre   |
|  | % Overlap with Site Boundary (if any):   |
| Open Space                                   | Distance: 1621m - Belton Lane  |
|  | % Overlap with Site Boundary (if any):   |
| TRANSPORTATION                               |  |
| Bus Route                                    | Distance: 558m   |
| Bus Stop                                     | Distance: 995m   |
|  | No. of Bus Stops within Site Boundary (if any): 0                                    |
| Train Station                                | Distance: 5134m  |
|  |  |
|  | No. of Train Stations within Site Boundary (if any): 0                               |

### SKPR-101

| Site Name | Land North of A52, West of the A1, Grantham |
|-----------|---|
|           |   |

Site Area (ha)

133



| Conservation Area                            | Distance: 1046m - Barrowby Conservation Area   |
|--|--|
|  | % Overlap with Site Boundary (if any):   |
| Registered Park and Garden                   | Distance: 4251m - Harlaxton Manor  |
|  | % Overlap with Site Boundary (if any):   |
| LANDSCAPE                                    |  |
| Tree Preservation Order (TPO)                | Distance: 1102m - 416-Barrowby (Land at All Saints Church)                           |
|  | No. of TPO's within Site Boundary (if any): 0  |
|  |  |
| Flood Zone 2                                 | Distance: 1522   |
|  | % Overlap with Site Boundary (if any):   |
| Flood Zone 3                                 | Distance: 1522   |
|  | % Overlap with Site Boundary (if any):   |
| LAND, SOIL, AND WATER RESOURCES              |  |
| Agricultural Land Classification – Grade I   | % Overlap with Site Boundary (if any): No Overlap with Grade 1 Agricultural Land     |
| Agricultural Land Classification – Grade II  | % Overlap with Site Boundary (if any): No Overlap with Grade 2 Agricultural Land     |
| Agricultural Land Classification – Grade III | % Overlap with Site Boundary (if any): 100% - Overlap with Grade 3 Agricultural Land |
| Mineral Safeguarding Area                    | % Overlap with Site Boundary (if any):   |
| Mineral Consultation Area                    | % Overlap with Site Boundary (if any):   |
|  |  |
| River  | Distance: 1820m  |
|  | % Overlap with Site Boundary (if any):   |
| Source Protection Zone                       | % Overlap with Site Boundary (if any): No overlap with Source Protection Zones       |
| COMMUNITY WELLBEING                          |  |
| Employment Site                              | Distance: 5028m - SKLP323  |
|  | % Overlap with Site Boundary (if any):   |
| Primary Service - Shop                       | Distance: 1399m  |
|  | No. of Shops within Site Boundary (if any): 0  |
| Primary Service – Primary School             | Distance: 1114m  |
|  | No. of Primary Schools within Site Boundary (if any): 0                              |
| Primary Service – Secondary School/College   | Distance: 3258m  |
|  | No. of Secondary Schools/Colleges within Site Boundary (if any): 0                   |
| Primary Service – Surgery                    | Distance: 3565m  |
|  | No. of Surgeries within Site Boundary (if any): 0                                    |
| Town Centre                                  | Distance: 3599m - Grantham Town Centre   |
|  | % Overlap with Site Boundary (if any):   |
| Open Space                                   | Distance: 971m - Cemetery  |
|  | % Overlap with Site Boundary (if any):   |
| TRANSPORTATION                               |  |
| Bus Route                                    | Distance: 417m   |
| Bus Stop                                     | Distance: 1288m  |
|  | No. of Bus Stops within Site Boundary (if any): 0                                    |
| Train Station                                | Distance: 4320m  |
|  | No. of Train Stations within Site Boundary (if any): 0                               |
| Public Right of Way (PROW)                   | Distance: 341m - Thoms Lane North of Barrowby  |

# <u>SKPR-104</u>

Site NameLand north of Gorse Lane GranthamSite Area (ha)30.37

| Assessed Site                              | 200 0 200 400 600 800 1,000 m  |
|--|--|
|  | 200 0 200 400 800 1,000 m  |
| Air Quality Management Area (AQMA)         | Distance: 1159m - South Kesteven District Council No 6   |
|  | % Overlap with Site Boundary (if any):   |
| BIODIVERSITY AND GEODIVERSITY              |  |
| Internationally Protected Site             | Distance: The nearest internationally protected site is more than 15km away  |
|  | % Overlap with Site Boundary (if any):   |
| Site of Special Scientific Interest (SSSI) | Distance:2683m - Woodnook Valley   |
|  | % Overlap with Site Boundary (if any):   |
| Local Geological Site                      | Distance: 2246m - Little Ponton Quarry   |
|  | % Overlap with Site Boundary (if any):   |
| Regionally Important Geological Site       | Distance: 3756m - Harlaxton No 4 (Hungerton) Quarry  |
|  | % Overlap with Site Boundary (if any):   |
| Local Wildlife Site                        | Distance: 917m - Aveling Barford's Industrial Site   |
|  | % Overlap with Site Boundary (if any):   |
| Local Nature Reserve                       | Distance: The nearest LNR is more than 15km away   |
|  | % Overlap with Site Boundary (if any):   |
| Ancient Woodland                           | Distance: 1451m - Harlaxton Wood   |
|  | % Overlap with Site Boundary (if any):   |
| Priority Habitat                           | Distance: 256m - Deciduous woodland  |
|  | % Overlap with Site Boundary (if any): No main habitat but additional habitats present (0% Overlap), Deciduous woodland (0% Overlap) |
| HISTORIC ENVIRONMENT                       |  |
| Grade I Listed Building                    | Distance: 2023m - Angel And Royal Hotel  |
|  | No. of Grade I Listed Buildings within Site Boundary (if any): 0   |
| Grade II* Listed Building                  | Distance: 1922m - George Hotel   |
|  | No. of Grade II* Listed Buildings within Site Boundary (if any): 0   |
| Grade II Listed Building                   | Distance: 687m - Malthouse   |
|  | No. of Grade II Listed Buildings within Site Boundary (if any): 0  |
| Scheduled Monument                         | Distance: 1648m - Bowl barrow 450m north west of St Guthlac's Church   |
|  | % Overlap with Site Boundary (if any):   |

| Conservation Area                            | Distance: 1523m - St Annes Conservation Area   |
|--|--|
|  | % Overlap with Site Boundary (if any):   |
| Registered Park and Garden                   | Distance: 1451m - Harlaxton Manor  |
|  | % Overlap with Site Boundary (if any):   |
| LANDSCAPE                                    |  |
| Tree Preservation Order (TPO)                | Distance: 246m - 148-Grantham (Spittlegate Farm)   |
|  | No. of TPO's within Site Boundary (if any): 0  |
|  |  |
| Flood Zone 2                                 | Distance: 845  |
|  | % Overlap with Site Boundary (if any):   |
| Flood Zone 3                                 | Distance: 849  |
|  | % Overlap with Site Boundary (if any):   |
| LAND, SOIL, AND WATER RESOURCES              |  |
| Agricultural Land Classification – Grade I   | % Overlap with Site Boundary (if any): No Overlap with Grade 1 Agricultural Land                 |
| Agricultural Land Classification – Grade II  | % Overlap with Site Boundary (if any): No Overlap with Grade 2 Agricultural Land                 |
| Agricultural Land Classification – Grade III | % Overlap with Site Boundary (if any): 93% - Overlap with Grade 3 Agricultural Land              |
| Mineral Safeguarding Area                    | % Overlap with Site Boundary (if any): Limestone Mineral Safeguarding Area (100%<br>Overlap)     |
| Mineral Consultation Area                    | % Overlap with Site Boundary (if any):   |
| River  | Distance: 896m   |
|  | % Overlap with Site Boundary (if any):   |
| Source Protection Zone                       | % Overlap with Site Boundary (if any): Direct overlap with Source Protection Zones 2/2c and/or 3 |
| COMMUNITY WELLBEING                          |  |
| Employment Site                              | Distance: 240m - SKLP323   |
|  | % Overlap with Site Boundary (if any):   |
| Primary Service - Shop                       | Distance: 849m   |
|  | No. of Shops within Site Boundary (if any): 0  |
| Primary Service – Primary School             | Distance: 1240m  |
|  | No. of Primary Schools within Site Boundary (if any): 0  |
| Primary Service – Secondary School/College   | Distance: 847m   |
|  | No. of Secondary Schools/Colleges within Site Boundary (if any): 0                               |
| Primary Service – Surgery                    | Distance: 1397m  |
|  | No. of Surgeries within Site Boundary (if any): 0  |
| Town Centre                                  | Distance: 1512m - Grantham Town Centre   |
|  | % Overlap with Site Boundary (if any):   |
| Open Space                                   | Distance: 356m - Grantham Prep School  |
|  | % Overlap with Site Boundary (if any): 1   |
| TRANSPORTATION                               |  |
| Bus Route                                    | Distance: 747m   |
| Bus Stop                                     | Distance: 764m   |
|  | No. of Bus Stops within Site Boundary (if any): 0  |
| Train Station                                | Distance: 1258m  |
|  | No. of Train Stations within Site Boundary (if any): 0   |
| Public Right of Way (PROW)                   | Distance: 184m - Fp from Walton Gardens to Gorse Lane  |

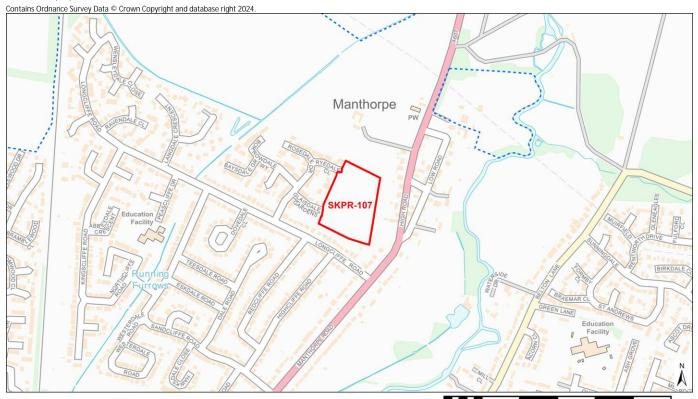
# <u>SKPR-107</u>

Site Name

Land off Glaisdale Gardens, Manthorpe

Site Area (ha)

(ha) 2.3



| Assessed Site                              | 100 0 100 200 300 400 500 m   |
|--|---|
| AIR QUALITY                                |   |
| Air Quality Management Area (AQMA)         | Distance: 1156m - South Kesteven District Council No 6                      |
|  | % Overlap with Site Boundary (if any):                                      |
| BIODIVERSITY AND GEODIVERSITY              |   |
| Internationally Protected Site             | Distance: The nearest internationally protected site is more than 15km away |
|  | % Overlap with Site Boundary (if any):                                      |
| Site of Special Scientific Interest (SSSI) | Distance:5154m - Allington Meadows  |
|  | % Overlap with Site Boundary (if any):                                      |
| Local Geological Site                      | Distance: 5137m - Little Ponton Quarry                                      |
|  | % Overlap with Site Boundary (if any):                                      |
| Regionally Important Geological Site       | Distance: 7301m - Harlaxton No 4 (Hungerton) Quarry                         |
|  | % Overlap with Site Boundary (if any):                                      |
| Local Wildlife Site                        | Distance: 295m - Queen Elizabeth Park                                       |
|  | % Overlap with Site Boundary (if any):                                      |
| Local Nature Reserve                       | Distance: The nearest LNR is more than 15km away                            |
|  | % Overlap with Site Boundary (if any):                                      |
| Ancient Woodland                           | Distance: 4314m - Minnetts Wood   |
|  | % Overlap with Site Boundary (if any):                                      |
| Priority Habitat                           | Distance: 229m - No main habitat but additional habitats present            |
|  | % Overlap with Site Boundary (if any):                                      |
| HISTORIC ENVIRONMENT                       |   |
| Grade I Listed Building                    | Distance: 758m - South Gates To Belton Park                                 |
|  | No. of Grade I Listed Buildings within Site Boundary (if any): 0            |
| Grade II* Listed Building                  | Distance: 716m - The Mill   |
|  | No. of Grade II* Listed Buildings within Site Boundary (if any): 0          |
| Grade II Listed Building                   | Distance: 117m - 5 And 6, High Road   |
|  | No. of Grade II Listed Buildings within Site Boundary (if any): 0           |
| Scheduled Monument                         | Distance: 1796m - Grantham market cross                                     |
|  | % Overlap with Site Boundary (if any):                                      |

| Conservation Area                            | Distance: 63m - Manthorpe Conservation Area  |
|--|--|
|  | % Overlap with Site Boundary (if any): 0   |
| Registered Park and Garden                   | Distance: 646m - Belton House  |
|  | % Overlap with Site Boundary (if any):   |
| LANDSCAPE                                    |  |
| Tree Preservation Order (TPO)                | Distance: 136m - 142- Grantham Manthorpe Road  |
|  | No. of TPO's within Site Boundary (if any): 0  |
|  |  |
| Flood Zone 2                                 | Distance: 190  |
|  | % Overlap with Site Boundary (if any):   |
| Flood Zone 3                                 | Distance: 202  |
|  | % Overlap with Site Boundary (if any):   |
| LAND, SOIL, AND WATER RESOURCES              |  |
| Agricultural Land Classification – Grade I   | % Overlap with Site Boundary (if any): No Overlap with Grade 1 Agricultural Land     |
| Agricultural Land Classification – Grade II  | % Overlap with Site Boundary (if any): No Overlap with Grade 2 Agricultural Land     |
| Agricultural Land Classification – Grade III | % Overlap with Site Boundary (if any): 100% - Overlap with Grade 3 Agricultural Land |
| Mineral Safeguarding Area                    | % Overlap with Site Boundary (if any):   |
| Mineral Consultation Area                    | % Overlap with Site Boundary (if any):   |
|  |  |
| River  | Distance: 276m   |
|  | % Overlap with Site Boundary (if any):   |
| Source Protection Zone                       | % Overlap with Site Boundary (if any): No overlap with Source Protection Zones       |
| COMMUNITY WELLBEING                          |  |
| Employment Site                              | Distance: 3758m - SKLP323  |
|  | % Overlap with Site Boundary (if any):   |
| Primary Service - Shop                       | Distance: 544m   |
|  | No. of Shops within Site Boundary (if any): 0  |
| Primary Service – Primary School             | Distance: 528m   |
|  | No. of Primary Schools within Site Boundary (if any): 0                              |
| Primary Service – Secondary School/College   | Distance: 753m   |
|  | No. of Secondary Schools/Colleges within Site Boundary (if any): 0                   |
| Primary Service – Surgery                    | Distance: 948m   |
|  | No. of Surgeries within Site Boundary (if any): 0                                    |
| Town Centre                                  | Distance: 1540m - Grantham Town Centre   |
|  | % Overlap with Site Boundary (if any):   |
| Open Space                                   | Distance: 0m - Glaisdale/Ryedale Close   |
|  | % Overlap with Site Boundary (if any): 94  |
| TRANSPORTATION                               |  |
|  |  |
| Bus Route                                    | Distance: 125m   |
| Bus Route<br>Bus Stop                        | Distance: 125m<br>Distance: 158m   |
|  |  |
|  | Distance: 158m   |
| Bus Stop                                     | Distance: 158m<br>No. of Bus Stops within Site Boundary (if any): 0                  |

### SKPR-115

Site Name Site Area (ha) Land to the south of Barrowby Road/The Heathers Care Home, Grantham 1.44

| Contains Ordnance Survey Data © Crown Copyright and database right 2024. | ACT<br>SKPR-15 M dical Care<br>MAIN HESTER WY<br>Medical Care  |
|--|--|
| Assessed Site  |  |
| AIR QUALITY  | 100 0 100 200 300 400 500 m  |
| Air Quality Management Area (AQMA)                                       | Distance: 1921m - South Kesteven District Council No 6   |
|  | % Overlap with Site Boundary (if any):   |
| BIODIVERSITY AND GEODIVERSITY  |  |
| Internationally Protected Site   | Distance: The nearest internationally protected site is more than 15km away  |
|  | % Overlap with Site Boundary (if any):   |
| Site of Special Scientific Interest (SSSI)                               | Distance:3799m - Allington Meadows   |
|  | % Overlap with Site Boundary (if any):   |
| Local Geological Site  | Distance: 5457m - Little Ponton Quarry   |
|  | % Overlap with Site Boundary (if any):   |
| Regionally Important Geological Site                                     | Distance: 5472m - Harlaxton No 4 (Hungerton) Quarry  |
|  |  |
|  | % Overlap with Site Boundary (if any):   |
| Local Wildlife Site  | Distance: 1439m - Barrowby Grassland   |
|  | Distance: 1439m - Barrowby Grassland         % Overlap with Site Boundary (if any):  |
| Local Wildlife Site<br>Local Nature Reserve                              | Distance: 1439m - Barrowby Grassland         % Overlap with Site Boundary (if any):         Distance: The nearest LNR is more than 15km away   |
| Local Nature Reserve   | Distance: 1439m - Barrowby Grassland         % Overlap with Site Boundary (if any):         Distance: The nearest LNR is more than 15km away         % Overlap with Site Boundary (if any):  |
|  | Distance: 1439m - Barrowby Grassland         % Overlap with Site Boundary (if any):         Distance: The nearest LNR is more than 15km away         % Overlap with Site Boundary (if any):         Distance: 2449m - Harlaxton Clays Wood   |
| Local Nature Reserve<br>Ancient Woodland                                 | Distance: 1439m - Barrowby Grassland         % Overlap with Site Boundary (if any):         Distance: The nearest LNR is more than 15km away         % Overlap with Site Boundary (if any):         Distance: 2449m - Harlaxton Clays Wood         % Overlap with Site Boundary (if any):  |
| Local Nature Reserve   | Distance: 1439m - Barrowby Grassland         % Overlap with Site Boundary (if any):         Distance: The nearest LNR is more than 15km away         % Overlap with Site Boundary (if any):         Distance: 2449m - Harlaxton Clays Wood         % Overlap with Site Boundary (if any):         Distance: 2449m - Harlaxton Clays Wood         % Overlap with Site Boundary (if any):         Distance: 10m - Deciduous woodland |
| Local Nature Reserve<br>Ancient Woodland                                 | Distance: 1439m - Barrowby Grassland         % Overlap with Site Boundary (if any):         Distance: The nearest LNR is more than 15km away         % Overlap with Site Boundary (if any):         Distance: 2449m - Harlaxton Clays Wood         % Overlap with Site Boundary (if any):  |

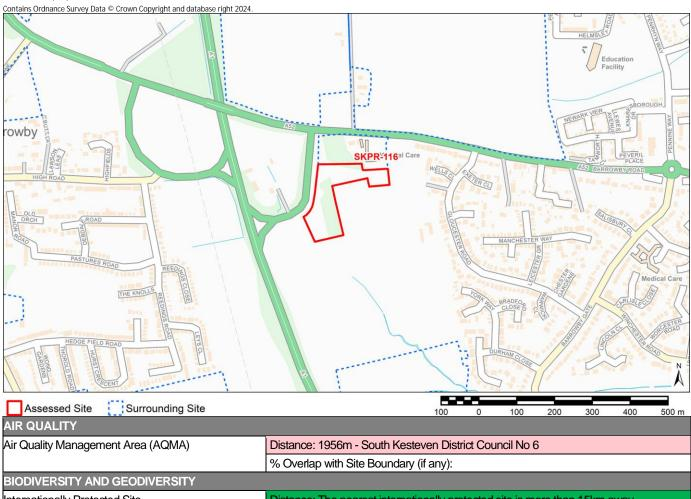
| HISTORIC ENVIRONMENT      |  |
|---------------------------|--|
| Grade I Listed Building   | Distance: 1268m - Church Of All Saints                             |
|                           | No. of Grade I Listed Buildings within Site Boundary (if any): 0   |
| Grade II* Listed Building | Distance: 2273m - Vine House                                       |
|                           | No. of Grade II* Listed Buildings within Site Boundary (if any): 0 |
| Grade II Listed Building  | Distance: 1046m - Holly House                                      |
|                           | No. of Grade II Listed Buildings within Site Boundary (if any): 0  |
| Scheduled Monument        | Distance: 2181m - Conduit House, Market Place                      |
|                           | % Overlap with Site Boundary (if any):                             |

| Conservation Area                            | Distance: 717m - Barrowby Conservation Area  |
|--|--|
|  | % Overlap with Site Boundary (if any):   |
| Registered Park and Garden                   | Distance: 2842m - Harlaxton Manor  |
|  | % Overlap with Site Boundary (if any):   |
| LANDSCAPE                                    |  |
| Tree Preservation Order (TPO)                | Distance: 104m - 313- Grantham Hurnsfield Nursing Home                                   |
|  | No. of TPO's within Site Boundary (if any): 0  |
|  |  |
| Flood Zone 2                                 | Distance: 697  |
|  | % Overlap with Site Boundary (if any):   |
| Flood Zone 3                                 | Distance: 699  |
|  | % Overlap with Site Boundary (if any):   |
| LAND, SOIL, AND WATER RESOURCES              |  |
| Agricultural Land Classification – Grade I   | % Overlap with Site Boundary (if any): 100% - Overlap with Grade 1 Agricultural Land     |
| Agricultural Land Classification – Grade II  | % Overlap with Site Boundary (if any): 0% - Overlap with Grade 2 Agricultural Land       |
| Agricultural Land Classification – Grade III | % Overlap with Site Boundary (if any): No Overlap with Grade 3 Agricultural Land         |
| Mineral Safeguarding Area                    | % Overlap with Site Boundary (if any):   |
| Mineral Consultation Area                    | % Overlap with Site Boundary (if any):   |
|  |  |
| River  | Distance: 654m   |
|  | % Overlap with Site Boundary (if any):   |
| Source Protection Zone                       | % Overlap with Site Boundary (if any): No overlap with Source Protection Zones           |
|  |  |
|  |  |
| Employment Site                              | Distance: 3337m - SKLP323  |
|  | % Overlap with Site Boundary (if any):   |
| Primary Service - Shop                       | Distance: 769m   |
|  | No. of Shops within Site Boundary (if any): 0  |
| Primary Service – Primary School             |  |
|  | No. of Primary Schools within Site Boundary (if any): 0                                  |
| Primary Service – Secondary School/College   | Distance: 1466m  |
|  | No. of Secondary Schools/Colleges within Site Boundary (if any): 0                       |
| Primary Service – Surgery                    | Distance: 1863m  |
| Tours Contro                                 | No. of Surgeries within Site Boundary (if any): 0  |
| Town Centre                                  | Distance: 1935m - Grantham Town Centre   |
| On an Onese                                  | % Overlap with Site Boundary (if any):   |
| Open Space                                   | Distance: 550m - Durham Close/York Way   |
| TRANSPORTATION                               | % Overlap with Site Boundary (if any):   |
| Bus Route                                    | Distance: 18m  |
|  | Distance: 18m<br>Distance: 303m  |
| Bus Stop                                     | No. of Bus Stops within Site Boundary (if any): 0  |
| Train Station                                | Distance: 2543m  |
|  |  |
| Public Right of Way (PROW)                   | No. of Train Stations within Site Boundary (if any): 0<br>Distance: 225m - Barrowby East |
| I UDIIC NIGHL OF VVAY (FNOVV)                | Distance. 22011 - Dallowby Last  |

Site Name Land fu

Land further south of Barrowby Road, Grantham 2.5

Site Area (ha)



| BIODIVERSITY AND GEODIVERSITY              |   |
|--|---|
| Internationally Protected Site             | Distance: The nearest internationally protected site is more than 15km away |
|  | % Overlap with Site Boundary (if any):                                      |
| Site of Special Scientific Interest (SSSI) | Distance:3876m - Allington Meadows  |
|  | % Overlap with Site Boundary (if any):                                      |
| Local Geological Site                      | Distance: 5408m - Little Ponton Quarry                                      |
|  | % Overlap with Site Boundary (if any):                                      |
| Regionally Important Geological Site       | Distance: 5350m - Harlaxton No 4 (Hungerton) Quarry                         |
|  | % Overlap with Site Boundary (if any):                                      |
| Local Wildlife Site                        | Distance: 1414m - Barrowby Grassland  |
|  | % Overlap with Site Boundary (if any):                                      |
| Local Nature Reserve                       | Distance: The nearest LNR is more than 15km away                            |
|  | % Overlap with Site Boundary (if any):                                      |
| Ancient Woodland                           | Distance: 2344m - Harlaxton Clays Wood                                      |
|  | % Overlap with Site Boundary (if any):                                      |
| Priority Habitat                           | Distance: 80m - Deciduous woodland  |
|  | % Overlap with Site Boundary (if any): Deciduous woodland (4% Overlap)      |
| HISTORIC ENVIRONMENT                       |   |
| Grade I Listed Building                    | Distance: 1235m - Church Of All Saints                                      |
|  | No. of Grade I Listed Buildings within Site Boundary (if any): 0            |
| Grade II* Listed Building                  | Distance: 2302m - Vine House  |
|  | No. of Grade II* Listed Buildings within Site Boundary (if any): 0          |
| Grade II Listed Building                   | Distance: 994m - The Grange And Adjoining Boundary Wall And Stable          |
|  | No. of Grade II Listed Buildings within Site Boundary (if any): 0           |
| Scheduled Monument                         | Distance: 2202m - Conduit House, Market Place                               |
|  | % Overlap with Site Boundary (if any):                                      |

| Conservation Area  | Distance: 626m - Barrowby Conservation Area   |
|--|---|
|  | % Overlap with Site Boundary (if any):  |
| Registered Park and Garden                               | Distance: 2722m - Harlaxton Manor   |
|  | % Overlap with Site Boundary (if any):  |
| LANDSCAPE  |   |
| Tree Preservation Order (TPO)                            | Distance: 228m - 313- Grantham Humsfield Nursing Home   |
|  | No. of TPO's within Site Boundary (if any): 0   |
|  |   |
| Flood Zone 2   | Distance: 615   |
|  | % Overlap with Site Boundary (if any):  |
| Flood Zone 3   | Distance: 617   |
|  | % Overlap with Site Boundary (if any):  |
| LAND, SOIL, AND WATER RESOURCES                          |   |
| Agricultural Land Classification – Grade I               | % Overlap with Site Boundary (if any): 33% - Overlap with Grade 1 Agricultural Land   |
| Agricultural Land Classification – Grade II              | % Overlap with Site Boundary (if any): 67% - Overlap with Grade 2 Agricultural Land   |
| Agricultural Land Classification – Grade III             | % Overlap with Site Boundary (if any): No Overlap with Grade 3 Agricultural Land  |
| Mineral Safeguarding Area                                | % Overlap with Site Boundary (if any):  |
| Mineral Consultation Area                                | % Overlap with Site Boundary (if any):  |
|  |   |
| River  | Distance: 569m  |
|  | % Overlap with Site Boundary (if any):  |
| Source Protection Zone                                   | % Overlap with Site Boundary (if any): No overlap with Source Protection Zones  |
| COMMUNITY WELLBEING                                      |   |
| Employment Site  | Distance: 3247m - SKLP323   |
|  | % Overlap with Site Boundary (if any):  |
| Primary Service - Shop                                   | Distance: 760m  |
|  | No. of Shops within Site Boundary (if any): 0   |
| Primary Service – Primary School                         | Distance: 778m  |
|  | No. of Primary Schools within Site Boundary (if any): 0   |
| Primary Service – Secondary School/College               | Distance: 1408m   |
|  |   |
|  | No. of Secondary Schools/Colleges within Site Boundary (if any): 0  |
| Primary Service – Surgery                                | No. of Secondary Schools/Colleges within Site Boundary (if any): 0<br>Distance: 1771m   |
| Primary Service – Surgery                                | Distance: 1771m   |
| Primary Service – Surgery<br>Town Centre                 | Distance: 1771m<br>No. of Surgeries within Site Boundary (if any): 0  |
|  | Distance: 1771m<br>No. of Surgeries within Site Boundary (if any): 0<br>Distance: 1963m - Grantham Town Centre  |
| Town Centre  | Distance: 1771m         No. of Surgeries within Site Boundary (if any): 0         Distance: 1963m - Grantham Town Centre         % Overlap with Site Boundary (if any):   |
|  | Distance: 1771m<br>No. of Surgeries within Site Boundary (if any): 0<br>Distance: 1963m - Grantham Town Centre  |
| Town Centre  | Distance: 1771m         No. of Surgeries within Site Boundary (if any): 0         Distance: 1963m - Grantham Town Centre         % Overlap with Site Boundary (if any):         Distance: 489m - Durham Close/York Way  |
| Town Centre Open Space TRANSPORTATION                    | Distance: 1771m         No. of Surgeries within Site Boundary (if any): 0         Distance: 1963m - Grantham Town Centre         % Overlap with Site Boundary (if any):         Distance: 489m - Durham Close/York Way  |
| Town Centre Open Space TRANSPORTATION Bus Route          | Distance: 1771m         No. of Surgeries within Site Boundary (if any): 0         Distance: 1963m - Grantham Town Centre         % Overlap with Site Boundary (if any):         Distance: 489m - Durham Close/York Way         % Overlap with Site Boundary (if any):   |
| Town Centre Open Space TRANSPORTATION Bus Route          | Distance: 1771m         No. of Surgeries within Site Boundary (if any): 0         Distance: 1963m - Grantham Town Centre         % Overlap with Site Boundary (if any):         Distance: 489m - Durham Close/York Way         % Overlap with Site Boundary (if any):         Distance: 147m  |
| Town Centre Open Space TRANSPORTATION Bus Route Bus Stop | Distance: 1771m         No. of Surgeries within Site Boundary (if any): 0         Distance: 1963m - Grantham Town Centre         % Overlap with Site Boundary (if any):         Distance: 489m - Durham Close/York Way         % Overlap with Site Boundary (if any):         Distance: 147m         Distance: 300m         No. of Bus Stops within Site Boundary (if any): 0 |
| Town Centre Open Space TRANSPORTATION                    | Distance: 1771m         No. of Surgeries within Site Boundary (if any): 0         Distance: 1963m - Grantham Town Centre         % Overlap with Site Boundary (if any):         Distance: 489m - Durham Close/York Way         % Overlap with Site Boundary (if any):         Distance: 1489m - Durham Close/York Way         Distance: 147m         Distance: 300m           |

### <u>SKPR-117</u>

Site Name

Land to the east of Sheepwash Lane, Grantham 4

# Site Area (ha)

| Site Area (ha) 4   |   |
|--|---|
| Contains Ordnance Survey Data © Crown Copyright and database right 2024.   | MACCHESTER W.Y<br>MACCHESTER W.Y<br>PRODO<br>BRUDSOB<br>SKPR-117<br>SKPR-117<br>HIGH MEADOW<br>HIGH MEADOW<br>DYSART ROAD<br>BEECHCROFT ROAD<br>BEECHCROFT ROAD   |
|  | Centre  |
| Assessed Site Surrounding Site   | 100 0 100 200 300 400 500 m   |
| AIR QUALITY  |   |
| Air Quality Management Area (AQMA)   | Distance: 1820m - South Kesteven District Council No 6  |
|  | % Overlap with Site Boundary (if any):  |
| BIODIVERSITY AND GEODIVERSITY  | Distance. The second intervaliant line to the daily is second from the second   |
| Internationally Protected Site   | Distance: The nearest internationally protected site is more than 15km away<br>% Overlap with Site Boundary (if any):   |
| Site of Special Scientific Interest (SSSI)   | Distance:4381m - Allington Meadows  |
|  | % Overlap with Site Boundary (if any):  |
| Local Geological Site  | Distance: 4959m - Little Ponton Quarry  |
|  | % Overlap with Site Boundary (if any):  |
| Regionally Important Geological Site   | Distance: 4872m - Harlaxton No 4 (Hungerton) Quarry   |
|  | % Overlap with Site Boundary (if any):  |
| Local Wildlife Site  | Distance: 1740m - Barrowby Grassland  |
|  | % Overlap with Site Boundary (if any):  |
| Local Nature Reserve   | Distance: The nearest LNR is more than 15km away  |
|  | % Overlap with Site Boundary (if any):  |
|  |   |
| Ancient Woodland   | Distance: 2265m - Harlaxton Clays Wood  |
|  | Distance: 2265m - Harlaxton Clays Wood         % Overlap with Site Boundary (if any):   |
| Ancient Woodland<br>Priority Habitat   | Distance: 2265m - Harlaxton Clays Wood         % Overlap with Site Boundary (if any):         Distance: 563m - Deciduous woodland   |
|  | Distance: 2265m - Harlaxton Clays Wood         % Overlap with Site Boundary (if any):   |
| Priority Habitat   | Distance: 2265m - Harlaxton Clays Wood         % Overlap with Site Boundary (if any):         Distance: 563m - Deciduous woodland   |
|  | Distance: 2265m - Harlaxton Clays Wood         % Overlap with Site Boundary (if any):         Distance: 563m - Deciduous woodland   |
| Priority Habitat<br>HISTORIC ENVIRONMENT   | Distance: 2265m - Harlaxton Clays Wood         % Overlap with Site Boundary (if any):         Distance: 563m - Deciduous woodland         % Overlap with Site Boundary (if any):  |
| Priority Habitat<br>HISTORIC ENVIRONMENT   | Distance: 2265m - Harlaxton Clays Wood         % Overlap with Site Boundary (if any):         Distance: 563m - Deciduous woodland         % Overlap with Site Boundary (if any):         Distance: 1546m - Church Of All Saints   |
| Priority Habitat<br>HISTORIC ENVIRONMENT<br>Grade I Listed Building  | Distance: 2265m - Harlaxton Clays Wood         % Overlap with Site Boundary (if any):         Distance: 563m - Deciduous woodland         % Overlap with Site Boundary (if any):         Distance: 1546m - Church Of All Saints         No. of Grade I Listed Buildings within Site Boundary (if any): 0  |
| Priority Habitat<br>HISTORIC ENVIRONMENT<br>Grade I Listed Building  | Distance: 2265m - Harlaxton Clays Wood         % Overlap with Site Boundary (if any):         Distance: 563m - Deciduous woodland         % Overlap with Site Boundary (if any):         Distance: 1546m - Church Of All Saints         No. of Grade I Listed Buildings within Site Boundary (if any): 0         Distance: 2122m - George Hotel   |
| Priority Habitat HISTORIC ENVIRONMENT Grade I Listed Building Grade II* Listed Building Grade II Listed Building | Distance: 2265m - Harlaxton Clays Wood         % Overlap with Site Boundary (if any):         Distance: 563m - Deciduous woodland         % Overlap with Site Boundary (if any):         Distance: 1546m - Church Of All Saints         No. of Grade I Listed Buildings within Site Boundary (if any): 0         Distance: 620m - Barrowby Lodge And Adjoining Stable         No. of Grade II Listed Buildings within Site Boundary (if any): 0   |
| Priority Habitat HISTORIC ENVIRONMENT Grade I Listed Building Grade II* Listed Building                          | Distance: 2265m - Harlaxton Clays Wood         % Overlap with Site Boundary (if any):         Distance: 563m - Deciduous woodland         % Overlap with Site Boundary (if any):         Distance: 1546m - Church Of All Saints         No. of Grade I Listed Buildings within Site Boundary (if any): 0         Distance: 2122m - George Hotel         No. of Grade II* Listed Buildings within Site Boundary (if any): 0         Distance: 620m - Barrowby Lodge And Adjoining Stable         No. of Grade II Listed Buildings within Site Boundary (if any): 0         Distance: 2202m - Conduit House, Market Place |
| Priority Habitat HISTORIC ENVIRONMENT Grade I Listed Building Grade II* Listed Building Grade II Listed Building | Distance: 2265m - Harlaxton Clays Wood         % Overlap with Site Boundary (if any):         Distance: 563m - Deciduous woodland         % Overlap with Site Boundary (if any):         Distance: 1546m - Church Of All Saints         No. of Grade I Listed Buildings within Site Boundary (if any): 0         Distance: 620m - Barrowby Lodge And Adjoining Stable         No. of Grade II Listed Buildings within Site Boundary (if any): 0   |

| Conservation Area                            | Distance: 739m - Barrowby Conservation Area  |
|--|--|
|  | % Overlap with Site Boundary (if any):   |
| Registered Park and Garden                   | Distance: 2239m - Harlaxton Manor  |
|  | % Overlap with Site Boundary (if any):   |
| LANDSCAPE                                    |  |
| Tree Preservation Order (TPO)                | Distance: 598m - 7-Grantham (Dysart Road)  |
|  | No. of TPO's within Site Boundary (if any): 0  |
|  |  |
| Flood Zone 2                                 | Distance: 178  |
|  | % Overlap with Site Boundary (if any):   |
| Flood Zone 3                                 | Distance: 179  |
|  | % Overlap with Site Boundary (if any):   |
| LAND, SOIL, AND WATER RESOURCES              |  |
| Agricultural Land Classification – Grade I   | % Overlap with Site Boundary (if any): No Overlap with Grade 1 Agricultural Land   |
| Agricultural Land Classification – Grade II  | % Overlap with Site Boundary (if any): 19% - Overlap with Grade 2 Agricultural Land  |
| Agricultural Land Classification – Grade III | % Overlap with Site Boundary (if any): 81% - Overlap with Grade 3 Agricultural Land  |
| Mineral Safeguarding Area                    | % Overlap with Site Boundary (if any):   |
| Mineral Consultation Area                    | % Overlap with Site Boundary (if any):   |
|  |  |
| River  | Distance: 127m   |
|  | % Overlap with Site Boundary (if any): 4   |
| Source Protection Zone                       | % Overlap with Site Boundary (if any): No overlap with Source Protection Zones   |
| COMMUNITY WELLBEING                          |  |
| Employment Site                              | Distance: 2737m - SKLP323  |
|  | % Overlap with Site Boundary (if any):   |
| Primary Service - Shop                       | Distance: 589m   |
|  | No. of Shops within Site Boundary (if any): 0  |
| Primary Service – Primary School             | Distance: 741m   |
|  | No. of Primary Schools within Site Boundary (if any): 0  |
| Primary Service – Secondary School/College   | Distance: 970m   |
|  | No. of Secondary Schools/Colleges within Site Boundary (if any): 0   |
| Primary Service – Surgery                    | Distance: 1260m  |
|  | No. of Surgeries within Site Boundary (if any): 0  |
| Town Centre                                  | Distance: 1788m - Grantham Town Centre   |
|  | % Overlap with Site Boundary (if any):   |
| Onon Shoon                                   |  |
| Open Space                                   | Distance: 243m - Durham Close/York Way   |
| Open Space                                   | Distance: 243m - Durham Close/York Way<br>% Overlap with Site Boundary (if any):   |
| TRANSPORTATION                               |  |
|  |  |
| TRANSPORTATION                               | % Overlap with Site Boundary (if any):   |
| TRANSPORTATION<br>Bus Route                  | % Overlap with Site Boundary (if any):<br>Distance: 292m   |
| TRANSPORTATION<br>Bus Route                  | % Overlap with Site Boundary (if any):         Distance: 292m         Distance: 293m   |
| TRANSPORTATION<br>Bus Route<br>Bus Stop      | % Overlap with Site Boundary (if any):         Distance: 292m         Distance: 293m         No. of Bus Stops within Site Boundary (if any): 0 |

# <u>SKPR-141</u>

Site Name Site Area (ha)

# The Former Grantham Church High School, Queensway, Grantham 1.3

| Contains Ordnance Survey Data © Crown Copyright and database right 2024.   |
|--|
| AND THE BEAM OF THE BEAM OF THE BEAM OF THE DECAMENT OF THE DECAMENT.  |
| BREEN LANE<br>Education<br>Facility<br>Facility<br>Facility<br>Facility<br>Facility<br>Facility<br>Facility<br>Facility<br>Facility<br>Facility<br>Facility<br>Facility<br>Facility<br>Facility<br>Facility<br>Facility<br>Facility<br>Facility<br>Facility<br>Facility<br>Facility<br>Facility<br>Facility<br>Facility<br>Facility<br>Facility<br>Facility<br>Facility<br>Facility<br>Facility<br>Facility<br>Facility<br>Facility<br>Facility<br>Facility<br>Facility<br>Facility<br>Facility<br>Facility<br>Facility<br>Facility<br>Facility<br>Facility<br>Facility<br>Facility<br>Facility<br>Facility<br>Facility<br>Facility<br>Facility<br>Facility<br>Facility<br>Facility<br>Facility<br>Facility<br>Facility<br>Facility<br>Facility<br>Facility<br>Facility<br>Facility<br>Facility<br>Facility<br>Facility<br>Facility<br>Facility<br>Facility<br>Facility<br>Facility<br>Facility<br>Facility<br>Facility<br>Facility<br>Facility<br>Facility<br>Facility<br>Facility<br>Facility<br>Facility<br>Facility<br>Facility<br>Facility<br>Facility<br>Facility<br>Facility<br>Facility<br>Facility<br>Facility<br>Facility<br>Facility<br>Facility<br>Facility<br>Facility<br>Facility<br>Facility<br>Facility<br>Facility<br>Facility<br>Facility<br>Facility<br>Facility<br>Facility<br>Facility<br>Facility<br>Facility<br>Facility<br>Facility<br>Facility<br>Facility<br>Facility<br>Facility<br>Facility<br>Facility<br>Facility<br>Facility<br>Facility<br>Facility<br>Facility<br>Facility<br>Facility<br>Facility<br>Facility<br>Facility<br>Facility<br>Facility<br>Facility<br>Facility<br>Facility<br>Facility<br>Facility<br>Facility<br>Facility<br>Facility<br>Facility<br>Facility<br>Facility<br>Facility<br>Facility<br>Facility<br>Facility<br>Facility<br>Facility<br>Facility<br>Facility<br>Facility<br>Facility<br>Facility<br>Facility<br>Facility<br>Facility<br>Facility<br>Facility<br>Facility<br>Facility<br>Facility<br>Facility<br>Facility<br>Facility<br>Facility<br>Facility<br>Facility<br>Facility<br>Facility<br>Facility<br>Facility<br>Facility<br>Facility<br>Facility<br>Facility<br>Facility<br>Facility<br>Facility<br>Facility<br>Facility<br>Facility<br>Facility<br>Facility<br>Facility<br>Facility<br>Facility<br>Facility<br>Facility<br>Facility<br>Facility<br>Facility<br>Facility<br>Facility<br>Facility<br>Facility<br>Facility<br>Facility<br>Facility<br>Facility<br>Facility<br>Facility<br>Facility<br>Facility<br>Facility<br>Facility<br>Facility<br>Facility<br>Facility<br>Fac |
|  |
| DUEENSUAY  |
|  |
| Cherry PW PO PLUDE LINE  |
| Cherry PW Po<br>Orchard<br>Drochard  |

| Assessed Site                              | 100 0 100 200 300 400 500 m   |
|--|---|
| AIR QUALITY                                |   |
| Air Quality Management Area (AQMA)         | Distance: 1777m - South Kesteven District Council No 6                      |
|  | % Overlap with Site Boundary (if any):                                      |
| BIODIVERSITY AND GEODIVERSITY              |   |
| Internationally Protected Site             | Distance: The nearest internationally protected site is more than 15km away |
|  | % Overlap with Site Boundary (if any):                                      |
| Site of Special Scientific Interest (SSSI) | Distance:4544m - Woodnook Valley  |
|  | % Overlap with Site Boundary (if any):                                      |
| Local Geological Site                      | Distance: 4390m - Little Ponton Quarry                                      |
|  | % Overlap with Site Boundary (if any):                                      |
| Regionally Important Geological Site       | Distance: 7485m - Harlaxton No 4 (Hungerton) Quarry                         |
|  | % Overlap with Site Boundary (if any):                                      |
| Local Wildlife Site                        | Distance: 487m - Belton Park and Golf Course                                |
|  | % Overlap with Site Boundary (if any):                                      |
| Local Nature Reserve                       | Distance: The nearest LNR is more than 15km away                            |
|  | % Overlap with Site Boundary (if any):                                      |
| Ancient Woodland                           | Distance: 3755m - Ropsley Rise Wood   |
|  | % Overlap with Site Boundary (if any):                                      |
| Priority Habitat                           | Distance: 663m - Deciduous woodland   |
|  | % Overlap with Site Boundary (if any):                                      |
| HISTORIC ENVIRONMENT                       |   |
| Grade I Listed Building                    | Distance: 957m - South Gates To Belton Park                                 |
|  | No. of Grade I Listed Buildings within Site Boundary (if any): 0            |
| Grade II* Listed Building                  | Distance: 1282m - The Mill  |
|  | No. of Grade II* Listed Buildings within Site Boundary (if any): 0          |
| Grade II Listed Building                   | Distance: 981m - South Lodge To Belton Park Londonthorpe                    |
|  | No. of Grade II Listed Buildings within Site Boundary (if any): 0           |
| Scheduled Monument                         | Distance: 2262m - Grantham market cross                                     |
|  | % Overlap with Site Boundary (if any):                                      |

| Overlap with Site Boundary (if any):<br>stance: 467m - Belton House<br>Overlap with Site Boundary (if any):<br>stance: 127m - 294- Grantham Londonthorpe Laned<br>o. of TPO's within Site Boundary (if any): 0<br>stance: 358<br>Overlap with Site Boundary (if any):<br>stance: 363<br>Overlap with Site Boundary (if any): |
|--|
| Overlap with Site Boundary (if any):<br>stance: 127m - 294- Grantham Londonthorpe Laned<br>b. of TPO's within Site Boundary (if any): 0<br>stance: 358<br>Overlap with Site Boundary (if any):<br>stance: 363  |
| stance: 127m - 294- Grantham Londonthorpe Laned<br>b. of TPO's within Site Boundary (if any): 0<br>stance: 358<br>Overlap with Site Boundary (if any):<br>stance: 363  |
| b. of TPO's within Site Boundary (if any): 0<br>stance: 358<br>Overlap with Site Boundary (if any):<br>stance: 363   |
| b. of TPO's within Site Boundary (if any): 0<br>stance: 358<br>Overlap with Site Boundary (if any):<br>stance: 363   |
| stance: 358<br>Overlap with Site Boundary (if any):<br>stance: 363   |
| Overlap with Site Boundary (if any):<br>stance: 363  |
| Overlap with Site Boundary (if any):<br>stance: 363  |
| stance: 363  |
|  |
| Overlap with Site Boundary (if any):   |
|  |
|  |
| Overlap with Site Boundary (if any): No Overlap with Grade 1 Agricultural Land   |
| Overlap with Site Boundary (if any): No Overlap with Grade 2 Agricultural Land   |
| Overlap with Site Boundary (if any): No Overlap with Grade 3 Agricultural Land   |
| Overlap with Site Boundary (if any):   |
| Overlap with Site Boundary (if any):   |
|  |
| stance: 350m   |
| Overlap with Site Boundary (if any):   |
| Overlap with Site Boundary (if any): No overlap with Source Protection Zones   |
|  |
|  |
| stance: 3547m - SKLP323  |
| Overlap with Site Boundary (if any):   |
| stance: 261m   |
| o. of Shops within Site Boundary (if any): 0   |
| stance: 505m   |
| o. of Primary Schools within Site Boundary (if any): 0   |
| stance: 1021m  |
| o. of Secondary Schools/Colleges within Site Boundary (if any): 0  |
| stance: 336m   |
| o. of Surgeries within Site Boundary (if any): 0   |
| stance: 2053m - Grantham Town Centre   |
| Overlap with Site Boundary (if any):   |
| stance: 15m - Grantham Church HS   |
| Overlap with Site Boundary (if any): 26  |
|  |
| stance: 345m   |
| stance: 232m   |
| o. of Bus Stops within Site Boundary (if any): 0   |
| stance: 2671m  |
| o. of Train Stations within Site Boundary (if any): 0  |
| stance: 104m - Stopped up Legal Event LCC 11.02.11   |
|  |

# <u>SKPR-175</u>

Site Name Land to the rear of Grantham Fire Station, Harlaxton Road 0.63

Site Area (ha)

| Contains Ordnance Survey Data @ Crown Convright and database right 2024  |         |
|--|---------|
| Education<br>Facility a<br>Counter and a second se | ow Beck |
| Fire Station<br>Fire Station<br>ReATON<br>ROAD   |         |

| Assessed Site                              | 100 0 100 200 300 400 500 m   |
|--|---|
| AIR QUALITY                                |   |
| Air Quality Management Area (AQMA)         | Distance: 1118m - South Kesteven District Council No 6                      |
|  | % Overlap with Site Boundary (if any):                                      |
| BIODIVERSITY AND GEODIVERSITY              |   |
| Internationally Protected Site             | Distance: The nearest internationally protected site is more than 15km away |
|  | % Overlap with Site Boundary (if any):                                      |
| Site of Special Scientific Interest (SSSI) | Distance:3567m - Woodnook Valley  |
|  | % Overlap with Site Boundary (if any):                                      |
| Local Geological Site                      | Distance: 3130m - Little Ponton Quarry                                      |
|  | % Overlap with Site Boundary (if any):                                      |
| Regionally Important Geological Site       | Distance: 3955m - Harlaxton No 4 (Hungerton) Quarry                         |
|  | % Overlap with Site Boundary (if any):                                      |
| Local Wildlife Site                        | Distance: 1359m - Aveling Barford's Industrial Site                         |
|  | % Overlap with Site Boundary (if any):                                      |
| Local Nature Reserve                       | Distance: The nearest LNR is more than 15km away                            |
|  | % Overlap with Site Boundary (if any):                                      |
| Ancient Woodland                           | Distance: 1524m - Harlaxton Wood  |
|  | % Overlap with Site Boundary (if any):                                      |
| Priority Habitat                           | Distance: 154m - Deciduous woodland   |
|  | % Overlap with Site Boundary (if any):                                      |
| HISTORIC ENVIRONMENT                       |   |
| Grade I Listed Building                    | Distance: 1613m - Angel And Royal Hotel                                     |
|  | No. of Grade I Listed Buildings within Site Boundary (if any): 0            |
| Grade II* Listed Building                  | Distance: 1530m - George Hotel  |
|  | No. of Grade II* Listed Buildings within Site Boundary (if any): 0          |
| Grade II Listed Building                   | Distance: 657m - Malthouse  |
|  | No. of Grade II Listed Buildings within Site Boundary (if any): 0           |
| Scheduled Monument                         | Distance: 1511m - Conduit House, Market Place                               |
|  | % Overlap with Site Boundary (if any):                                      |

| Conservation Area                            | Distance: 1150m - Grantham Conservation Area                                     |
|--|--|
|  | % Overlap with Site Boundary (if any):   |
| Registered Park and Garden                   | Distance: 1510m - Harlaxton Manor  |
|  | % Overlap with Site Boundary (if any):   |
| LANDSCAPE                                    |  |
| Tree Preservation Order (TPO)                | Distance: 139m - 154- Grantham Mow Beck  |
|  | No. of TPO's within Site Boundary (if any): 0                                    |
|  |  |
| Flood Zone 2                                 | Distance: 30   |
|  | % Overlap with Site Boundary (if any): 5   |
| Flood Zone 3                                 | Distance: 31   |
|  | % Overlap with Site Boundary (if any): 5   |
| LAND, SOIL, AND WATER RESOURCES              |  |
| Agricultural Land Classification – Grade I   | % Overlap with Site Boundary (if any): No Overlap with Grade 1 Agricultural Land |
| Agricultural Land Classification – Grade II  | % Overlap with Site Boundary (if any): No Overlap with Grade 2 Agricultural Land |
| Agricultural Land Classification – Grade III | % Overlap with Site Boundary (if any): No Overlap with Grade 3 Agricultural Land |
| Mineral Safeguarding Area                    | % Overlap with Site Boundary (if any):   |
| Mineral Consultation Area                    | % Overlap with Site Boundary (if any):   |
|  |  |
| River  | Distance: 15m  |
|  | % Overlap with Site Boundary (if any): 29  |
| Source Protection Zone                       | % Overlap with Site Boundary (if any): No overlap with Source Protection Zones   |
| COMMUNITY WELLBEING                          |  |
| Employment Site                              | Distance: 1051m - SKLP323  |
|  | % Overlap with Site Boundary (if any):   |
| Primary Service - Shop                       | Distance: 93m  |
|  | No. of Shops within Site Boundary (if any): 0                                    |
| Primary Service – Primary School             | Distance: 726m   |
|  | No. of Primary Schools within Site Boundary (if any): 0                          |
| Primary Service – Secondary School/College   | Distance: 343m   |
|  | No. of Secondary Schools/Colleges within Site Boundary (if any): 0               |
| Primary Service – Surgery                    | Distance: 769m   |
|  | No. of Surgeries within Site Boundary (if any): 0                                |
| Town Centre                                  | Distance: 1126m - Grantham Town Centre   |
|  | % Overlap with Site Boundary (if any):   |
| Open Space                                   | Distance: 82m - Alongside Canal/Earlesfield Lane                                 |
|  | % Overlap with Site Boundary (if any):   |
| TRANSPORTATION                               |  |
| Bus Route                                    | Distance: 70m  |
| Bus Stop                                     | Distance: 102m   |
|  | No. of Bus Stops within Site Boundary (if any): 0                                |
| Train Station                                | Distance: 1010m  |
|  | No. of Train Stations within Site Boundary (if any): 0                           |
|  |  |

Site Name Land North of Cold Harbour Lane, Grantham

Site Area (ha)

1.55

Contains Ordnance Survey Data © Crown Copyright and database right 2024.

| Contains Ordnance Survey Data © Crown Copyright and database right 2024  |  |
|--|--|
| PW<br>E  |  |
| PO STANKE'S STREET   | SKPR-179   |
| STUART STREET<br>BRIDGE STREET<br>BR | COLDHARBOUR TANE   |
|  |  |
| Assessed Site Surrounding Site   | 100 0 100 200 300 400 500 m  |
|  | Distance: 724m - South Kesteven District Council No 6  |
| Air Quality Management Area (AQMA)   | % Overlap with Site Boundary (if any):   |
| BIODIVERSITY AND GEODIVERSITY  |  |
| Internationally Protected Site   | Distance: The nearest internationally protected site is more than 15km away  |
| internationally Frotected Site   |  |
|  | % Overlap with Site Boundary (if any):   |
| Site of Special Scientific Interest (SSSI)   | % Overlap with Site Boundary (if any):         Distance:2804m - Woodnook Valley         % Overlap with Site Boundary (if any):   |
| Site of Special Scientific Interest (SSSI)<br>Local Geological Site  | Distance:2804m - Woodnook Valley         % Overlap with Site Boundary (if any):         Distance: 2546m - Little Ponton Quarry   |
| Local Geological Site  | Distance:2804m - Woodnook Valley         % Overlap with Site Boundary (if any):         Distance: 2546m - Little Ponton Quarry         % Overlap with Site Boundary (if any):  |
|  | Distance:2804m - Woodnook Valley         % Overlap with Site Boundary (if any):         Distance: 2546m - Little Ponton Quarry         % Overlap with Site Boundary (if any):         Distance: 5720m - Harlaxton No 4 (Hungerton) Quarry  |
| Local Geological Site<br>Regionally Important Geological Site  | Distance:2804m - Woodnook Valley         % Overlap with Site Boundary (if any):         Distance: 2546m - Little Ponton Quarry         % Overlap with Site Boundary (if any):         Distance: 5720m - Harlaxton No 4 (Hungerton) Quarry         % Overlap with Site Boundary (if any):   |
| Local Geological Site  | Distance:2804m - Woodnook Valley         % Overlap with Site Boundary (if any):         Distance: 2546m - Little Ponton Quarry         % Overlap with Site Boundary (if any):         Distance: 5720m - Harlaxton No 4 (Hungerton) Quarry         % Overlap with Site Boundary (if any):         Distance: 5720m - Harlaxton No 4 (Hungerton) Quarry         % Overlap with Site Boundary (if any):         Distance: 888m - Aveling Barford's Industrial Site   |
| Local Geological Site<br>Regionally Important Geological Site<br>Local Wildlife Site   | Distance:2804m - Woodnook Valley         % Overlap with Site Boundary (if any):         Distance: 2546m - Little Ponton Quarry         % Overlap with Site Boundary (if any):         Distance: 5720m - Harlaxton No 4 (Hungerton) Quarry         % Overlap with Site Boundary (if any):         Distance: 888m - Aveling Barford's Industrial Site         % Overlap with Site Boundary (if any):   |
| Local Geological Site<br>Regionally Important Geological Site  | Distance:2804m - Woodnook Valley         % Overlap with Site Boundary (if any):         Distance: 2546m - Little Ponton Quarry         % Overlap with Site Boundary (if any):         Distance: 5720m - Harlaxton No 4 (Hungerton) Quarry         % Overlap with Site Boundary (if any):         Distance: 888m - Aveling Barford's Industrial Site         % Overlap with Site Boundary (if any):         Distance: 888m - Aveling Barford's Industrial Site         % Overlap with Site Boundary (if any):         Distance: The nearest LNR is more than 15km away  |
| Local Geological Site<br>Regionally Important Geological Site<br>Local Wildlife Site<br>Local Nature Reserve   | Distance:2804m - Woodnook Valley         % Overlap with Site Boundary (if any):         Distance: 2546m - Little Ponton Quarry         % Overlap with Site Boundary (if any):         Distance: 5720m - Harlaxton No 4 (Hungerton) Quarry         % Overlap with Site Boundary (if any):         Distance: 888m - Aveling Barford's Industrial Site         % Overlap with Site Boundary (if any):         Distance: 888m - Aveling Barford's Industrial Site         % Overlap with Site Boundary (if any):         Distance: The nearest LNR is more than 15km away         % Overlap with Site Boundary (if any):   |
| Local Geological Site<br>Regionally Important Geological Site<br>Local Wildlife Site   | Distance:2804m - Woodnook Valley         % Overlap with Site Boundary (if any):         Distance: 2546m - Little Ponton Quarry         % Overlap with Site Boundary (if any):         Distance: 5720m - Harlaxton No 4 (Hungerton) Quarry         % Overlap with Site Boundary (if any):         Distance: 888m - Aveling Barford's Industrial Site         % Overlap with Site Boundary (if any):         Distance: 888m - Aveling Barford's Industrial Site         % Overlap with Site Boundary (if any):         Distance: The nearest LNR is more than 15km away         % Overlap with Site Boundary (if any):         Distance: 3147m - Ponton Park Wood  |
| Local Geological Site<br>Regionally Important Geological Site<br>Local Wildlife Site<br>Local Nature Reserve<br>Ancient Woodland   | Distance:2804m - Woodnook Valley         % Overlap with Site Boundary (if any):         Distance: 2546m - Little Ponton Quarry         % Overlap with Site Boundary (if any):         Distance: 5720m - Harlaxton No 4 (Hungerton) Quarry         % Overlap with Site Boundary (if any):         Distance: 888m - Aveling Barford's Industrial Site         % Overlap with Site Boundary (if any):         Distance: 888m - Aveling Barford's Industrial Site         % Overlap with Site Boundary (if any):         Distance: The nearest LNR is more than 15km away         % Overlap with Site Boundary (if any):         Distance: 3147m - Ponton Park Wood         % Overlap with Site Boundary (if any):   |
| Local Geological Site<br>Regionally Important Geological Site<br>Local Wildlife Site<br>Local Nature Reserve   | Distance:2804m - Woodnook Valley         % Overlap with Site Boundary (if any):         Distance: 2546m - Little Ponton Quarry         % Overlap with Site Boundary (if any):         Distance: 5720m - Harlaxton No 4 (Hungerton) Quarry         % Overlap with Site Boundary (if any):         Distance: 888m - Aveling Barford's Industrial Site         % Overlap with Site Boundary (if any):         Distance: 888m - Aveling Barford's Industrial Site         % Overlap with Site Boundary (if any):         Distance: The nearest LNR is more than 15km away         % Overlap with Site Boundary (if any):         Distance: 3147m - Ponton Park Wood         % Overlap with Site Boundary (if any):         Distance: 169m - Deciduous woodland   |
| Local Geological Site<br>Regionally Important Geological Site<br>Local Wildlife Site<br>Local Nature Reserve<br>Ancient Woodland   | Distance:2804m - Woodnook Valley         % Overlap with Site Boundary (if any):         Distance: 2546m - Little Ponton Quarry         % Overlap with Site Boundary (if any):         Distance: 5720m - Harlaxton No 4 (Hungerton) Quarry         % Overlap with Site Boundary (if any):         Distance: 888m - Aveling Barford's Industrial Site         % Overlap with Site Boundary (if any):         Distance: 888m - Aveling Barford's Industrial Site         % Overlap with Site Boundary (if any):         Distance: The nearest LNR is more than 15km away         % Overlap with Site Boundary (if any):         Distance: 3147m - Ponton Park Wood         % Overlap with Site Boundary (if any):   |
| Local Geological Site<br>Regionally Important Geological Site<br>Local Wildlife Site<br>Local Nature Reserve<br>Ancient Woodland   | Distance:2804m - Woodnook Valley         % Overlap with Site Boundary (if any):         Distance: 2546m - Little Ponton Quarry         % Overlap with Site Boundary (if any):         Distance: 5720m - Harlaxton No 4 (Hungerton) Quarry         % Overlap with Site Boundary (if any):         Distance: 888m - Aveling Barford's Industrial Site         % Overlap with Site Boundary (if any):         Distance: 888m - Aveling Barford's Industrial Site         % Overlap with Site Boundary (if any):         Distance: The nearest LNR is more than 15km away         % Overlap with Site Boundary (if any):         Distance: 3147m - Ponton Park Wood         % Overlap with Site Boundary (if any):         Distance: 169m - Deciduous woodland   |
| Local Geological Site<br>Regionally Important Geological Site<br>Local Wildlife Site<br>Local Nature Reserve<br>Ancient Woodland<br>Priority Habitat<br>HISTORIC ENVIRONMENT   | Distance:2804m - Woodnook Valley         % Overlap with Site Boundary (if any):         Distance: 2546m - Little Ponton Quarry         % Overlap with Site Boundary (if any):         Distance: 5720m - Harlaxton No 4 (Hungerton) Quarry         % Overlap with Site Boundary (if any):         Distance: 888m - Aveling Barford's Industrial Site         % Overlap with Site Boundary (if any):         Distance: 888m - Aveling Barford's Industrial Site         % Overlap with Site Boundary (if any):         Distance: The nearest LNR is more than 15km away         % Overlap with Site Boundary (if any):         Distance: 3147m - Ponton Park Wood         % Overlap with Site Boundary (if any):         Distance: 169m - Deciduous woodland   |
| Local Geological Site Regionally Important Geological Site Local Wildlife Site Local Nature Reserve Ancient Woodland Priority Habitat  | Distance: 2804m - Woodnook Valley         % Overlap with Site Boundary (if any):         Distance: 2546m - Little Ponton Quarry         % Overlap with Site Boundary (if any):         Distance: 5720m - Harlaxton No 4 (Hungerton) Quarry         % Overlap with Site Boundary (if any):         Distance: 888m - Aveling Barford's Industrial Site         % Overlap with Site Boundary (if any):         Distance: The nearest LNR is more than 15km away         % Overlap with Site Boundary (if any):         Distance: 3147m - Ponton Park Wood         % Overlap with Site Boundary (if any):         Distance: 169m - Deciduous woodland         % Overlap with Site Boundary (if any):         Distance: 1557m - Grantham House  |
| Local Geological Site<br>Regionally Important Geological Site<br>Local Wildlife Site<br>Local Nature Reserve<br>Ancient Woodland<br>Priority Habitat<br>HISTORIC ENVIRONMENT   | Distance:2804m - Woodnook Valley         % Overlap with Site Boundary (if any):         Distance: 2546m - Little Ponton Quarry         % Overlap with Site Boundary (if any):         Distance: 5720m - Harlaxton No 4 (Hungerton) Quarry         % Overlap with Site Boundary (if any):         Distance: 888m - Aveling Barford's Industrial Site         % Overlap with Site Boundary (if any):         Distance: The nearest LNR is more than 15km away         % Overlap with Site Boundary (if any):         Distance: 3147m - Ponton Park Wood         % Overlap with Site Boundary (if any):         Distance: 169m - Deciduous woodland         % Overlap with Site Boundary (if any):  |
| Local Geological Site Regionally Important Geological Site Local Wildlife Site Local Nature Reserve Ancient Woodland Priority Habitat HISTORIC ENVIRONMENT Grade I Listed Building   | Distance:2804m - Woodnook Valley         % Overlap with Site Boundary (if any):         Distance: 2546m - Little Ponton Quarry         % Overlap with Site Boundary (if any):         Distance: 5720m - Harlaxton No 4 (Hungerton) Quarry         % Overlap with Site Boundary (if any):         Distance: 888m - Aveling Barford's Industrial Site         % Overlap with Site Boundary (if any):         Distance: The nearest LNR is more than 15km away         % Overlap with Site Boundary (if any):         Distance: 3147m - Ponton Park Wood         % Overlap with Site Boundary (if any):         Distance: 169m - Deciduous woodland         % Overlap with Site Boundary (if any):         Distance: 1557m - Grantham House         No. of Grade I Listed Buildings within Site Boundary (if any): 0         Distance: 984m - Harrowby Hall   |
| Local Geological Site Regionally Important Geological Site Local Wildlife Site Local Nature Reserve Ancient Woodland Priority Habitat HISTORIC ENVIRONMENT Grade I Listed Building   | Distance:2804m - Woodnook Valley         % Overlap with Site Boundary (if any):         Distance: 2546m - Little Ponton Quarry         % Overlap with Site Boundary (if any):         Distance: 5720m - Harlaxton No 4 (Hungerton) Quarry         % Overlap with Site Boundary (if any):         Distance: 888m - Aveling Barford's Industrial Site         % Overlap with Site Boundary (if any):         Distance: The nearest LNR is more than 15km away         % Overlap with Site Boundary (if any):         Distance: 3147m - Ponton Park Wood         % Overlap with Site Boundary (if any):         Distance: 169m - Deciduous woodland         % Overlap with Site Boundary (if any):         Distance: 169m - Deciduous woodland         % Overlap with Site Boundary (if any):         Distance: 1557m - Grantham House         No. of Grade I Listed Buildings within Site Boundary (if any): 0   |
| Local Geological Site Regionally Important Geological Site Local Wildlife Site Local Nature Reserve Ancient Woodland Priority Habitat HISTORIC ENVIRONMENT Grade I Listed Building Grade II* Listed Building   | Distance:2804m - Woodnook Valley         % Overlap with Site Boundary (if any):         Distance: 2546m - Little Ponton Quarry         % Overlap with Site Boundary (if any):         Distance: 5720m - Harlaxton No 4 (Hungerton) Quarry         % Overlap with Site Boundary (if any):         Distance: 5720m - Harlaxton No 4 (Hungerton) Quarry         % Overlap with Site Boundary (if any):         Distance: 888m - Aveling Barford's Industrial Site         % Overlap with Site Boundary (if any):         Distance: The nearest LNR is more than 15km away         % Overlap with Site Boundary (if any):         Distance: 3147m - Ponton Park Wood         % Overlap with Site Boundary (if any):         Distance: 169m - Deciduous woodland         % Overlap with Site Boundary (if any):         Distance: 1557m - Grantham House         No. of Grade I Listed Buildings within Site Boundary (if any): 0         Distance: 984m - Harrowby Hall         No. of Grade II* Listed Buildings within Site Boundary (if any): 0 |
| Local Geological Site Regionally Important Geological Site Local Wildlife Site Local Nature Reserve Ancient Woodland Priority Habitat HISTORIC ENVIRONMENT Grade I Listed Building Grade II* Listed Building   | Distance: 2804m - Woodnook Valley         % Overlap with Site Boundary (if any):         Distance: 2546m - Little Ponton Quarry         % Overlap with Site Boundary (if any):         Distance: 5720m - Harlaxton No 4 (Hungerton) Quarry         % Overlap with Site Boundary (if any):         Distance: 888m - Aveling Barford's Industrial Site         % Overlap with Site Boundary (if any):         Distance: The nearest LNR is more than 15km away         % Overlap with Site Boundary (if any):         Distance: 3147m - Ponton Park Wood         % Overlap with Site Boundary (if any):         Distance: 169m - Deciduous woodland         % Overlap with Site Boundary (if any):         Distance: 1557m - Grantham House         No. of Grade I Listed Buildings within Site Boundary (if any): 0         Distance: 384m - Harrowby Hall         No. of Grade II* Listed Buildings within Site Boundary (if any): 0         Distance: 349m - St Vincent'S House   |


% Overlap with Site Boundary (if any):

| Conservation Area                            | Distance: 548m - St Annes Conservation Area  |
|--|--|
|  | % Overlap with Site Boundary (if any):   |
| Registered Park and Garden                   | Distance: 2355m - Belton House   |
|  | % Overlap with Site Boundary (if any):   |
| LANDSCAPE                                    |  |
| Tree Preservation Order (TPO)                | Distance: 217m - T18/0005-Grantham (Highfield House)   |
|  | No. of TPO's within Site Boundary (if any): 0  |
|  |  |
| Flood Zone 2                                 | Distance: 556  |
|  | % Overlap with Site Boundary (if any):   |
| Flood Zone 3                                 | Distance: 589  |
|  | % Overlap with Site Boundary (if any):   |
| LAND, SOIL, AND WATER RESOURCES              |  |
| Agricultural Land Classification – Grade I   | % Overlap with Site Boundary (if any): No Overlap with Grade 1 Agricultural Land                 |
| Agricultural Land Classification – Grade II  | % Overlap with Site Boundary (if any): No Overlap with Grade 2 Agricultural Land                 |
| Agricultural Land Classification – Grade III | % Overlap with Site Boundary (if any): 96% - Overlap with Grade 3 Agricultural Land              |
| Mineral Safeguarding Area                    | % Overlap with Site Boundary (if any): Limestone Mineral Safeguarding Area (100%<br>Overlap)     |
| Mineral Consultation Area                    | % Overlap with Site Boundary (if any):   |
| River  | Distance: 596m   |
|  | % Overlap with Site Boundary (if any):   |
| Source Protection Zone                       | % Overlap with Site Boundary (if any): Direct overlap with Source Protection Zones 2/2c and/or 3 |
|  |  |
| Employment Site                              | Distance: 1698m - SKLP323  |
|  | % Overlap with Site Boundary (if any):   |
| Primary Service - Shop                       | Distance: 873m   |
|  | No. of Shops within Site Boundary (if any): 0  |
| Primary Service – Primary School             | Distance: 575m   |
|  | No. of Primary Schools within Site Boundary (if any): 0  |
| Primary Service – Secondary School/College   | Distance: 1124m  |
|  | No. of Secondary Schools/Colleges within Site Boundary (if any): 0                               |
| Primary Service – Surgery                    | Distance: 1107m  |
|  | No. of Surgeries within Site Boundary (if any): 0  |
| Town Centre                                  | Distance: 1106m - Grantham Town Centre   |
|  | % Overlap with Site Boundary (if any):   |
| Open Space                                   | Distance: 352m - Bridge End Rd Allotments  |
|  | % Overlap with Site Boundary (if any):   |
| TRANSPORTATION                               |  |
| Bus Route                                    | Distance: 482m   |
| Bus Stop                                     | Distance: 539m   |
|  | No. of Bus Stops within Site Boundary (if any): 0  |
| Train Station                                | Distance: 1432m  |
|  | No. of Train Stations within Site Boundary (if any): 0   |
| Public Right of Way (PROW)                   | Distance: 356m - Hall's Hill   |

Notes: \* Distances from sites to constraints have been calculated from a single point at the centre of each site boundary \*\* % Overlaps and Point Counts have been generated using the full extent of the site boundary of each site

Site Name Grantham Oakdale, Gonerby Moor, Grantham

Site Area (ha)





75 Hamblet

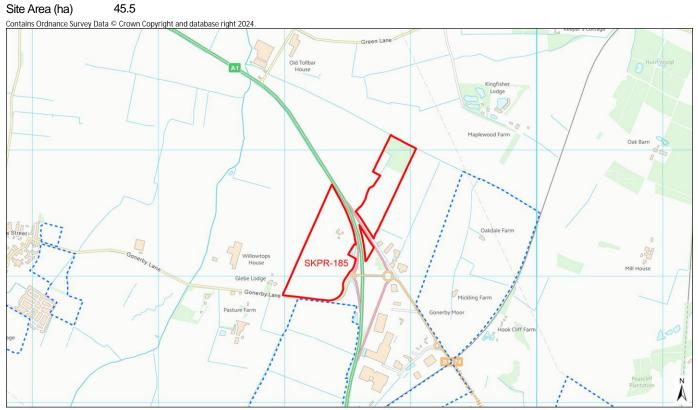
| Assessed Site                              | 200 0 200 400 600 800 1.000 m  |
|--|--|
| AIR QUALITY                                |  |
| Air Quality Management Area (AQMA)         | Distance: 4108m - South Kesteven District Council No 6   |
|  | % Overlap with Site Boundary (if any):   |
| BIODIVERSITY AND GEODIVERSITY              |  |
| Internationally Protected Site             | Distance: The nearest internationally protected site is more than 15km away                        |
|  | % Overlap with Site Boundary (if any):   |
| Site of Special Scientific Interest (SSSI) | Distance:2281m - Allington Meadows   |
|  | % Overlap with Site Boundary (if any):   |
| Local Geological Site                      | Distance: 8291m - Little Ponton Quarry   |
|  | % Overlap with Site Boundary (if any):   |
| Regionally Important Geological Site       | Distance: 9181m - Harlaxton No 4 (Hungerton) Quarry  |
|  | % Overlap with Site Boundary (if any):   |
| Local Wildlife Site                        | Distance: 2566m - Marston Grassland and Marsh  |
|  | % Overlap with Site Boundary (if any):   |
| Local Nature Reserve                       | Distance: The nearest LNR is more than 15km away   |
|  | % Overlap with Site Boundary (if any):   |
| Ancient Woodland                           | Distance: 4722m - Minnetts Wood  |
|  | % Overlap with Site Boundary (if any):   |
| Priority Habitat                           | Distance: 392m - Deciduous woodland  |
|  | % Overlap with Site Boundary (if any):   |
| HISTORIC ENVIRONMENT                       |  |
| Grade I Listed Building                    | Distance: 2017m - Church Of St Sebastian   |
|  | No. of Grade I Listed Buildings within Site Boundary (if any): 0                                   |
| Grade II* Listed Building                  | Distance: 3397m - Entrance Gates And Railings To The Wilderness 150 Metres West<br>Of Belton House |
|  | No. of Grade II* Listed Buildings within Site Boundary (if any): 0                                 |
| Grade II Listed Building                   | Distance: 1707m - Court Leys Farmhouse   |
|  | No. of Grade II Listed Buildings within Site Boundary (if any): 0                                  |
| Scheduled Monument                         | Distance: 3589m - Churchyard cross, St Mary's churchyard   |

|  | % Overlap with Site Boundary (if any):   |
|--|--|
| Conservation Area                            | Distance: 1630m - Great Gonerby Conservation Area                                    |
|  | % Overlap with Site Boundary (if any):   |
| Registered Park and Garden                   | Distance: 2919m - Belton House   |
|  | % Overlap with Site Boundary (if any):   |
| LANDSCAPE                                    |  |
| Tree Preservation Order (TPO)                | Distance: 1712m - 248- Great Gonerby   |
|  | No. of TPO's within Site Boundary (if any): 0  |
|  |  |
| Flood Zone 2                                 | Distance: 2021   |
|  | % Overlap with Site Boundary (if any):   |
| Flood Zone 3                                 | Distance: 2021   |
|  | % Overlap with Site Boundary (if any):   |
| LAND, SOIL, AND WATER RESOURCES              |  |
| Agricultural Land Classification – Grade I   | % Overlap with Site Boundary (if any): No Overlap with Grade 1 Agricultural Land     |
| Agricultural Land Classification – Grade II  | % Overlap with Site Boundary (if any): No Overlap with Grade 2 Agricultural Land     |
| Agricultural Land Classification – Grade III | % Overlap with Site Boundary (if any): 100% - Overlap with Grade 3 Agricultural Land |
| Mineral Safeguarding Area                    | % Overlap with Site Boundary (if any):   |
| Mineral Consultation Area                    | % Overlap with Site Boundary (if any):   |
|  |  |
| River  | Distance: 2006m  |
|  | % Overlap with Site Boundary (if any):   |
| Source Protection Zone                       | % Overlap with Site Boundary (if any): No overlap with Source Protection Zones       |
| COMMUNITY WELLBEING                          |  |
| Employment Site                              | Distance: 6603m - SKLP323  |
|  | % Overlap with Site Boundary (if any):   |
| Primary Service - Shop                       | Distance: 1896m  |
|  | No. of Shops within Site Boundary (if any): 0  |
| Primary Service – Primary School             | Distance: 1984m  |
|  | No. of Primary Schools within Site Boundary (if any): 0                              |
| Primary Service – Secondary School/College   | Distance: 3556m  |
|  | No. of Secondary Schools/Colleges within Site Boundary (if any): 0                   |
| Primary Service – Surgery                    | Distance: 3799m  |
|  | No. of Surgeries within Site Boundary (if any): 0                                    |
| Town Centre                                  | Distance: 4258m - Grantham Town Centre   |
|  | % Overlap with Site Boundary (if any):   |
| Open Space                                   | Distance: 1483m - Belton Lane  |
|  | % Overlap with Site Boundary (if any):   |
| TRANSPORTATION                               |  |
| Bus Route                                    | Distance: 600m   |
| Bus Stop                                     | Distance: 602m   |
|  | No. of Bus Stops within Site Boundary (if any): 0                                    |
| Train Station                                | Distance: 5252m  |
|  |  |
|  | No. of Train Stations within Site Boundary (if any): 0                               |

# <u>SKPR-185</u>

Site Name

Land off Gonerby Lane and Great North Road, Gonerby Moor 45.5



| Assessed Site                              | 200 0 200 400 600 800 1.000 m   |
|--|---|
| AIR QUALITY                                |   |
| Air Quality Management Area (AQMA)         | Distance: 4871m - South Kesteven District Council No 6                      |
|  | % Overlap with Site Boundary (if any):                                      |
| BIODIVERSITY AND GEODIVERSITY              |   |
| Internationally Protected Site             | Distance: The nearest internationally protected site is more than 15km away |
|  | % Overlap with Site Boundary (if any):                                      |
| Site of Special Scientific Interest (SSSI) | Distance:1330m - Allington Meadows  |
|  | % Overlap with Site Boundary (if any):                                      |
| Local Geological Site                      | Distance: 8987m - Little Ponton Quarry                                      |
|  | % Overlap with Site Boundary (if any):                                      |
| Regionally Important Geological Site       | Distance: 9424m - Harlaxton No 4 (Hungerton) Quarry                         |
|  | % Overlap with Site Boundary (if any):                                      |
| Local Wildlife Site                        | Distance: 2568m - Marston Grassland and Marsh                               |
|  | % Overlap with Site Boundary (if any):                                      |
| Local Nature Reserve                       | Distance: The nearest LNR is more than 15km away                            |
|  | % Overlap with Site Boundary (if any):                                      |
| Ancient Woodland                           | Distance: 5520m - Harlaxton Clays Wood                                      |
|  | % Overlap with Site Boundary (if any):                                      |
| Priority Habitat                           | Distance: 595m - Deciduous woodland   |
|  | % Overlap with Site Boundary (if any): Deciduous woodland (10% Overlap)     |
| HISTORIC ENVIRONMENT                       |   |
| Grade I Listed Building                    | Distance: 2593m - Church Of St Sebastian                                    |
|  | No. of Grade I Listed Buildings within Site Boundary (if any): 0            |
| Grade II* Listed Building                  | Distance: 2901m - Old Manor House   |
|  | No. of Grade II* Listed Buildings within Site Boundary (if any): 0          |
| Grade II Listed Building                   | Distance: 2213m - Sutton House  |
|  | No. of Grade II Listed Buildings within Site Boundary (if any): 0           |
| Scheduled Monument                         | Distance: 2810m - Allington village cross                                   |
|  | % Overlap with Site Boundary (if any):                                      |

| Conservation Area                            | Distance: 2154m - Great Gonerby Conservation Area                                    |
|--|--|
|  | % Overlap with Site Boundary (if any):   |
| Registered Park and Garden                   | Distance: 3365m - Marston Hall   |
|  | % Overlap with Site Boundary (if any):   |
| LANDSCAPE                                    |  |
| Tree Preservation Order (TPO)                | Distance: 2245m - 231- Great Gonerby Green Street                                    |
|  | No. of TPO's within Site Boundary (if any): 0  |
|  |  |
| Flood Zone 2                                 | Distance: 1000   |
|  | % Overlap with Site Boundary (if any):   |
| Flood Zone 3                                 | Distance: 1000   |
|  | % Overlap with Site Boundary (if any):   |
| LAND, SOIL, AND WATER RESOURCES              |  |
| Agricultural Land Classification – Grade I   | % Overlap with Site Boundary (if any): No Overlap with Grade 1 Agricultural Land     |
| Agricultural Land Classification – Grade II  | % Overlap with Site Boundary (if any): No Overlap with Grade 2 Agricultural Land     |
| Agricultural Land Classification – Grade III | % Overlap with Site Boundary (if any): 100% - Overlap with Grade 3 Agricultural Land |
| Mineral Safeguarding Area                    | % Overlap with Site Boundary (if any):   |
| Mineral Consultation Area                    | % Overlap with Site Boundary (if any):   |
|  |  |
| River  | Distance: 985m   |
|  | % Overlap with Site Boundary (if any):   |
| Source Protection Zone                       | % Overlap with Site Boundary (if any): No overlap with Source Protection Zones       |
| COMMUNITY WELLBEING                          |  |
| Employment Site                              | Distance: 5912m - Roseland   |
|  | % Overlap with Site Boundary (if any):   |
| Primary Service - Shop                       | Distance: 2471m  |
|  | No. of Shops within Site Boundary (if any): 0  |
| Primary Service – Primary School             | Distance: 2481m  |
|  | No. of Primary Schools within Site Boundary (if any): 0                              |
| Primary Service – Secondary School/College   | Distance: 4363m  |
|  | No. of Secondary Schools/Colleges within Site Boundary (if any): 0                   |
| Primary Service – Surgery                    | Distance: 4586m  |
|  | No. of Surgeries within Site Boundary (if any): 0                                    |
| Town Centre                                  | Distance: 4939m - Grantham Town Centre   |
|  | % Overlap with Site Boundary (if any):   |
| Open Space                                   | Distance: 2104m - Belton Lane  |
|  | % Overlap with Site Boundary (if any):   |
| TRANSPORTATION                               |  |
| Bus Route                                    | Distance: 108m   |
| Bus Stop                                     | Distance: 674m   |
|  | No. of Bus Stops within Site Boundary (if any): 0                                    |
| Train Station                                | Distance: 5908m  |
|  | No. of Train Stations within Site Boundary (if any): 0                               |
| Public Right of Way (PROW)                   | Distance: 495m - No name associated  |

### <u>SKPR-187</u>

Site Name Land at Somerby Hill, Grantham

Site Area (ha) 8.17



| Assessed Site                              | 100 0 100 200 300 400 500 m   |
|--|---|
| AIR QUALITY                                |   |
| Air Quality Management Area (AQMA)         | Distance: 988m - South Kesteven District Council No 6                       |
|  | % Overlap with Site Boundary (if any):                                      |
| BIODIVERSITY AND GEODIVERSITY              |   |
| Internationally Protected Site             | Distance: The nearest internationally protected site is more than 15km away |
|  | % Overlap with Site Boundary (if any):                                      |
| Site of Special Scientific Interest (SSSI) | Distance:2255m - Woodnook Valley  |
|  | % Overlap with Site Boundary (if any):                                      |
| Local Geological Site                      | Distance: 2034m - Little Ponton Quarry                                      |
|  | % Overlap with Site Boundary (if any):                                      |
| Regionally Important Geological Site       | Distance: 5593m - Harlaxton No 4 (Hungerton) Quarry                         |
|  | % Overlap with Site Boundary (if any):                                      |
| Local Wildlife Site                        | Distance: 919m - Aveling Barford's Industrial Site                          |
|  | % Overlap with Site Boundary (if any):                                      |
| Local Nature Reserve                       | Distance: The nearest LNR is more than 15km away                            |
|  | % Overlap with Site Boundary (if any):                                      |
| Ancient Woodland                           | Distance: 2594m - Ponton Park Wood  |
|  | % Overlap with Site Boundary (if any):                                      |
| Priority Habitat                           | Distance: 614m - Deciduous woodland   |
|  | % Overlap with Site Boundary (if any):                                      |
| HISTORIC ENVIRONMENT                       |   |
| Grade I Listed Building                    | Distance: 2095m - Grantham House  |
|  | No. of Grade I Listed Buildings within Site Boundary (if any): 0            |
| Grade II* Listed Building                  | Distance: 1172m - Harrowby Hall   |
|  | No. of Grade II* Listed Buildings within Site Boundary (if any): 0          |
| Grade II Listed Building                   | Distance: 451m - Officers' Mess, Former Raf Spitalgate                      |
|  | No. of Grade II Listed Buildings within Site Boundary (if any): 0           |
| Scheduled Monument                         | Distance: 2164m - Grantham market cross                                     |
|  | % Overlap with Site Boundary (if any):                                      |

| Public Right of Way (PROW)                   | Distance: 750m - Halls Hill   |
|--|---|
|  | No. of Train Stations within Site Boundary (if any): 0  |
| Train Station                                | Distance: 1797m   |
|  | No. of Bus Stops within Site Boundary (if any): 0   |
| Bus Stop                                     | Distance: 328m  |
| Bus Route                                    | Distance: 223m  |
| TRANSPORTATION                               |   |
|  | % Overlap with Site Boundary (if any):  |
| Open Space                                   | Distance: 552m - Bridge End Rd Allotments   |
|  | % Overlap with Site Boundary (if any):  |
| Town Centre                                  | Distance: 1559m - Grantham Town Centre  |
|  | No. of Surgeries within Site Boundary (if any): 0   |
| Primary Service – Surgery                    | Distance: 1507m   |
|  | No. of Secondary Schools/Colleges within Site Boundary (if any): 0  |
| Primary Service – Secondary School/College   | Distance: 1676m   |
|  | No. of Primary Schools within Site Boundary (if any): 0   |
| Primary Service – Primary School             | Distance: 994m  |
|  | No. of Shops within Site Boundary (if any): 0   |
| Primary Service - Shop                       | Distance: 1140m   |
|  | % Overlap with Site Boundary (if any):  |
| Employment Site                              | Distance: 1606m - SKLP323   |
| COMMUNITY WELLBEING                          |   |
|  | and/or 3  |
| Source Protection Zone                       | % Overlap with Site Boundary (if any):<br>% Overlap with Site Boundary (if any): Direct overlap with Source Protection Zones 2/2c |
|  | % Overlap with Site Boundary (if any):  |
| River  | Distance: 665m  |
| Mineral Consultation Area                    | % Overlap with Site Boundary (if any):  |
|  | Overlap)  |
| Mineral Safeguarding Area                    | % Overlap with Site Boundary (if any): Limestone Mineral Safeguarding Area (100%  |
| Agricultural Land Classification – Grade III | % Overlap with Site Boundary (if any): 100% - Overlap with Grade 3 Agricultural Land  |
| Agricultural Land Classification – Grade II  | % Overlap with Site Boundary (if any): No Overlap with Grade 2 Agricultural Land  |
| Agricultural Land Classification – Grade I   | % Overlap with Site Boundary (if any): No Overlap with Grade 1 Agricultural Land  |
| LAND, SOIL, AND WATER RESOURCES              |   |
|  | % Overlap with Site Boundary (if any):  |
| Flood Zone 3                                 | Distance: 678   |
|  | % Overlap with Site Boundary (if any):  |
| Flood Zone 2                                 | Distance: 638   |
|  | No. of TPO's within Site Boundary (if any): 0   |
| Tree Preservation Order (TPO)                | Distance: 625m - T18/0005-Grantham (Highfield House)  |
| LANDSCAPE                                    |   |
|  | % Overlap with Site Boundary (if any):  |
| Registered Park and Garden                   | Distance: 2808m - Belton House  |
|  | % Overlap with Site Boundary (if any):  |
| Conservation Area                            |   |

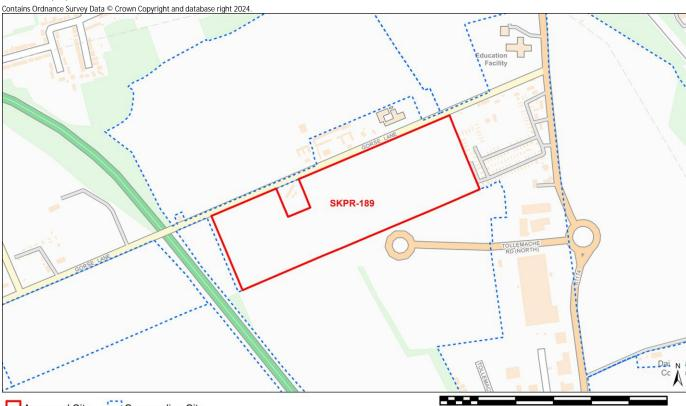
Notes: \* Distances from sites to constraints have been calculated from a single point at the centre of each site boundary \*\* % Overlaps and Point Counts have been generated using the full extent of the site boundary of each site

### <u>SKPR-189</u>

Site Name Gorse Lane, Grantham - East

Site Area (ha)

13.9



| Assessed Site                              | 100 0 100 200 300 400 500 m   |
|--|---|
| AIR QUALITY                                |   |
| Air Quality Management Area (AQMA)         | Distance: 1334m - South Kesteven District Council No 6                      |
|  | % Overlap with Site Boundary (if any):                                      |
| BIODIVERSITY AND GEODIVERSITY              |   |
| Internationally Protected Site             | Distance: The nearest internationally protected site is more than 15km away |
|  | % Overlap with Site Boundary (if any):                                      |
| Site of Special Scientific Interest (SSSI) | Distance:2340m - Woodnook Valley  |
|  | % Overlap with Site Boundary (if any):                                      |
| Local Geological Site                      | Distance: 1904m - Little Ponton Quarry                                      |
|  | % Overlap with Site Boundary (if any):                                      |
| Regionally Important Geological Site       | Distance: 3672m - Harlaxton No 4 (Hungerton) Quarry                         |
|  | % Overlap with Site Boundary (if any):                                      |
| Local Wildlife Site                        | Distance: 935m - Aveling Barford's Industrial Site                          |
|  | % Overlap with Site Boundary (if any):                                      |
| Local Nature Reserve                       | Distance: The nearest LNR is more than 15km away                            |
|  | % Overlap with Site Boundary (if any):                                      |
| Ancient Woodland                           | Distance: 1511m - Harlaxton Wood  |
|  | % Overlap with Site Boundary (if any):                                      |
| Priority Habitat                           | Distance: 441m - Deciduous woodland   |
|  | % Overlap with Site Boundary (if any):                                      |
| HISTORIC ENVIRONMENT                       |   |
| Grade I Listed Building                    | Distance: 1765m - Church Of St Guthlac                                      |
|  | No. of Grade I Listed Buildings within Site Boundary (if any): 0            |
| Grade II* Listed Building                  | Distance: 1983m - Pigeoncote At Little Ponton Hall                          |
|  | No. of Grade II* Listed Buildings within Site Boundary (if any): 0          |
| Grade II Listed Building                   | Distance: 996m - Malthouse  |
|  | No. of Grade II Listed Buildings within Site Boundary (if any): 0           |
| Scheduled Monument                         | Distance: 1289m - Bowl barrow 450m north west of St Guthlac's Church        |
|  | % Overlap with Site Boundary (if any):                                      |

| Conservation Area                            | Distance: 1669m - St Annes Conservation Area  |
|--|---|
|  | % Overlap with Site Boundary (if any):  |
| Registered Park and Garden                   | Distance: 1512m - Harlaxton Manor   |
|  | % Overlap with Site Boundary (if any):  |
| LANDSCAPE                                    |   |
| Tree Preservation Order (TPO)                | Distance: 124m - 148-Grantham (Spittlegate Farm)  |
|  | No. of TPO's within Site Boundary (if any): 0   |
|  |   |
| Flood Zone 2                                 | Distance: 1126  |
|  | % Overlap with Site Boundary (if any):  |
| Flood Zone 3                                 | Distance: 1129  |
|  | % Overlap with Site Boundary (if any):  |
| LAND, SOIL, AND WATER RESOURCES              |   |
| Agricultural Land Classification – Grade I   | % Overlap with Site Boundary (if any): No Overlap with Grade 1 Agricultural Land                    |
| Agricultural Land Classification – Grade II  | % Overlap with Site Boundary (if any): No Overlap with Grade 2 Agricultural Land                    |
| Agricultural Land Classification – Grade III | % Overlap with Site Boundary (if any): 100% - Overlap with Grade 3 Agricultural Land                |
| Mineral Safeguarding Area                    | % Overlap with Site Boundary (if any): Limestone Mineral Safeguarding Area (100%<br>Overlap)        |
| Mineral Consultation Area                    | % Overlap with Site Boundary (if any):  |
| River  | Distance: 1109m   |
|  | % Overlap with Site Boundary (if any):  |
| Source Protection Zone                       | % Overlap with Site Boundary (if any): Direct overlap with Source Protection Zones 2/2c<br>and/or 3 |
| COMMUNITY WELLBEING                          |   |
| Employment Site                              | Distance: 0m - SKLP323  |
|  | % Overlap with Site Boundary (if any): 100  |
| Primary Service - Shop                       | Distance: 1113m   |
|  | No. of Shops within Site Boundary (if any): 0   |
| Primary Service – Primary School             | Distance: 1557m   |
|  | No. of Primary Schools within Site Boundary (if any): 0   |
| Primary Service – Secondary School/College   | Distance: 1167m   |
|  | No. of Secondary Schools/Colleges within Site Boundary (if any): 0                                  |
| Primary Service – Surgery                    | Distance: 1624m   |
|  | No. of Surgeries within Site Boundary (if any): 0   |
| Town Centre                                  | Distance: 1751m - Grantham Town Centre  |
|  | % Overlap with Site Boundary (if any):  |
| Open Space                                   | Distance: 253m - Grantham Prep School   |
|  | % Overlap with Site Boundary (if any):  |
| TRANSPORTATION                               |   |
| Bus Route                                    | Distance: 563m  |
| Bus Stop                                     | Distance: 539m  |
|  | No. of Bus Stops within Site Boundary (if any): 0   |
| Train Station                                | Distance: 1541m   |
|  | No. of Train Stations within Site Boundary (if any): 0  |
| Public Right of Way (PROW)                   | Distance: 346m - No name associated   |

Notes: \* Distances from sites to constraints have been calculated from a single point at the centre of each site boundary \*\* % Overlaps and Point Counts have been generated using the full extent of the site boundary of each site

### <u>SKPR-190</u>

Site Name Gorse Lane, Grantham - West

Site Area (ha) 11.2 <u>Contains Ordnance Survey Data © Crown Copyright and database right 2024.</u>

| Contains Ordnance Survey Data © Crown Copyright and database right 20 | 24.   |
|---|---|
| Contains Ordnance Survey Data © Crown Copyright and database right 20 | SKPR-190  |
| Tudor   | X   |
| Assessed Site   | 100 0 100 200 300 400 500 m   |
| AIR QUALITY   |   |
| Air Quality Management Area (AQMA)                                    | Distance: 1893m - South Kesteven District Council No 6  |
|   | % Overlap with Site Boundary (if any):  |
| BIODIVERSITY AND GEODIVERSITY   |   |
| Internationally Protected Site  | Distance: The nearest internationally protected site is more than 15km away                       |
| Site of Special Scientific Interest (SSSI)                            | % Overlap with Site Boundary (if any):<br>Distance:2812m - Woodnook Valley                        |
|   | % Overlap with Site Boundary (if any):  |
| Local Geological Site   | Distance: 2396m - Little Ponton Quarry  |
|   | % Overlap with Site Boundary (if any):  |
| Regionally Important Geological Site                                  | Distance: 3018m - Harlaxton No 4 (Hungerton) Quarry   |
|   | % Overlap with Site Boundary (if any):  |
| Local Wildlife Site   | Distance: 772m - Harlaxton Wood   |
|   | % Overlap with Site Boundary (if any):  |
| Local Nature Reserve  | Distance: The nearest LNR is more than 15km away  |
|   | % Overlap with Site Boundary (if any):  |
| Ancient Woodland  | Distance: 772m - Harlaxton Wood   |
|   | % Overlap with Site Boundary (if any):  |
| Priority Habitat  | Distance: 264m - Deciduous woodland   |
|   | % Overlap with Site Boundary (if any):  |
| HISTORIC ENVIRONMENT  |   |
| Grade I Listed Building   | Distance: 1652m - Harlaxton Manor   |
|   | No. of Grade I Listed Buildings within Site Boundary (if any): 0                                  |
| Grade II* Listed Building   | Distance: 1644m - Baroque Terrace Fountain And Statues 25 Metres South East Of<br>Harlaxton Manor |
|   | No. of Grade II* Listed Buildings within Site Boundary (if any): 0                                |
| Grade II Listed Building  | Distance: 1344m - Malthouse   |
|   | No. of Grade II Listed Buildings within Site Boundary (if any): 0                                 |
| Scheduled Monument  | Distance: 1630m - Bowl barrow 450m north west of St Guthlac's Church                              |

| 1  |  |
|--|--|
|  | % Overlap with Site Boundary (if any):   |
| Conservation Area                            | Distance: 2191m - Grantham Conservation Area   |
|  | % Overlap with Site Boundary (if any):   |
| Registered Park and Garden                   | Distance: 772m - Harlaxton Manor   |
|  | % Overlap with Site Boundary (if any):   |
| LANDSCAPE                                    |  |
| Tree Preservation Order (TPO)                | Distance: 656m - 228- Grantham Denton Avenue   |
|  | No. of TPO's within Site Boundary (if any): 0  |
|  |  |
| Flood Zone 2                                 | Distance: 995  |
|  | % Overlap with Site Boundary (if any):   |
| Flood Zone 3                                 | Distance: 1071   |
|  | % Overlap with Site Boundary (if any):   |
| LAND, SOIL, AND WATER RESOURCES              |  |
| Agricultural Land Classification – Grade I   | % Overlap with Site Boundary (if any): No Overlap with Grade 1 Agricultural Land                 |
| Agricultural Land Classification – Grade II  | % Overlap with Site Boundary (if any): 88% - Overlap with Grade 2 Agricultural Land              |
| Agricultural Land Classification – Grade III | % Overlap with Site Boundary (if any): 12% - Overlap with Grade 3 Agricultural Land              |
| Mineral Safeguarding Area                    | % Overlap with Site Boundary (if any): Limestone Mineral Safeguarding Area (100%<br>Overlap)     |
| Mineral Consultation Area                    | % Overlap with Site Boundary (if any): 100   |
| River  | Distance: 1100m  |
|  | % Overlap with Site Boundary (if any):   |
| Source Protection Zone                       | % Overlap with Site Boundary (if any): Direct overlap with Source Protection Zones 2/2c and/or 3 |
| COMMUNITY WELLBEING                          |  |
| Employment Site                              | Distance: 0m - SKLP323   |
|  | % Overlap with Site Boundary (if any): 100   |
| Primary Service - Shop                       | Distance: 1246m  |
|  | No. of Shops within Site Boundary (if any): 0  |
| Primary Service – Primary School             | Distance: 1718m  |
|  | No. of Primary Schools within Site Boundary (if any): 0  |
| Primary Service – Secondary School/College   | Distance: 928m   |
|  | No. of Secondary Schools/Colleges within Site Boundary (if any): 0                               |
| Primary Service – Surgery                    | Distance: 1618m  |
|  | No. of Surgeries within Site Boundary (if any): 0  |
| Town Centre                                  | Distance: 2166m - Grantham Town Centre   |
|  | % Overlap with Site Boundary (if any):   |
| Open Space                                   | Distance: 122m - Grantham Cc Gorse Lane  |
|  | % Overlap with Site Boundary (if any):   |
| TRANSPORTATION                               |  |
| Bus Route                                    | Distance: 1024m  |
| Bus Stop                                     | Distance: 1038m  |
|  | No. of Bus Stops within Site Boundary (if any): 0  |
| Train Station                                | Distance: 1918m  |
|  | No. of Train Stations within Site Boundary (if any): 0   |
| Public Right of Way (PROW)                   | Distance: 267m - No name associated  |

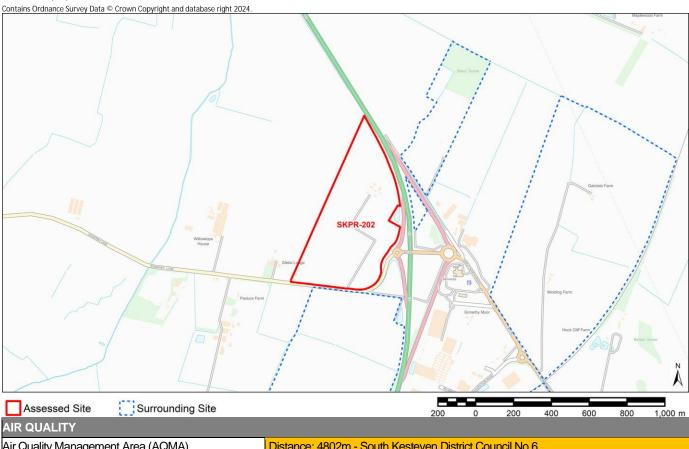
Notes: \* Distances from sites to constraints have been calculated from a single point at the centre of each site boundary

\*\* % Overlaps and Point Counts have been generated using the full extent of the site boundary of each site

Site Name Land at Gonerby Lane, Gonerby Moor

Site Area (ha)

na) 29



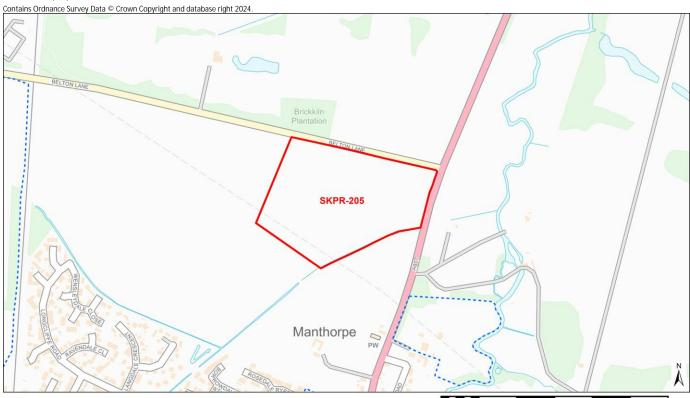
| Air Quality Management Area (AQMA)         | Distance: 4802m - South Kesteven District Council No 6                      |
|--|---|
|  | % Overlap with Site Boundary (if any):                                      |
| BIODIVERSITY AND GEODIVERSITY              |   |
| Internationally Protected Site             | Distance: The nearest internationally protected site is more than 15km away |
|  | % Overlap with Site Boundary (if any):                                      |
| Site of Special Scientific Interest (SSSI) | Distance:1113m - Allington Meadows  |
|  | % Overlap with Site Boundary (if any):                                      |
| Local Geological Site                      | Distance: 8910m - Little Ponton Quarry                                      |
|  | % Overlap with Site Boundary (if any):                                      |
| Regionally Important Geological Site       | Distance: 9241m - Harlaxton No 4 (Hungerton) Quarry                         |
|  | % Overlap with Site Boundary (if any):                                      |
| Local Wildlife Site                        | Distance: 2813m - Marston Grassland and Marsh                               |
|  | % Overlap with Site Boundary (if any):                                      |
| Local Nature Reserve                       | Distance: The nearest LNR is more than 15km away                            |
|  | % Overlap with Site Boundary (if any):                                      |
| Ancient Woodland                           | Distance: 5292m - Harlaxton Clays Wood                                      |
|  | % Overlap with Site Boundary (if any):                                      |
| Priority Habitat                           | Distance: 850m - Deciduous woodland   |
|  | % Overlap with Site Boundary (if any):                                      |
| HISTORIC ENVIRONMENT                       |   |
| Grade I Listed Building                    | Distance: 2522m - Church Of St Sebastian                                    |
|  | No. of Grade I Listed Buildings within Site Boundary (if any): 0            |
| Grade II* Listed Building                  | Distance: 2723m - Old Manor House   |
| -  | No. of Grade II* Listed Buildings within Site Boundary (if any): 0          |
| Grade II Listed Building                   | Distance: 2127m - Sutton House  |
| -  | No. of Grade II Listed Buildings within Site Boundary (if any): 0           |
| Scheduled Monument                         | Distance: 2637m - Allington village cross                                   |
|  | % Overlap with Site Boundary (if any):                                      |

| Conservation Area                            | Distance: 2081m - Great Gonerby Conservation Area                                    |
|--|--|
|  | % Overlap with Site Boundary (if any):   |
| Registered Park and Garden                   | Distance: 3594m - Marston Hall   |
|  | % Overlap with Site Boundary (if any):   |
| LANDSCAPE                                    |  |
| Tree Preservation Order (TPO)                | Distance: 2168m - 231- Great Gonerby Green Street                                    |
|  | No. of TPO's within Site Boundary (if any): 0  |
|  |  |
| Flood Zone 2                                 | Distance: 913  |
|  | % Overlap with Site Boundary (if any):   |
| Flood Zone 3                                 | Distance: 913  |
|  | % Overlap with Site Boundary (if any):   |
| LAND, SOIL, AND WATER RESOURCES              |  |
| Agricultural Land Classification – Grade I   | % Overlap with Site Boundary (if any): No Overlap with Grade 1 Agricultural Land     |
| Agricultural Land Classification – Grade II  | % Overlap with Site Boundary (if any): No Overlap with Grade 2 Agricultural Land     |
| Agricultural Land Classification – Grade III | % Overlap with Site Boundary (if any): 100% - Overlap with Grade 3 Agricultural Land |
| Mineral Safeguarding Area                    | % Overlap with Site Boundary (if any):   |
| Mineral Consultation Area                    | % Overlap with Site Boundary (if any):   |
|  |  |
| River  | Distance: 898m   |
|  | % Overlap with Site Boundary (if any):   |
| Source Protection Zone                       | % Overlap with Site Boundary (if any): No overlap with Source Protection Zones       |
| COMMUNITY WELLBEING                          |  |
| Employment Site                              | Distance: 5801m - Roseland   |
|  | % Overlap with Site Boundary (if any):   |
| Primary Service - Shop                       | Distance: 2402m  |
|  | No. of Shops within Site Boundary (if any): 0  |
| Primary Service – Primary School             | Distance: 2321m  |
|  | No. of Primary Schools within Site Boundary (if any): 0                              |
| Primary Service – Secondary School/College   | Distance: 4337m  |
|  | No. of Secondary Schools/Colleges within Site Boundary (if any): 0                   |
| Primary Service – Surgery                    | Distance: 4551m  |
|  | No. of Surgeries within Site Boundary (if any): 0                                    |
| Town Centre                                  | Distance: 4869m - Grantham Town Centre   |
|  | % Overlap with Site Boundary (if any):   |
| Open Space                                   | Distance: 2059m - Belton Lane  |
|  | % Overlap with Site Boundary (if any):   |
| TRANSPORTATION                               |  |
|  |  |
| Bus Route                                    | Distance: 355m   |
|  | Distance: 355m<br>Distance: 700m   |
| Bus Route<br>Bus Stop                        | Distance: 700m   |
| Bus Stop                                     |  |
|  | Distance: 700m<br>No. of Bus Stops within Site Boundary (if any): 0                  |

Site Name Land at Belton Lane, Manthorpe

9.5

Site Area (ha)

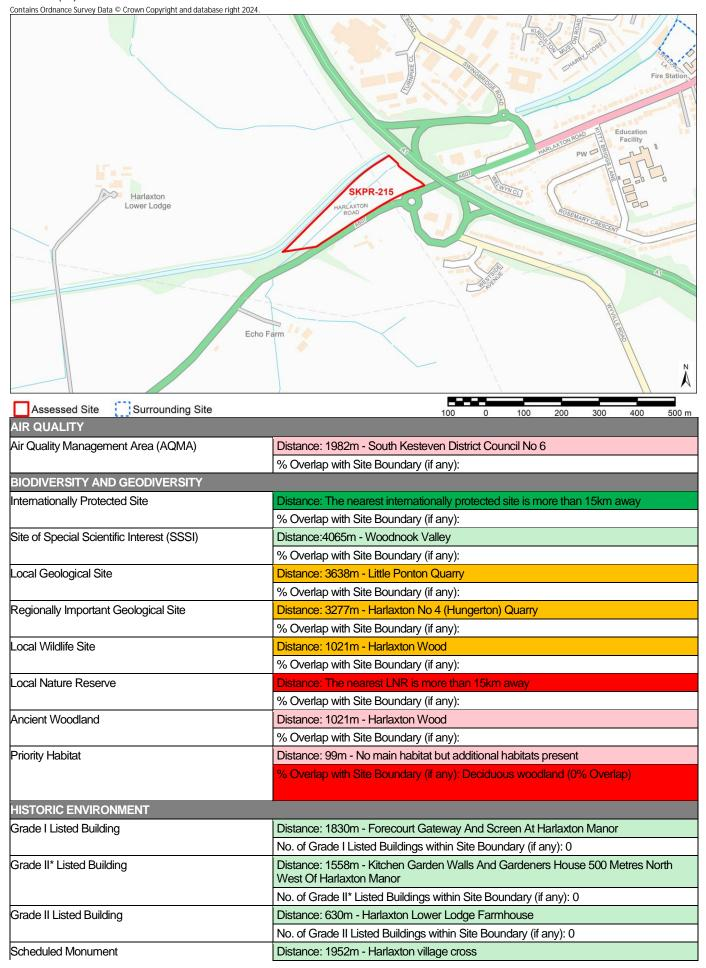


| Assessed Site                              | 100 0 100 200 300 400 500 m   |
|--|---|
| AIR QUALITY                                |   |
| Air Quality Management Area (AQMA)         | Distance: 1768m - South Kesteven District Council No 6                      |
|  | % Overlap with Site Boundary (if any):                                      |
| BIODIVERSITY AND GEODIVERSITY              |   |
| Internationally Protected Site             | Distance: The nearest internationally protected site is more than 15km away |
|  | % Overlap with Site Boundary (if any):                                      |
| Site of Special Scientific Interest (SSSI) | Distance:4990m - Allington Meadows  |
|  | % Overlap with Site Boundary (if any):                                      |
| Local Geological Site                      | Distance: 5708m - Little Ponton Quarry                                      |
|  | % Overlap with Site Boundary (if any):                                      |
| Regionally Important Geological Site       | Distance: 7896m - Harlaxton No 4 (Hungerton) Quarry                         |
|  | % Overlap with Site Boundary (if any):                                      |
| Local Wildlife Site                        | Distance: 237m - Belton Park and Golf Course                                |
|  | % Overlap with Site Boundary (if any):                                      |
| Local Nature Reserve                       | Distance: The nearest LNR is more than 15km away                            |
|  | % Overlap with Site Boundary (if any):                                      |
| Ancient Woodland                           | Distance: 3756m - Minnetts Wood   |
|  | % Overlap with Site Boundary (if any):                                      |
| Priority Habitat                           | Distance: 165m - Deciduous woodland   |
|  | % Overlap with Site Boundary (if any):                                      |
| HISTORIC ENVIRONMENT                       |   |
| Grade I Listed Building                    | Distance: 800m - South Gates To Belton Park                                 |
|  | No. of Grade I Listed Buildings within Site Boundary (if any): 0            |
| Grade II* Listed Building                  | Distance: 516m - The Mill   |
|  | No. of Grade II* Listed Buildings within Site Boundary (if any): 0          |
| Grade II Listed Building                   | Distance: 370m - Old Rectory  |
|  | No. of Grade II Listed Buildings within Site Boundary (if any): 0           |
| Scheduled Monument                         | Distance: 2404m - Grantham market cross                                     |
|  | % Overlap with Site Boundary (if any):                                      |

| Conservation Area                            | Distance: 306m - Manthorpe Conservation Area   |
|--|--|
|  | % Overlap with Site Boundary (if any):   |
| Registered Park and Garden                   | Distance: 479m - Belton House  |
|  | % Overlap with Site Boundary (if any):   |
| LANDSCAPE                                    |  |
| Tree Preservation Order (TPO)                | Distance: 145m - TPO-401   |
|  | No. of TPO's within Site Boundary (if any): 0  |
|  |  |
| Flood Zone 2                                 | Distance: 217  |
|  | % Overlap with Site Boundary (if any): 0   |
| Flood Zone 3                                 | Distance: 226  |
|  | % Overlap with Site Boundary (if any):   |
| LAND, SOIL, AND WATER RESOURCES              |  |
| Agricultural Land Classification – Grade I   | % Overlap with Site Boundary (if any): No Overlap with Grade 1 Agricultural Land   |
| Agricultural Land Classification – Grade II  | % Overlap with Site Boundary (if any): No Overlap with Grade 2 Agricultural Land   |
| Agricultural Land Classification – Grade III | % Overlap with Site Boundary (if any): 100% - Overlap with Grade 3 Agricultural Land                                     |
| Mineral Safeguarding Area                    | % Overlap with Site Boundary (if any):   |
| Mineral Consultation Area                    | % Overlap with Site Boundary (if any):   |
| River  | Distance: 391m   |
| Rivei  |  |
| Source Protection Zone                       | % Overlap with Site Boundary (if any):<br>% Overlap with Site Boundary (if any): No overlap with Source Protection Zones |
|  | 76 Overlap with Site Boundary (ii any). No overlap with Source Protection Zones  |
| COMMUNITY WELLBEING                          |  |
| Employment Site                              | Distance: 4372m - SKLP323  |
|  | % Overlap with Site Boundary (if any):   |
| Primary Service - Shop                       | Distance: 1122m  |
|  | No. of Shops within Site Boundary (if any): 0  |
| Primary Service – Primary School             | Distance: 922m   |
|  | No. of Primary Schools within Site Boundary (if any): 0  |
| Primary Service – Secondary School/College   | Distance: 1311m  |
|  | No. of Secondary Schools/Colleges within Site Boundary (if any): 0   |
| Primary Service – Surgery                    | Distance: 1538m  |
|  | No. of Surgeries within Site Boundary (if any): 0  |
| Town Centre                                  | Distance: 2145m - Grantham Town Centre   |
|  | % Overlap with Site Boundary (if any):   |
| Open Space                                   | Distance: 296m - Parish Church   |
|  | % Overlap with Site Boundary (if any):   |
| TRANSPORTATION                               |  |
| Bus Route                                    | Distance: 230m   |
| Bus Stop                                     | Distance: 384m   |
|  | No. of Bus Stops within Site Boundary (if any): 0  |
| Train Station                                | Distance: 3114m  |
|  | No. of Train Stations within Site Boundary (if any): 0   |
| Public Right of Way (PROW)                   | Distance: 432m - West of Manthorpe SK93 NW   |

Site Name Land at Mow Beck, Grantham

Site Area (ha) 2.86



|  | % Overlap with Site Boundary (if any):  |
|--|---|
| Conservation Area                            | Distance: 1689m - Harlaxton Conservation Area                                       |
|  | % Overlap with Site Boundary (if any):  |
| Registered Park and Garden                   | Distance: 708m - Harlaxton Manor  |
|  | % Overlap with Site Boundary (if any):  |
| LANDSCAPE                                    |   |
| Tree Preservation Order (TPO)                | Distance: 790m - 154- Grantham Mow Beck   |
|  | No. of TPO's within Site Boundary (if any): 0                                       |
|  |   |
| Flood Zone 2                                 | Distance: 230   |
|  | % Overlap with Site Boundary (if any):  |
| Flood Zone 3                                 | Distance: 230   |
|  | % Overlap with Site Boundary (if any):  |
| LAND, SOIL, AND WATER RESOURCES              |   |
| Agricultural Land Classification – Grade I   | % Overlap with Site Boundary (if any): No Overlap with Grade 1 Agricultural Land    |
| Agricultural Land Classification – Grade II  | % Overlap with Site Boundary (if any): No Overlap with Grade 2 Agricultural Land    |
| Agricultural Land Classification – Grade III | % Overlap with Site Boundary (if any): 92% - Overlap with Grade 3 Agricultural Land |
| Mineral Safeguarding Area                    | % Overlap with Site Boundary (if any): Limestone Mineral Safeguarding Area (100%    |
|  | Overlap)  |
| Mineral Consultation Area                    | % Overlap with Site Boundary (if any):  |
| River  | Distance: 57m   |
|  | % Overlap with Site Boundary (if any):  |
| Source Protection Zone                       | % Overlap with Site Boundary (if any): No overlap with Source Protection Zones      |
| COMMUNITY WELLBEING                          |   |
| Employment Site                              | Distance: 1067m - SKLP323   |
|  | % Overlap with Site Boundary (if any):  |
| Primary Service - Shop                       | Distance: 685m  |
|  | No. of Shops within Site Boundary (if any): 0                                       |
| Primary Service – Primary School             | Distance: 772m  |
|  | No. of Primary Schools within Site Boundary (if any): 0                             |
| Primary Service – Secondary School/College   | Distance: 713m  |
|  | No. of Secondary Schools/Colleges within Site Boundary (if any): 0                  |
| Primary Service – Surgery                    | Distance: 567m  |
|  | No. of Surgeries within Site Boundary (if any): 0                                   |
| Town Centre                                  | Distance: 1995m - Grantham Town Centre  |
|  | % Overlap with Site Boundary (if any):  |
| Open Space                                   | Distance: 479m - Alongside Canal/Earlesfield Lane                                   |
|  | % Overlap with Site Boundary (if any):  |
| TRANSPORTATION                               |   |
| Bus Route                                    | Distance: 56m   |
| Bus Stop                                     | Distance: 637m  |
|  | No. of Bus Stops within Site Boundary (if any): 0                                   |
| Train Station                                | Distance: 1946m   |
|  | No. of Train Stations within Site Boundary (if any): 0                              |
| Public Right of Way (PROW)                   | Distance: 202m - W of Grantham  |

Notes: \* Distances from sites to constraints have been calculated from a single point at the centre of each site boundary

\*\* % Overlaps and Point Counts have been generated using the full extent of the site boundary of each site

# <u>SKPR-220</u>

Site Name

Site Area (ha) 11.0

| Site Area (ha) 11.04<br>Contains Ordnance Survey Data © Crown Copyright and database right 202 | 4.   |
|--|--|
| Earlesfield  | SKPR-220<br>KKPR-220<br>KKPR-220<br>KKPR-220<br>KKPR-220<br>KKPR-220<br>KKPR-220<br>KKPR-220<br>KKPR-220<br>KKPR-220<br>KKPR-220<br>KKPR-220<br>KKPR-220<br>KKPR-220<br>KKPR-220<br>KKPR-220<br>KKPR-220<br>KKPR-220<br>KKPR-220<br>KKPR-220<br>KKPR-220<br>KKPR-220<br>KKPR-220<br>KKPR-220<br>KKPR-220<br>KKPR-220<br>KKPR-220<br>KKPR-220<br>KKPR-220<br>KKPR-220<br>KKPR-220<br>KKPR-220<br>KKPR-220<br>KKPR-220<br>KKPR-220<br>KKPR-220<br>KKPR-220<br>KKPR-220<br>KKPR-220<br>KKPR-220<br>KKPR-220<br>KKPR-220<br>KKPR-220<br>KKPR-220<br>KKPR-220<br>KKPR-220<br>KKPR-220<br>KKPR-220<br>KKPR-220<br>KKPR-220<br>KKPR-220<br>KKPR-220<br>KKPR-220<br>KKPR-220<br>KKPR-220<br>KKPR-220<br>KKPR-220<br>KKPR-220<br>KKPR-220<br>KKPR-220<br>KKPR-220<br>KKPR-220<br>KKPR-220<br>KKPR-220<br>KKPR-220<br>KKPR-220<br>KKPR-220<br>KKPR-220<br>KKPR-220<br>KKPR-220<br>KKPR-220<br>KKPR-220<br>KKPR-220<br>KKPR-220<br>KKPR-220<br>KKPR-220<br>KKPR-220<br>KKPR-220<br>KKPR-220<br>KKPR-220<br>KKPR-220<br>KKPR-220<br>KKPR-220<br>KKPR-220<br>KKPR-220<br>KKPR-220<br>KKPR-220<br>KKPR-220<br>KKPR-220<br>KKPR-220<br>KKPR-220<br>KKPR-220<br>KKPR-220<br>KKPR-220<br>KKPR-220<br>KKPR-220<br>KKPR-220<br>KKPR-220<br>KKPR-220<br>KKPR-220<br>KKPR-220<br>KKPR-220<br>KKPR-220<br>KKPR-220<br>KKPR-220<br>KKPR-220<br>KKPR-220<br>KKPR-220<br>KKPR-220<br>KKPR-220<br>KKPR-220<br>KKPR-220<br>KKPR-220<br>KKPR-220<br>KKPR-220<br>KKPR-220<br>KKPR-220<br>KKPR-220<br>KKPR-220<br>KKPR-220<br>KKPR-220<br>KKPR-220<br>KKPR-220<br>KKPR-220<br>KKPR-220<br>KKPR-220<br>KKPR-220<br>KKPR-220<br>KKPR-220<br>KKPR-220<br>KKPR-220<br>KKPR-220<br>KKPR-220<br>KKPR-220<br>KKPR-220<br>KKPR-220<br>KKPR-220<br>KKPR-220<br>KKPR-220<br>KKPR-220<br>KKPR-220<br>KKPR-220<br>KKPR-220<br>KKPR-220<br>KKPR-220<br>KKPR-220<br>KKPR-220<br>KKPR-220<br>KKPR-220<br>KKPR-220<br>KKPR-220<br>KKPR-220<br>KKPR-220<br>KKPR-220<br>KKPR-220<br>KKPR-220<br>KKPR-220<br>KKPR-220<br>KKPR-220<br>KKPR-220<br>KKPR-220<br>KKPR-220<br>KKPR-220<br>KKPR-220<br>KKPR-220<br>KKPR-220<br>KKPR-220<br>KKPR-220<br>KKPR-20<br>KKPR-20<br>KKPR-20<br>KKPR-20<br>KKPR-20<br>KKPR-20<br>KKPR-20<br>KKPR-20<br>KKPR-20<br>KKPR-20<br>KKPR-20<br>KKPR-20<br>KKPR-20<br>KKPR-20<br>KKPR-20<br>KKPR-20<br>KKPR-20<br>KKPR-20<br>KKPR-20<br>KKPR-20<br>KKPR-20<br>KKPR-20<br>KKPR-20<br>KKPR-20<br>KKPR-20<br>KKPR-20<br>KKPR-20<br>KKPR-20<br>KKPR-20<br>KKPR-20<br>KKPR-20<br>KKPR-20<br>KKPR-20<br>KKPR-20<br>KKPR-20<br>KKPR-20<br>KKPR-20<br>KKPR-20<br>KKPR-20<br>KKPR-20<br>KKPR-20<br>KKPR-20<br>KKPR-20<br>KKPR-20<br>KKPR-20<br>KKPR-20<br>KKPR-20<br>KKPR-20<br>KKPR-20<br>KKPR-20<br>KKPR-20<br>KKPR-20<br>KKPR-20<br>KKPR-20<br>KKPR-20<br>KKPR-20<br>KKPR-20<br>KKPR-20<br>KKPR-20<br>KKPR-20<br>KKPR-20<br>KKPR-20<br>KKPR-20<br>KKPR-20<br>KKPR-20<br>KKPR-20<br>KKPR-2 |
| A States   |  |
| Assessed Site  | 200 0 200 400 600 800 1,000 m  |
| AIR QUALITY  |  |
| Air Quality Management Area (AQMA)   | Distance: 754m - South Kesteven District Council No 6  |
|  | % Overlap with Site Boundary (if any):   |
| BIODIVERSITY AND GEODIVERSITY  |  |
| Internationally Protected Site   | Distance: The nearest internationally protected site is more than 15km away<br>% Overlap with Site Boundary (if any):  |
| Site of Special Scientific Interest (SSSI)   | Distance:2470m - Woodnook Valley   |
|  | % Overlap with Site Boundary (if any):   |
| Local Geological Site  | Distance: 2042m - Little Ponton Quarry   |
|  | % Overlap with Site Boundary (if any):   |
| Regionally Important Geological Site   | Distance: 4248m - Harlaxton No 4 (Hungerton) Quarry  |
|  | % Overlap with Site Boundary (if any):   |
| Local Wildlife Site  | Distance: 384m - Aveling Barford's Industrial Site   |
|  | % Overlap with Site Boundary (if any):   |
| Local Nature Reserve   | Distance: The nearest LNR is more than 15km away   |
|  | % Overlap with Site Boundary (if any):   |
| Ancient Woodland   | Distance: 1997m - Harlaxton Wood   |
|  | % Overlap with Site Boundary (if any):   |
| Priority Habitat   | Distance: 230m - No main habitat but additional habitats present   |
|  | % Overlap with Site Boundary (if any): No main habitat but additional habitats present   |
|  | (0% Overlap)   |
|  |  |
| Grade I Listed Building  | Distance: 1824m - Angel And Royal Hotel  |
|  | No. of Grade I Listed Buildings within Site Boundary (if any): 0   |
| Crade II* Listed Building  | Distance: 1721m Coorro Hatal   |
| Grade II* Listed Building  | Distance: 1721m - George Hotel   |
|  | No. of Grade II* Listed Buildings within Site Boundary (if any): 0   |
| Grade II* Listed Building<br>Grade II Listed Building  | No. of Grade II* Listed Buildings within Site Boundary (if any): 0<br>Distance: 543m - Spittlegate Lodge   |
| Grade II Listed Building   | No. of Grade II* Listed Buildings within Site Boundary (if any): 0         Distance: 543m - Spittlegate Lodge         No. of Grade II Listed Buildings within Site Boundary (if any): 0  |
| -  | No. of Grade II* Listed Buildings within Site Boundary (if any): 0<br>Distance: 543m - Spittlegate Lodge   |

| Conservation Area                            | Distance: 1082m - St Annes Conservation Area   |
|--|--|
|  | % Overlap with Site Boundary (if any):   |
| Registered Park and Garden                   | Distance: 1997m - Harlaxton Manor  |
|  | % Overlap with Site Boundary (if any):   |
| LANDSCAPE                                    |  |
| Tree Preservation Order (TPO)                | Distance: 397m - 148-Grantham (Spittlegate Farm)   |
|  | No. of TPO's within Site Boundary (if any): 0  |
|  |  |
| Flood Zone 2                                 | Distance: 711  |
|  | % Overlap with Site Boundary (if any):   |
| Flood Zone 3                                 | Distance: 715  |
|  | % Overlap with Site Boundary (if any):   |
| LAND, SOIL, AND WATER RESOURCES              |  |
| Agricultural Land Classification – Grade I   | % Overlap with Site Boundary (if any): No Overlap with Grade 1 Agricultural Land                 |
| Agricultural Land Classification – Grade II  | % Overlap with Site Boundary (if any): No Overlap with Grade 2 Agricultural Land                 |
| Agricultural Land Classification – Grade III | % Overlap with Site Boundary (if any): 76% - Overlap with Grade 3 Agricultural Land              |
| Mineral Safeguarding Area                    | % Overlap with Site Boundary (if any): Limestone Mineral Safeguarding Area (100%<br>Overlap)     |
| Mineral Consultation Area                    | % Overlap with Site Boundary (if any):   |
| River  | Distance: 698m   |
|  | % Overlap with Site Boundary (if any):   |
| Source Protection Zone                       | % Overlap with Site Boundary (if any): Direct overlap with Source Protection Zones 2/2c and/or 3 |
| COMMUNITY WELLBEING                          |  |
| Employment Site                              | Distance: 289m - SKLP323   |
|  | % Overlap with Site Boundary (if any):   |
| Primary Service - Shop                       | Distance: 666m   |
|  | No. of Shops within Site Boundary (if any): 0  |
| Primary Service – Primary School             | Distance: 1126m  |
|  | No. of Primary Schools within Site Boundary (if any): 0  |
| Primary Service – Secondary School/College   | Distance: 1295m  |
|  | No. of Secondary Schools/Colleges within Site Boundary (if any): 0                               |
| Primary Service – Surgery                    | Distance: 1088m  |
|  | No. of Surgeries within Site Boundary (if any): 0  |
| Town Centre                                  | Distance: 1223m - Grantham Town Centre   |
|  | % Overlap with Site Boundary (if any):   |
| Open Space                                   | Distance: 57m - Phoenix School   |
|  | % Overlap with Site Boundary (if any): 0   |
| TRANSPORTATION                               |  |
| Bus Route                                    | Distance: 229m   |
| Bus Stop                                     | Distance: 474m   |
|  | No. of Bus Stops within Site Boundary (if any): 0  |
| Train Station                                | Distance: 1084m  |
|  | No. of Train Stations within Site Boundary (if any): 0   |
| Public Right of Way (PROW)                   | Distance: 13m - Fp from Gorse Lane to the Back of Walton Gardens Legal Event Ord                 |

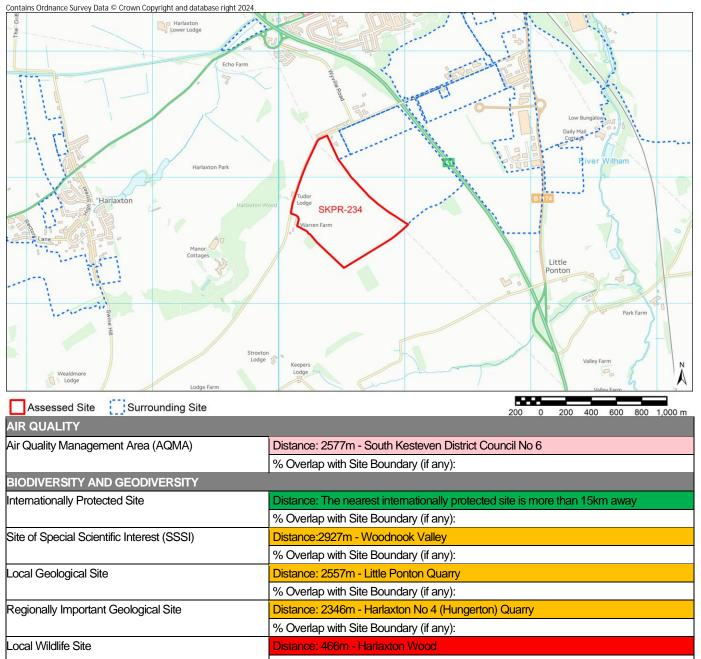
Notes: \* Distances from sites to constraints have been calculated from a single point at the centre of each site boundary \*\* % Overlaps and Point Counts have been generated using the full extent of the site boundary of each site

Site Name

Land to the south of Gorse Lane, Grantham

Site Area (ha)

45



|                           | % Overlap with Site Boundary (if any):   |
|---------------------------|--|
| Local Nature Reserve      | Distance: The nearest LNR is more than 15km away                               |
|                           | % Overlap with Site Boundary (if any):   |
| Ancient Woodland          | Distance: 465m - Harlaxton Wood  |
|                           | % Overlap with Site Boundary (if any):   |
| Priority Habitat          | Distance: 311m - Deciduous woodland  |
|                           | % Overlap with Site Boundary (if any): Deciduous woodland (0% Overlap)         |
| HISTORIC ENVIRONMENT      |  |
| Grade I Listed Building   | Distance: 1061m - Harlaxton Manor  |
|                           | No. of Grade I Listed Buildings within Site Boundary (if any): 0               |
| Grade II* Listed Building | Distance: 1039m - Baroque Terrace Fountain And Statues 25 Metres South East Of |

Harlaxton Manor

Grade II Listed Building

Distance: 1059m - Former Stables 70 Metres North West Of Harlaxton Manor And Adjoining Screen Wall No. of Grade II Listed Buildings within Site Boundary (if any): 0

No. of Grade II\* Listed Buildings within Site Boundary (if any): 0

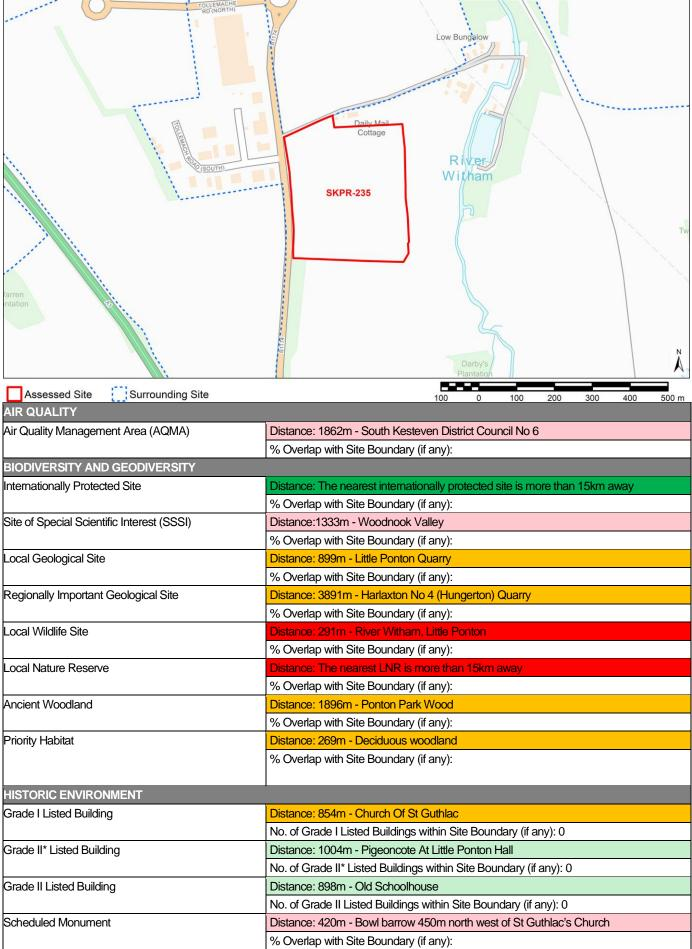
| Scheduled Monument                           | Distance: 1728m - Bowl barrow 450m north west of St Guthlac's Church                             |
|--|--|
|  | % Overlap with Site Boundary (if any):   |
| Conservation Area                            | Distance: 1877m - Harlaxton Conservation Area  |
|  | % Overlap with Site Boundary (if any):   |
| Registered Park and Garden                   | Distance: 466m - Harlaxton Manor   |
|  | % Overlap with Site Boundary (if any):   |
| LANDSCAPE                                    |  |
| Tree Preservation Order (TPO)                | Distance: 1309m - 228- Grantham Denton Avenue  |
|  | No. of TPO's within Site Boundary (if any): 0  |
|  |  |
| Flood Zone 2                                 | Distance: 1411   |
|  | % Overlap with Site Boundary (if any):   |
| Flood Zone 3                                 | Distance: 1548   |
|  | % Overlap with Site Boundary (if any):   |
| LAND, SOIL, AND WATER RESOURCES              |  |
| Agricultural Land Classification – Grade I   | % Overlap with Site Boundary (if any): No Overlap with Grade 1 Agricultural Land                 |
| Agricultural Land Classification – Grade II  | % Overlap with Site Boundary (if any): 17% - Overlap with Grade 2 Agricultural Land              |
| Agricultural Land Classification – Grade III | % Overlap with Site Boundary (if any): 83% - Overlap with Grade 3 Agricultural Land              |
| Mineral Safeguarding Area                    | % Overlap with Site Boundary (if any): Limestone Mineral Safeguarding Area (100%<br>Overlap)     |
| Mineral Consultation Area                    | % Overlap with Site Boundary (if any): 100   |
| River  | Distance: 1573m  |
|  | % Overlap with Site Boundary (if any):   |
| Source Protection Zone                       | % Overlap with Site Boundary (if any): Direct overlap with Source Protection Zones 2/2c and/or 3 |
| COMMUNITY WELLBEING                          |  |
| Employment Site                              | Distance: 236m - SKLP323   |
|  | % Overlap with Site Boundary (if any): 0   |
| Primary Service - Shop                       | Distance: 1880m  |
|  | No. of Shops within Site Boundary (if any): 0  |
| Primary Service – Primary School             | Distance: 1937m  |
|  | No. of Primary Schools within Site Boundary (if any): 0  |
| Primary Service – Secondary School/College   | Distance: 1499m  |
|  | No. of Secondary Schools/Colleges within Site Boundary (if any): 0                               |
| Primary Service – Surgery                    | Distance: 1958m  |
|  | No. of Surgeries within Site Boundary (if any): 0  |
| Town Centre                                  | Distance: 2850m - Grantham Town Centre   |
|  | % Overlap with Site Boundary (if any):   |
| Open Space                                   | Distance: 782m - Grantham Cc Gorse Lane  |
|  | % Overlap with Site Boundary (if any):   |
| TRANSPORTATION                               |  |
| Bus Route                                    | Distance: 1510m  |
| Bus Stop                                     | Distance: 1584m  |
|  | No. of Bus Stops within Site Boundary (if any): 0  |
| Train Station                                | Distance: 2607m  |
|  | No. of Train Stations within Site Boundary (if any): 0   |
| Public Right of Way (PROW)                   | Distance: 433m - Fp West of Little Ponton  |

Site Name

Land east of B1174 at Spittlegate Level, Grantham

Site Area (ha)





| Conservation Area   | Distance: 2150m - St Annes Conservation Area  |
|---|---|
|   | % Overlap with Site Boundary (if any):  |
| Registered Park and Garden  | Distance: 2201m - Harlaxton Manor   |
|   | % Overlap with Site Boundary (if any):  |
| LANDSCAPE   |   |
| Tree Preservation Order (TPO)   | Distance: 1058m - 148-Grantham (Spittlegate Farm)   |
|   | No. of TPO's within Site Boundary (if any): 0   |
|   |   |
| Flood Zone 2  | Distance: 270   |
|   | % Overlap with Site Boundary (if any):  |
| Flood Zone 3  | Distance: 277   |
|   | % Overlap with Site Boundary (if any):  |
| LAND, SOIL, AND WATER RESOURCES   |   |
| Agricultural Land Classification – Grade I  | % Overlap with Site Boundary (if any): No Overlap with Grade 1 Agricultural Land  |
| Agricultural Land Classification – Grade II   | % Overlap with Site Boundary (if any): No Overlap with Grade 2 Agricultural Land  |
| Agricultural Land Classification – Grade III  | % Overlap with Site Boundary (if any): 100% - Overlap with Grade 3 Agricultural Land  |
| Mineral Safeguarding Area   | % Overlap with Site Boundary (if any): Limestone Mineral Safeguarding Area (100%  |
|   | Overlap)  |
| Mineral Consultation Area   | % Overlap with Site Boundary (if any):  |
|   |   |
| River   | Distance: 273m  |
|   | % Overlap with Site Boundary (if any):  |
| Source Protection Zone  | % Overlap with Site Boundary (if any): Direct Overlap with Source Protection Zone 1   |
| COMMUNITY WELLBEING   |   |
| Employment Site   | Distance: 172m Cl/LD222   |
|   | Distance: 173m - SKLP323  |
|   | % Overlap with Site Boundary (if any):  |
| Primary Service - Shop  |   |
|   | % Overlap with Site Boundary (if any):  |
|   | % Overlap with Site Boundary (if any):<br>Distance: 1883m   |
| Primary Service - Shop  | % Overlap with Site Boundary (if any):         Distance: 1883m         No. of Shops within Site Boundary (if any): 0  |
| Primary Service - Shop  | % Overlap with Site Boundary (if any):         Distance: 1883m         No. of Shops within Site Boundary (if any): 0         Distance: 2144m  |
| Primary Service - Shop<br>Primary Service – Primary School  | % Overlap with Site Boundary (if any):         Distance: 1883m         No. of Shops within Site Boundary (if any): 0         Distance: 2144m         No. of Primary Schools within Site Boundary (if any): 0         Distance: 2171m  |
| Primary Service - Shop<br>Primary Service – Primary School  | % Overlap with Site Boundary (if any):         Distance: 1883m         No. of Shops within Site Boundary (if any): 0         Distance: 2144m         No. of Primary Schools within Site Boundary (if any): 0  |
| Primary Service - Shop<br>Primary Service – Primary School<br>Primary Service – Secondary School/College  | % Overlap with Site Boundary (if any):         Distance: 1883m         No. of Shops within Site Boundary (if any): 0         Distance: 2144m         No. of Primary Schools within Site Boundary (if any): 0         Distance: 2171m         No. of Secondary Schools/Colleges within Site Boundary (if any): 0         Distance: 2286m   |
| Primary Service - Shop<br>Primary Service – Primary School<br>Primary Service – Secondary School/College  | % Overlap with Site Boundary (if any):         Distance: 1883m         No. of Shops within Site Boundary (if any): 0         Distance: 2144m         No. of Primary Schools within Site Boundary (if any): 0         Distance: 2171m         No. of Secondary Schools/Colleges within Site Boundary (if any): 0   |
| Primary Service - Shop<br>Primary Service – Primary School<br>Primary Service – Secondary School/College<br>Primary Service – Surgery   | % Overlap with Site Boundary (if any):         Distance: 1883m         No. of Shops within Site Boundary (if any): 0         Distance: 2144m         No. of Primary Schools within Site Boundary (if any): 0         Distance: 2171m         No. of Secondary Schools/Colleges within Site Boundary (if any): 0         Distance: 2286m         No. of Surgeries within Site Boundary (if any): 0         Distance: 2424m - Grantham Town Centre  |
| Primary Service - Shop<br>Primary Service – Primary School<br>Primary Service – Secondary School/College<br>Primary Service – Surgery<br>Town Centre  | % Overlap with Site Boundary (if any):         Distance: 1883m         No. of Shops within Site Boundary (if any): 0         Distance: 2144m         No. of Primary Schools within Site Boundary (if any): 0         Distance: 2171m         No. of Secondary Schools/Colleges within Site Boundary (if any): 0         Distance: 2286m         No. of Surgeries within Site Boundary (if any): 0         Distance: 2424m - Grantham Town Centre         % Overlap with Site Boundary (if any):   |
| Primary Service - Shop<br>Primary Service – Primary School<br>Primary Service – Secondary School/College<br>Primary Service – Surgery   | % Overlap with Site Boundary (if any):         Distance: 1883m         No. of Shops within Site Boundary (if any): 0         Distance: 2144m         No. of Primary Schools within Site Boundary (if any): 0         Distance: 2171m         No. of Secondary Schools/Colleges within Site Boundary (if any): 0         Distance: 2286m         No. of Surgeries within Site Boundary (if any): 0         Distance: 2424m - Grantham Town Centre         % Overlap with Site Boundary (if any):         Distance: 1000m - Phoenix School  |
| Primary Service - Shop<br>Primary Service – Primary School<br>Primary Service – Secondary School/College<br>Primary Service – Surgery<br>Town Centre  | % Overlap with Site Boundary (if any):         Distance: 1883m         No. of Shops within Site Boundary (if any): 0         Distance: 2144m         No. of Primary Schools within Site Boundary (if any): 0         Distance: 2171m         No. of Secondary Schools/Colleges within Site Boundary (if any): 0         Distance: 2286m         No. of Surgeries within Site Boundary (if any): 0         Distance: 2424m - Grantham Town Centre         % Overlap with Site Boundary (if any):   |
| Primary Service - Shop<br>Primary Service – Primary School<br>Primary Service – Secondary School/College<br>Primary Service – Surgery<br>Town Centre<br>Open Space  | % Overlap with Site Boundary (if any):         Distance: 1883m         No. of Shops within Site Boundary (if any): 0         Distance: 2144m         No. of Primary Schools within Site Boundary (if any): 0         Distance: 2171m         No. of Secondary Schools/Colleges within Site Boundary (if any): 0         Distance: 2286m         No. of Surgeries within Site Boundary (if any): 0         Distance: 2424m - Grantham Town Centre         % Overlap with Site Boundary (if any):         Distance: 1000m - Phoenix School  |
| Primary Service - Shop<br>Primary Service – Primary School<br>Primary Service – Secondary School/College<br>Primary Service – Surgery<br>Town Centre<br>Open Space<br>TRANSPORTATION<br>Bus Route             | % Overlap with Site Boundary (if any):         Distance: 1883m         No. of Shops within Site Boundary (if any): 0         Distance: 2144m         No. of Primary Schools within Site Boundary (if any): 0         Distance: 2171m         No. of Secondary Schools/Colleges within Site Boundary (if any): 0         Distance: 2286m         No. of Surgeries within Site Boundary (if any): 0         Distance: 2424m - Grantham Town Centre         % Overlap with Site Boundary (if any):         Distance: 1000m - Phoenix School         % Overlap with Site Boundary (if any):   |
| Primary Service - Shop<br>Primary Service – Primary School<br>Primary Service – Secondary School/College<br>Primary Service – Surgery<br>Town Centre<br>Open Space<br>TRANSPORTATION                          | % Overlap with Site Boundary (if any):         Distance: 1883m         No. of Shops within Site Boundary (if any): 0         Distance: 2144m         No. of Primary Schools within Site Boundary (if any): 0         Distance: 2171m         No. of Secondary Schools/Colleges within Site Boundary (if any): 0         Distance: 2286m         No. of Surgeries within Site Boundary (if any): 0         Distance: 2424m - Grantham Town Centre         % Overlap with Site Boundary (if any):         Distance: 1000m - Phoenix School         % Overlap with Site Boundary (if any):         Distance: 164m         Distance: 774m   |
| Primary Service - Shop<br>Primary Service – Primary School<br>Primary Service – Secondary School/College<br>Primary Service – Surgery<br>Town Centre<br>Open Space<br>TRANSPORTATION<br>Bus Route<br>Bus Stop | % Overlap with Site Boundary (if any):         Distance: 1883m         No. of Shops within Site Boundary (if any): 0         Distance: 2144m         No. of Primary Schools within Site Boundary (if any): 0         Distance: 2171m         No. of Secondary Schools/Colleges within Site Boundary (if any): 0         Distance: 2286m         No. of Surgeries within Site Boundary (if any): 0         Distance: 2424m - Grantham Town Centre         % Overlap with Site Boundary (if any):         Distance: 1000m - Phoenix School         % Overlap with Site Boundary (if any):         Distance: 164m  |
| Primary Service - Shop<br>Primary Service – Primary School<br>Primary Service – Secondary School/College<br>Primary Service – Surgery<br>Town Centre<br>Open Space<br>TRANSPORTATION<br>Bus Route             | % Overlap with Site Boundary (if any):         Distance: 1883m         No. of Shops within Site Boundary (if any): 0         Distance: 2144m         No. of Primary Schools within Site Boundary (if any): 0         Distance: 2171m         No. of Secondary Schools/Colleges within Site Boundary (if any): 0         Distance: 2286m         No. of Surgeries within Site Boundary (if any): 0         Distance: 2424m - Grantham Town Centre         % Overlap with Site Boundary (if any):         Distance: 1000m - Phoenix School         % Overlap with Site Boundary (if any):         Distance: 164m         Distance: 774m         No. of Bus Stops within Site Boundary (if any): 0 |

Notes: \* Distances from sites to constraints have been calculated from a single point at the centre of each site boundary \*\* % Overlaps and Point Counts have been generated using the full extent of the site boundary of each site

# <u>SKPR-238</u>

Site Name Land north of Somerby Hill, west of PWOG Barracks

| Site Area (ha) 7   |   |
|--|---|
| Contains Ordnance Survey Data © Crown Copyright and database right 2024. |   |
|  |   |
|  |   |
|  |   |
|  |   |
| reation  |   |
| i i i i i i i i i i i i i i i i i i i                                    | COEDTHARBOURTANE  |
| DRIVE  |   |
| ROAD ROOM  |   |
| SUBAR CULENTER   |   |
| ROAD COLO LANG   | SKPR-238  |
| HARBE BEE UI SIDE DRIVE  |   |
| HILLON AN  |   |
|  |   |
|  |   |
|  |   |
| A52  |   |
| SOUTH MEADOW   |   |
| BROOM BY   |   |
| HOLLY CASE SALTERSFORD GROVE   |   |
|  |   |
|  |   |
| Assessed Site Surrounding Site   | 100 0 100 200 300 400 500 m   |
| Air Quality Management Area (AQMA)                                       | Distance: 1082m - South Kesteven District Council No 6                      |
|  | % Overlap with Site Boundary (if any):                                      |
| BIODIVERSITY AND GEODIVERSITY  |   |
| Internationally Protected Site   | Distance: The nearest internationally protected site is more than 15km away |
|  | % Overlap with Site Boundary (if any):                                      |
| Site of Special Scientific Interest (SSSI)                               | Distance:2442m - Woodnook Valley  |
|  | % Overlap with Site Boundary (if any):                                      |
| Local Geological Site  | Distance: 2253m - Little Ponton Quarry                                      |
|  | % Overlap with Site Boundary (if any):                                      |
| Regionally Important Geological Site                                     | Distance: 5828m - Harlaxton No 4 (Hungerton) Quarry                         |
|  | % Overlap with Site Boundary (if any):                                      |
| Local Wildlife Site  | Distance: 1109m - Aveling Barford's Industrial Site                         |
|  | % Overlap with Site Boundary (if any):                                      |
| Local Nature Reserve   | Distance: The nearest LNR is more than 15km away                            |
|  | % Overlap with Site Boundary (if any):                                      |
| Ancient Woodland   | Distance: 2768m - Ponton Park Wood  |
|  | % Overlap with Site Boundary (if any):                                      |
| Priority Habitat   | Distance: 535m - Deciduous woodland   |
|  | % Overlap with Site Boundary (if any):                                      |
|  |   |
| HISTORIC ENVIRONMENT   |   |
| Grade I Listed Building  | Distance: 2039m - Grantham House  |
| -  | No. of Grade I Listed Buildings within Site Boundary (if any): 0            |
| Grade II* Listed Building  | Distance: 922m - Harrowby Hall  |
|  | No. of Grade II* Listed Buildings within Site Boundary (if any): 0          |
| Grade II Listed Building   | Distance: 362m - Officers' Mess, Former Raf Spitalgate                      |
| Ŭ Ŭ  | No. of Grade II Listed Buildings within Site Boundary (if any): 0           |
| Scheduled Monument   | Distance: 2146m - Grantham market cross                                     |
|  | % Overlap with Site Boundary (if any):                                      |
|  |   |

| Conservation Area                            | Distance: 1023m - St Annes Conservation Area   |
|--|--|
|  | % Overlap with Site Boundary (if any):   |
| Registered Park and Garden                   | Distance: 2573m - Belton House   |
|  | % Overlap with Site Boundary (if any):   |
| LANDSCAPE                                    |  |
| Tree Preservation Order (TPO)                | Distance: 631m - T18/0005-Grantham (Highfield House)   |
|  | No. of TPO's within Site Boundary (if any): 0  |
|  |  |
| Flood Zone 2                                 | Distance: 815  |
|  | % Overlap with Site Boundary (if any):   |
| Flood Zone 3                                 | Distance: 846  |
|  | % Overlap with Site Boundary (if any):   |
| LAND, SOIL, AND WATER RESOURCES              |  |
| Agricultural Land Classification – Grade I   | % Overlap with Site Boundary (if any): No Overlap with Grade 1 Agricultural Land                 |
| Agricultural Land Classification – Grade II  | % Overlap with Site Boundary (if any): No Overlap with Grade 2 Agricultural Land                 |
| Agricultural Land Classification – Grade III | % Overlap with Site Boundary (if any): 88% - Overlap with Grade 3 Agricultural Land              |
| Mineral Safeguarding Area                    | % Overlap with Site Boundary (if any): Limestone Mineral Safeguarding Area (100%<br>Overlap)     |
| Mineral Consultation Area                    | % Overlap with Site Boundary (if any):   |
| River  | Distance: 830m   |
|  | % Overlap with Site Boundary (if any):   |
| Source Protection Zone                       | % Overlap with Site Boundary (if any): Direct overlap with Source Protection Zones 2/2c and/or 3 |
| COMMUNITY WELLBEING                          |  |
| Employment Site                              | Distance: 1830m - SKLP323  |
|  | % Overlap with Site Boundary (if any):   |
| Primary Service - Shop                       | Distance: 1237m  |
|  | No. of Shops within Site Boundary (if any): 0  |
| Primary Service – Primary School             | Distance: 1018m  |
|  | No. of Primary Schools within Site Boundary (if any): 0  |
| Primary Service – Secondary School/College   | Distance: 1583m  |
|  | No. of Secondary Schools/Colleges within Site Boundary (if any): 0                               |
| Primary Service – Surgery                    | Distance: 1551m  |
|  | No. of Surgeries within Site Boundary (if any): 0  |
| Town Centre                                  | Distance: 1578m - Grantham Town Centre   |
|  | % Overlap with Site Boundary (if any):   |
| Open Space                                   | Distance: 636m - Bridge End Rd Allotments  |
|  | % Overlap with Site Boundary (if any):   |
| TRANSPORTATION                               |  |
| Bus Route                                    | Distance: 471m   |
| Bus Stop                                     | Distance: 520m   |
|  | No. of Bus Stops within Site Boundary (if any): 0  |
| Train Station                                | Distance: 1862m  |
|  | No. of Train Stations within Site Boundary (if any): 0   |
| Public Right of Way (PROW)                   | Distance: 509m - Halls Hill  |

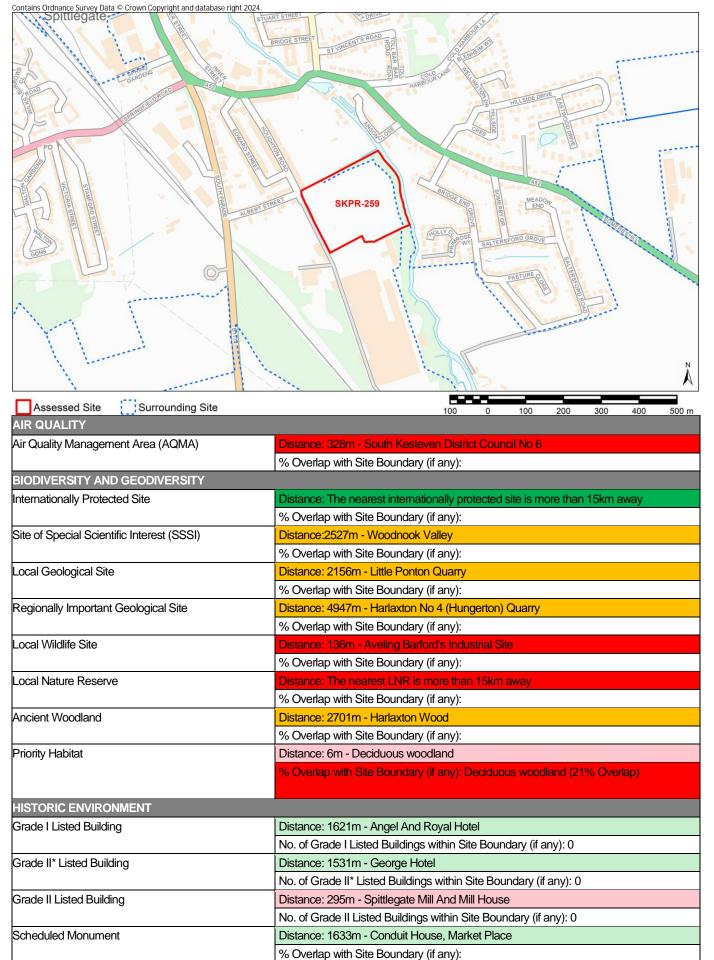
Notes: \* Distances from sites to constraints have been calculated from a single point at the centre of each site boundary \*\* % Overlaps and Point Counts have been generated using the full extent of the site boundary of each site

Site Name

Land southeast of Houghton Road Grantham

Site Area (ha)

4.45



| Conservation Area                            | Distance: 588m - St Annes Conservation Area   |
|--|---|
|  | % Overlap with Site Boundary (if any):  |
| Registered Park and Garden                   | Distance: 2701m - Harlaxton Manor   |
|  | % Overlap with Site Boundary (if any):  |
| LANDSCAPE                                    |   |
| Tree Preservation Order (TPO)                | Distance: 41m - TPO-371   |
|  | No. of TPO's within Site Boundary (if any): 1   |
|  |   |
| Flood Zone 2                                 | Distance: 111   |
|  | % Overlap with Site Boundary (if any): 4  |
| Flood Zone 3                                 | Distance: 113   |
|  | % Overlap with Site Boundary (if any): 2  |
| LAND, SOIL, AND WATER RESOURCES              |   |
| Agricultural Land Classification – Grade I   | % Overlap with Site Boundary (if any): No Overlap with Grade 1 Agricultural Land                    |
| Agricultural Land Classification – Grade II  | % Overlap with Site Boundary (if any): No Overlap with Grade 2 Agricultural Land                    |
| Agricultural Land Classification – Grade III | % Overlap with Site Boundary (if any): No Overlap with Grade 3 Agricultural Land                    |
| Mineral Safeguarding Area                    | % Overlap with Site Boundary (if any):  |
| Mineral Consultation Area                    | % Overlap with Site Boundary (if any):  |
| River  | Distance: 97m   |
|  | % Overlap with Site Boundary (if any): 9  |
| Source Protection Zone                       | % Overlap with Site Boundary (if any): Direct overlap with Source Protection Zones 2/2c<br>and/or 3 |
| COMMUNITY WELLBEING                          |   |
| Employment Site                              | Distance: 927m - SKLP323  |
|  | % Overlap with Site Boundary (if any):  |
| Primary Service - Shop                       | Distance: 421m  |
|  | No. of Shops within Site Boundary (if any): 0   |
| Primary Service – Primary School             | Distance: 570m  |
|  | No. of Primary Schools within Site Boundary (if any): 0   |
| Primary Service – Secondary School/College   | Distance: 1385m   |
|  | No. of Secondary Schools/Colleges within Site Boundary (if any): 0                                  |
| Primary Service – Surgery                    | Distance: 871m  |
|  | No. of Surgeries within Site Boundary (if any): 0   |
| Town Centre                                  | Distance: 985m - Grantham Town Centre   |
|  | % Overlap with Site Boundary (if any):  |
| Open Space                                   | Distance: 98m - Dysart Park   |
|  | % Overlap with Site Boundary (if any): 0  |
| TRANSPORTATION                               |   |
| Bus Route                                    | Distance: 242m  |
| Bus Stop                                     | Distance: 236m  |
|  | No. of Bus Stops within Site Boundary (if any): 0   |
| Train Station                                | Distance: 1081m   |
|  | No. of Train Stations within Site Boundary (if any): 0  |
| Public Right of Way (PROW)                   | Distance: 453m - Spittlegate to Little Ponton   |

# <u>SKPR-263</u>

Site Name Stornoway, Gorse Lane, Grantham, Lincs

| Site Name                     | Stornoway, Gorse Lane, Grantham, Lincs       |
|-------------------------------|--|
| Site Area (ha)                | 0.56   |
| Contains Ordnance Survey Data | © Crown Copyright and database right 2024.   |
|                               | Education Facility                           |
|                               | SKPR-263                                     |
|                               | COURS LIME                                   |
| 19                            |  |
| Assessed Site                 | Surrounding Site 100 0 100 200 300 400 500 m |
|                               |  |

| Assessed Sile                              | 100 0 100 200 300 400 500 m   |
|--|---|
| AIR QUALITY                                |   |
| Air Quality Management Area (AQMA)         | Distance: 1371m - South Kesteven District Council No 6                      |
|  | % Overlap with Site Boundary (if any):                                      |
| BIODIVERSITY AND GEODIVERSITY              |   |
| Internationally Protected Site             | Distance: The nearest internationally protected site is more than 15km away |
|  | % Overlap with Site Boundary (if any):                                      |
| Site of Special Scientific Interest (SSSI) | Distance:2467m - Woodnook Valley  |
|  | % Overlap with Site Boundary (if any):                                      |
| Local Geological Site                      | Distance: 2032m - Little Ponton Quarry                                      |
|  | % Overlap with Site Boundary (if any):                                      |
| Regionally Important Geological Site       | Distance: 3587m - Harlaxton No 4 (Hungerton) Quarry                         |
|  | % Overlap with Site Boundary (if any):                                      |
| Local Wildlife Site                        | Distance: 1037m - Aveling Barford's Industrial Site                         |
|  | % Overlap with Site Boundary (if any):                                      |
| Local Nature Reserve                       | Distance: The nearest LNR is more than 15km away                            |
|  | % Overlap with Site Boundary (if any):                                      |
| Ancient Woodland                           | Distance: 1383m - Harlaxton Wood  |
|  | % Overlap with Site Boundary (if any):                                      |
| Priority Habitat                           | Distance: 365m - Deciduous woodland   |
|  | % Overlap with Site Boundary (if any):                                      |
| HISTORIC ENVIRONMENT                       |   |
| Grade I Listed Building                    | Distance: 1862m - Church Of St Guthlac                                      |
|  | No. of Grade I Listed Buildings within Site Boundary (if any): 0            |
| Grade II* Listed Building                  | Distance: 2093m - Pigeoncote At Little Ponton Hall                          |
| Ğ  | No. of Grade II* Listed Buildings within Site Boundary (if any): 0          |
| Grade II Listed Building                   | Distance: 962m - Malthouse  |
|  | No. of Grade II Listed Buildings within Site Boundary (if any): 0           |
| Scheduled Monument                         | Distance: 1389m - Bowl barrow 450m north west of St Guthlac's Church        |
|  | % Overlap with Site Boundary (if any):                                      |

| Conservation Area                            | Distance: 1718m - St Annes Conservation Area   |
|--|--|
|  | % Overlap with Site Boundary (if any):   |
| Registered Park and Garden                   | Distance: 1384m - Harlaxton Manor  |
|  | % Overlap with Site Boundary (if any):   |
| LANDSCAPE                                    |  |
| Tree Preservation Order (TPO)                | Distance: 150m - 148-Grantham (Spittlegate Farm)   |
|  | No. of TPO's within Site Boundary (if any): 0  |
|  |  |
| Flood Zone 2                                 | Distance: 1084   |
|  | % Overlap with Site Boundary (if any):   |
| Flood Zone 3                                 | Distance: 1087   |
|  | % Overlap with Site Boundary (if any):   |
| LAND, SOIL, AND WATER RESOURCES              |  |
| Agricultural Land Classification – Grade I   | % Overlap with Site Boundary (if any): No Overlap with Grade 1 Agricultural Land             |
| Agricultural Land Classification – Grade II  | % Overlap with Site Boundary (if any): No Overlap with Grade 2 Agricultural Land             |
| Agricultural Land Classification – Grade III | % Overlap with Site Boundary (if any): 100% - Overlap with Grade 3 Agricultural Land         |
| Mineral Safeguarding Area                    | % Overlap with Site Boundary (if any): Limestone Mineral Safeguarding Area (100%<br>Overlap) |
| Mineral Consultation Area                    | % Overlap with Site Boundary (if any):   |
| River  | Distance: 1138m  |
|  | % Overlap with Site Boundary (if any):   |
| Source Protection Zone                       | % Overlap with Site Boundary (if any): Direct overlap with Source Protection Zones 2/2c      |
|  | and/or 3   |
| COMMUNITY WELLBEING                          |  |
| Employment Site                              | Distance: 32m - SKLP323  |
|  | % Overlap with Site Boundary (if any): 1   |
| Primary Service - Shop                       | Distance: 1106m  |
|  | No. of Shops within Site Boundary (if any): 0  |
| Primary Service – Primary School             | Distance: 1520m  |
|  | No. of Primary Schools within Site Boundary (if any): 0                                      |
| Primary Service – Secondary School/College   | Distance: 1037m  |
|  | No. of Secondary Schools/Colleges within Site Boundary (if any): 0                           |
| Primary Service – Surgery                    | Distance: 1639m  |
|  | No. of Surgeries within Site Boundary (if any): 0  |
| Town Centre                                  | Distance: 1761m - Grantham Town Centre   |
|  | % Overlap with Site Boundary (if any):   |
| Open Space                                   | Distance: 353m - Grantham Prep School  |
|  | % Overlap with Site Boundary (if any):   |
| TRANSPORTATION                               |  |
| Bus Route                                    | Distance: 704m   |
| Bus Stop                                     | Distance: 678m   |
|  | No. of Bus Stops within Site Boundary (if any): 0  |
| Train Station                                | Distance: 1526m  |
|  | No. of Train Stations within Site Boundary (if any): 0                                       |
| Public Right of Way (PROW)                   | Distance: 219m - No name associated  |

Notes: \* Distances from sites to constraints have been calculated from a single point at the centre of each site boundary \*\* % Overlaps and Point Counts have been generated using the full extent of the site boundary of each site

\*\*\* In cases where % Overlap is 0 this means the constraint is adjacent to the site. Sites with no overlaps will be left blank

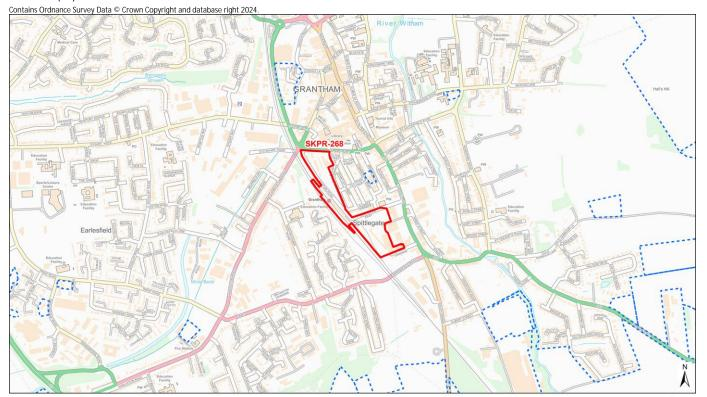
# <u>SKPR-268</u>

Site Name Sta

Station Approach, Grantham

7.4

### Site Area (ha)



| Assessed Site                              | 200 0 200 400 600 800 1,000 m   |
|--|---|
| AIR QUALITY                                |   |
| Air Quality Management Area (AQMA)         | Distance: 259m - South Kesteven District Council No 6                       |
|  | % Overlap with Site Boundary (if any): 3.04                                 |
| BIODIVERSITY AND GEODIVERSITY              |   |
| Internationally Protected Site             | Distance: The nearest internationally protected site is more than 15km away |
|  | % Overlap with Site Boundary (if any):                                      |
| Site of Special Scientific Interest (SSSI) | Distance:3471m - Woodnook Valley  |
|  | % Overlap with Site Boundary (if any):                                      |
| Local Geological Site                      | Distance: 3059m - Little Ponton Quarry                                      |
|  | % Overlap with Site Boundary (if any):                                      |
| Regionally Important Geological Site       | Distance: 4932m - Harlaxton No 4 (Hungerton) Quarry                         |
|  | % Overlap with Site Boundary (if any):                                      |
| Local Wildlife Site                        | Distance: 834m - Aveling Barford's Industrial Site                          |
|  | % Overlap with Site Boundary (if any):                                      |
| Local Nature Reserve                       | Distance: The nearest LNR is more than 15km away                            |
|  | % Overlap with Site Boundary (if any):                                      |
| Ancient Woodland                           | Distance: 2515m - Harlaxton Wood  |
|  | % Overlap with Site Boundary (if any):                                      |
| Priority Habitat                           | Distance: 531m - Deciduous woodland   |
|  | % Overlap with Site Boundary (if any):                                      |
| HISTORIC ENVIRONMENT                       |   |
| Grade I Listed Building                    | Distance: 753m - Angel And Royal Hotel                                      |
|  | No. of Grade I Listed Buildings within Site Boundary (if any): 0            |
| Grade II* Listed Building                  | Distance: 650m - George Hotel   |
|  | No. of Grade II* Listed Buildings within Site Boundary (if any): 0          |
| Grade II Listed Building                   | Distance: 168m - Church Of St John The Evangelist                           |
|  | No. of Grade II Listed Buildings within Site Boundary (if any): 3           |
| Scheduled Monument                         | Distance: 711m - Conduit House, Market Place                                |
|  | % Overlap with Site Boundary (if any):                                      |

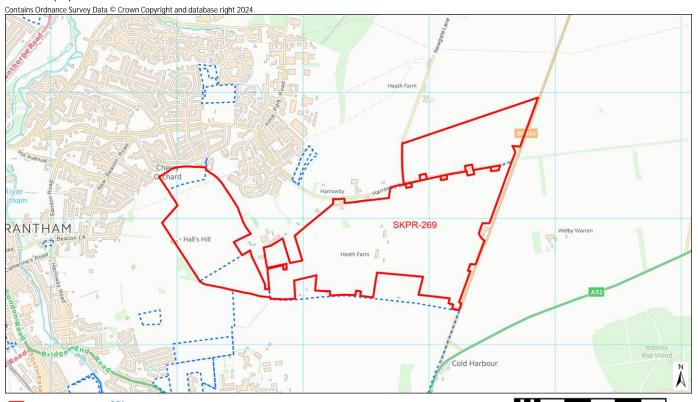
| Conservation Area                            | Distance: 264m - Grantham Conservation Area                                      |
|--|--|
|  | % Overlap with Site Boundary (if any):   |
| Registered Park and Garden                   | Distance: 2515m - Harlaxton Manor  |
|  | % Overlap with Site Boundary (if any):   |
| LANDSCAPE                                    |  |
| Tree Preservation Order (TPO)                | Distance: 247m - 282- Grantham London Road                                       |
|  | No. of TPO's within Site Boundary (if any): 0                                    |
|  |  |
| Flood Zone 2                                 | Distance: 360  |
|  | % Overlap with Site Boundary (if any):   |
| Flood Zone 3                                 | Distance: 431  |
|  | % Overlap with Site Boundary (if any):   |
| LAND, SOIL, AND WATER RESOURCES              |  |
| Agricultural Land Classification – Grade I   | % Overlap with Site Boundary (if any): No Overlap with Grade 1 Agricultural Land |
| Agricultural Land Classification – Grade II  | % Overlap with Site Boundary (if any): No Overlap with Grade 2 Agricultural Land |
| Agricultural Land Classification – Grade III | % Overlap with Site Boundary (if any): No Overlap with Grade 3 Agricultural Land |
| Mineral Safeguarding Area                    | % Overlap with Site Boundary (if any):   |
| Mineral Consultation Area                    | % Overlap with Site Boundary (if any):   |
|  |  |
| River  | Distance: 452m   |
|  | % Overlap with Site Boundary (if any):   |
| Source Protection Zone                       | % Overlap with Site Boundary (if any): No overlap with Source Protection Zones   |
| COMMUNITY WELLBEING                          |  |
| Employment Site                              | Distance: 1355m - SKLP323  |
|  | % Overlap with Site Boundary (if any):   |
| Primary Service - Shop                       | Distance: 253m   |
|  | No. of Shops within Site Boundary (if any): 0                                    |
| Primary Service – Primary School             | Distance: 325m   |
|  | No. of Primary Schools within Site Boundary (if any): 0                          |
| Primary Service – Secondary School/College   | Distance: 831m   |
|  | No. of Secondary Schools/Colleges within Site Boundary (if any): 0               |
| Primary Service – Surgery                    | Distance: 256m   |
|  | No. of Surgeries within Site Boundary (if any): 0                                |
| Town Centre                                  | Distance: 231m - Grantham Town Centre  |
|  | % Overlap with Site Boundary (if any): 1   |
| Open Space                                   | Distance: 137m - Hudson Way (End)  |
|  | % Overlap with Site Boundary (if any):   |
| TRANSPORTATION                               |  |
| Bus Route                                    | Distance: 196m   |
| Bus Stop                                     | Distance: 259m   |
|  | No. of Bus Stops within Site Boundary (if any): 0                                |
| Train Station                                | Distance: 78m  |
|  | No. of Train Stations within Site Boundary (if any): 1                           |
|  |  |

# SKPR-269

Site Name Land at Heath Farm (South of Harrowby Lane)

Site Area (ha)

210



| BIODIVERSITY AND GEODIVERSITY         Internationally Protected Site         Distance: The nearest         % Overlap with Site E         Site of Special Scientific Interest (SSSI)         Distance: 3469m - We         % Overlap with Site E         Local Geological Site   | t internationally protected site is more than 15km away<br>Boundary (if any):<br>Boundary (if any):<br>Boundary (if any):<br>the Ponton Quarry<br>Boundary (if any):<br>arlaxton No 4 (Hungerton) Quarry                   |
|--|--|
| % Overlap with Site E         BIODIVERSITY AND GEODIVERSITY         Internationally Protected Site       Distance: The neares         % Overlap with Site E         Site of Special Scientific Interest (SSSI)       Distance:3469m - We         % Overlap with Site E         Local Geological Site       Distance: 3494m - Lit | Boundary (if any):<br>t internationally protected site is more than 15km away<br>Boundary (if any):<br>podnook Valley<br>Boundary (if any):<br>tle Ponton Quarry<br>Boundary (if any):<br>arlaxton No 4 (Hungerton) Quarry |
| BIODIVERSITY AND GEODIVERSITY         Internationally Protected Site       Distance: The neares         % Overlap with Site E         Site of Special Scientific Interest (SSSI)       Distance: 3469m - Wa         % Overlap with Site E         Local Geological Site       Distance: 3494m - Lit                              | t internationally protected site is more than 15km away<br>Boundary (if any):<br>Boundary (if any):<br>Boundary (if any):<br>the Ponton Quarry<br>Boundary (if any):<br>arlaxton No 4 (Hungerton) Quarry                   |
| Internationally Protected Site<br>Site of Special Scientific Interest (SSSI)<br>Local Geological Site<br>Distance: The nearest<br>% Overlap with Site E<br>Distance: 3469m - Wo<br>% Overlap with Site E<br>Distance: 3494m - Lit  | Boundary (if any):<br>bodnook Valley<br>Boundary (if any):<br>tle Ponton Quarry<br>Boundary (if any):<br>Boundary (if any):<br>arlaxton No 4 (Hungerton) Quarry  |
| % Overlap with Site E         Site of Special Scientific Interest (SSSI)         Distance:3469m - Wo         % Overlap with Site E         % Overlap with Site E         Local Geological Site         Distance: 3494m - Lite  | Boundary (if any):<br>bodnook Valley<br>Boundary (if any):<br>tle Ponton Quarry<br>Boundary (if any):<br>Boundary (if any):<br>arlaxton No 4 (Hungerton) Quarry  |
| Site of Special Scientific Interest (SSSI)<br>Distance:3469m - Wo<br>% Overlap with Site E<br>Local Geological Site<br>Distance: 3494m - Lit   | bodnook Valley<br>Boundary (if any):<br>tle Ponton Quarry<br>Boundary (if any):<br>arlaxton No 4 (Hungerton) Quarry  |
| % Overlap with Site E           Local Geological Site           Distance: 3494m - Lit  | Boundary (if any):<br>tle Ponton Quarry<br>Boundary (if any):<br>arlaxton No 4 (Hungerton) Quarry  |
| Local Geological Site Distance: 3494m - Lit  | tle Ponton Quarry<br>Boundary (if any):<br>arlaxton No 4 (Hungerton) Quarry  |
|  | Boundary (if any):<br>arlaxton No 4 (Hungerton) Quarry   |
|  | arlaxton No 4 (Hungerton) Quarry   |
| % Overlap with Site E  |  |
| Regionally Important Geological Site Distance: 7459m - Ha  |  |
| % Overlap with Site E  | Boundary (if any):   |
| Local Wildlife Site Distance: 580m - Alm   | a Park   |
| % Overlap with Site E  | Boundary (if any):   |
| Local Nature Reserve Distance: The nearest   | t LNR is more than 15km away   |
| % Overlap with Site E  | Boundary (if any):   |
| Ancient Woodland Distance: 2108m - Ro  | opsley Rise Wood   |
| % Overlap with Site E  | Boundary (if any):   |
| Priority Habitat Distance: 669m - Dec  | viduous woodland   |
| % Overlap with Site E  | Soundary (if any): Deciduous woodland (0% Overlap)   |
| HISTORIC ENVIRONMENT   |  |
| Grade I Listed Building Distance: 2623m - So   | outh Gates To Belton Park  |
| No. of Grade I Listed  | Buildings within Site Boundary (if any): 0   |
| Grade II* Listed Building Distance: 880m - Arc   | nway At Harrowby Hall  |
| No. of Grade II* Lister  | d Buildings within Site Boundary (if any): 0   |
| Grade II Listed Building Distance: 1379m - St  | able Block At Cold Harbour Farm  |
| No. of Grade II Listed   | Buildings within Site Boundary (if any): 0   |
| Scheduled Monument Distance: 3187m - G   | antham market cross  |
| % Overlap with Site E  | loundany (if any):   |

| Conservation Area                            | Distance: 1961m - Londonthorpe Conservation Area   |
|--|--|
|  | % Overlap with Site Boundary (if any):   |
| Registered Park and Garden                   | Distance: 1643m - Belton House   |
|  | % Overlap with Site Boundary (if any):   |
| LANDSCAPE                                    |  |
| Tree Preservation Order (TPO)                | Distance: 684m - 86-Grantham (Harrowby Hall)   |
|  | No. of TPO's within Site Boundary (if any): 0  |
|  |  |
| Flood Zone 2                                 | Distance: 1216   |
|  | % Overlap with Site Boundary (if any):   |
| Flood Zone 3                                 | Distance: 1216   |
|  | % Overlap with Site Boundary (if any):   |
| LAND, SOIL, AND WATER RESOURCES              |  |
| Agricultural Land Classification – Grade I   | % Overlap with Site Boundary (if any): No Overlap with Grade 1 Agricultural Land             |
| Agricultural Land Classification – Grade II  | % Overlap with Site Boundary (if any): 77% - Overlap with Grade 2 Agricultural Land          |
| Agricultural Land Classification – Grade III | % Overlap with Site Boundary (if any): 17% - Overlap with Grade 3 Agricultural Land          |
| Mineral Safeguarding Area                    | % Overlap with Site Boundary (if any): Limestone Mineral Safeguarding Area (100%<br>Overlap) |
| Mineral Consultation Area                    | % Overlap with Site Boundary (if any):   |
| River  | Distance: 1187m  |
|  | % Overlap with Site Boundary (if any):   |
| Source Protection Zone                       | % Overlap with Site Boundary (if any): Direct overlap with Source Protection Zones 2/2c      |
|  | and/or 3   |
| COMMUNITY WELLBEING                          |  |
| Employment Site                              | Distance: 3465m - SKLP323  |
|  | % Overlap with Site Boundary (if any):   |
| Primary Service - Shop                       | Distance: 1478m  |
|  | No. of Shops within Site Boundary (if any): 0  |
| Primary Service – Primary School             | Distance: 1191m  |
|  | No. of Primary Schools within Site Boundary (if any): 0                                      |
| Primary Service – Secondary School/College   | Distance: 2011m  |
|  | No. of Secondary Schools/Colleges within Site Boundary (if any): 0                           |
| Primary Service – Surgery                    | Distance: 1471m  |
|  | No. of Surgeries within Site Boundary (if any): 0  |
| Town Centre                                  | Distance: 2741m - Grantham Town Centre   |
|  | % Overlap with Site Boundary (if any):   |
| Open Space                                   | Distance: 661m - Fifth Avenue (South)  |
|  | % Overlap with Site Boundary (if any):   |
| TRANSPORTATION                               |  |
| Bus Route                                    | Distance: 238m   |
| Bus Stop                                     | Distance: 788m   |
|  | No. of Bus Stops within Site Boundary (if any): 0  |
| Train Station                                | Distance: 3219m  |
|  | No. of Train Stations within Site Boundary (if any): 0                                       |
| Public Right of Way (PROW)                   | Distance: 163m - No name associated  |

Notes: \* Distances from sites to constraints have been calculated from a single point at the centre of each site boundary \*\* % Overlaps and Point Counts have been generated using the full extent of the site boundary of each site

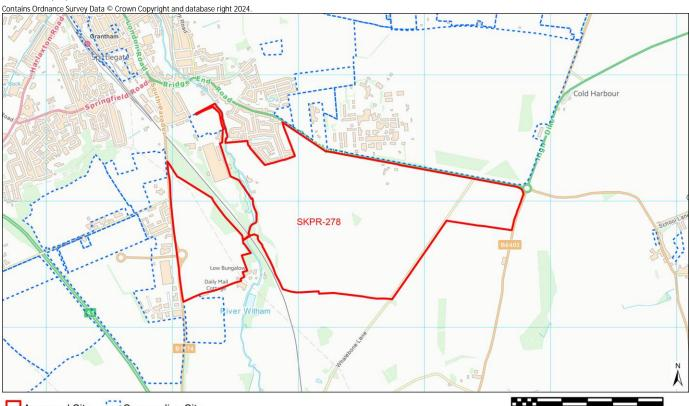
\*\*\* In cases where % Overlap is 0 this means the constraint is adjacent to the site. Sites with no overlaps will be left blank

# <u>SKPR-278</u>

Site Name Spitalgate Heath Garden Village

Site Area (ha)

215



| Assessed Site Surrounding Site             | 200 0 200 400 600 800 1,000 m   |
|--|---|
| AIR QUALITY                                |   |
| Air Quality Management Area (AQMA)         | Distance: 1540m - South Kesteven District Council No 6                          |
|  | % Overlap with Site Boundary (if any):  |
| BIODIVERSITY AND GEODIVERSITY              |   |
| Internationally Protected Site             | Distance: The nearest internationally protected site is more than 15km away     |
|  | % Overlap with Site Boundary (if any):  |
| Site of Special Scientific Interest (SSSI) | Distance:1377m - Woodnook Valley  |
|  | % Overlap with Site Boundary (if any):  |
| Local Geological Site                      | Distance: 1141m - Little Ponton Quarry  |
|  | % Overlap with Site Boundary (if any):  |
| Regionally Important Geological Site       | Distance: 5143m - Harlaxton No 4 (Hungerton) Quarry                             |
|  | % Overlap with Site Boundary (if any):  |
| Local Wildlife Site                        | Distance: 628m - River Witham, Little Ponton                                    |
|  | % Overlap with Site Boundary (if any): 1  |
| Local Nature Reserve                       | Distance: The nearest LNR is more than 15km away                                |
|  | % Overlap with Site Boundary (if any):  |
| Ancient Woodland                           | Distance: 1726m - Ponton Park Wood  |
|  | % Overlap with Site Boundary (if any):  |
| Priority Habitat                           | Distance: 468m - Deciduous woodland   |
|  | % Overlap with Site Boundary (if any): Deciduous woodland (2% Overlap), No main |
|  | habitat but additional habitats present (0% Overlap)                            |
| HISTORIC ENVIRONMENT                       |   |
| Grade I Listed Building                    | Distance: 1782m - Church Of St Guthlac  |
|  | No. of Grade I Listed Buildings within Site Boundary (if any): 0                |
| Grade II* Listed Building                  | Distance: 1688m - Pigeoncote At Little Ponton Hall                              |
|  | No. of Grade II* Listed Buildings within Site Boundary (if any): 0              |
| Grade II Listed Building                   | Distance: 1017m - Officers' Mess, Former Raf Spitalgate                         |
|  | No. of Grade II Listed Buildings within Site Boundary (if any): 0               |
| Scheduled Monument                         | Distance: 1561m - Bowl barrow 450m north west of St Guthlac's Church            |
|  | % Overlap with Site Boundary (if any):  |
|  |   |

| Conservation Area                            | Distance: 1704m - St Annes Conservation Area   |
|--|--|
|  | % Overlap with Site Boundary (if any):   |
| Registered Park and Garden                   | Distance: 3275m - Harlaxton Manor  |
|  | % Overlap with Site Boundary (if any):   |
| LANDSCAPE                                    |  |
| Tree Preservation Order (TPO)                | Distance: 1197m - TPO-371  |
|  | No. of TPO's within Site Boundary (if any): 0  |
|  |  |
| Flood Zone 2                                 | Distance: 545  |
|  | % Overlap with Site Boundary (if any): 2   |
| Flood Zone 3                                 | Distance: 549  |
|  | % Overlap with Site Boundary (if any): 1   |
| LAND, SOIL, AND WATER RESOURCES              |  |
| Agricultural Land Classification – Grade I   | % Overlap with Site Boundary (if any): No Overlap with Grade 1 Agricultural Land   |
| Agricultural Land Classification – Grade II  | % Overlap with Site Boundary (if any): 31% - Overlap with Grade 2 Agricultural Land  |
| Agricultural Land Classification – Grade III | % Overlap with Site Boundary (if any): 58% - Overlap with Grade 3 Agricultural Land  |
| Mineral Safeguarding Area                    | % Overlap with Site Boundary (if any): Limestone Mineral Safeguarding Area (99%<br>Overlap), South Kesteven - Minerals Safeguarding Area (10% Overlap) |
| Mineral Consultation Area                    | % Overlap with Site Boundary (if any): 0   |
| River  | Distance: 546m   |
|  | % Overlap with Site Boundary (if any): 2   |
| Source Protection Zone                       | % Overlap with Site Boundary (if any): Direct Overlap with Source Protection Zone 1  |
| COMMUNITY WELLBEING                          |  |
| Employment Site                              | Distance: 1376m - SKLP323  |
|  | % Overlap with Site Boundary (if any):   |
| Primary Service - Shop                       | Distance: 1652m  |
|  | No. of Shops within Site Boundary (if any): 0  |
| Primary Service – Primary School             | Distance: 1688m  |
|  | No. of Primary Schools within Site Boundary (if any): 0  |
| Primary Service – Secondary School/College   | Distance: 2476m  |
|  | No. of Secondary Schools/Colleges within Site Boundary (if any): 0   |
| Primary Service – Surgery                    | Distance: 2098m  |
|  | No. of Surgeries within Site Boundary (if any): 0  |
| Town Centre                                  | Distance: 2200m - Grantham Town Centre   |
|  | % Overlap with Site Boundary (if any):   |
| Open Space                                   | Distance: 844m - Bridge End Grove  |
|  | % Overlap with Site Boundary (if any): 0   |
| TRANSPORTATION                               |  |
| Bus Route                                    | Distance: 514m   |
| Bus Stop                                     | Distance: 583m   |
|  | No. of Bus Stops within Site Boundary (if any): 0  |
| Train Station                                | Distance: 2308m  |
|  | No. of Train Stations within Site Boundary (if any): 0   |
| Public Right of Way (PROW)                   | Distance: 911m - Spittlegate to Little Ponton  |

Notes: \* Distances from sites to constraints have been calculated from a single point at the centre of each site boundary \*\* % Overlaps and Point Counts have been generated using the full extent of the site boundary of each site

\*\*\* In cases where % Overlap is 0 this means the constraint is adjacent to the site. Sites with no overlaps will be left blank

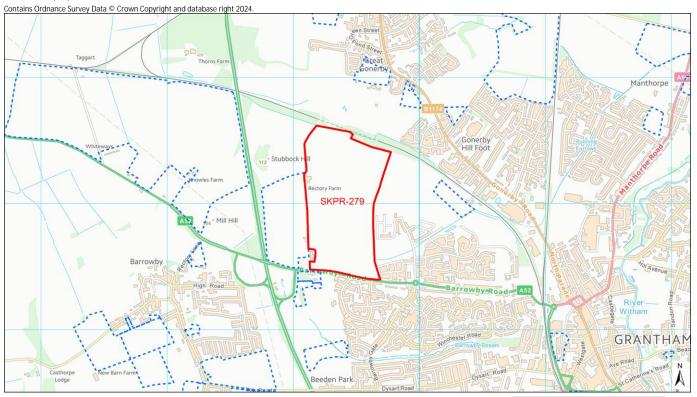
# SKPR-279

Site Name Rectory Farm Grantham (Phase 2)

Site Area (ha)

Reciony Farm Graninam (Phase 2





| Assessed Site                              | 200 0 200 400 600 800 1.000 m  |
|--|--|
| AIR QUALITY                                |  |
| Air Quality Management Area (AQMA)         | Distance: 1841m - South Kesteven District Council No 6   |
|  | % Overlap with Site Boundary (if any):   |
| BIODIVERSITY AND GEODIVERSITY              |  |
| Internationally Protected Site             | Distance: The nearest internationally protected site is more than 15km away  |
|  | % Overlap with Site Boundary (if any):   |
| Site of Special Scientific Interest (SSSI) | Distance:3483m - Allington Meadows   |
|  | % Overlap with Site Boundary (if any):   |
| Local Geological Site                      | Distance: 5720m - Little Ponton Quarry   |
|  | % Overlap with Site Boundary (if any):   |
| Regionally Important Geological Site       | Distance: 6082m - Harlaxton No 4 (Hungerton) Quarry  |
|  | % Overlap with Site Boundary (if any):   |
| Local Wildlife Site                        | Distance: 1737m - Barrowby Grassland   |
|  | % Overlap with Site Boundary (if any):   |
| Local Nature Reserve                       | Distance: The nearest LNR is more than 15km away   |
|  | % Overlap with Site Boundary (if any):   |
| Ancient Woodland                           | Distance: 3024m - Harlaxton Clays Wood   |
|  | % Overlap with Site Boundary (if any):   |
| Priority Habitat                           | Distance: 486m - Deciduous woodland  |
|  | % Overlap with Site Boundary (if any): Deciduous woodland (0% Overlap), No main habitat but additional habitats present (0% Overlap) |
| HISTORIC ENVIRONMENT                       |  |
| Grade I Listed Building                    | Distance: 1168m - Church Of St Sebastian   |
|  | No. of Grade I Listed Buildings within Site Boundary (if any): 0   |
| Grade II* Listed Building                  | Distance: 2211m - Vine House   |
|  | No. of Grade II* Listed Buildings within Site Boundary (if any): 0   |
| Grade II Listed Building                   | Distance: 1203m - 1, Pond Street   |
|  | No. of Grade II Listed Buildings within Site Boundary (if any): 0  |
| Scheduled Monument                         | Distance: 2163m - Conduit House, Market Place  |
|  | % Overlap with Site Boundary (if any):   |

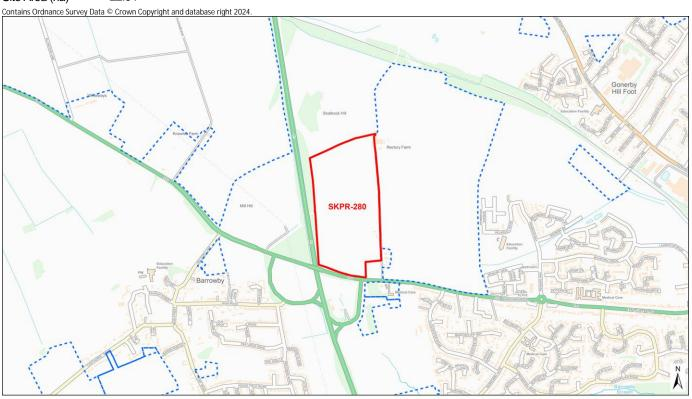
| Conservation Area                            | Distance: 1113m - Great Gonerby Conservation Area                                   |
|--|---|
|  | % Overlap with Site Boundary (if any):  |
| Registered Park and Garden                   | Distance: 3194m - Belton House  |
|  | % Overlap with Site Boundary (if any):  |
| LANDSCAPE                                    |   |
| Tree Preservation Order (TPO)                | Distance: 414m - 313- Grantham Hurnsfield Nursing Home                              |
|  | No. of TPO's within Site Boundary (if any): 1                                       |
|  |   |
| Flood Zone 2                                 | Distance: 1227  |
|  | % Overlap with Site Boundary (if any):  |
| Flood Zone 3                                 | Distance: 1229  |
|  | % Overlap with Site Boundary (if any):  |
| LAND, SOIL, AND WATER RESOURCES              |   |
| Agricultural Land Classification – Grade I   | % Overlap with Site Boundary (if any): 24% - Overlap with Grade 1 Agricultural Land |
| Agricultural Land Classification – Grade II  | % Overlap with Site Boundary (if any): 64% - Overlap with Grade 2 Agricultural Land |
| Agricultural Land Classification – Grade III | % Overlap with Site Boundary (if any): 11% - Overlap with Grade 3 Agricultural Land |
| Mineral Safeguarding Area                    | % Overlap with Site Boundary (if any):  |
| Mineral Consultation Area                    | % Overlap with Site Boundary (if any):  |
|  |   |
| River  | Distance: 1195m   |
|  | % Overlap with Site Boundary (if any):  |
| Source Protection Zone                       | % Overlap with Site Boundary (if any): No overlap with Source Protection Zones      |
| COMMUNITY WELLBEING                          |   |
| Employment Site                              | Distance: 3783m - SKLP323   |
|  | % Overlap with Site Boundary (if any):  |
| Primary Service - Shop                       | Distance: 1053m   |
|  | No. of Shops within Site Boundary (if any): 0                                       |
| Primary Service – Primary School             | Distance: 508m  |
|  | No. of Primary Schools within Site Boundary (if any): 0                             |
| Primary Service – Secondary School/College   | Distance: 1849m   |
|  | No. of Secondary Schools/Colleges within Site Boundary (if any): 0                  |
| Primary Service – Surgery                    | Distance: 2021m   |
|  | No. of Surgeries within Site Boundary (if any): 0                                   |
| Town Centre                                  | Distance: 1888m - Grantham Town Centre  |
|  | % Overlap with Site Boundary (if any):  |
| Open Space                                   | Distance: 728m - California Gardens   |
|  | % Overlap with Site Boundary (if any):  |
| TRANSPORTATION                               |   |
| Bus Route                                    | Distance: 580m  |
| Bus Stop                                     | Distance: 711m  |
|  | No. of Bus Stops within Site Boundary (if any): 0                                   |
| Train Station                                | Distance: 2681m   |
|  | No. of Train Stations within Site Boundary (if any): 0                              |
|  | No. of Train Otations within Ote Doundary (if any).                                 |

# <u>SKPR-280</u>

Site Name Rectory Farm Grantham (Phase 3)

Site Area (ha)

22.54

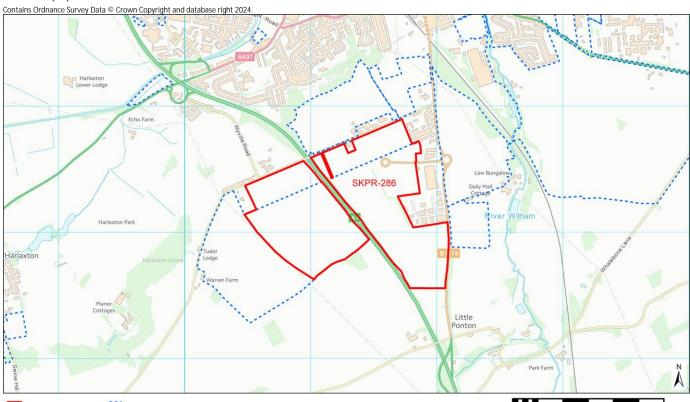


| Assessed Site                              | 200 0 200 400 600 800 1.000 m   |
|--|---|
| AIR QUALITY                                |   |
| Air Quality Management Area (AQMA)         | Distance: 2196m - South Kesteven District Council No 6                      |
|  | % Overlap with Site Boundary (if any):                                      |
| BIODIVERSITY AND GEODIVERSITY              |   |
| Internationally Protected Site             | Distance: The nearest internationally protected site is more than 15km away |
|  | % Overlap with Site Boundary (if any):                                      |
| Site of Special Scientific Interest (SSSI) | Distance:3329m - Allington Meadows  |
|  | % Overlap with Site Boundary (if any):                                      |
| Local Geological Site                      | Distance: 5901m - Little Ponton Quarry                                      |
|  | % Overlap with Site Boundary (if any):                                      |
| Regionally Important Geological Site       | Distance: 5912m - Harlaxton No 4 (Hungerton) Quarry                         |
|  | % Overlap with Site Boundary (if any):                                      |
| Local Wildlife Site                        | Distance: 1269m - Barrowby Grassland  |
|  | % Overlap with Site Boundary (if any):                                      |
| Local Nature Reserve                       | Distance: The nearest LNR is more than 15km away                            |
|  | % Overlap with Site Boundary (if any):                                      |
| Ancient Woodland                           | Distance: 2595m - Harlaxton Clays Wood                                      |
|  | % Overlap with Site Boundary (if any):                                      |
| Priority Habitat                           | Distance: 172m - Deciduous woodland   |
|  | % Overlap with Site Boundary (if any): Deciduous woodland (0% Overlap)      |
| HISTORIC ENVIRONMENT                       |   |
| Grade I Listed Building                    | Distance: 1143m - Church Of All Saints                                      |
|  | No. of Grade I Listed Buildings within Site Boundary (if any): 0            |
| Grade II* Listed Building                  | Distance: 2562m - Vine House  |
|  | No. of Grade II* Listed Buildings within Site Boundary (if any): 0          |
| Grade II Listed Building                   | Distance: 983m - Holly House  |
|  | No. of Grade II Listed Buildings within Site Boundary (if any): 0           |
| Scheduled Monument                         | Distance: 2493m - Conduit House, Market Place                               |
|  | % Overlap with Site Boundary (if any):                                      |
|  |   |

| Conservation Area  | Distance: 889m - Barrowby Conservation Area   |
|--|---|
|  | % Overlap with Site Boundary (if any):  |
| Registered Park and Garden   | Distance: 3290m - Harlaxton Manor   |
|  | % Overlap with Site Boundary (if any):  |
| LANDSCAPE  |   |
| Tree Preservation Order (TPO)  | Distance: 234m - 313- Grantham Hurnsfield Nursing Home  |
|  | No. of TPO's within Site Boundary (if any): 1   |
|  |   |
| Flood Zone 2   | Distance: 1176  |
|  | % Overlap with Site Boundary (if any):  |
| Flood Zone 3   | Distance: 1178  |
|  | % Overlap with Site Boundary (if any):  |
| LAND, SOIL, AND WATER RESOURCES                                      |   |
| Agricultural Land Classification – Grade I                           | % Overlap with Site Boundary (if any): 51% - Overlap with Grade 1 Agricultural Land   |
| Agricultural Land Classification – Grade II                          | % Overlap with Site Boundary (if any): 12% - Overlap with Grade 2 Agricultural Land   |
| Agricultural Land Classification – Grade III                         | % Overlap with Site Boundary (if any): 37% - Overlap with Grade 3 Agricultural Land   |
| Mineral Safeguarding Area  | % Overlap with Site Boundary (if any):  |
| Mineral Consultation Area  | % Overlap with Site Boundary (if any):  |
|  |   |
| River  | Distance: 1133m   |
|  | % Overlap with Site Boundary (if any):  |
| Source Protection Zone   | % Overlap with Site Boundary (if any): No overlap with Source Protection Zones  |
| COMMUNITY WELLBEING  |   |
| Employment Site  | Distance: 3817m - SKLP323   |
|  | % Overlap with Site Boundary (if any):  |
| Primary Service - Shop   | Distance: 1098m   |
|  | No. of Shops within Site Boundary (if any): 0   |
| Primary Service – Primary School                                     | Distance: 841m  |
|  | No. of Primary Schools within Site Boundary (if any): 0   |
| Primary Service – Secondary School/College                           | Distance: 1928m   |
|  | No. of Secondary Schools/Colleges within Site Boundary (if any): 0  |
| Primary Service – Surgery  |   |
| I TITTALY OF MUCE - OULGELY  | Distance: 2343m   |
|  | Distance: 2343m<br>No. of Surgeries within Site Boundary (if any): 0  |
| Town Centre  |   |
|  | No. of Surgeries within Site Boundary (if any): 0   |
| Town Centre  | No. of Surgeries within Site Boundary (if any): 0<br>Distance: 2230m - Grantham Town Centre   |
|  | No. of Surgeries within Site Boundary (if any): 0         Distance: 2230m - Grantham Town Centre         % Overlap with Site Boundary (if any):   |
| Town Centre  | No. of Surgeries within Site Boundary (if any): 0         Distance: 2230m - Grantham Town Centre         % Overlap with Site Boundary (if any):         Distance: 765m  |
| Town Centre<br>Open Space  | No. of Surgeries within Site Boundary (if any): 0         Distance: 2230m - Grantham Town Centre         % Overlap with Site Boundary (if any):         Distance: 765m  |
| Town Centre<br>Open Space<br>TRANSPORTATION                          | No. of Surgeries within Site Boundary (if any): 0         Distance: 2230m - Grantham Town Centre         % Overlap with Site Boundary (if any):         Distance: 765m         % Overlap with Site Boundary (if any):   |
| Town Centre<br>Open Space<br>TRANSPORTATION<br>Bus Route             | No. of Surgeries within Site Boundary (if any): 0         Distance: 2230m - Grantham Town Centre         % Overlap with Site Boundary (if any):         Distance: 765m         % Overlap with Site Boundary (if any):         Distance: 331m  |
| Town Centre<br>Open Space<br>TRANSPORTATION<br>Bus Route             | No. of Surgeries within Site Boundary (if any): 0         Distance: 2230m - Grantham Town Centre         % Overlap with Site Boundary (if any):         Distance: 765m         % Overlap with Site Boundary (if any):         Distance: 331m         Distance: 648m   |
| Town Centre<br>Open Space<br>TRANSPORTATION<br>Bus Route<br>Bus Stop | No. of Surgeries within Site Boundary (if any): 0         Distance: 2230m - Grantham Town Centre         % Overlap with Site Boundary (if any):         Distance: 765m         % Overlap with Site Boundary (if any):         Distance: 331m         Distance: 648m         No. of Bus Stops within Site Boundary (if any): 0 |

# SKPR-286

Site Name Site Area (ha) Grantham Southern Gateway Strategy Employment Opportunity 118.9



| Assessed Site                              | 200 0 200 400 600 800 1,000 m   |
|--|---|
| AIR QUALITY                                |   |
| Air Quality Management Area (AQMA)         | Distance: 1834m - South Kesteven District Council No 6                      |
|  | % Overlap with Site Boundary (if any):                                      |
| BIODIVERSITY AND GEODIVERSITY              |   |
| Internationally Protected Site             | Distance: The nearest internationally protected site is more than 15km away |
|  | % Overlap with Site Boundary (if any):                                      |
| Site of Special Scientific Interest (SSSI) | Distance:2224m - Woodnook Valley  |
|  | % Overlap with Site Boundary (if any):                                      |
| Local Geological Site                      | Distance: 1807m - Little Ponton Quarry                                      |
|  | % Overlap with Site Boundary (if any):                                      |
| Regionally Important Geological Site       | Distance: 3234m - Harlaxton No 4 (Hungerton) Quarry                         |
|  | % Overlap with Site Boundary (if any):                                      |
| Local Wildlife Site                        | Distance: 1230m - River Witham, Little Ponton                               |
|  | % Overlap with Site Boundary (if any):                                      |
| Local Nature Reserve                       | Distance: The nearest LNR is more than 15km away                            |
|  | % Overlap with Site Boundary (if any):                                      |
| Ancient Woodland                           | Distance: 1279m - Harlaxton Wood  |
|  | % Overlap with Site Boundary (if any):                                      |
| Priority Habitat                           | Distance: 325m - Deciduous woodland   |
|  | % Overlap with Site Boundary (if any): Deciduous woodland (1% Overlap)      |
| HISTORIC ENVIRONMENT                       |   |
| Grade I Listed Building                    | Distance: 1498m - Church Of St Guthlac                                      |
|  | No. of Grade I Listed Buildings within Site Boundary (if any): 0            |
| Grade II* Listed Building                  | Distance: 1769m - Pigeoncote At Little Ponton Hall                          |
|  | No. of Grade II* Listed Buildings within Site Boundary (if any): 0          |
| Grade II Listed Building                   | Distance: 1119m - Farmbuildings At Grange Farm                              |
|  | No. of Grade II Listed Buildings within Site Boundary (if any): 0           |
| Scheduled Monument                         | Distance: 1050m - Bowl barrow 450m north west of St Guthlac's Church        |
|  | % Overlap with Site Boundary (if any):                                      |
|  |   |

| Conservation Area                            | Distance: 2166m - St Annes Conservation Area   |
|--|--|
|  | % Overlap with Site Boundary (if any):   |
| Registered Park and Garden                   | Distance: 1280m - Harlaxton Manor  |
|  | % Overlap with Site Boundary (if any):   |
| LANDSCAPE                                    |  |
| Tree Preservation Order (TPO)                | Distance: 609m - 148-Grantham (Spittlegate Farm)   |
|  | No. of TPO's within Site Boundary (if any): 0  |
|  |  |
| Flood Zone 2                                 | Distance: 1211   |
|  | % Overlap with Site Boundary (if any):   |
| Flood Zone 3                                 | Distance: 1217   |
|  | % Overlap with Site Boundary (if any):   |
| LAND, SOIL, AND WATER RESOURCES              |  |
| Agricultural Land Classification – Grade I   | % Overlap with Site Boundary (if any): No Overlap with Grade 1 Agricultural Land             |
| Agricultural Land Classification – Grade II  | % Overlap with Site Boundary (if any): 40% - Overlap with Grade 2 Agricultural Land          |
| Agricultural Land Classification – Grade III | % Overlap with Site Boundary (if any): 60% - Overlap with Grade 3 Agricultural Land          |
| Mineral Safeguarding Area                    | % Overlap with Site Boundary (if any): Limestone Mineral Safeguarding Area (100%<br>Overlap) |
| Mineral Consultation Area                    | % Overlap with Site Boundary (if any): 44  |
|  |  |
| River  | Distance: 1213m  |
|  | % Overlap with Site Boundary (if any):   |
| Source Protection Zone                       | % Overlap with Site Boundary (if any): Direct Overlap with Source Protection Zone 1          |
| COMMUNITY WELLBEING                          |  |
| Employment Site                              | Distance: 1m - SKLP323   |
|  | % Overlap with Site Boundary (if any): 100   |
| Primary Service - Shop                       | Distance: 1586m  |
|  | No. of Shops within Site Boundary (if any): 0  |
| Primary Service – Primary School             | Distance: 2015m  |
|  | No. of Primary Schools within Site Boundary (if any): 0                                      |
| Primary Service – Secondary School/College   | Distance: 1384m  |
|  | No. of Secondary Schools/Colleges within Site Boundary (if any): 0                           |
| Primary Service – Surgery                    | Distance: 2122m  |
|  | No. of Surgeries within Site Boundary (if any): 0  |
| Town Centre                                  | Distance: 2248m - Grantham Town Centre   |
|  | % Overlap with Site Boundary (if any):   |
| Open Space                                   | Distance: 587m - Grantham Cc Gorse Lane  |
|  | % Overlap with Site Boundary (if any):   |
| TRANSPORTATION                               |  |
| Bus Route                                    | Distance: 748m   |
| Bus Stop                                     | Distance: 888m   |
|  | No. of Bus Stops within Site Boundary (if any): 0  |
| Train Station                                | Distance: 2022m  |
|  | No. of Train Stations within Site Boundary (if any): 0                                       |
| Public Right of Way (PROW)                   | Distance: 9m - No name associated  |

Notes: \* Distances from sites to constraints have been calculated from a single point at the centre of each site boundary \*\* % Overlaps and Point Counts have been generated using the full extent of the site boundary of each site

\*\*\* In cases where % Overlap is 0 this means the constraint is adjacent to the site. Sites with no overlaps will be left blank

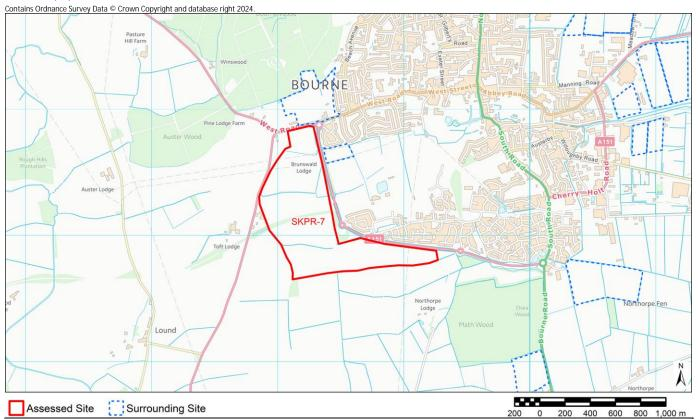
## <u>SKPR-7</u>

Site Name

Land to the South west of Raymond Mays Way

Site Area (ha)

63



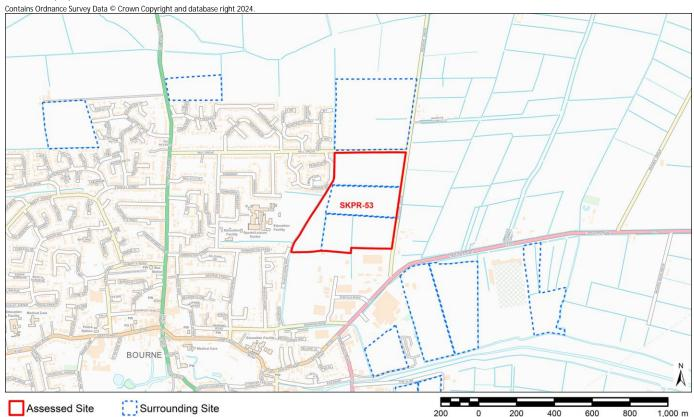
|  | 200 0 200 400 600 800 1,000 m  |
|--|--|
| AIR QUALITY                                |  |
| Air Quality Management Area (AQMA)         | Distance: The nearest AQMA site is more than 15km away                 |
|  | % Overlap with Site Boundary (if any):                                 |
| BIODIVERSITY AND GEODIVERSITY              |  |
| Internationally Protected Site             | Distance: 4953m - Special Area of Conservation (SAC)                   |
|  | % Overlap with Site Boundary (if any):                                 |
| Site of Special Scientific Interest (SSSI) | Distance:1211m - Math and Elsea Wood                                   |
|  | % Overlap with Site Boundary (if any):                                 |
| Local Geological Site                      | Distance: 4895m - Stanton's Pit  |
|  | % Overlap with Site Boundary (if any):                                 |
| Regionally Important Geological Site       | Distance: 13290m - Tomling Hole  |
|  | % Overlap with Site Boundary (if any):                                 |
| Local Wildlife Site                        | Distance: 400m - Toft Tunnel   |
|  | % Overlap with Site Boundary (if any): 0                               |
| Local Nature Reserve                       | Distance: 4895m - Stanton's Pit  |
|  | % Overlap with Site Boundary (if any):                                 |
| Ancient Woodland                           | Distance: 973m - Bourne/Fox/Pillow Woods                               |
|  | % Overlap with Site Boundary (if any):                                 |
| Priority Habitat                           | Distance: 25m - Deciduous woodland                                     |
|  | % Overlap with Site Boundary (if any): Deciduous woodland (1% Overlap) |
| HISTORIC ENVIRONMENT                       |  |
| Grade I Listed Building                    | Distance: 1607m - Parish Church Of St Peter And St Paul                |
|  | No. of Grade I Listed Buildings within Site Boundary (if any): 0       |
| Grade II* Listed Building                  | Distance: 1448m - Red Hall   |
|  | No. of Grade II* Listed Buildings within Site Boundary (if any): 0     |
| Grade II Listed Building                   | Distance: 1325m - 91, West Street                                      |
|  | No. of Grade II Listed Buildings within Site Boundary (if any): 0      |
| Scheduled Monument                         | Distance: 1094m - Bourne Castle  |
|  | % Overlap with Site Boundary (if any):                                 |

| Conservation Area                            | Distance: 1021m - Bourne Conservation Area   |
|--|--|
|  | % Overlap with Site Boundary (if any):   |
| Registered Park and Garden                   | Distance: 3968m - Grimsthorpe Castle   |
|  | % Overlap with Site Boundary (if any):   |
| LANDSCAPE                                    |  |
| Tree Preservation Order (TPO)                | Distance: 1033m - 21-Bourne (Pinewood Close)   |
|  | No. of TPO's within Site Boundary (if any): 0  |
|  |  |
| Flood Zone 2                                 | Distance: 1354   |
|  | % Overlap with Site Boundary (if any):   |
| Flood Zone 3                                 | Distance: 1358   |
|  | % Overlap with Site Boundary (if any):   |
| LAND, SOIL, AND WATER RESOURCES              |  |
| Agricultural Land Classification – Grade I   | % Overlap with Site Boundary (if any): No Overlap with Grade 1 Agricultural Land     |
| Agricultural Land Classification – Grade II  | % Overlap with Site Boundary (if any): No Overlap with Grade 2 Agricultural Land     |
| Agricultural Land Classification – Grade III | % Overlap with Site Boundary (if any): 100% - Overlap with Grade 3 Agricultural Land |
| Mineral Safeguarding Area                    | % Overlap with Site Boundary (if any):   |
| Mineral Consultation Area                    | % Overlap with Site Boundary (if any):   |
|  |  |
| River  | Distance: 1498m  |
|  | % Overlap with Site Boundary (if any):   |
| Source Protection Zone                       | % Overlap with Site Boundary (if any): Direct Overlap with Source Protection Zone 1  |
| COMMUNITY WELLBEING                          |  |
| Employment Site                              | Distance: 442m - SKLP236   |
|  | % Overlap with Site Boundary (if any):   |
| Primary Service - Shop                       | Distance: 253m   |
|  | No. of Shops within Site Boundary (if any): 0  |
| Primary Service – Primary School             | Distance: 1163m  |
|  | No. of Primary Schools within Site Boundary (if any): 0                              |
| Primary Service – Secondary School/College   | Distance: 1483m  |
|  | No. of Secondary Schools/Colleges within Site Boundary (if any): 0                   |
| Primary Service – Surgery                    | Distance: 1487m  |
|  | No. of Surgeries within Site Boundary (if any): 0                                    |
| Town Centre                                  | Distance: 1418m - Bourne Town Centre   |
|  | % Overlap with Site Boundary (if any):   |
| Open Space                                   | Distance: 1078m - Pinewood Close   |
|  | % Overlap with Site Boundary (if any):   |
| TRANSPORTATION                               |  |
| Bus Route                                    | Distance: 522m   |
| Bus Stop                                     | Distance: 926m   |
|  | No. of Bus Stops within Site Boundary (if any): 0                                    |
| Train Station                                | Distance: 13610m   |
|  | No. of Train Stations within Site Boundary (if any): 0                               |
| Public Right of Way (PROW)                   | Distance: 255m - Fp from Wood Lane to Depot  |

### <u>SKPR-53</u>

Site Name Land at Mill Drove, Bourne 21

Site Area (ha)

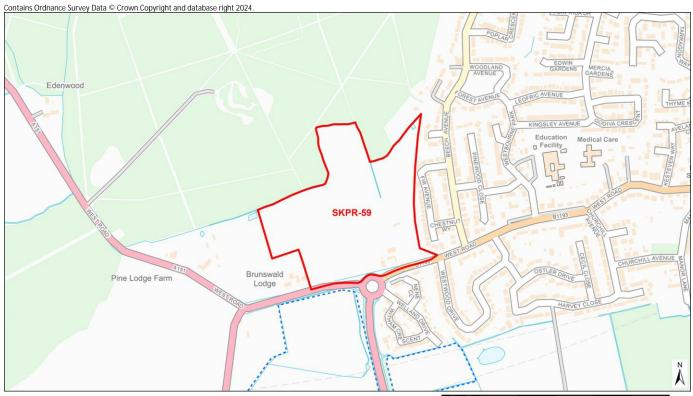


| Assessed Site                              | 200 0 200 400 600 800 1,000  |
|--|--|
| AIR QUALITY                                |  |
| Air Quality Management Area (AQMA)         | Distance: The nearest AQMA site is more than 15km away             |
|  | % Overlap with Site Boundary (if any):                             |
| BIODIVERSITY AND GEODIVERSITY              |  |
| Internationally Protected Site             | Distance: 4698m - Special Area of Conservation (SAC)               |
|  | % Overlap with Site Boundary (if any):                             |
| Site of Special Scientific Interest (SSSI) | Distance:2226m - Math and Elsea Wood                               |
|  | % Overlap with Site Boundary (if any):                             |
| Local Geological Site                      | Distance: 6065m - Baston No. 2 Pit                                 |
|  | % Overlap with Site Boundary (if any):                             |
| Regionally Important Geological Site       | Distance: 14619m - Tomling Hole                                    |
|  | % Overlap with Site Boundary (if any):                             |
| Local Wildlife Site                        | Distance: 1400m - Dyke Fen Drains                                  |
|  | % Overlap with Site Boundary (if any):                             |
| Local Nature Reserve                       | Distance: 7698m - Stanton's Pit                                    |
|  | % Overlap with Site Boundary (if any):                             |
| Ancient Woodland                           | Distance: 2101m - Bourne/Fox/Pillow Woods                          |
|  | % Overlap with Site Boundary (if any):                             |
| Priority Habitat                           | Distance: 839m - Coastal and floodplain grazing marsh              |
|  | % Overlap with Site Boundary (if any):                             |
|  |  |
|  | Distances 4050m - Device Of the Pater And Ot Device                |
| Grade I Listed Building                    | Distance: 1253m - Parish Church Of St Peter And St Paul            |
|  | No. of Grade I Listed Buildings within Site Boundary (if any): 0   |
| Grade II* Listed Building                  | Distance: 1432m - Red Hall   |
|  | No. of Grade II* Listed Buildings within Site Boundary (if any): 0 |
| Grade II Listed Building                   | Distance: 942m - 47, Eastgate                                      |
|  | No. of Grade II Listed Buildings within Site Boundary (if any): 0  |
| Scheduled Monument                         | Distance: 838m - Car Dyke, S of Dyke                               |
|  | % Overlap with Site Boundary (if any):                             |

| Conservation Area                            | Distance: 865m - Bourne Conservation Area  |
|--|--|
|  | % Overlap with Site Boundary (if any):   |
| Registered Park and Garden                   | Distance: 5887m - Grimsthorpe Castle   |
|  | % Overlap with Site Boundary (if any):   |
| LANDSCAPE                                    |  |
| Tree Preservation Order (TPO)                | Distance: 463m - 274- Bourne (76 Mill Drove)   |
|  | No. of TPO's within Site Boundary (if any): 0  |
|  |  |
| Flood Zone 2                                 | Distance: 0  |
|  | % Overlap with Site Boundary (if any): 18  |
| Flood Zone 3                                 | Distance: 173  |
|  | % Overlap with Site Boundary (if any): 0   |
| LAND, SOIL, AND WATER RESOURCES              |  |
| Agricultural Land Classification – Grade I   | % Overlap with Site Boundary (if any): No Overlap with Grade 1 Agricultural Land     |
| Agricultural Land Classification – Grade II  | % Overlap with Site Boundary (if any): 100% - Overlap with Grade 2 Agricultural Land |
| Agricultural Land Classification – Grade III | % Overlap with Site Boundary (if any): No Overlap with Grade 3 Agricultural Land     |
| Mineral Safeguarding Area                    | % Overlap with Site Boundary (if any):   |
| Mineral Consultation Area                    | % Overlap with Site Boundary (if any):   |
| River  | Distance: 154m   |
|  | % Overlap with Site Boundary (if any): 5   |
| Source Protection Zone                       | % Overlap with Site Boundary (if any): Direct Overlap with Source Protection Zone 1  |
| COMMUNITY WELLBEING                          |  |
| Employment Site                              | Distance: 432m - SKLP277   |
|  | % Overlap with Site Boundary (if any):   |
| Primary Service - Shop                       | Distance: 1064m  |
|  | No. of Shops within Site Boundary (if any): 0  |
| Primary Service – Primary School             | Distance: 932m   |
|  | No. of Primary Schools within Site Boundary (if any): 0                              |
| Primary Service – Secondary School/College   | Distance: 540m   |
|  | No. of Secondary Schools/Colleges within Site Boundary (if any): 0                   |
| Primary Service – Surgery                    | Distance: 980m   |
|  | No. of Surgeries within Site Boundary (if any): 0                                    |
| Town Centre                                  | Distance: 1038m - Bourne Town Centre   |
|  | % Overlap with Site Boundary (if any):   |
| Open Space                                   | Distance: 186m - Off Kingsway  |
|  | % Overlap with Site Boundary (if any):   |
| TRANSPORTATION                               |  |
| Bus Route                                    | Distance: 439m   |
| Bus Stop                                     | Distance: 426m   |
|  | No. of Bus Stops within Site Boundary (if any): 0                                    |
| Train Station                                | Distance: 13901m   |
|  | No. of Train Stations within Site Boundary (if any): 0                               |
| Public Right of Way (PROW)                   | Distance: 174m - Fp along Car Dyke from Bourne to Dyke                               |

# <u>SKPR-59</u>

| Site Name                    | Adjacent to Park Farm   |
|------------------------------|---|
| Site Area (ha)               | 12  |
| Contains Onderse Commun Date | © One of the state of the second state of the |



| Assessed Site                              | 100 0 100 200 300 400 500 m  |
|--|--|
| AIR QUALITY                                |  |
| Air Quality Management Area (AQMA)         | Distance: The nearest AQMA site is more than 15km away                 |
|  | % Overlap with Site Boundary (if any):                                 |
| BIODIVERSITY AND GEODIVERSITY              |  |
| Internationally Protected Site             | Distance: 5009m - Special Area of Conservation (SAC)                   |
|  | % Overlap with Site Boundary (if any):                                 |
| Site of Special Scientific Interest (SSSI) | Distance:1863m - Math and Elsea Wood                                   |
|  | % Overlap with Site Boundary (if any):                                 |
| Local Geological Site                      | Distance: 5297m - Stanton's Pit  |
|  | % Overlap with Site Boundary (if any):                                 |
| Regionally Important Geological Site       | Distance: 12788m - Tomling Hole  |
|  | % Overlap with Site Boundary (if any):                                 |
| Local Wildlife Site                        | Distance: 104m - Bourne Wood   |
|  | % Overlap with Site Boundary (if any):                                 |
| Local Nature Reserve                       | Distance: 5297m - Stanton's Pit  |
|  | % Overlap with Site Boundary (if any):                                 |
| Ancient Woodland                           | Distance: 103m - Bourne/Fox/Pillow Woods                               |
|  | % Overlap with Site Boundary (if any): 0.9                             |
| Priority Habitat                           | Distance: 104m - Deciduous woodland                                    |
|  | % Overlap with Site Boundary (if any): Deciduous woodland (0% Overlap) |
| HISTORIC ENVIRONMENT                       |  |
| Grade I Listed Building                    | Distance: 1421m - Parish Church Of St Peter And St Paul                |
|  | No. of Grade I Listed Buildings within Site Boundary (if any): 0       |
| Grade II* Listed Building                  | Distance: 1357m - Red Hall   |
|  | No. of Grade II* Listed Buildings within Site Boundary (if any): 0     |
| Grade II Listed Building                   | Distance: 935m - 91, West Street                                       |
|  | No. of Grade II Listed Buildings within Site Boundary (if any): 0      |
| Scheduled Monument                         | Distance: 885m - Bourne Castle   |
|  | % Overlap with Site Boundary (if any):                                 |

| Conservation Area                            | Distance: 489m - Bourne Conservation Area   |
|--|---|
|  | % Overlap with Site Boundary (if any):  |
| Registered Park and Garden                   | Distance: 3646m - Grimsthorpe Castle  |
|  | % Overlap with Site Boundary (if any):  |
| LANDSCAPE                                    |   |
| Tree Preservation Order (TPO)                | Distance: 380m - 21-Bourne (Pinewood Close)   |
|  | No. of TPO's within Site Boundary (if any): 0                                       |
|  |   |
| Flood Zone 2                                 | Distance: 1200  |
|  | % Overlap with Site Boundary (if any):  |
| Flood Zone 3                                 | Distance: 1204  |
|  | % Overlap with Site Boundary (if any):  |
| LAND, SOIL, AND WATER RESOURCES              |   |
| Agricultural Land Classification – Grade I   | % Overlap with Site Boundary (if any): No Overlap with Grade 1 Agricultural Land    |
| Agricultural Land Classification – Grade II  | % Overlap with Site Boundary (if any): No Overlap with Grade 2 Agricultural Land    |
| Agricultural Land Classification – Grade III | % Overlap with Site Boundary (if any): 91% - Overlap with Grade 3 Agricultural Land |
| Mineral Safeguarding Area                    | % Overlap with Site Boundary (if any):  |
| Mineral Consultation Area                    | % Overlap with Site Boundary (if any):  |
|  |   |
| River  | Distance: 1337m   |
|  | % Overlap with Site Boundary (if any):  |
| Source Protection Zone                       | % Overlap with Site Boundary (if any): Direct Overlap with Source Protection Zone 1 |
| COMMUNITY WELLBEING                          |   |
| Employment Site                              | Distance: 401m - SKLP236  |
|  | % Overlap with Site Boundary (if any):  |
| Primary Service - Shop                       | Distance: 886m  |
|  | No. of Shops within Site Boundary (if any): 0                                       |
| Primary Service – Primary School             | Distance: 546m  |
|  | No. of Primary Schools within Site Boundary (if any): 0                             |
| Primary Service – Secondary School/College   | Distance: 1536m   |
|  | No. of Secondary Schools/Colleges within Site Boundary (if any): 0                  |
| Primary Service – Surgery                    | Distance: 1069m   |
|  | No. of Surgeries within Site Boundary (if any): 0                                   |
| Town Centre                                  | Distance: 1047m - Bourne Town Centre  |
|  | % Overlap with Site Boundary (if any):  |
| Open Space                                   | Distance: 335m  |
|  | % Overlap with Site Boundary (if any):  |
| TRANSPORTATION                               |   |
| Bus Route                                    | Distance: 152m  |
| Bus Stop                                     | Distance: 269m  |
|  | No. of Bus Stops within Site Boundary (if any): 0                                   |
| Train Station                                | Distances 44450m  |
| Train Station                                | Distance: 14453m  |
| Train Station                                | No. of Train Stations within Site Boundary (if any): 0                              |

# <u>SKPR-60</u>

Site Name Lan

Land South off Milestone Road, Bourne

Site Area (ha)

| 15.83 |  |
|-------|--|
|       |  |

| Contains Ordnance Survey Data © Crown Copyright and database right 2024. | SKPR-60<br>Northorpe Fen  |
|--|---|
| Assessed Site  | 100 0 100 200 300 400 500 m   |
| AIR QUALITY  |   |
| Air Quality Management Area (AQMA)                                       | Distance: The nearest AQMA site is more than 15km away         % Overlap with Site Boundary (if any): |
| BIODIVERSITY AND GEODIVERSITY  |   |
| Internationally Protected Site   | Distance: 2873m - Special Area of Conservation (SAC)% Overlap with Site Boundary (if any):            |
| Site of Special Scientific Interest (SSSI)                               | Distance:469m - Math and Elsea Wood<br>% Overlap with Site Boundary (if any):                         |
| Local Geological Site  | Distance: 4245m - Baston No. 2 Pit         % Overlap with Site Boundary (if any):                     |
| Regionally Important Geological Site                                     | Distance:       % Overlap with Site Boundary (if any):  |
| Local Wildlife Site  | Distance: 2269m - Park Wood, Thurlby  |
|  | % Overlap with Site Boundary (if any):  |
| Local Nature Reserve   | Distance: 6890m - Stanton's Pit         % Overlap with Site Boundary (if any):                        |
| Ancient Woodland   | Distance: 472m - Math/Elsea Woods<br>% Overlap with Site Boundary (if any):                           |
| Priority Habitat   | Distance: 128m - Deciduous woodland         % Overlap with Site Boundary (if any):                    |
| HISTORIC ENVIRONMENT   |   |
| Grade I Listed Building  | Distance: 1618m - Parish Church Of St Peter And St Paul   |
| -  | No. of Grade I Listed Buildings within Site Boundary (if any): 0                                      |
| Grade II* Listed Building  | Distance: 1533m - Red Hall  |
|  | No. of Grade II* Listed Buildings within Site Boundary (if any): 0                                    |
| Grade II Listed Building   | Distance: 466m - Milestone On Northern Parish Boundary  |
| Osh a dida d Manazara d  | No. of Grade II Listed Buildings within Site Boundary (if any): 0                                     |
| Scheduled Monument   | Distance: 1661m - Bourne Castle<br>% Overlap with Site Boundary (if any):                             |

| Conservation Area                            | Distance: 1352m - Bourne Conservation Area   |
|--|--|
|  | % Overlap with Site Boundary (if any):   |
| Registered Park and Garden                   | Distance: 6252m - Grimsthorpe Castle   |
|  | % Overlap with Site Boundary (if any):   |
| LANDSCAPE                                    |  |
| Tree Preservation Order (TPO)                | Distance: 376m - 334- Bourne Hospital South Road                                     |
|  | No. of TPO's within Site Boundary (if any): 0  |
|  |  |
| Flood Zone 2                                 | Distance: 249  |
|  | % Overlap with Site Boundary (if any): 3   |
| Flood Zone 3                                 | Distance: 249  |
|  | % Overlap with Site Boundary (if any): 2   |
| LAND, SOIL, AND WATER RESOURCES              |  |
| Agricultural Land Classification – Grade I   | % Overlap with Site Boundary (if any): No Overlap with Grade 1 Agricultural Land     |
| Agricultural Land Classification – Grade II  | % Overlap with Site Boundary (if any): 100% - Overlap with Grade 2 Agricultural Land |
| Agricultural Land Classification – Grade III | % Overlap with Site Boundary (if any): No Overlap with Grade 3 Agricultural Land     |
| Mineral Safeguarding Area                    | % Overlap with Site Boundary (if any):   |
| Mineral Consultation Area                    | % Overlap with Site Boundary (if any):   |
|  |  |
| River  | Distance: 240m   |
|  | % Overlap with Site Boundary (if any): 4   |
| Source Protection Zone                       | % Overlap with Site Boundary (if any): Direct Overlap with Source Protection Zone 1  |
| COMMUNITY WELLBEING                          |  |
| Employment Site                              | Distance: 1304m - SKLP279  |
|  | % Overlap with Site Boundary (if any):   |
| Primary Service - Shop                       | Distance: 371m   |
|  | No. of Shops within Site Boundary (if any): 0  |
| Primary Service – Primary School             | Distance: 1178m  |
|  | No. of Primary Schools within Site Boundary (if any): 0                              |
| Primary Service – Secondary School/College   | Distance: 1285m  |
|  | No. of Secondary Schools/Colleges within Site Boundary (if any): 0                   |
| Primary Service – Surgery                    | Distance: 1944m  |
|  | No. of Surgeries within Site Boundary (if any): 0                                    |
| Town Centre                                  | Distance: 1681m - Bourne Town Centre   |
|  | % Overlap with Site Boundary (if any):   |
| Open Space                                   | Distance: 309m - Finn Close  |
|  | % Overlap with Site Boundary (if any):   |
| TRANSPORTATION                               |  |
| Bus Route                                    | Distance: 470m   |
| Bus Stop                                     | Distance: 523m   |
|  | No. of Bus Stops within Site Boundary (if any): 0                                    |
| Train Station                                | Distance: 14222m   |
|  | No. of Train Stations within Site Boundary (if any): 0                               |
|  |  |

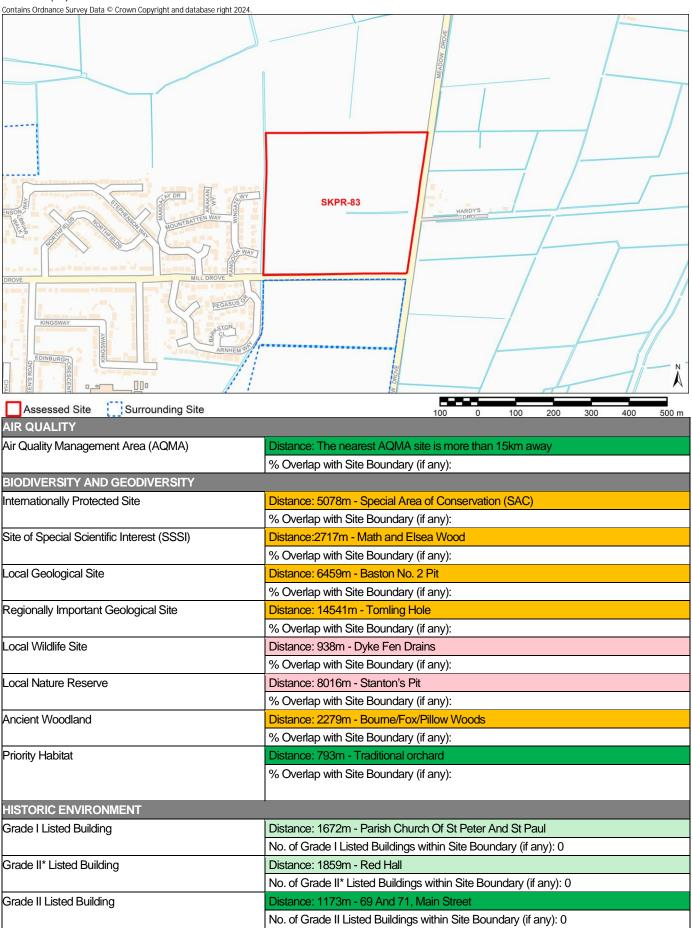
### <u>SKPR-83</u>

Site Name Land north of Mill Drove, Bourne

Site Area (ha)

Scheduled Monument

15.5



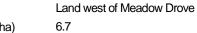
Distance: 400m - Car Dyke, S of Dyke % Overlap with Site Boundary (if any):

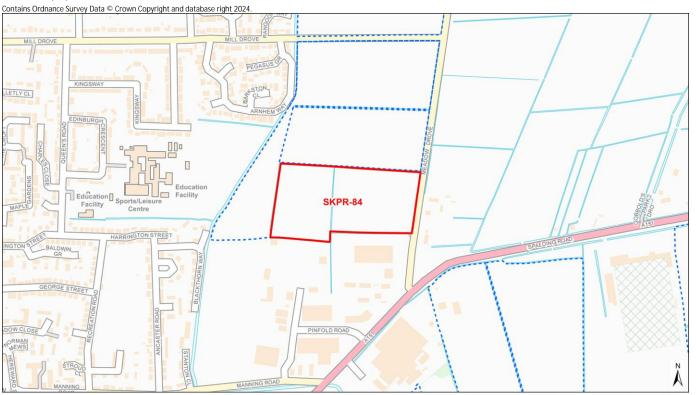
| Conservation Area                            | Distance: 1046m - Bourne Conservation Area   |
|--|--|
|  | % Overlap with Site Boundary (if any):   |
| Registered Park and Garden                   | Distance: 5858m - Grimsthorpe Castle   |
|  | % Overlap with Site Boundary (if any):   |
| LANDSCAPE                                    |  |
| Tree Preservation Order (TPO)                | Distance: 509m - 274- Bourne (76 Mill Drove)   |
|  | No. of TPO's within Site Boundary (if any): 0  |
|  |  |
| Flood Zone 2                                 | Distance: 141  |
|  | % Overlap with Site Boundary (if any): 3   |
| Flood Zone 3                                 | Distance: 173  |
|  | % Overlap with Site Boundary (if any): 1   |
| LAND, SOIL, AND WATER RESOURCES              |  |
| Agricultural Land Classification – Grade I   | % Overlap with Site Boundary (if any): No Overlap with Grade 1 Agricultural Land                 |
| Agricultural Land Classification – Grade II  | % Overlap with Site Boundary (if any): 97% - Overlap with Grade 2 Agricultural Land              |
| Agricultural Land Classification – Grade III | % Overlap with Site Boundary (if any): 3% - Overlap with Grade 3 Agricultural Land               |
| Mineral Safeguarding Area                    | % Overlap with Site Boundary (if any):   |
| Mineral Consultation Area                    | % Overlap with Site Boundary (if any):   |
| River  | Distance: 183m   |
|  | % Overlap with Site Boundary (if any): 4   |
| Source Protection Zone                       | % Overlap with Site Boundary (if any): Direct overlap with Source Protection Zones 2/2c and/or 3 |
| COMMUNITY WELLBEING                          |  |
| Employment Site                              | Distance: 832m - SKLP277   |
|  | % Overlap with Site Boundary (if any):   |
| Primary Service - Shop                       | Distance: 1350m  |
|  | No. of Shops within Site Boundary (if any): 0  |
| Primary Service – Primary School             | Distance: 1386m  |
|  | No. of Primary Schools within Site Boundary (if any): 0  |
| Primary Service – Secondary School/College   | Distance: 823m   |
|  | No. of Secondary Schools/Colleges within Site Boundary (if any): 0                               |
| Primary Service – Surgery                    | Distance: 1133m  |
|  | No. of Surgeries within Site Boundary (if any): 0  |
| Town Centre                                  | Distance: 1350m - Bourne Town Centre   |
|  | % Overlap with Site Boundary (if any):   |
| Open Space                                   | Distance: 245m - Wingate Way   |
|  | % Overlap with Site Boundary (if any):   |
| TRANSPORTATION                               |  |
| Bus Route                                    | Distance: 868m   |
| Bus Stop                                     | Distance: 811m   |
|  | No. of Bus Stops within Site Boundary (if any): 0  |
| Train Station                                | Distance: 13751m   |
|  | No. of Train Stations within Site Boundary (if any): 0   |
|  |  |

### <u>SKPR-84</u>

Site Name

Site Area (ha)





| Assessed Site                              | 100 0 100 200 300 400 500 m  |
|--|--|
| AIR QUALITY                                |  |
| Air Quality Management Area (AQMA)         | Distance: The nearest AQMA site is more than 15km away             |
|  | % Overlap with Site Boundary (if any):                             |
| BIODIVERSITY AND GEODIVERSITY              |  |
| Internationally Protected Site             | Distance: 4568m - Special Area of Conservation (SAC)               |
|  | % Overlap with Site Boundary (if any):                             |
| Site of Special Scientific Interest (SSSI) | Distance:2084m - Math and Elsea Wood                               |
|  | % Overlap with Site Boundary (if any):                             |
| Local Geological Site                      | Distance: 5933m - Baston No. 2 Pit                                 |
|  | % Overlap with Site Boundary (if any):                             |
| Regionally Important Geological Site       | Distance: 14675m - Tomling Hole                                    |
|  | % Overlap with Site Boundary (if any):                             |
| Local Wildlife Site                        | Distance: 1531m - Dyke Fen Drains                                  |
|  | % Overlap with Site Boundary (if any):                             |
| Local Nature Reserve                       | Distance: 7632m - Stanton's Pit                                    |
|  | % Overlap with Site Boundary (if any):                             |
| Ancient Woodland                           | Distance: 2086m - Math/Elsea Woods                                 |
|  | % Overlap with Site Boundary (if any):                             |
| Priority Habitat                           | Distance: 827m - Coastal and floodplain grazing marsh              |
|  | % Overlap with Site Boundary (if any):                             |
| HISTORIC ENVIRONMENT                       |  |
| Grade I Listed Building                    | Distance: 1161m - Parish Church Of St Peter And St Paul            |
|  | No. of Grade I Listed Buildings within Site Boundary (if any): 0   |
| Grade II* Listed Building                  | Distance: 1334m - Red Hall   |
|  | No. of Grade II* Listed Buildings within Site Boundary (if any): 0 |
| Grade II Listed Building                   | Distance: 797m - 47, Eastgate                                      |
|  | No. of Grade II Listed Buildings within Site Boundary (if any): 0  |
| Scheduled Monument                         | Distance: 983m - Car Dyke, S of Dyke                               |
|  | % Overlap with Site Boundary (if any):                             |

| Conservation Area                            | Distance: 885m - Bourne Conservation Area  |
|--|--|
|  | % Overlap with Site Boundary (if any):   |
| Registered Park and Garden                   | Distance: 5929m - Grimsthorpe Castle   |
|  | % Overlap with Site Boundary (if any):   |
| LANDSCAPE                                    |  |
| Tree Preservation Order (TPO)                | Distance: 565m - 274- Bourne (76 Mill Drove)   |
|  | No. of TPO's within Site Boundary (if any): 0  |
|  |  |
| Flood Zone 2                                 | Distance: 68   |
|  | % Overlap with Site Boundary (if any): 1   |
| Flood Zone 3                                 | Distance: 255  |
|  | % Overlap with Site Boundary (if any):   |
| LAND, SOIL, AND WATER RESOURCES              |  |
| Agricultural Land Classification – Grade I   | % Overlap with Site Boundary (if any): No Overlap with Grade 1 Agricultural Land                 |
| Agricultural Land Classification – Grade II  | % Overlap with Site Boundary (if any): 100% - Overlap with Grade 2 Agricultural Land             |
| Agricultural Land Classification – Grade III | % Overlap with Site Boundary (if any): No Overlap with Grade 3 Agricultural Land                 |
| Mineral Safeguarding Area                    | % Overlap with Site Boundary (if any):   |
| Mineral Consultation Area                    | % Overlap with Site Boundary (if any):   |
|  |  |
| River  | Distance: 235m   |
|  | % Overlap with Site Boundary (if any):   |
| Source Protection Zone                       | % Overlap with Site Boundary (if any): Direct overlap with Source Protection Zones 2/2c and/or 3 |
| COMMUNITY WELLBEING                          |  |
| Employment Site                              | Distance: 319m - SKLP277   |
|  | % Overlap with Site Boundary (if any):   |
| Primary Service - Shop                       | Distance: 1040m  |
|  | No. of Shops within Site Boundary (if any): 0  |
| Primary Service – Primary School             | Distance: 824m   |
|  | No. of Primary Schools within Site Boundary (if any): 0  |
| Primary Service – Secondary School/College   | Distance: 550m   |
|  | No. of Secondary Schools/Colleges within Site Boundary (if any): 0                               |
| Primary Service – Surgery                    | Distance: 1009m  |
|  | No. of Surgeries within Site Boundary (if any): 0  |
| Town Centre                                  | Distance: 979m - Bourne Town Centre  |
|  | % Overlap with Site Boundary (if any):   |
| Open Space                                   | Distance: 231m - Spalding Road/Meadow Drove  |
|  | % Overlap with Site Boundary (if any):   |
| TRANSPORTATION                               |  |
| Bus Route                                    | Distance: 320m   |
| Bus Stop                                     | Distance: 295m   |
|  | No. of Bus Stops within Site Boundary (if any): 0  |
| Train Station                                | Distance: 13919m   |
|  |  |
|  | No. of Train Stations within Site Boundary (if any): 0   |

## <u>SKPR-99</u>

| Site Name      | Land to the south of Mill Drove and west of Meadow Drove |
|----------------|--|
| Site Area (ha) | 6.75   |

Site Area (ha) 6.75

| Contains Ordnance Survey Data © Crown Copyright and database right 2024.  |  |
|---|--|
| EPHENSON<br>REAL TO THE REAL OF T | HARDYS DRO   |
|   | SKPR-99  |
| States<br>BALDWIN<br>GR   | EPALDING ROAD  |
| Assessed Site   | 100 0 100 200 300 400 500 m  |
| AIR QUALITY   |  |
| Air Quality Management Area (AQMA)  | Distance: The nearest AQMA site is more than 15km away   |
|   | % Overlap with Site Boundary (if any):   |
| BIODIVERSITY AND GEODIVERSITY   |  |
| Internationally Protected Site  | Distance: 4833m - Special Area of Conservation (SAC)   |
|   | % Overlap with Site Boundary (if any):   |
| Site of Special Scientific Interest (SSSI)  | % Overlap with Site Boundary (if any):<br>Distance:2427m - Math and Elsea Wood   |
| Site of Special Scientific Interest (SSSI)  | Distance:2427m - Math and Elsea Wood   |
| Site of Special Scientific Interest (SSSI)  |  |
|   | Distance:2427m - Math and Elsea Wood% Overlap with Site Boundary (if any):Distance: 6205m - Baston No. 2 Pit   |
|   | Distance:2427m - Math and Elsea Wood         % Overlap with Site Boundary (if any):  |
| Local Geological Site   | Distance:2427m - Math and Elsea Wood         % Overlap with Site Boundary (if any):         Distance: 6205m - Baston No. 2 Pit         % Overlap with Site Boundary (if any):  |
| Local Geological Site   | Distance:2427m - Math and Elsea Wood% Overlap with Site Boundary (if any):Distance: 6205m - Baston No. 2 Pit% Overlap with Site Boundary (if any):Distance: 14615m - Tomling Hole  |
| Local Geological Site<br>Regionally Important Geological Site   | Distance:2427m - Math and Elsea Wood         % Overlap with Site Boundary (if any):         Distance: 6205m - Baston No. 2 Pit         % Overlap with Site Boundary (if any):         Distance: 14615m - Tomling Hole         % Overlap with Site Boundary (if any):   |
| Local Geological Site<br>Regionally Important Geological Site   | Distance:2427m - Math and Elsea Wood% Overlap with Site Boundary (if any):Distance: 6205m - Baston No. 2 Pit% Overlap with Site Boundary (if any):Distance: 14615m - Tomling Hole% Overlap with Site Boundary (if any):Distance: 1201m - Dyke Fen Drains   |
| Local Geological Site<br>Regionally Important Geological Site<br>Local Wildlife Site  | Distance:2427m - Math and Elsea Wood% Overlap with Site Boundary (if any):Distance: 6205m - Baston No. 2 Pit% Overlap with Site Boundary (if any):Distance: 14615m - Tomling Hole% Overlap with Site Boundary (if any):Distance: 1201m - Dyke Fen Drains% Overlap with Site Boundary (if any):Distance: 7847m - Stanton's Pit% Overlap with Site Boundary (if any):  |
| Local Geological Site<br>Regionally Important Geological Site<br>Local Wildlife Site  | Distance:2427m - Math and Elsea Wood% Overlap with Site Boundary (if any):Distance: 6205m - Baston No. 2 Pit% Overlap with Site Boundary (if any):Distance: 14615m - Tomling Hole% Overlap with Site Boundary (if any):Distance: 1201m - Dyke Fen Drains% Overlap with Site Boundary (if any):Distance: 7847m - Stanton's Pit% Overlap with Site Boundary (if any):Distance: 7847m - Stanton's Pit% Overlap with Site Boundary (if any):Distance: 2190m - Bourne/Fox/Pillow Woods  |
| Local Geological Site<br>Regionally Important Geological Site<br>Local Wildlife Site<br>Local Nature Reserve<br>Ancient Woodland  | Distance:2427m - Math and Elsea Wood% Overlap with Site Boundary (if any):Distance: 6205m - Baston No. 2 Pit% Overlap with Site Boundary (if any):Distance: 14615m - Tomling Hole% Overlap with Site Boundary (if any):Distance: 1201m - Dyke Fen Drains% Overlap with Site Boundary (if any):Distance: 7847m - Stanton's Pit% Overlap with Site Boundary (if any):Distance: 2190m - Bourne/Fox/Pillow Woods% Overlap with Site Boundary (if any):   |
| Local Geological Site<br>Regionally Important Geological Site<br>Local Wildlife Site<br>Local Nature Reserve  | Distance:2427m - Math and Elsea Wood% Overlap with Site Boundary (if any):Distance: 6205m - Baston No. 2 Pit% Overlap with Site Boundary (if any):Distance: 14615m - Tomling Hole% Overlap with Site Boundary (if any):Distance: 1201m - Dyke Fen Drains% Overlap with Site Boundary (if any):Distance: 7847m - Stanton's Pit% Overlap with Site Boundary (if any):Distance: 2190m - Bourne/Fox/Pillow Woods% Overlap with Site Boundary (if any):Distance: 2190m - Bourne/Fox/Pillow Woods% Overlap with Site Boundary (if any):  |
| Local Geological Site<br>Regionally Important Geological Site<br>Local Wildlife Site<br>Local Nature Reserve<br>Ancient Woodland  | Distance:2427m - Math and Elsea Wood% Overlap with Site Boundary (if any):Distance: 6205m - Baston No. 2 Pit% Overlap with Site Boundary (if any):Distance: 14615m - Tomling Hole% Overlap with Site Boundary (if any):Distance: 1201m - Dyke Fen Drains% Overlap with Site Boundary (if any):Distance: 7847m - Stanton's Pit% Overlap with Site Boundary (if any):Distance: 2190m - Bourne/Fox/Pillow Woods% Overlap with Site Boundary (if any):   |
| Local Geological Site<br>Regionally Important Geological Site<br>Local Wildlife Site<br>Local Nature Reserve<br>Ancient Woodland  | Distance:2427m - Math and Elsea Wood% Overlap with Site Boundary (if any):Distance: 6205m - Baston No. 2 Pit% Overlap with Site Boundary (if any):Distance: 14615m - Tomling Hole% Overlap with Site Boundary (if any):Distance: 1201m - Dyke Fen Drains% Overlap with Site Boundary (if any):Distance: 7847m - Stanton's Pit% Overlap with Site Boundary (if any):Distance: 2190m - Bourne/Fox/Pillow Woods% Overlap with Site Boundary (if any):Distance: 2190m - Bourne/Fox/Pillow Woods% Overlap with Site Boundary (if any):  |
| Local Geological Site<br>Regionally Important Geological Site<br>Local Wildlife Site<br>Local Nature Reserve<br>Ancient Woodland<br>Priority Habitat  | Distance:2427m - Math and Elsea Wood% Overlap with Site Boundary (if any):Distance: 6205m - Baston No. 2 Pit% Overlap with Site Boundary (if any):Distance: 14615m - Tomling Hole% Overlap with Site Boundary (if any):Distance: 1201m - Dyke Fen Drains% Overlap with Site Boundary (if any):Distance: 7847m - Stanton's Pit% Overlap with Site Boundary (if any):Distance: 2190m - Bourne/Fox/Pillow Woods% Overlap with Site Boundary (if any):Distance: 2190m - Bourne/Fox/Pillow Woods% Overlap with Site Boundary (if any):  |
| Local Geological Site<br>Regionally Important Geological Site<br>Local Wildlife Site<br>Local Nature Reserve<br>Ancient Woodland<br>Priority Habitat<br>HISTORIC ENVIRONMENT  | Distance:2427m - Math and Elsea Wood         % Overlap with Site Boundary (if any):         Distance: 6205m - Baston No. 2 Pit         % Overlap with Site Boundary (if any):         Distance: 14615m - Tomling Hole         % Overlap with Site Boundary (if any):         Distance: 1201m - Toyke Fen Drains         % Overlap with Site Boundary (if any):         Distance: 7847m - Stanton's Pit         % Overlap with Site Boundary (if any):         Distance: 2190m - Bourne/Fox/Pillow Woods         % Overlap with Site Boundary (if any):         Distance: 825m - Coastal and floodplain grazing marsh         % Overlap with Site Boundary (if any):  |
| Local Geological Site<br>Regionally Important Geological Site<br>Local Wildlife Site<br>Local Nature Reserve<br>Ancient Woodland<br>Priority Habitat<br>HISTORIC ENVIRONMENT  | Distance: 2427m - Math and Elsea Wood         % Overlap with Site Boundary (if any):         Distance: 6205m - Baston No. 2 Pit         % Overlap with Site Boundary (if any):         Distance: 14615m - Tomling Hole         % Overlap with Site Boundary (if any):         Distance: 1201m - Dyke Fen Drains         % Overlap with Site Boundary (if any):         Distance: 7847m - Stanton's Pit         % Overlap with Site Boundary (if any):         Distance: 2190m - Bourne/Fox/Pillow Woods         % Overlap with Site Boundary (if any):         Distance: 825m - Coastal and floodplain grazing marsh         % Overlap with Site Boundary (if any):         Distance: 1433m - Parish Church Of St Peter And St Paul  |
| Local Geological Site Regionally Important Geological Site Local Wildlife Site Local Nature Reserve Ancient Woodland Priority Habitat HISTORIC ENVIRONMENT Grade I Listed Building  | Distance:2427m - Math and Elsea Wood         % Overlap with Site Boundary (if any):         Distance: 6205m - Baston No. 2 Pit         % Overlap with Site Boundary (if any):         Distance: 14615m - Tomling Hole         % Overlap with Site Boundary (if any):         Distance: 1201m - Dyke Fen Drains         % Overlap with Site Boundary (if any):         Distance: 7847m - Stanton's Pit         % Overlap with Site Boundary (if any):         Distance: 2190m - Bourne/Fox/Pillow Woods         % Overlap with Site Boundary (if any):         Distance: 2190m - Bourne/Fox/Pillow Woods         % Overlap with Site Boundary (if any):         Distance: 825m - Coastal and floodplain grazing marsh         % Overlap with Site Boundary (if any):         Distance: 1433m - Parish Church Of St Peter And St Paul         No. of Grade I Listed Buildings within Site Boundary (if any): 0   |
| Local Geological Site Regionally Important Geological Site Local Wildlife Site Local Nature Reserve Ancient Woodland Priority Habitat HISTORIC ENVIRONMENT Grade I Listed Building  | Distance: 2427m - Math and Elsea Wood         % Overlap with Site Boundary (if any):         Distance: 6205m - Baston No. 2 Pit         % Overlap with Site Boundary (if any):         Distance: 14615m - Tomling Hole         % Overlap with Site Boundary (if any):         Distance: 1201m - Dyke Fen Drains         % Overlap with Site Boundary (if any):         Distance: 7847m - Stanton's Pit         % Overlap with Site Boundary (if any):         Distance: 2190m - Boume/Fox/Pillow Woods         % Overlap with Site Boundary (if any):         Distance: 2190m - Boume/Fox/Pillow Woods         % Overlap with Site Boundary (if any):         Distance: 2190m - Boume/Fox/Pillow Woods         % Overlap with Site Boundary (if any):         Distance: 825m - Coastal and floodplain grazing marsh         % Overlap with Site Boundary (if any):         Distance: 1433m - Parish Church Of St Peter And St Paul         No. of Grade I Listed Buildings within Site Boundary (if any): 0         Distance: 1616m - Red Hall   |
| Local Geological Site Regionally Important Geological Site Local Wildlife Site Local Nature Reserve Ancient Woodland Priority Habitat HISTORIC ENVIRONMENT Grade I Listed Building Grade II* Listed Building  | Distance:2427m - Math and Elsea Wood         % Overlap with Site Boundary (if any):         Distance: 6205m - Baston No. 2 Pit         % Overlap with Site Boundary (if any):         Distance: 14615m - Tomling Hole         % Overlap with Site Boundary (if any):         Distance: 1201m - Dyke Fen Drains         % Overlap with Site Boundary (if any):         Distance: 7847m - Stanton's Pit         % Overlap with Site Boundary (if any):         Distance: 2190m - Boume/Fox/Pillow Woods         % Overlap with Site Boundary (if any):         Distance: 825m - Coastal and floodplain grazing marsh         % Overlap with Site Boundary (if any):         Distance: 1433m - Parish Church Of St Peter And St Paul         No. of Grade I Listed Buildings within Site Boundary (if any): 0         Distance: 1616m - Red Hall         No. of Grade II* Listed Buildings within Site Boundary (if any): 0   |
| Local Geological Site Regionally Important Geological Site Local Wildlife Site Local Nature Reserve Ancient Woodland Priority Habitat HISTORIC ENVIRONMENT Grade I Listed Building Grade II* Listed Building  | Distance:2427m - Math and Elsea Wood         % Overlap with Site Boundary (if any):         Distance: 6205m - Baston No. 2 Pit         % Overlap with Site Boundary (if any):         Distance: 14615m - Tomling Hole         % Overlap with Site Boundary (if any):         Distance: 1201m - Dyke Fen Drains         % Overlap with Site Boundary (if any):         Distance: 7847m - Stanton's Pit         % Overlap with Site Boundary (if any):         Distance: 2190m - Boume/Fox/Pillow Woods         % Overlap with Site Boundary (if any):         Distance: 825m - Coastal and floodplain grazing marsh         % Overlap with Site Boundary (if any):         Distance: 825m - Coastal and floodplain grazing marsh         % Overlap with Site Boundary (if any):         Distance: 1433m - Parish Church Of St Peter And St Paul         No. of Grade I Listed Buildings within Site Boundary (if any): 0         Distance: 1616m - Red Hall         No. of Grade II* Listed Buildings within Site Boundary (if any): 0         Distance: 1140m - 47, Eastgate   |
| Local Geological Site Regionally Important Geological Site Local Wildlife Site Local Nature Reserve Ancient Woodland Priority Habitat HISTORIC ENVIRONMENT Grade I Listed Building Grade II* Listed Building Grade II Listed Building   | Distance:2427m - Math and Elsea Wood         % Overlap with Site Boundary (if any):         Distance: 6205m - Baston No. 2 Pit         % Overlap with Site Boundary (if any):         Distance: 14615m - Tomling Hole         % Overlap with Site Boundary (if any):         Distance: 14615m - Tomling Hole         % Overlap with Site Boundary (if any):         Distance: 1201m - Dyke Fen Drains         % Overlap with Site Boundary (if any):         Distance: 7847m - Stanton's Pit         % Overlap with Site Boundary (if any):         Distance: 2190m - Bourne/Fox/Pillow Woods         % Overlap with Site Boundary (if any):         Distance: 2190m - Bourne/Fox/Pillow Woods         % Overlap with Site Boundary (if any):         Distance: 825m - Coastal and floodplain grazing marsh         % Overlap with Site Boundary (if any):         Distance: 1433m - Parish Church Of St Peter And St Paul         No. of Grade I Listed Buildings within Site Boundary (if any): 0         Distance: 1616m - Red Hall         No. of Grade II* Listed Buildings within Site Boundary (if any): 0         Distance: 1140m - 47, Eastgate         No. of Grade II Listed Buildings within Site Boundary (if any): 0 |

| Conservation Area                            | Distance: 940m - Bourne Conservation Area  |
|--|--|
|  | % Overlap with Site Boundary (if any):   |
| Registered Park and Garden                   | Distance: 5900m - Grimsthorpe Castle   |
|  | % Overlap with Site Boundary (if any):   |
| LANDSCAPE                                    |  |
| Tree Preservation Order (TPO)                | Distance: 448m - 274- Bourne (76 Mill Drove)   |
|  | No. of TPO's within Site Boundary (if any): 0  |
|  |  |
| Flood Zone 2                                 | Distance: 49   |
|  | % Overlap with Site Boundary (if any): 11  |
| Flood Zone 3                                 | Distance: 168  |
|  | % Overlap with Site Boundary (if any): 0   |
| LAND, SOIL, AND WATER RESOURCES              |  |
| Agricultural Land Classification – Grade I   | % Overlap with Site Boundary (if any): No Overlap with Grade 1 Agricultural Land                 |
| Agricultural Land Classification – Grade II  | % Overlap with Site Boundary (if any): 100% - Overlap with Grade 2 Agricultural Land             |
| Agricultural Land Classification – Grade III | % Overlap with Site Boundary (if any): No Overlap with Grade 3 Agricultural Land                 |
| Mineral Safeguarding Area                    | % Overlap with Site Boundary (if any):   |
| Mineral Consultation Area                    | % Overlap with Site Boundary (if any):   |
|  |  |
| River  | Distance: 164m   |
|  | % Overlap with Site Boundary (if any): 5   |
| Source Protection Zone                       | % Overlap with Site Boundary (if any): Direct overlap with Source Protection Zones 2/2c and/or 3 |
| COMMUNITY WELLBEING                          |  |
| Employment Site                              | Distance: 562m - SKLP277   |
|  | % Overlap with Site Boundary (if any):   |
| Primary Service - Shop                       | Distance: 1188m  |
|  | No. of Shops within Site Boundary (if any): 0  |
| Primary Service – Primary School             | Distance: 1124m  |
|  | No. of Primary Schools within Site Boundary (if any): 0  |
| Primary Service – Secondary School/College   | Distance: 649m   |
|  | No. of Secondary Schools/Colleges within Site Boundary (if any): 0                               |
| Primary Service – Surgery                    | Distance: 1045m  |
|  | No. of Surgeries within Site Boundary (if any): 0  |
| Town Centre                                  | Distance: 1173m - Bourne Town Centre   |
|  | % Overlap with Site Boundary (if any):   |
| Open Space                                   | Distance: 270m - Amhem Way   |
|  | % Overlap with Site Boundary (if any):   |
| TRANSPORTATION                               |  |
| Bus Route                                    | Distance: 588m   |
| Bus Stop                                     | Distance: 589m   |
|  | No. of Bus Stops within Site Boundary (if any): 0  |
| Train Station                                | Distance: 13810m   |
|  |  |
|  | No. of Train Stations within Site Boundary (if any): 0   |

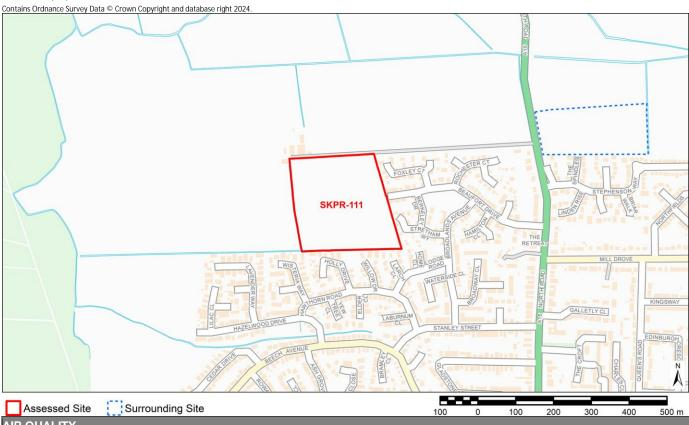
### <u>SKPR-111</u>

Site Name

Land at Beaufort Drive, Bourne

# Site Area (ha)

6



| Air Quality Management Area (AQMA)         | Distance: The nearest AQMA site is more than 15km away             |
|--|--|
|  | % Overlap with Site Boundary (if any):                             |
| BIODIVERSITY AND GEODIVERSITY              |  |
| Internationally Protected Site             | Distance: 5849m - Special Area of Conservation (SAC)               |
|  | % Overlap with Site Boundary (if any):                             |
| Site of Special Scientific Interest (SSSI) | Distance:2669m - Math and Elsea Wood                               |
|  | % Overlap with Site Boundary (if any):                             |
| Local Geological Site                      | Distance: 6653m - Stanton's Pit                                    |
|  | % Overlap with Site Boundary (if any):                             |
| Regionally Important Geological Site       | Distance: 13047m - Tomling Hole                                    |
|  | % Overlap with Site Boundary (if any):                             |
| Local Wildlife Site                        | Distance: 713m - Bourne Wood                                       |
|  | % Overlap with Site Boundary (if any):                             |
| Local Nature Reserve                       | Distance: 6653m - Stanton's Pit                                    |
|  | % Overlap with Site Boundary (if any):                             |
| Ancient Woodland                           | Distance: 711m - Bourne/Fox/Pillow Woods                           |
|  | % Overlap with Site Boundary (if any):                             |
| Priority Habitat                           | Distance: 713m - Deciduous woodland                                |
|  | % Overlap with Site Boundary (if any):                             |
| HISTORIC ENVIRONMENT                       |  |
| Grade I Listed Building                    | Distance: 1405m - Parish Church Of St Peter And St Paul            |
|  | No. of Grade I Listed Buildings within Site Boundary (if any): 0   |
| Grade II* Listed Building                  | Distance: 1529m - Red Hall   |
|  | No. of Grade II* Listed Buildings within Site Boundary (if any): 0 |
| Grade II Listed Building                   | Distance: 751m - Cawthorpe House                                   |
|  | No. of Grade II Listed Buildings within Site Boundary (if any): 0  |
| Scheduled Monument                         | Distance: 1206m - Bourne Castle                                    |
|  | % Overlap with Site Boundary (if any):                             |

| Conservation Area                            | Distance: 502m - Bourne Conservation Area   |
|--|---|
|  | % Overlap with Site Boundary (if any):  |
| Registered Park and Garden                   | Distance: 4308m - Grimsthorpe Castle  |
|  | % Overlap with Site Boundary (if any):  |
| LANDSCAPE                                    |   |
| Tree Preservation Order (TPO)                | Distance: 412m - 302- Bourne, 105 North Road No 2   |
|  | No. of TPO's within Site Boundary (if any): 0   |
|  |   |
| Flood Zone 2                                 | Distance: 925   |
|  | % Overlap with Site Boundary (if any):  |
| Flood Zone 3                                 | Distance: 929   |
|  | % Overlap with Site Boundary (if any):  |
| LAND, SOIL, AND WATER RESOURCES              |   |
| Agricultural Land Classification – Grade I   | % Overlap with Site Boundary (if any): No Overlap with Grade 1 Agricultural Land                |
| Agricultural Land Classification – Grade II  | % Overlap with Site Boundary (if any): No Overlap with Grade 2 Agricultural Land                |
| Agricultural Land Classification – Grade III | % Overlap with Site Boundary (if any): 17% - Overlap with Grade 3 Agricultural Land             |
| Mineral Safeguarding Area                    | % Overlap with Site Boundary (if any):  |
| Mineral Consultation Area                    | % Overlap with Site Boundary (if any):  |
| D  |   |
| River  | Distance: 1176m   |
|  | % Overlap with Site Boundary (if any):  |
| Source Protection Zone                       | % Overlap with Site Boundary (if any): Direct Overlap with Source Protection Zone 1             |
| COMMUNITY WELLBEING                          |   |
| Employment Site                              | Distance: 1623m - SKLP236   |
|  | % Overlap with Site Boundary (if any):  |
| Primary Service - Shop                       | Distance: 851m  |
|  | No. of Shops within Site Boundary (if any): 0   |
| Primary Service – Primary School             | Distance: 1096m   |
|  | No. of Primary Schools within Site Boundary (if any): 0   |
| Primary Service – Secondary School/College   | Distance: 1091m   |
|  | No. of Secondary Schools/Colleges within Site Boundary (if any): 0                              |
| Primary Service – Surgery                    | Distance: 636m  |
| ,      | No. of Surgeries within Site Boundary (if any): 0   |
| Town Centre                                  | Distance: 911m - Bourne Town Centre   |
|  | % Overlap with Site Boundary (if any):  |
| Open Space                                   | Distance: 121m - Holly Drive  |
|  | % Overlap with Site Boundary (if any): 0  |
| TRANSPORTATION                               |   |
| Bus Route                                    | Distance: 521m  |
| Bus Stop                                     | Distance: 610m  |
| Dus Stop                                     |   |
|  | No. of Bus Stops within Site Boundary (if any): 0   |
| Train Station                                | No. of Bus Stops within Site Boundary (if any): 0<br>Distance: Train station further than 15kmm |
|  |   |

### SKPR-131

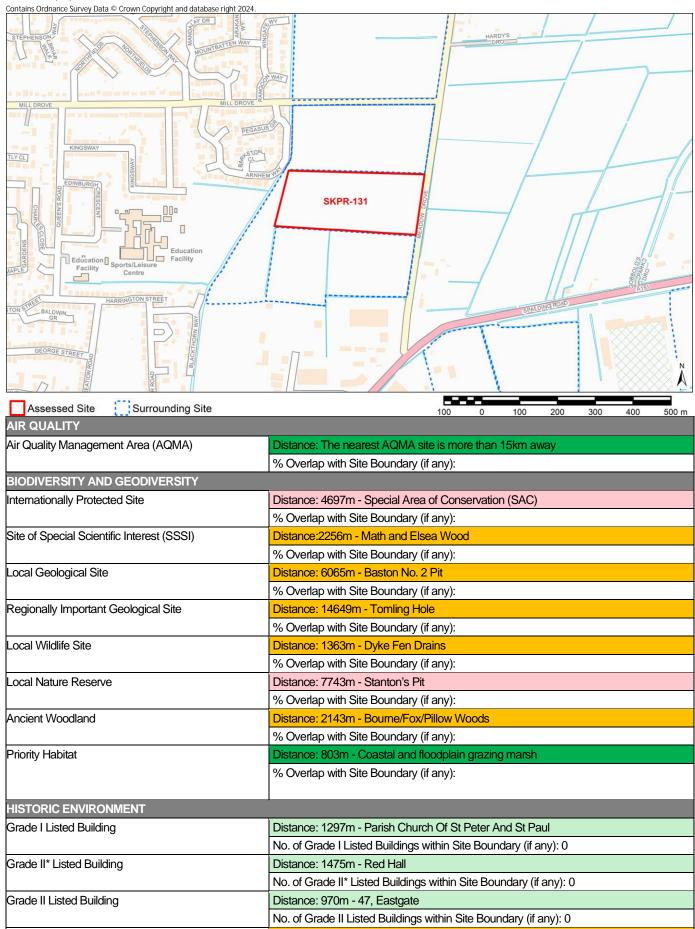
Site Name

Land to the West of Meadow Drove, Bourne

Site Area (ha)

Scheduled Monument

5.7



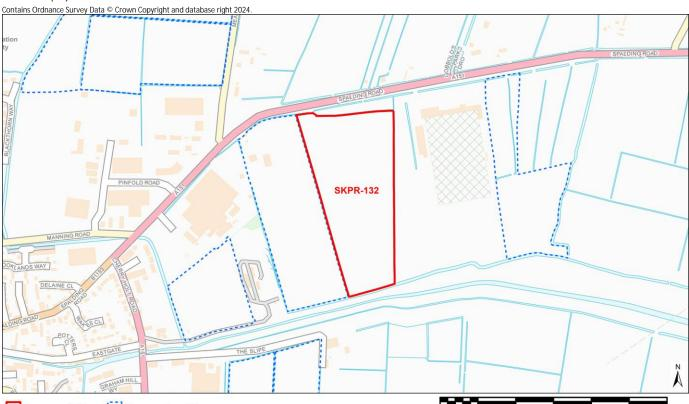
Distance: 824m - Car Dyke, S of Dyke % Overlap with Site Boundary (if any):

| Conservation Area                            | Distance: 904m - Bourne Conservation Area  |
|--|--|
|  | % Overlap with Site Boundary (if any):   |
| Registered Park and Garden                   | Distance: 5919m - Grimsthorpe Castle   |
|  | % Overlap with Site Boundary (if any):   |
| LANDSCAPE                                    |  |
| Tree Preservation Order (TPO)                | Distance: 485m - 274- Bourne (76 Mill Drove)   |
|  | No. of TPO's within Site Boundary (if any): 0  |
|  |  |
| Flood Zone 2                                 | Distance: 0  |
|  | % Overlap with Site Boundary (if any): 55  |
| Flood Zone 3                                 | Distance: 196  |
|  | % Overlap with Site Boundary (if any):   |
| LAND, SOIL, AND WATER RESOURCES              |  |
| Agricultural Land Classification – Grade I   | % Overlap with Site Boundary (if any): No Overlap with Grade 1 Agricultural Land                 |
| Agricultural Land Classification – Grade II  | % Overlap with Site Boundary (if any): 100% - Overlap with Grade 2 Agricultural Land             |
| Agricultural Land Classification – Grade III | % Overlap with Site Boundary (if any): No Overlap with Grade 3 Agricultural Land                 |
| Mineral Safeguarding Area                    | % Overlap with Site Boundary (if any):   |
| Mineral Consultation Area                    | % Overlap with Site Boundary (if any):   |
|  |  |
| River  | Distance: 177m   |
|  | % Overlap with Site Boundary (if any): 0   |
| Source Protection Zone                       | % Overlap with Site Boundary (if any): Direct overlap with Source Protection Zones 2/2c and/or 3 |
| COMMUNITY WELLBEING                          |  |
| Employment Site                              | Distance: 426m - SKLP277   |
|  | % Overlap with Site Boundary (if any):   |
| Primary Service - Shop                       | Distance: 1109m  |
|  | No. of Shops within Site Boundary (if any): 0  |
| Primary Service – Primary School             | Distance: 974m   |
|  | No. of Primary Schools within Site Boundary (if any): 0  |
| Primary Service – Secondary School/College   | Distance: 582m   |
|  | No. of Secondary Schools/Colleges within Site Boundary (if any): 0                               |
| Primary Service – Surgery                    | Distance: 1018m  |
|  | No. of Surgeries within Site Boundary (if any): 0  |
| Town Centre                                  | Distance: 1083m - Bourne Town Centre   |
|  | % Overlap with Site Boundary (if any):   |
| Open Space                                   | Distance: 222m - Off Kingsway  |
|  | % Overlap with Site Boundary (if any):   |
| TRANSPORTATION                               |  |
| Bus Route                                    | Distance: 439m   |
| Bus Stop                                     | Distance: 431m   |
|  | No. of Bus Stops within Site Boundary (if any): 0  |
| Train Station                                | Distance: 13858m   |
|  | No. of Train Stations within Site Boundary (if any): 0   |
|  | Distance: 197m - Fp along Car Dyke from Bourne to Dyke   |

# SKPR-132

Site Name Land to the South of Spalding Road (A151), Bourne 8.9

Site Area (ha)



| Assessed Site                              | 100 0 100 200 300 400 500 m  |
|--|--|
| AIR QUALITY                                |  |
| Air Quality Management Area (AQMA)         | Distance: The nearest AQMA site is more than 15km away             |
|  | % Overlap with Site Boundary (if any):                             |
| BIODIVERSITY AND GEODIVERSITY              |  |
| Internationally Protected Site             | Distance: 3988m - Special Area of Conservation (SAC)               |
|  | % Overlap with Site Boundary (if any):                             |
| Site of Special Scientific Interest (SSSI) | Distance:1958m - Math and Elsea Wood                               |
|  | % Overlap with Site Boundary (if any):                             |
| Local Geological Site                      | Distance: 5367m - Baston No. 2 Pit                                 |
|  | % Overlap with Site Boundary (if any):                             |
| Regionally Important Geological Site       | Distance:  |
|  | % Overlap with Site Boundary (if any):                             |
| Local Wildlife Site                        | Distance: 1767m - Dyke Fen Drains                                  |
|  | % Overlap with Site Boundary (if any):                             |
| Local Nature Reserve                       | Distance: 7960m - Stanton's Pit                                    |
|  | % Overlap with Site Boundary (if any):                             |
| Ancient Woodland                           | Distance: 1961m - Math/Elsea Woods                                 |
|  | % Overlap with Site Boundary (if any):                             |
| Priority Habitat                           | Distance: 463m - Coastal and floodplain grazing marsh              |
|  | % Overlap with Site Boundary (if any):                             |
|  |  |
| HISTORIC ENVIRONMENT                       |  |
| Grade I Listed Building                    | Distance: 1501m - Parish Church Of St Peter And St Paul            |
|  | No. of Grade I Listed Buildings within Site Boundary (if any): 0   |
| Grade II* Listed Building                  | Distance: 1629m - Red Hall   |
|  | No. of Grade II* Listed Buildings within Site Boundary (if any): 0 |
| Grade II Listed Building                   | Distance: 805m - 47, Eastgate                                      |
|  | No. of Grade II Listed Buildings within Site Boundary (if any): 0  |
| Scheduled Monument                         | Distance: 1491m - Car Dyke, S of Dyke                              |
|  | % Overlap with Site Boundary (if any):                             |

| Conservation Area                            | Distance: 1123m - Bourne Conservation Area   |
|--|--|
|  | % Overlap with Site Boundary (if any):   |
| Registered Park and Garden                   | Distance: 6482m - Grimsthorpe Castle   |
|  | % Overlap with Site Boundary (if any):   |
| LANDSCAPE                                    |  |
| Tree Preservation Order (TPO)                | Distance: 974m - 166-Bourne (Eastgate House)   |
|  | No. of TPO's within Site Boundary (if any): 0  |
|  |  |
| Flood Zone 2                                 | Distance: 0  |
|  | % Overlap with Site Boundary (if any): 100   |
| Flood Zone 3                                 | Distance: 0  |
|  | % Overlap with Site Boundary (if any): 73  |
| LAND, SOIL, AND WATER RESOURCES              |  |
| Agricultural Land Classification – Grade I   | % Overlap with Site Boundary (if any): No Overlap with Grade 1 Agricultural Land     |
| Agricultural Land Classification – Grade II  | % Overlap with Site Boundary (if any): 100% - Overlap with Grade 2 Agricultural Land |
| Agricultural Land Classification – Grade III | % Overlap with Site Boundary (if any): No Overlap with Grade 3 Agricultural Land     |
| Mineral Safeguarding Area                    | % Overlap with Site Boundary (if any):   |
| Mineral Consultation Area                    | % Overlap with Site Boundary (if any):   |
|  |  |
| River  | Distance: 267m   |
|  | % Overlap with Site Boundary (if any):   |
| Source Protection Zone                       | % Overlap with Site Boundary (if any): Direct Overlap with Source Protection Zone 1  |
| COMMUNITY WELLBEING                          |  |
| Employment Site                              | Distance: 98m - SKLP277  |
|  | % Overlap with Site Boundary (if any):   |
| Primary Service - Shop                       | Distance: 1346m  |
|  | No. of Shops within Site Boundary (if any): 0  |
| Primary Service – Primary School             | Distance: 1138m  |
|  | No. of Primary Schools within Site Boundary (if any): 0                              |
| Primary Service – Secondary School/College   | Distance: 1174m  |
|  | No. of Secondary Schools/Colleges within Site Boundary (if any): 0                   |
| Primary Service – Surgery                    | Distance: 1634m  |
|  | No. of Surgeries within Site Boundary (if any): 0                                    |
| Town Centre                                  | Distance: 1391m - Bourne Town Centre   |
|  | % Overlap with Site Boundary (if any):   |
| Open Space                                   | Distance: 303m - Spalding Road/Meadow Drove  |
|  | % Overlap with Site Boundary (if any):   |
| TRANSPORTATION                               |  |
| Bus Route                                    | Distance: 201m   |
| Bus Stop                                     | Distance: 389m   |
|  | No. of Bus Stops within Site Boundary (if any): 0                                    |
| Train Station                                | Distance: 13452m   |
|  | No. of Train Stations within Site Boundary (if any): 0                               |
| Public Right of Way (PROW)                   | Distance: 904m - Fp along Car Dyke from Bourne to Dyke                               |

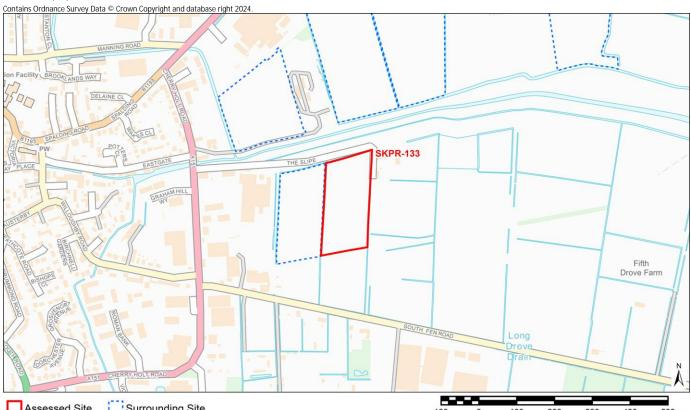
# <u>SKPR-133</u>

Site Name

Land to the South of The Slipe, Bourne

Site Area (ha)

2.9



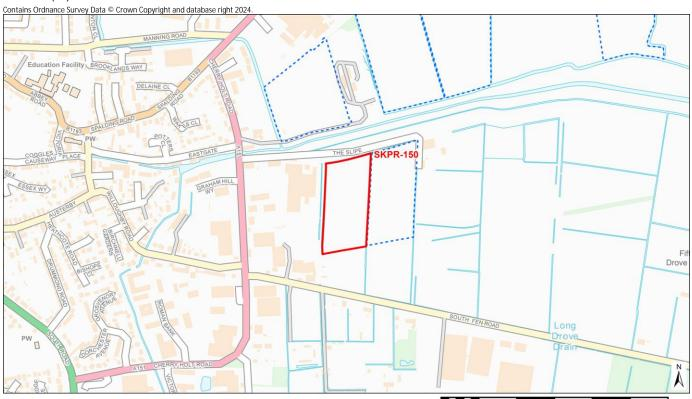
| Assessed Site Surrounding Site             | 100 0 100 200 300 400 500 m  |
|--|--|
| AIR QUALITY                                |  |
| Air Quality Management Area (AQMA)         | Distance: The nearest AQMA site is more than 15km away             |
|  | % Overlap with Site Boundary (if any):                             |
| BIODIVERSITY AND GEODIVERSITY              |  |
| Internationally Protected Site             | Distance: 3600m - Special Area of Conservation (SAC)               |
|  | % Overlap with Site Boundary (if any):                             |
| Site of Special Scientific Interest (SSSI) | Distance:1431m - Math and Elsea Wood                               |
|  | % Overlap with Site Boundary (if any):                             |
| Local Geological Site                      | Distance: 4965m - Baston No. 2 Pit                                 |
|  | % Overlap with Site Boundary (if any):                             |
| Regionally Important Geological Site       | Distance:  |
|  | % Overlap with Site Boundary (if any):                             |
| Local Wildlife Site                        | Distance: 2309m - Dyke Fen Drains                                  |
|  | % Overlap with Site Boundary (if any):                             |
| Local Nature Reserve                       | Distance: 7615m - Stanton's Pit                                    |
|  | % Overlap with Site Boundary (if any):                             |
| Ancient Woodland                           | Distance: 1434m - Math/Elsea Woods                                 |
|  | % Overlap with Site Boundary (if any):                             |
| Priority Habitat                           | Distance: 771m - Coastal and floodplain grazing marsh              |
|  | % Overlap with Site Boundary (if any):                             |
| HISTORIC ENVIRONMENT                       |  |
| Grade I Listed Building                    | Distance: 1317m - Parish Church Of St Peter And St Paul            |
|  | No. of Grade I Listed Buildings within Site Boundary (if any): 0   |
| Grade II* Listed Building                  | Distance: 1389m - Red Hall   |
|  | No. of Grade II* Listed Buildings within Site Boundary (if any): 0 |
| Grade II Listed Building                   | Distance: 539m - Anchor Inn  |
|  | No. of Grade II Listed Buildings within Site Boundary (if any): 0  |
| Scheduled Monument                         | Distance: 1477m - Bourne Castle                                    |
|  | % Overlap with Site Boundary (if any):                             |

| Conservation Area                            | Distance: 922m - Bourne Conservation Area  |
|--|--|
|  | % Overlap with Site Boundary (if any):   |
| Registered Park and Garden                   | Distance: 6378m - Grimsthorpe Castle   |
|  | % Overlap with Site Boundary (if any):   |
| LANDSCAPE                                    |  |
| Tree Preservation Order (TPO)                | Distance: 716m - 166-Bourne (Eastgate House)   |
|  | No. of TPO's within Site Boundary (if any): 0  |
|  |  |
| Flood Zone 2                                 | Distance: 76   |
|  | % Overlap with Site Boundary (if any):   |
| Flood Zone 3                                 | Distance: 172  |
|  | % Overlap with Site Boundary (if any):   |
| LAND, SOIL, AND WATER RESOURCES              |  |
| Agricultural Land Classification – Grade I   | % Overlap with Site Boundary (if any): No Overlap with Grade 1 Agricultural Land     |
| Agricultural Land Classification – Grade II  | % Overlap with Site Boundary (if any): 100% - Overlap with Grade 2 Agricultural Land |
| Agricultural Land Classification – Grade III | % Overlap with Site Boundary (if any): No Overlap with Grade 3 Agricultural Land     |
| Mineral Safeguarding Area                    | % Overlap with Site Boundary (if any):   |
| Mineral Consultation Area                    | % Overlap with Site Boundary (if any):   |
| River  | Distance: 164m   |
|  | % Overlap with Site Boundary (if any):   |
| Source Protection Zone                       | % Overlap with Site Boundary (if any): Direct Overlap with Source Protection Zone 1  |
| COMMUNITY WELLBEING                          |  |
| Employment Site                              | Distance: 217m - SKLP277   |
|  | % Overlap with Site Boundary (if any):   |
| Primary Service - Shop                       | Distance: 863m   |
|  | No. of Shops within Site Boundary (if any): 0  |
| Primary Service – Primary School             | Distance: 1006m  |
|  | No. of Primary Schools within Site Boundary (if any): 0                              |
| Primary Service – Secondary School/College   | Distance: 1274m  |
|  | No. of Secondary Schools/Colleges within Site Boundary (if any): 0                   |
| Primary Service – Surgery                    | Distance: 1624m  |
|  | No. of Surgeries within Site Boundary (if any): 0                                    |
| Town Centre                                  | Distance: 1271m - Bourne Town Centre   |
|  | % Overlap with Site Boundary (if any):   |
| Open Space                                   | Distance: 123m - South Fen Allotments  |
|  | % Overlap with Site Boundary (if any): 0   |
| TRANSPORTATION                               |  |
| Bus Route                                    | Distance: 556m   |
| Bus Stop                                     | Distance: 686m   |
|  | No. of Bus Stops within Site Boundary (if any): 0                                    |
| Train Station                                | Distance: 13716m   |
|  | No. of Train Stations within Site Boundary (if any): 0                               |
| Public Right of Way (PROW)                   | Distance: 675m - Part of Fp linking Bourne with Thurlby                              |

Site Name Land off The Slipe, South Fen, Bourne

Site Area (ha)

ea (ha) 2.8



| Assessed Site                              | 100 0 100 200 300 400 500 m  |
|--|--|
| AIR QUALITY                                |  |
| Air Quality Management Area (AQMA)         | Distance: The nearest AQMA site is more than 15km away             |
|  | % Overlap with Site Boundary (if any):                             |
| BIODIVERSITY AND GEODIVERSITY              |  |
| Internationally Protected Site             | Distance: 3634m - Special Area of Conservation (SAC)               |
|  | % Overlap with Site Boundary (if any):                             |
| Site of Special Scientific Interest (SSSI) | Distance:1337m - Math and Elsea Wood                               |
|  | % Overlap with Site Boundary (if any):                             |
| Local Geological Site                      | Distance: 5002m - Baston No. 2 Pit                                 |
|  | % Overlap with Site Boundary (if any):                             |
| Regionally Important Geological Site       | Distance:  |
|  | % Overlap with Site Boundary (if any):                             |
| Local Wildlife Site                        | Distance: 2352m - Dyke Fen Drains                                  |
|  | % Overlap with Site Boundary (if any):                             |
| Local Nature Reserve                       | Distance: 7491m - Stanton's Pit                                    |
|  | % Overlap with Site Boundary (if any):                             |
| Ancient Woodland                           | Distance: 1339m - Math/Elsea Woods                                 |
|  | % Overlap with Site Boundary (if any):                             |
| Priority Habitat                           | Distance: 895m - Coastal and floodplain grazing marsh              |
|  | % Overlap with Site Boundary (if any):                             |
|  |  |
| HISTORIC ENVIRONMENT                       |  |
| Grade I Listed Building                    | Distance: 1202m - Parish Church Of St Peter And St Paul            |
|  | No. of Grade I Listed Buildings within Site Boundary (if any): 0   |
| Grade II* Listed Building                  | Distance: 1268m - Red Hall   |
|  | No. of Grade II* Listed Buildings within Site Boundary (if any): 0 |
| Grade II Listed Building                   | Distance: 425m - Anchor Inn  |
|  | No. of Grade II Listed Buildings within Site Boundary (if any): 0  |
| Scheduled Monument                         | Distance: 1358m - Bourne Castle                                    |
|  | % Overlap with Site Boundary (if any):                             |

| Conservation Area                            | Distance: 804m - Bourne Conservation Area   |
|--|---|
|  | % Overlap with Site Boundary (if any):  |
| Registered Park and Garden                   | Distance: 6261m - Grimsthorpe Castle  |
|  | % Overlap with Site Boundary (if any):  |
| LANDSCAPE                                    |   |
| Tree Preservation Order (TPO)                | Distance: 600m - 166-Bourne (Eastgate House)  |
|  | No. of TPO's within Site Boundary (if any): 0                                       |
|  |   |
| Flood Zone 2                                 | Distance: 167   |
|  | % Overlap with Site Boundary (if any):  |
| Flood Zone 3                                 | Distance: 170   |
|  | % Overlap with Site Boundary (if any):  |
| LAND, SOIL, AND WATER RESOURCES              |   |
| Agricultural Land Classification – Grade I   | % Overlap with Site Boundary (if any): No Overlap with Grade 1 Agricultural Land    |
| Agricultural Land Classification – Grade II  | % Overlap with Site Boundary (if any): 37% - Overlap with Grade 2 Agricultural Land |
| Agricultural Land Classification – Grade III | % Overlap with Site Boundary (if any): No Overlap with Grade 3 Agricultural Land    |
| Mineral Safeguarding Area                    | % Overlap with Site Boundary (if any):  |
| Mineral Consultation Area                    | % Overlap with Site Boundary (if any):  |
|  |   |
| River  | Distance: 162m  |
|  | % Overlap with Site Boundary (if any):  |
| Source Protection Zone                       | % Overlap with Site Boundary (if any): Direct Overlap with Source Protection Zone 1 |
| COMMUNITY WELLBEING                          |   |
| Employment Site                              | Distance: 204m - SKLP279  |
|  | % Overlap with Site Boundary (if any):  |
| Primary Service - Shop                       | Distance: 749m  |
|  | No. of Shops within Site Boundary (if any): 0                                       |
| Primary Service – Primary School             | Distance: 901m  |
|  | No. of Primary Schools within Site Boundary (if any): 0                             |
| Primary Service – Secondary School/College   | Distance: 1149m   |
|  | No. of Secondary Schools/Colleges within Site Boundary (if any): 0                  |
| Primary Service – Surgery                    | Distance: 1513m   |
|  | No. of Surgeries within Site Boundary (if any): 0                                   |
| Town Centre                                  | Distance: 1162m - Bourne Town Centre  |
|  | % Overlap with Site Boundary (if any):  |
| Open Space                                   | Distance: 121m - South Fen Allotments   |
|  | % Overlap with Site Boundary (if any):  |
| TRANSPORTATION                               |   |
| Bus Route                                    | Distance: 483m  |
| Bus Stop                                     | Distance: 684m  |
|  | No. of Bus Stops within Site Boundary (if any): 0                                   |
|  | i toi oi bao etopo maini eto boandary (ii any): o                                   |
| Train Station                                | Distance: 13841m  |
| Train Station                                |   |

Site Name Land at North Road Bourne 3.6

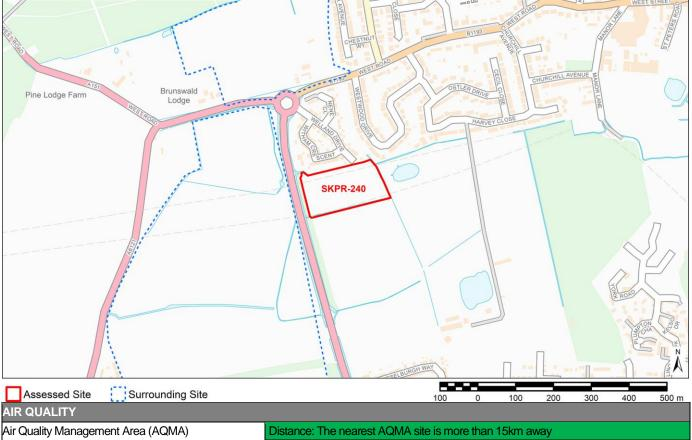


| Assessed Site                              | 100 0 100 200 300 400 500 m  |
|--|--|
| AIR QUALITY                                |  |
| Air Quality Management Area (AQMA)         | Distance: The nearest AQMA site is more than 15km away             |
|  | % Overlap with Site Boundary (if any):                             |
| BIODIVERSITY AND GEODIVERSITY              |  |
| Internationally Protected Site             | Distance: 5650m - Special Area of Conservation (SAC)               |
|  | % Overlap with Site Boundary (if any):                             |
| Site of Special Scientific Interest (SSSI) | Distance:2797m - Math and Elsea Wood                               |
|  | % Overlap with Site Boundary (if any):                             |
| Local Geological Site                      | Distance: 7021m - Baston No. 2 Pit                                 |
|  | % Overlap with Site Boundary (if any):                             |
| Regionally Important Geological Site       | Distance: 13606m - Tomling Hole                                    |
|  | % Overlap with Site Boundary (if any):                             |
| Local Wildlife Site                        | Distance: 1399m - Bourne Wood                                      |
|  | % Overlap with Site Boundary (if any):                             |
| Local Nature Reserve                       | Distance: 7304m - Stanton's Pit                                    |
|  | % Overlap with Site Boundary (if any):                             |
| Ancient Woodland                           | Distance: 1397m - Bourne/Fox/Pillow Woods                          |
|  | % Overlap with Site Boundary (if any):                             |
| Priority Habitat                           | Distance: 906m - Coastal and floodplain grazing marsh              |
|  | % Overlap with Site Boundary (if any):                             |
| HISTORIC ENVIRONMENT                       |  |
| Grade I Listed Building                    | Distance: 1467m - Parish Church Of St Peter And St Paul            |
| 5  | No. of Grade I Listed Buildings within Site Boundary (if any): 0   |
| Grade II* Listed Building                  | Distance: 1642m - Red Hall   |
|  | No. of Grade II* Listed Buildings within Site Boundary (if any): 0 |
| Grade II Listed Building                   | Distance: 803m - Cawthorpe House                                   |
| -  | No. of Grade II Listed Buildings within Site Boundary (if any): 0  |
| Scheduled Monument                         | Distance: 741m - Car Dyke, S of Dyke                               |
|  | % Overlap with Site Boundary (if any):                             |

| Conservation Area                            | Distance: 411m - Bourne Conservation Area  |
|--|--|
|  | % Overlap with Site Boundary (if any):   |
| Registered Park and Garden                   | Distance: 4907m - Grimsthorpe Castle   |
|  | % Overlap with Site Boundary (if any):   |
| LANDSCAPE                                    |  |
| Tree Preservation Order (TPO)                | Distance: 227m - 359A- Bourne, North Road  |
|  | No. of TPO's within Site Boundary (if any): 0  |
|  |  |
| Flood Zone 2                                 | Distance: 254  |
|  | % Overlap with Site Boundary (if any):   |
| Flood Zone 3                                 | Distance: 258  |
|  | % Overlap with Site Boundary (if any):   |
| LAND, SOIL, AND WATER RESOURCES              |  |
| Agricultural Land Classification – Grade I   | % Overlap with Site Boundary (if any): No Overlap with Grade 1 Agricultural Land                 |
| Agricultural Land Classification – Grade II  | % Overlap with Site Boundary (if any): No Overlap with Grade 2 Agricultural Land                 |
| Agricultural Land Classification – Grade III | % Overlap with Site Boundary (if any): 95% - Overlap with Grade 3 Agricultural Land              |
| Mineral Safeguarding Area                    | % Overlap with Site Boundary (if any):   |
| Mineral Consultation Area                    | % Overlap with Site Boundary (if any):   |
|  |  |
| River  | Distance: 705m   |
|  | % Overlap with Site Boundary (if any):   |
| Source Protection Zone                       | % Overlap with Site Boundary (if any): Direct overlap with Source Protection Zones 2/2c and/or 3 |
| COMMUNITY WELLBEING                          |  |
| Employment Site                              | Distance: 1467m - SKLP277  |
|  | % Overlap with Site Boundary (if any):   |
| Primary Service - Shop                       | Distance: 907m   |
|  | No. of Shops within Site Boundary (if any): 0  |
| Primary Service – Primary School             | Distance: 1378m  |
|  | No. of Primary Schools within Site Boundary (if any): 0  |
| Primary Service – Secondary School/College   | Distance: 737m   |
|  | No. of Secondary Schools/Colleges within Site Boundary (if any): 0                               |
| Primary Service – Surgery                    | Distance: 536m   |
|  | No. of Surgeries within Site Boundary (if any): 0  |
| Town Centre                                  | Distance: 959m - Bourne Town Centre  |
|  | % Overlap with Site Boundary (if any):   |
| Open Space                                   | Distance: 220m - Rochester Court   |
|  | % Overlap with Site Boundary (if any):   |
| TRANSPORTATION                               |  |
| Bus Route                                    | Distance: 123m   |
| Bus Stop                                     | Distance: 366m   |
|  | No. of Bus Stops within Site Boundary (if any): 0  |
| Train Station                                | Distance: 14676m   |
|  | No. of Train Stations within Site Boundary (if any): 0   |
|  |  |

Site Name Elsea Park Phase 10b, Bourne





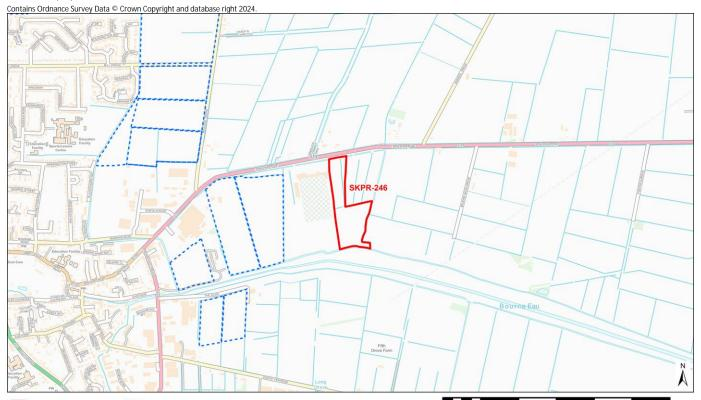
| Air Quality Management Area (AQIMA)        | Distance: The nearest AQIVIA site is more than 15km away           |
|--|--|
|  | % Overlap with Site Boundary (if any):                             |
| BIODIVERSITY AND GEODIVERSITY              |  |
| Internationally Protected Site             | Distance: 5120m - Special Area of Conservation (SAC)               |
|  | % Overlap with Site Boundary (if any):                             |
| Site of Special Scientific Interest (SSSI) | Distance:1406m - Math and Elsea Wood                               |
|  | % Overlap with Site Boundary (if any):                             |
| Local Geological Site                      | Distance: 5257m - Stanton's Pit                                    |
|  | % Overlap with Site Boundary (if any):                             |
| Regionally Important Geological Site       | Distance: 13168m - Tomling Hole                                    |
|  | % Overlap with Site Boundary (if any):                             |
| Local Wildlife Site                        | Distance: 569m - Bourne Wood                                       |
|  | % Overlap with Site Boundary (if any):                             |
| Local Nature Reserve                       | Distance: 5257m - Stanton's Pit                                    |
|  | % Overlap with Site Boundary (if any):                             |
| Ancient Woodland                           | Distance: 569m - Bourne/Fox/Pillow Woods                           |
|  | % Overlap with Site Boundary (if any):                             |
| Priority Habitat                           | Distance: 450m - Deciduous woodland                                |
|  | % Overlap with Site Boundary (if any):                             |
| HISTORIC ENVIRONMENT                       |  |
| Grade I Listed Building                    | Distance: 1259m - Parish Church Of St Peter And St Paul            |
|  | No. of Grade I Listed Buildings within Site Boundary (if any): 0   |
| Grade II* Listed Building                  | Distance: 1139m - Red Hall   |
|  | No. of Grade II* Listed Buildings within Site Boundary (if any): 0 |
| Grade II Listed Building                   | Distance: 871m - 91, West Street                                   |
|  | No. of Grade II Listed Buildings within Site Boundary (if any): 0  |
| Scheduled Monument                         | Distance: 715m - Bourne Castle                                     |
|  | % Overlap with Site Boundary (if any):                             |

| Conservation Area                            | Distance: 501m - Bourne Conservation Area   |
|--|---|
|  | % Overlap with Site Boundary (if any):  |
| Registered Park and Garden                   | Distance: 3940m - Grimsthorpe Castle  |
|  | % Overlap with Site Boundary (if any):  |
| LANDSCAPE                                    |   |
| Tree Preservation Order (TPO)                | Distance: 499m - 21-Bourne (Pinewood Close)   |
|  | No. of TPO's within Site Boundary (if any): 0                                       |
|  |   |
| Flood Zone 2                                 | Distance: 1007  |
|  | % Overlap with Site Boundary (if any):  |
| Flood Zone 3                                 | Distance: 1012  |
|  | % Overlap with Site Boundary (if any):  |
| LAND, SOIL, AND WATER RESOURCES              |   |
| Agricultural Land Classification – Grade I   | % Overlap with Site Boundary (if any): No Overlap with Grade 1 Agricultural Land    |
| Agricultural Land Classification – Grade II  | % Overlap with Site Boundary (if any): No Overlap with Grade 2 Agricultural Land    |
| Agricultural Land Classification – Grade III | % Overlap with Site Boundary (if any): 96% - Overlap with Grade 3 Agricultural Land |
| Mineral Safeguarding Area                    | % Overlap with Site Boundary (if any):  |
| Mineral Consultation Area                    | % Overlap with Site Boundary (if any):  |
|  |   |
| River  | Distance: 1157m   |
|  | % Overlap with Site Boundary (if any):  |
| Source Protection Zone                       | % Overlap with Site Boundary (if any): Direct Overlap with Source Protection Zone 1 |
| COMMUNITY WELLBEING                          |   |
| Employment Site                              | Distance: 0m - SKLP236  |
|  | % Overlap with Site Boundary (if any): 92   |
| Primary Service - Shop                       | Distance: 549m  |
|  | No. of Shops within Site Boundary (if any): 0                                       |
| Primary Service – Primary School             | Distance: 637m  |
|  | No. of Primary Schools within Site Boundary (if any): 0                             |
| Primary Service – Secondary School/College   | Distance: 1258m   |
|  | No. of Secondary Schools/Colleges within Site Boundary (if any): 0                  |
| Primary Service – Surgery                    | Distance: 1033m   |
|  | No. of Surgeries within Site Boundary (if any): 0                                   |
| Town Centre                                  | Distance: 980m - Bourne Town Centre   |
|  | % Overlap with Site Boundary (if any):  |
| Open Space                                   | Distance: 543m - Pinewood Close   |
|  | % Overlap with Site Boundary (if any):  |
| TRANSPORTATION                               |   |
| Bus Route                                    | Distance: 308m  |
| Bus Stop                                     | Distance: 392m  |
|  | No. of Bus Stops within Site Boundary (if any): 0                                   |
| Train Station                                | Distance: 14141m  |
|  | No. of Train Stations within Site Boundary (if any): 0                              |
| Public Right of Way (PROW)                   | Distance: 347m - South of Bourne Woods  |

Site Name Land Off Spalding Road, Bourne

# Site Area (ha)

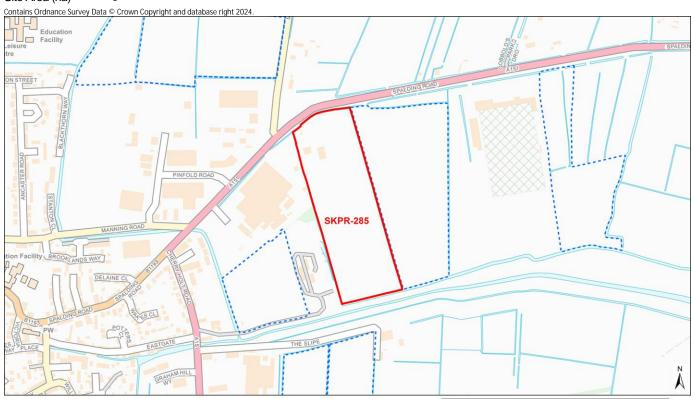
5.6



| Assessed Site                              | 200 0 200 400 600 800 1,000 m                                      |
|--|--|
| AIR QUALITY                                |  |
| Air Quality Management Area (AQMA)         | Distance: The nearest AQMA site is more than 15km away             |
|  | % Overlap with Site Boundary (if any):                             |
| BIODIVERSITY AND GEODIVERSITY              |  |
| Internationally Protected Site             | Distance: 3808m - Special Area of Conservation (SAC)               |
|  | % Overlap with Site Boundary (if any):                             |
| Site of Special Scientific Interest (SSSI) | Distance:2248m - Math and Elsea Wood                               |
|  | % Overlap with Site Boundary (if any):                             |
| Local Geological Site                      | Distance: 5232m - Baston No. 2 Pit                                 |
|  | % Overlap with Site Boundary (if any):                             |
| Regionally Important Geological Site       | Distance:  |
|  | % Overlap with Site Boundary (if any):                             |
| Local Wildlife Site                        | Distance: 1765m - Dyke Fen Drains                                  |
|  | % Overlap with Site Boundary (if any):                             |
| Local Nature Reserve                       | Distance: 8377m - Stanton's Pit                                    |
|  | % Overlap with Site Boundary (if any):                             |
| Ancient Woodland                           | Distance: 2251m - Math/Elsea Woods                                 |
|  | % Overlap with Site Boundary (if any):                             |
| Priority Habitat                           | Distance: 269m - Coastal and floodplain grazing marsh              |
|  | % Overlap with Site Boundary (if any):                             |
| HISTORIC ENVIRONMENT                       |  |
| Grade I Listed Building                    | Distance: 1936m - Parish Church Of St Peter And St Paul            |
|  | No. of Grade I Listed Buildings within Site Boundary (if any): 0   |
| Grade II* Listed Building                  | Distance: 2058m - Red Hall   |
|  | No. of Grade II* Listed Buildings within Site Boundary (if any): 0 |
| Grade II Listed Building                   | Distance: 1213m - 47, Eastgate                                     |
|  | No. of Grade II Listed Buildings within Site Boundary (if any): 0  |
| Scheduled Monument                         | Distance: 1697m - Car Dyke, S of Dyke                              |
|  | % Overlap with Site Boundary (if any):                             |

| Conservation Area                            | Distance: 1553m - Bourne Conservation Area   |
|--|--|
|  | % Overlap with Site Boundary (if any):   |
| Registered Park and Garden                   | Distance: 6917m - Grimsthorpe Castle   |
|  | % Overlap with Site Boundary (if any):   |
| LANDSCAPE                                    |  |
| Tree Preservation Order (TPO)                | Distance: 1390m - 166-Bourne (Eastgate House)  |
|  | No. of TPO's within Site Boundary (if any): 0  |
|  |  |
| Flood Zone 2                                 | Distance: 0  |
|  | % Overlap with Site Boundary (if any): 100   |
| Flood Zone 3                                 | Distance: 0  |
|  | % Overlap with Site Boundary (if any): 100   |
| LAND, SOIL, AND WATER RESOURCES              |  |
| Agricultural Land Classification – Grade I   | % Overlap with Site Boundary (if any): No Overlap with Grade 1 Agricultural Land     |
| Agricultural Land Classification – Grade II  | % Overlap with Site Boundary (if any): 100% - Overlap with Grade 2 Agricultural Land |
| Agricultural Land Classification – Grade III | % Overlap with Site Boundary (if any): No Overlap with Grade 3 Agricultural Land     |
| Mineral Safeguarding Area                    | % Overlap with Site Boundary (if any):   |
| Mineral Consultation Area                    | % Overlap with Site Boundary (if any):   |
|  |  |
| River  | Distance: 258m   |
|  | % Overlap with Site Boundary (if any):   |
| Source Protection Zone                       | % Overlap with Site Boundary (if any): No overlap with Source Protection Zones       |
|  |  |
| COMMUNITY WELLBEING                          |  |
| Employment Site                              | Distance: 528m - SKLP277   |
|  | % Overlap with Site Boundary (if any):   |
| Primary Service - Shop                       | Distance: 1682m  |
|  | No. of Shops within Site Boundary (if any): 0  |
| Primary Service – Primary School             | Distance: 1575m  |
|  | No. of Primary Schools within Site Boundary (if any): 0                              |
| Primary Service – Secondary School/College   | Distance: 1575m  |
|  | No. of Secondary Schools/Colleges within Site Boundary (if any): 0                   |
| Primary Service – Surgery                    | Distance: 2035m  |
|  | No. of Surgeries within Site Boundary (if any): 0                                    |
| Town Centre                                  | Distance: 1830m - Bourne Town Centre   |
|  | % Overlap with Site Boundary (if any):   |
| Open Space                                   | Distance: 657m - Bourne Sports Club  |
|  | % Overlap with Site Boundary (if any):   |
| TRANSPORTATION                               |  |
| Bus Route                                    | Distance: 260m   |
| Bus Stop                                     | Distance: 811m   |
|  | No. of Bus Stops within Site Boundary (if any): 0                                    |
| Train Station                                | Distance: 13016m   |
| I rain Station                               |  |
| I rain Station                               | No. of Train Stations within Site Boundary (if any): 0                               |

Site Name Land South of Spalding Road 8

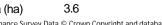


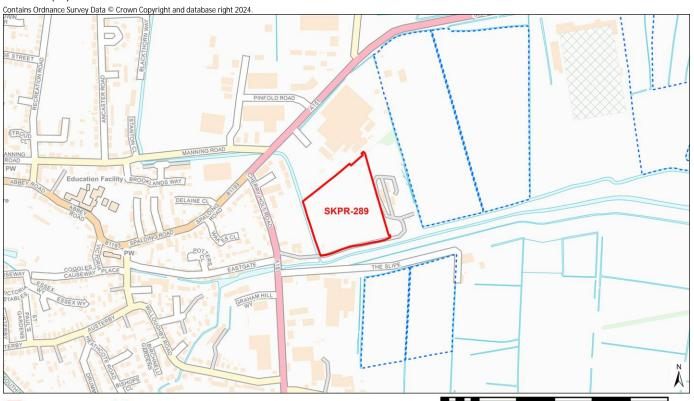
| Assessed Site                              | 100 0 100 200 300 400 500 m  |
|--|--|
| AIR QUALITY                                |  |
| Air Quality Management Area (AQMA)         | Distance: The nearest AQMA site is more than 15km away             |
|  | % Overlap with Site Boundary (if any):                             |
| BIODIVERSITY AND GEODIVERSITY              |  |
| Internationally Protected Site             | Distance: 4021m - Special Area of Conservation (SAC)               |
|  | % Overlap with Site Boundary (if any):                             |
| Site of Special Scientific Interest (SSSI) | Distance:1823m - Math and Elsea Wood                               |
|  | % Overlap with Site Boundary (if any):                             |
| Local Geological Site                      | Distance: 5389m - Baston No. 2 Pit                                 |
|  | % Overlap with Site Boundary (if any):                             |
| Regionally Important Geological Site       | Distance:  |
|  | % Overlap with Site Boundary (if any):                             |
| Local Wildlife Site                        | Distance: 1839m - Dyke Fen Drains                                  |
|  | % Overlap with Site Boundary (if any):                             |
| Local Nature Reserve                       | Distance: 7781m - Stanton's Pit                                    |
|  | % Overlap with Site Boundary (if any):                             |
| Ancient Woodland                           | Distance: 1825m - Math/Elsea Woods                                 |
|  | % Overlap with Site Boundary (if any):                             |
| Priority Habitat                           | Distance: 629m - Coastal and floodplain grazing marsh              |
|  | % Overlap with Site Boundary (if any):                             |
| HISTORIC ENVIRONMENT                       |  |
| Grade I Listed Building                    | Distance: 1322m - Parish Church Of St Peter And St Paul            |
|  | No. of Grade I Listed Buildings within Site Boundary (if any): 0   |
| Grade II* Listed Building                  | Distance: 1449m - Red Hall   |
|  | No. of Grade II* Listed Buildings within Site Boundary (if any): 0 |
| Grade II Listed Building                   | Distance: 631m - 47, Eastgate                                      |
|  | No. of Grade II Listed Buildings within Site Boundary (if any): 0  |
| Scheduled Monument                         | Distance: 1477m - Bourne Castle                                    |
|  | % Overlap with Site Boundary (if any):                             |

| Conservation Area                                     | Distance: 943m - Bourne Conservation Area  |
|---|--|
|   | % Overlap with Site Boundary (if any):   |
| Registered Park and Garden                            | Distance: 6316m - Grimsthorpe Castle   |
|   | % Overlap with Site Boundary (if any):   |
| LANDSCAPE   |  |
| Tree Preservation Order (TPO)                         | Distance: 797m - 166-Bourne (Eastgate House)   |
|   | No. of TPO's within Site Boundary (if any): 0  |
|   |  |
| Flood Zone 2  | Distance: 0  |
|   | % Overlap with Site Boundary (if any): 59  |
| Flood Zone 3  | Distance: 73   |
|   | % Overlap with Site Boundary (if any): 3   |
| LAND, SOIL, AND WATER RESOURCES                       |  |
| Agricultural Land Classification – Grade I            | % Overlap with Site Boundary (if any): No Overlap with Grade 1 Agricultural Land   |
| Agricultural Land Classification – Grade II           | % Overlap with Site Boundary (if any): 100% - Overlap with Grade 2 Agricultural Land   |
| Agricultural Land Classification – Grade III          | % Overlap with Site Boundary (if any): No Overlap with Grade 3 Agricultural Land   |
| Mineral Safeguarding Area                             | % Overlap with Site Boundary (if any):   |
| Mineral Consultation Area                             | % Overlap with Site Boundary (if any):   |
|   |  |
| River   | Distance: 252m   |
|   | % Overlap with Site Boundary (if any):   |
| Source Protection Zone                                | % Overlap with Site Boundary (if any): Direct Overlap with Source Protection Zone 1  |
| COMMUNITY WELLBEING                                   |  |
| Employment Site                                       | Distance: 0m - SKLP277   |
|   | % Overlap with Site Boundary (if any): 100   |
| Primary Service - Shop                                | Distance: 1198m  |
|   | No. of Shops within Site Boundary (if any): 0  |
| Primary Service – Primary School                      | Distance: 960m   |
|   | No. of Primary Schools within Site Boundary (if any): 0  |
| Primary Service – Secondary School/College            | Distance: 1046m  |
|   | No. of Secondary Schools/Colleges within Site Boundary (if any): 0   |
| Primary Service – Surgery                             | Distance: 1501m  |
|   | No. of Surgeries within Site Boundary (if any): 0  |
| Town Centre   |  |
| Town Centre   | Distance: 1216m - Bourne Town Centre   |
| Town Centre   |  |
| Town Centre<br>Open Space                             | Distance: 1216m - Bourne Town Centre   |
|   | Distance: 1216m - Bourne Town Centre         % Overlap with Site Boundary (if any):  |
|   | Distance: 1216m - Bourne Town Centre         % Overlap with Site Boundary (if any):         Distance: 273m - Spalding Road/Meadow Drove  |
| Open Space  | Distance: 1216m - Bourne Town Centre         % Overlap with Site Boundary (if any):         Distance: 273m - Spalding Road/Meadow Drove  |
| Open Space<br>TRANSPORTATION                          | Distance: 1216m - Bourne Town Centre         % Overlap with Site Boundary (if any):         Distance: 273m - Spalding Road/Meadow Drove         % Overlap with Site Boundary (if any):   |
| Open Space<br>TRANSPORTATION<br>Bus Route             | Distance: 1216m - Bourne Town Centre         % Overlap with Site Boundary (if any):         Distance: 273m - Spalding Road/Meadow Drove         % Overlap with Site Boundary (if any):         Distance: 220m  |
| Open Space<br>TRANSPORTATION<br>Bus Route             | Distance: 1216m - Bourne Town Centre         % Overlap with Site Boundary (if any):         Distance: 273m - Spalding Road/Meadow Drove         % Overlap with Site Boundary (if any):         Distance: 220m         Distance: 268m   |
| Open Space<br>TRANSPORTATION<br>Bus Route<br>Bus Stop | Distance: 1216m - Bourne Town Centre         % Overlap with Site Boundary (if any):         Distance: 273m - Spalding Road/Meadow Drove         % Overlap with Site Boundary (if any):         Distance: 220m         Distance: 268m         No. of Bus Stops within Site Boundary (if any): 0 |

Site Name

Land North of Bourne Eau and East of Car Dyke



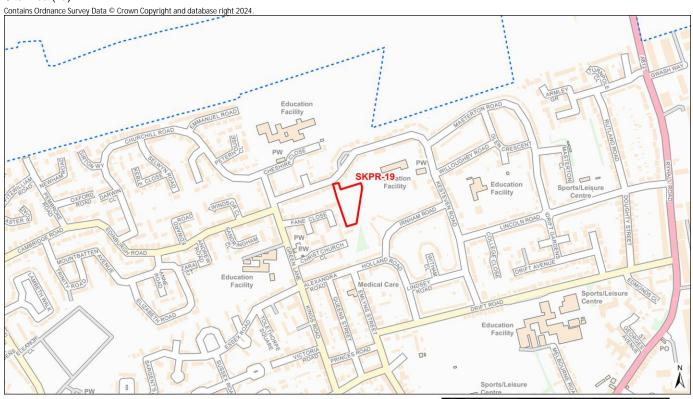


| Assessed Site                              | 100 0 100 200 300 400 500 m  |
|--|--|
| AIR QUALITY                                |  |
| Air Quality Management Area (AQMA)         | Distance: The nearest AQMA site is more than 15km away             |
|  | % Overlap with Site Boundary (if any):                             |
| BIODIVERSITY AND GEODIVERSITY              |  |
| Internationally Protected Site             | Distance: 3933m - Special Area of Conservation (SAC)               |
|  | % Overlap with Site Boundary (if any):                             |
| Site of Special Scientific Interest (SSSI) | Distance:1533m - Math and Elsea Wood                               |
|  | % Overlap with Site Boundary (if any):                             |
| Local Geological Site                      | Distance: 5300m - Baston No. 2 Pit                                 |
|  | % Overlap with Site Boundary (if any):                             |
| Regionally Important Geological Site       | Distance:  |
|  | % Overlap with Site Boundary (if any):                             |
| Local Wildlife Site                        | Distance: 2091m - Dyke Fen Drains                                  |
|  | % Overlap with Site Boundary (if any):                             |
| Local Nature Reserve                       | Distance: 7500m - Stanton's Pit                                    |
|  | % Overlap with Site Boundary (if any):                             |
| Ancient Woodland                           | Distance: 1536m - Math/Elsea Woods                                 |
|  | % Overlap with Site Boundary (if any):                             |
| Priority Habitat                           | Distance: 931m - Coastal and floodplain grazing marsh              |
|  | % Overlap with Site Boundary (if any):                             |
| HISTORIC ENVIRONMENT                       |  |
| Grade I Listed Building                    | Distance: 1081m - Parish Church Of St Peter And St Paul            |
|  | No. of Grade I Listed Buildings within Site Boundary (if any): 0   |
| Grade II* Listed Building                  | Distance: 1188m - Red Hall   |
|  | No. of Grade II* Listed Buildings within Site Boundary (if any): 0 |
| Grade II Listed Building                   | Distance: 337m - 47, Eastgate                                      |
|  | No. of Grade II Listed Buildings within Site Boundary (if any): 0  |
| Scheduled Monument                         | Distance: 1243m - Bourne Castle                                    |
|  | % Overlap with Site Boundary (if any):                             |

| Conservation Area                            | Distance: 689m - Bourne Conservation Area  |
|--|--|
|  | % Overlap with Site Boundary (if any):   |
| Registered Park and Garden                   | Distance: 6123m - Grimsthorpe Castle   |
|  | % Overlap with Site Boundary (if any):   |
| LANDSCAPE                                    |  |
| Tree Preservation Order (TPO)                | Distance: 513m - 166-Bourne (Eastgate House)   |
|  | No. of TPO's within Site Boundary (if any): 0  |
|  |  |
| Flood Zone 2                                 | Distance: 97   |
|  | % Overlap with Site Boundary (if any): 3   |
| Flood Zone 3                                 | Distance: 97   |
|  | % Overlap with Site Boundary (if any): 3   |
| LAND, SOIL, AND WATER RESOURCES              |  |
| Agricultural Land Classification – Grade I   | % Overlap with Site Boundary (if any): No Overlap with Grade 1 Agricultural Land   |
| Agricultural Land Classification – Grade II  | % Overlap with Site Boundary (if any): 50% - Overlap with Grade 2 Agricultural Land  |
| Agricultural Land Classification – Grade III | % Overlap with Site Boundary (if any): No Overlap with Grade 3 Agricultural Land   |
| Mineral Safeguarding Area                    | % Overlap with Site Boundary (if any):   |
| Mineral Consultation Area                    | % Overlap with Site Boundary (if any):   |
|  |  |
| River  | Distance: 83m  |
|  | % Overlap with Site Boundary (if any): 10  |
| Source Protection Zone                       | % Overlap with Site Boundary (if any): Direct overlap with Source Protection Zones 2/2c and/or 3   |
| COMMUNITY WELLBEING                          |  |
| Employment Site                              | Distance: 0m - SKLP279   |
|  | % Overlap with Site Boundary (if any): 100   |
| Primary Service - Shop                       | Distance: 900m   |
|  | No. of Shops within Site Boundary (if any): 0  |
| Primary Service – Primary School             | Distance: 735m   |
|  | No. of Primary Schools within Site Boundary (if any): 0  |
| Primary Service – Secondary School/College   | Distance: 1012m  |
|  | No. of Secondary Schools/Colleges within Site Boundary (if any): 0   |
| Primary Service – Surgery                    | Distance: 1356m  |
|  | No. of Surgeries within Site Boundary (if any): 0  |
| Town Centre                                  | Distance: 1003m - Bourne Town Centre   |
|  | % Overlap with Site Boundary (if any):   |
| Onen Space                                   |  |
| Open Space                                   | Distance: 421m - Spalding Road/Meadow Drove  |
| Open Space                                   | Distance: 421m - Spalding Road/Meadow Drove       % Overlap with Site Boundary (if any):   |
| Open Space<br>TRANSPORTATION                 |  |
|  |  |
| TRANSPORTATION                               | % Overlap with Site Boundary (if any):   |
| TRANSPORTATION<br>Bus Route                  | % Overlap with Site Boundary (if any):<br>Distance: 218m   |
| TRANSPORTATION<br>Bus Route                  | % Overlap with Site Boundary (if any):<br>Distance: 218m<br>Distance: 396m   |
| TRANSPORTATION<br>Bus Route<br>Bus Stop      | % Overlap with Site Boundary (if any):         Distance: 218m         Distance: 396m         No. of Bus Stops within Site Boundary (if any): 0 |

## <u>SKPR-19</u>

| Site Name      | Land at Kesteven Road |
|----------------|-----------------------|
| Site Area (ha) | 0.53                  |



| Assessed Site                              | 100 0 100 200 300 400 500 m  |
|--|--|
| AIR QUALITY                                |  |
| Air Quality Management Area (AQMA)         | Distance: The nearest AQMA site is more than 15km away               |
|  | % Overlap with Site Boundary (if any):                               |
| BIODIVERSITY AND GEODIVERSITY              |  |
| Internationally Protected Site             | Distance: 5480m - Special Area of Conservation (SAC)                 |
|  | % Overlap with Site Boundary (if any):                               |
| Site of Special Scientific Interest (SSSI) | Distance:2359m - Great Casterton Road Banks                          |
|  | % Overlap with Site Boundary (if any):                               |
| Local Geological Site                      | Distance: 8914m - Stanton's Pit                                      |
|  | % Overlap with Site Boundary (if any):                               |
| Regionally Important Geological Site       | Distance:  |
|  | % Overlap with Site Boundary (if any):                               |
| Local Wildlife Site                        | Distance: 622m - Stamford Cemetery                                   |
|  | % Overlap with Site Boundary (if any):                               |
| Local Nature Reserve                       | Distance: 8914m - Stanton's Pit                                      |
|  | % Overlap with Site Boundary (if any):                               |
| Ancient Woodland                           | Distance: 3069m - No Name Associated                                 |
|  | % Overlap with Site Boundary (if any):                               |
| Priority Habitat                           | Distance: 66m - Traditional orchard                                  |
|  | % Overlap with Site Boundary (if any):                               |
| HISTORIC ENVIRONMENT                       |  |
| Grade I Listed Building                    | Distance: 859m - Brazenose College Gate. Retaining Walls Of College. |
|  | No. of Grade I Listed Buildings within Site Boundary (if any): 0     |
| Grade II* Listed Building                  | Distance: 814m - 19, Broad Street                                    |
|  | No. of Grade II* Listed Buildings within Site Boundary (if any): 0   |
| Grade II Listed Building                   | Distance: 587m - Victorian Bandstand, Stamford Recreation Ground     |
|  | No. of Grade II Listed Buildings within Site Boundary (if any): 0    |
| Scheduled Monument                         | Distance: 858m - Brasenose Gate                                      |
|  | % Overlap with Site Boundary (if any):                               |

| Conservation Area                            | Distance: 142m - Stamford Northfields Conservation Area   |
|--|---|
|  | % Overlap with Site Boundary (if any):  |
| Registered Park and Garden                   | Distance: 1391m - Burghley House  |
|  | % Overlap with Site Boundary (if any):  |
| LANDSCAPE                                    |   |
| Tree Preservation Order (TPO)                | Distance: 96m - 358- Stamford, Green Lane   |
|  | No. of TPO's within Site Boundary (if any): 0   |
|  |   |
| Flood Zone 2                                 | Distance: 1047  |
|  | % Overlap with Site Boundary (if any):  |
| Flood Zone 3                                 | Distance: 1121  |
|  | % Overlap with Site Boundary (if any):  |
| LAND, SOIL, AND WATER RESOURCES              |   |
| Agricultural Land Classification – Grade I   | % Overlap with Site Boundary (if any): No Overlap with Grade 1 Agricultural Land                    |
| Agricultural Land Classification – Grade II  | % Overlap with Site Boundary (if any): No Overlap with Grade 2 Agricultural Land                    |
| Agricultural Land Classification – Grade III | % Overlap with Site Boundary (if any): No Overlap with Grade 3 Agricultural Land                    |
| Mineral Safeguarding Area                    | % Overlap with Site Boundary (if any): Limestone Mineral Safeguarding Area (96%<br>Overlap)         |
| Mineral Consultation Area                    | % Overlap with Site Boundary (if any):  |
| River  | Distance: 1113m   |
|  | % Overlap with Site Boundary (if any):  |
| Source Protection Zone                       | % Overlap with Site Boundary (if any): Direct overlap with Source Protection Zones 2/2c<br>and/or 3 |
| COMMUNITY WELLBEING                          |   |
| Employment Site                              | Distance: 955m - SKLP322  |
|  | % Overlap with Site Boundary (if any):  |
| Primary Service - Shop                       | Distance: 205m  |
|  | No. of Shops within Site Boundary (if any): 0   |
| Primary Service – Primary School             | Distance: 159m  |
|  | No. of Primary Schools within Site Boundary (if any): 0   |
| Primary Service – Secondary School/College   | Distance: 214m  |
|  | No. of Secondary Schools/Colleges within Site Boundary (if any): 0                                  |
| Primary Service – Surgery                    | Distance: 893m  |
|  | No. of Surgeries within Site Boundary (if any): 0   |
| Town Centre                                  | Distance: 808m - Stamford Town Centre   |
|  | % Overlap with Site Boundary (if any):  |
| Open Space                                   | Distance: 0m - Kesteven Road  |
|  | % Overlap with Site Boundary (if any): 67   |
| TRANSPORTATION                               |   |
| Bus Route                                    | Distance: 784m  |
| Bus Stop                                     | Distance: 194m  |
|  | No. of Bus Stops within Site Boundary (if any): 0   |
| Train Station                                | Distance: 1479m   |
|  | No. of Train Stations within Site Boundary (if any): 0  |
| Public Right of Way (PROW)                   | Distance: 34m - Fp East side of Queen Eleanor School North  |

Notes: \* Distances from sites to constraints have been calculated from a single point at the centre of each site boundary \*\* % Overlaps and Point Counts have been generated using the full extent of the site boundary of each site

# <u>SKPR-28</u>

| Site Name  | St Martins Park  | , Barnack Road Stamford |
|------------|------------------|-------------------------|
| Olicinanic | Ot martins r and | , Damaok Roda Olarniora |

14.7



| Assessed Site                              | 100 0 100 200 300 400 500 m  |
|--|--|
| AIR QUALITY                                |  |
| Air Quality Management Area (AQMA)         | Distance: The nearest AQMA site is more than 15km away             |
|  | % Overlap with Site Boundary (if any):                             |
| BIODIVERSITY AND GEODIVERSITY              |  |
| Internationally Protected Site             | Distance: 3956m - Special Area of Conservation (SAC)               |
|  | % Overlap with Site Boundary (if any):                             |
| Site of Special Scientific Interest (SSSI) | Distance:3402m - Whitewater Valley                                 |
|  | % Overlap with Site Boundary (if any):                             |
| Local Geological Site                      | Distance: 9924m - Stanton's Pit                                    |
|  | % Overlap with Site Boundary (if any):                             |
| Regionally Important Geological Site       | Distance:  |
|  | % Overlap with Site Boundary (if any):                             |
| Local Wildlife Site                        | Distance: 173m - Priory Farm, Stamford                             |
|  | % Overlap with Site Boundary (if any):                             |
| Local Nature Reserve                       | Distance: 9924m - Stanton's Pit                                    |
|  | % Overlap with Site Boundary (if any):                             |
| Ancient Woodland                           | Distance: 3129m - No Name Associated                               |
|  | % Overlap with Site Boundary (if any):                             |
| Priority Habitat                           | Distance: 142m - Deciduous woodland                                |
|  | % Overlap with Site Boundary (if any):                             |
| HISTORIC ENVIRONMENT                       |  |
| Grade I Listed Building                    | Distance: 368m - Remains Of St Leonard'S Priory                    |
|  | No. of Grade I Listed Buildings within Site Boundary (if any): 0   |
| Grade II* Listed Building                  | Distance: 828m - Brazenose School House (Part Of Stamford School)  |
|  | No. of Grade II* Listed Buildings within Site Boundary (if any): 0 |
| Grade II Listed Building                   | Distance: 332m - Priory Farmhouse                                  |
|  | No. of Grade II Listed Buildings within Site Boundary (if any): 0  |
| Scheduled Monument                         | Distance: 218m - Ruins and site of St Leonard's Priory             |
|  | % Overlap with Site Boundary (if any):                             |

| Conservation Area  | Distance: 553m - Stamford Conservation Area   |
|--|---|
|  | % Overlap with Site Boundary (if any):  |
| Registered Park and Garden   | Distance: 144m - Burghley House   |
|  | % Overlap with Site Boundary (if any):  |
| LANDSCAPE  |   |
| Tree Preservation Order (TPO)  | Distance: 399m - 124-Stamford (Virginia Cottage)  |
|  | No. of TPO's within Site Boundary (if any): 0   |
|  |   |
| Flood Zone 2   | Distance: 159   |
|  | % Overlap with Site Boundary (if any):  |
| Flood Zone 3   | Distance: 161   |
|  | % Overlap with Site Boundary (if any):  |
| LAND, SOIL, AND WATER RESOURCES  |   |
| Agricultural Land Classification – Grade I   | % Overlap with Site Boundary (if any): No Overlap with Grade 1 Agricultural Land  |
| Agricultural Land Classification – Grade II  | % Overlap with Site Boundary (if any): 55% - Overlap with Grade 2 Agricultural Land   |
| Agricultural Land Classification – Grade III   | % Overlap with Site Boundary (if any): 3% - Overlap with Grade 3 Agricultural Land  |
| Mineral Safeguarding Area  | % Overlap with Site Boundary (if any): Limestone Mineral Safeguarding Area (100%  |
|  | Overlap), Sand and Gravel Minerals Safeguarding Area (100% Overlap)   |
| Mineral Consultation Area  | % Overlap with Site Boundary (if any):  |
|  |   |
| River  | Distance: 169m  |
|  | % Overlap with Site Boundary (if any):  |
| Source Protection Zone   | % Overlap with Site Boundary (if any): Direct Overlap with Source Protection Zone 1   |
| COMMUNITY WELLBEING  |   |
| Employment Site  | Distance: 835m - SKLP322  |
|  | 0/ Overlag with Cite Deverlage (if any)   |
| Primary Service - Shop   | % Overlap with Site Boundary (if any):  |
| Primary Service - Shop   | Distance: 562m  |
| Primary Service - Shop   |   |
| Primary Service - Shop<br>Primary Service – Primary School   | Distance: 562m  |
|  | Distance: 562m<br>No. of Shops within Site Boundary (if any): 0   |
|  | Distance: 562m         No. of Shops within Site Boundary (if any): 0         Distance: 1346m  |
| Primary Service – Primary School   | Distance: 562m         No. of Shops within Site Boundary (if any): 0         Distance: 1346m         No. of Primary Schools within Site Boundary (if any): 0  |
| Primary Service – Primary School   | Distance: 562m         No. of Shops within Site Boundary (if any): 0         Distance: 1346m         No. of Primary Schools within Site Boundary (if any): 0         Distance: 771m   |
| Primary Service – Primary School<br>Primary Service – Secondary School/College   | Distance: 562m         No. of Shops within Site Boundary (if any): 0         Distance: 1346m         No. of Primary Schools within Site Boundary (if any): 0         Distance: 771m         No. of Secondary Schools/Colleges within Site Boundary (if any): 0  |
| Primary Service – Primary School<br>Primary Service – Secondary School/College   | Distance: 562m         No. of Shops within Site Boundary (if any): 0         Distance: 1346m         No. of Primary Schools within Site Boundary (if any): 0         Distance: 771m         No. of Secondary Schools/Colleges within Site Boundary (if any): 0         Distance: 655m   |
| Primary Service – Primary School<br>Primary Service – Secondary School/College<br>Primary Service – Surgery  | Distance: 562m         No. of Shops within Site Boundary (if any): 0         Distance: 1346m         No. of Primary Schools within Site Boundary (if any): 0         Distance: 771m         No. of Secondary Schools/Colleges within Site Boundary (if any): 0         Distance: 655m         No. of Surgeries within Site Boundary (if any): 0   |
| Primary Service – Primary School<br>Primary Service – Secondary School/College<br>Primary Service – Surgery  | Distance: 562m         No. of Shops within Site Boundary (if any): 0         Distance: 1346m         No. of Primary Schools within Site Boundary (if any): 0         Distance: 771m         No. of Secondary Schools/Colleges within Site Boundary (if any): 0         Distance: 655m         No. of Surgeries within Site Boundary (if any): 0         Distance: 848m - Stamford Town Centre   |
| Primary Service – Primary School<br>Primary Service – Secondary School/College<br>Primary Service – Surgery<br>Town Centre                                     | Distance: 562m         No. of Shops within Site Boundary (if any): 0         Distance: 1346m         No. of Primary Schools within Site Boundary (if any): 0         Distance: 771m         No. of Secondary Schools/Colleges within Site Boundary (if any): 0         Distance: 655m         No. of Surgeries within Site Boundary (if any): 0         Distance: 848m - Stamford Town Centre         % Overlap with Site Boundary (if any):  |
| Primary Service – Primary School<br>Primary Service – Secondary School/College<br>Primary Service – Surgery<br>Town Centre                                     | Distance: 562m         No. of Shops within Site Boundary (if any): 0         Distance: 1346m         No. of Primary Schools within Site Boundary (if any): 0         Distance: 771m         No. of Secondary Schools/Colleges within Site Boundary (if any): 0         Distance: 655m         No. of Surgeries within Site Boundary (if any): 0         Distance: 848m - Stamford Town Centre         % Overlap with Site Boundary (if any):         Distance: 262m - Priory Road Allotments  |
| Primary Service – Primary School<br>Primary Service – Secondary School/College<br>Primary Service – Surgery<br>Town Centre<br>Open Space                       | Distance: 562m         No. of Shops within Site Boundary (if any): 0         Distance: 1346m         No. of Primary Schools within Site Boundary (if any): 0         Distance: 771m         No. of Secondary Schools/Colleges within Site Boundary (if any): 0         Distance: 655m         No. of Surgeries within Site Boundary (if any): 0         Distance: 848m - Stamford Town Centre         % Overlap with Site Boundary (if any):         Distance: 262m - Priory Road Allotments  |
| Primary Service – Primary School<br>Primary Service – Secondary School/College<br>Primary Service – Surgery<br>Town Centre<br>Open Space<br>TRANSPORTATION     | Distance: 562m         No. of Shops within Site Boundary (if any): 0         Distance: 1346m         No. of Primary Schools within Site Boundary (if any): 0         Distance: 771m         No. of Secondary Schools/Colleges within Site Boundary (if any): 0         Distance: 655m         No. of Surgeries within Site Boundary (if any): 0         Distance: 848m - Stamford Town Centre         % Overlap with Site Boundary (if any):         Distance: 262m - Priory Road Allotments         % Overlap with Site Boundary (if any):   |
| Primary Service – Primary School Primary Service – Secondary School/College Primary Service – Surgery Town Centre Open Space TRANSPORTATION Bus Route          | Distance: 562m         No. of Shops within Site Boundary (if any): 0         Distance: 1346m         No. of Primary Schools within Site Boundary (if any): 0         Distance: 771m         No. of Secondary Schools/Colleges within Site Boundary (if any): 0         Distance: 655m         No. of Surgeries within Site Boundary (if any): 0         Distance: 848m - Stamford Town Centre         % Overlap with Site Boundary (if any):         Distance: 262m - Priory Road Allotments         % Overlap with Site Boundary (if any):         Distance: 441m  |
| Primary Service – Primary School Primary Service – Secondary School/College Primary Service – Surgery Town Centre Open Space TRANSPORTATION Bus Route          | Distance: 562m         No. of Shops within Site Boundary (if any): 0         Distance: 1346m         No. of Primary Schools within Site Boundary (if any): 0         Distance: 771m         No. of Secondary Schools/Colleges within Site Boundary (if any): 0         Distance: 655m         No. of Surgeries within Site Boundary (if any): 0         Distance: 848m - Stamford Town Centre         % Overlap with Site Boundary (if any):         Distance: 262m - Priory Road Allotments         % Overlap with Site Boundary (if any):         Distance: 441m         Distance: 434m   |
| Primary Service – Primary School Primary Service – Secondary School/College Primary Service – Surgery Town Centre Open Space TRANSPORTATION Bus Route Bus Stop | Distance: 562m         No. of Shops within Site Boundary (if any): 0         Distance: 1346m         No. of Primary Schools within Site Boundary (if any): 0         Distance: 771m         No. of Secondary Schools/Colleges within Site Boundary (if any): 0         Distance: 655m         No. of Surgeries within Site Boundary (if any): 0         Distance: 848m - Stamford Town Centre         % Overlap with Site Boundary (if any):         Distance: 262m - Priory Road Allotments         % Overlap with Site Boundary (if any):         Distance: 441m         Distance: 434m         No. of Bus Stops within Site Boundary (if any): 0 |

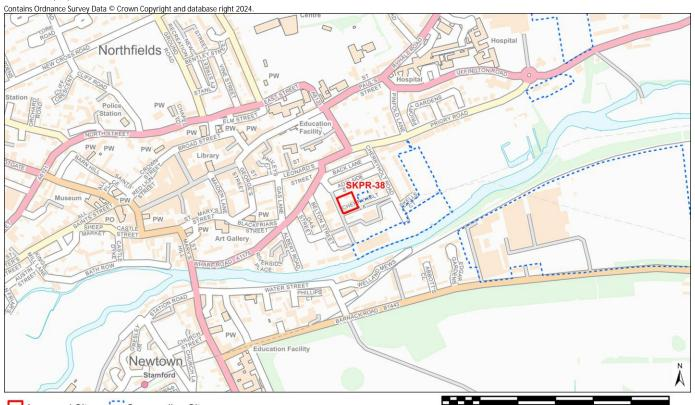
Notes: \* Distances from sites to constraints have been calculated from a single point at the centre of each site boundary \*\* % Overlaps and Point Counts have been generated using the full extent of the site boundary of each site

### <u>SKPR-38</u>

### Site Name

Brownlow Street Light Industrial Estate

0.2

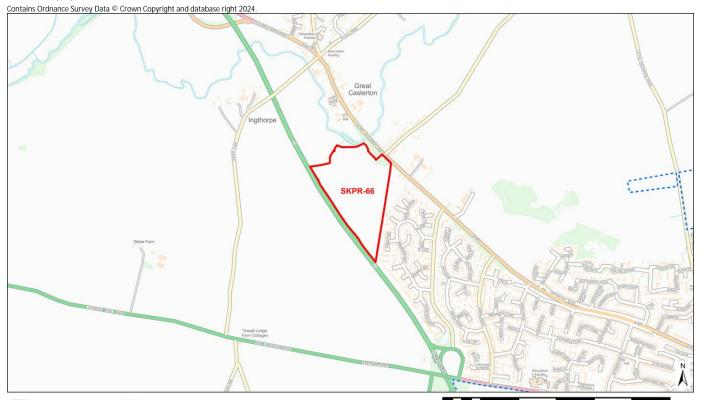


| Assessed Site                              | 100 0 100 200 300 400 500 m  |
|--|--|
| AIR QUALITY                                |  |
| Air Quality Management Area (AQMA)         | Distance: The nearest AQMA site is more than 15km away               |
|  | % Overlap with Site Boundary (if any):                               |
| BIODIVERSITY AND GEODIVERSITY              |  |
| Internationally Protected Site             | Distance: 4518m - Special Area of Conservation (SAC)                 |
|  | % Overlap with Site Boundary (if any):                               |
| Site of Special Scientific Interest (SSSI) | Distance:3059m - Great Casterton Road Banks                          |
|  | % Overlap with Site Boundary (if any):                               |
| Local Geological Site                      | Distance: 9880m - Stanton's Pit                                      |
|  | % Overlap with Site Boundary (if any):                               |
| Regionally Important Geological Site       | Distance:  |
|  | % Overlap with Site Boundary (if any):                               |
| Local Wildlife Site                        | Distance: 501m - Stamford Meadows                                    |
|  | % Overlap with Site Boundary (if any):                               |
| Local Nature Reserve                       | Distance: 9880m - Stanton's Pit                                      |
|  | % Overlap with Site Boundary (if any):                               |
| Ancient Woodland                           | Distance: 2655m - No Name Associated                                 |
|  | % Overlap with Site Boundary (if any):                               |
| Priority Habitat                           | Distance: 299m - Deciduous woodland                                  |
|  | % Overlap with Site Boundary (if any):                               |
| HISTORIC ENVIRONMENT                       |  |
| Grade I Listed Building                    | Distance: 248m - Brazenose College Gate. Retaining Walls Of College. |
|  | No. of Grade I Listed Buildings within Site Boundary (if any): 0     |
| Grade II* Listed Building                  | Distance: 236m - 14 And 15, St George'S Square                       |
|  | No. of Grade II* Listed Buildings within Site Boundary (if any): 0   |
| Grade II Listed Building                   | Distance: 117m - 32 And 33, St Leonard'S Street                      |
|  | No. of Grade II Listed Buildings within Site Boundary (if any): 0    |
| Scheduled Monument                         | Distance: 149m - Greyfriars Priory (site of)                         |
|  | % Overlap with Site Boundary (if any):                               |

| Conservation Area                            | Distance: 22m - Stamford Conservation Area   |
|--|--|
|  | % Overlap with Site Boundary (if any):   |
| Registered Park and Garden                   | Distance: 302m - Burghley House  |
|  | % Overlap with Site Boundary (if any):   |
| LANDSCAPE                                    |  |
| Tree Preservation Order (TPO)                | Distance: 212m - 13- Stamford (Water Street)   |
|  | No. of TPO's within Site Boundary (if any): 0  |
|  |  |
| Flood Zone 2                                 | Distance: 33   |
|  | % Overlap with Site Boundary (if any):   |
| Flood Zone 3                                 | Distance: 74   |
|  | % Overlap with Site Boundary (if any):   |
| LAND, SOIL, AND WATER RESOURCES              |  |
| Agricultural Land Classification – Grade I   | % Overlap with Site Boundary (if any): No Overlap with Grade 1 Agricultural Land                 |
| Agricultural Land Classification – Grade II  | % Overlap with Site Boundary (if any): No Overlap with Grade 2 Agricultural Land                 |
| Agricultural Land Classification – Grade III | % Overlap with Site Boundary (if any): No Overlap with Grade 3 Agricultural Land                 |
| Mineral Safeguarding Area                    | % Overlap with Site Boundary (if any):   |
| Mineral Consultation Area                    | % Overlap with Site Boundary (if any):   |
|  |  |
| River  | Distance: 124m   |
|  | % Overlap with Site Boundary (if any):   |
| Source Protection Zone                       | % Overlap with Site Boundary (if any): Direct overlap with Source Protection Zones 2/2c and/or 3 |
| COMMUNITY WELLBEING                          |  |
| Employment Site                              | Distance: 892m - SKLP322   |
|  | % Overlap with Site Boundary (if any):   |
| Primary Service - Shop                       | Distance: 290m   |
|  | No. of Shops within Site Boundary (if any): 0  |
| Primary Service – Primary School             | Distance: 942m   |
|  | No. of Primary Schools within Site Boundary (if any): 0  |
| Primary Service – Secondary School/College   | Distance: 358m   |
|  | No. of Secondary Schools/Colleges within Site Boundary (if any): 0                               |
| Primary Service – Surgery                    | Distance: 377m   |
|  | No. of Surgeries within Site Boundary (if any): 0  |
| Town Centre                                  | Distance: 223m - Stamford Town Centre  |
|  | % Overlap with Site Boundary (if any):   |
| Open Space                                   | Distance: 234m - Priory Road South Allotments  |
|  | % Overlap with Site Boundary (if any):   |
| TRANSPORTATION                               |  |
| Bus Route                                    | Distance: 238m   |
| Bus Stop                                     | Distance: 291m   |
|  | No. of Bus Stops within Site Boundary (if any): 0  |
| Train Station                                | Distance: 719m   |
|  | No. of Train Stations within Site Boundary (if any): 0   |
| Public Right of Way (PROW)                   | Distance: 618m - Fp joining bridleway 6 &10  |

## <u>SKPR-66</u>

| Site Name      | Church View, Stamford |
|----------------|-----------------------|
| Site Area (ha) | 13.93                 |



| Assessed Site Surrounding Site             | 200 0 200 400 600 800 1.000 m   |
|--|---|
| AIR QUALITY                                |   |
| Air Quality Management Area (AQMA)         | Distance: The nearest AQMA site is more than 15km away                              |
|  | % Overlap with Site Boundary (if any):  |
| BIODIVERSITY AND GEODIVERSITY              |   |
| Internationally Protected Site             | Distance: 5727m - Ramsar, Special Protection Area (SPA)                             |
|  | % Overlap with Site Boundary (if any):  |
| Site of Special Scientific Interest (SSSI) | Distance:318m - Great Casterton Road Banks  |
|  | % Overlap with Site Boundary (if any):  |
| Local Geological Site                      | Distance: 9256m - Warren Farm Quarry Landfill                                       |
|  | % Overlap with Site Boundary (if any):  |
| Regionally Important Geological Site       | Distance: 13184m - South Witham Quarry  |
|  | % Overlap with Site Boundary (if any):  |
| Local Wildlife Site                        | Distance: 2033m - Stamford Cemetery   |
|  | % Overlap with Site Boundary (if any):  |
| Local Nature Reserve                       | Distance: 9270m - Stanton's Pit   |
|  | % Overlap with Site Boundary (if any):  |
| Ancient Woodland                           | Distance: 2556m - Tickencote Laund  |
|  | % Overlap with Site Boundary (if any):  |
| Priority Habitat                           | Distance: 163m - Deciduous woodland   |
|  | % Overlap with Site Boundary (if any): Deciduous woodland (2% Overlap)              |
| HISTORIC ENVIRONMENT                       |   |
| Grade I Listed Building                    | Distance: 405m - Church Of St Peter And St Paul                                     |
|  | No. of Grade I Listed Buildings within Site Boundary (if any): 0                    |
| Grade II* Listed Building                  | Distance: 2037m - Wall And Water Point East Of Post Office, Number 26 And Number 27 |
|  | No. of Grade II* Listed Buildings within Site Boundary (if any): 0                  |
| Grade II Listed Building                   | Distance: 383m - Gatepiers To The Old Rectory                                       |
|  | No. of Grade II Listed Buildings within Site Boundary (if any): 0                   |
| Scheduled Monument                         | Distance: 350m - Air photography site NE of village and site of Roman town          |

|  | % Overlap with Site Boundary (if any):  |
|--|---|
| Conservation Area                            | Distance: 2311m - Stamford Conservation Area  |
|  | % Overlap with Site Boundary (if any):  |
| Registered Park and Garden                   | Distance: 3437m - Burghley House  |
|  | % Overlap with Site Boundary (if any):  |
| LANDSCAPE                                    |   |
| Tree Preservation Order (TPO)                | Distance: 1493m - 268- Stamford Exeter School   |
|  | No. of TPO's within Site Boundary (if any): 0   |
|  |   |
| Flood Zone 2                                 | Distance: 228   |
|  | % Overlap with Site Boundary (if any): 0  |
| Flood Zone 3                                 | Distance: 240   |
|  | % Overlap with Site Boundary (if any):  |
| LAND, SOIL, AND WATER RESOURCES              |   |
| Agricultural Land Classification – Grade I   | % Overlap with Site Boundary (if any): No Overlap with Grade 1 Agricultural Land                    |
| Agricultural Land Classification – Grade II  | % Overlap with Site Boundary (if any): 10% - Overlap with Grade 2 Agricultural Land                 |
| Agricultural Land Classification – Grade III | % Overlap with Site Boundary (if any): 90% - Overlap with Grade 3 Agricultural Land                 |
| Mineral Safeguarding Area                    | % Overlap with Site Boundary (if any): Limestone Mineral Safeguarding Area (99%<br>Overlap)         |
| Mineral Consultation Area                    | % Overlap with Site Boundary (if any):  |
| River  | Distance: 220m  |
|  | % Overlap with Site Boundary (if any): 1  |
| Source Protection Zone                       | % Overlap with Site Boundary (if any): Direct overlap with Source Protection Zones 2/2c<br>and/or 3 |
| COMMUNITY WELLBEING                          |   |
| Employment Site                              | Distance: 1115m - SKLP131   |
|  | % Overlap with Site Boundary (if any):  |
| Primary Service - Shop                       | Distance: 1660m   |
|  | No. of Shops within Site Boundary (if any): 0   |
| Primary Service – Primary School             | Distance: 1391m   |
|  | No. of Primary Schools within Site Boundary (if any): 0   |
| Primary Service – Secondary School/College   | Distance: 2658m   |
|  | No. of Secondary Schools/Colleges within Site Boundary (if any): 0                                  |
| Primary Service – Surgery                    | Distance: 3226m   |
|  | No. of Surgeries within Site Boundary (if any): 0   |
| Town Centre                                  | Distance: 2895m - Stamford Town Centre  |
|  | % Overlap with Site Boundary (if any):  |
| Open Space                                   | Distance: 154m - Foxglove Road  |
|  | % Overlap with Site Boundary (if any): 0  |
| TRANSPORTATION                               |   |
| Bus Route                                    | Distance: 3205m   |
| Bus Stop                                     | Distance: 337m  |
|  | No. of Bus Stops within Site Boundary (if any): 0   |
| Train Station                                | Distance: 3239m   |
|  | No. of Train Stations within Site Boundary (if any): 0  |
| Public Right of Way (PROW)                   | Distance: 140m - Off Great North Road East of Great Casterton                                       |

Notes: \* Distances from sites to constraints have been calculated from a single point at the centre of each site boundary

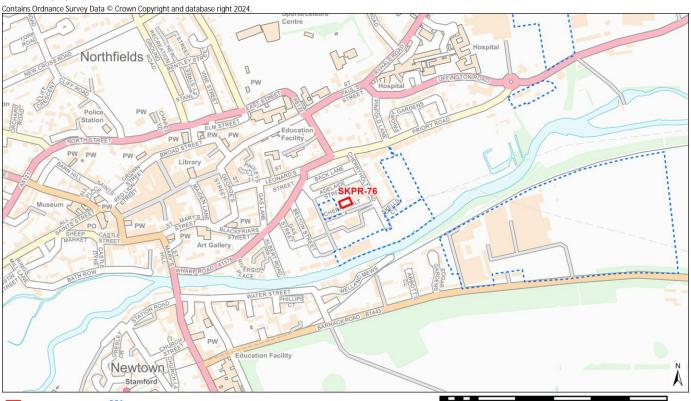
\*\* % Overlaps and Point Counts have been generated using the full extent of the site boundary of each site

## <u>SKPR-76</u>

Site Name Land at Adelaide Street (Cherryholt Lane)

Site Area (ha)

0.055

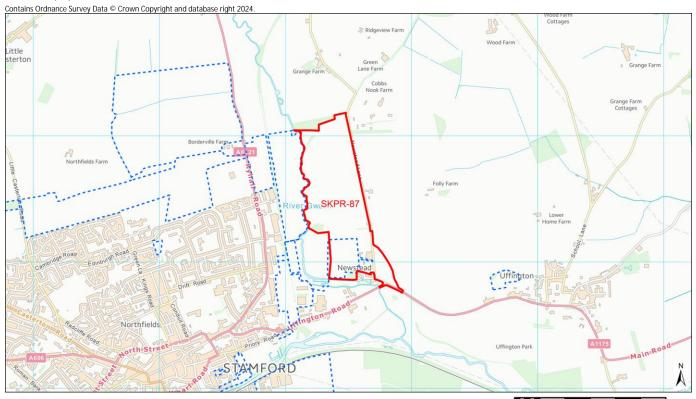


| Assessed Site                              | 100 0 100 200 300 400 500 m  |
|--|--|
| AIR QUALITY                                |  |
| Air Quality Management Area (AQMA)         | Distance: The nearest AQMA site is more than 15km away               |
|  | % Overlap with Site Boundary (if any):                               |
| BIODIVERSITY AND GEODIVERSITY              |  |
| Internationally Protected Site             | Distance: 4492m - Special Area of Conservation (SAC)                 |
|  | % Overlap with Site Boundary (if any):                               |
| Site of Special Scientific Interest (SSSI) | Distance:3092m - Great Casterton Road Banks                          |
|  | % Overlap with Site Boundary (if any):                               |
| Local Geological Site                      | Distance: 9860m - Stanton's Pit                                      |
|  | % Overlap with Site Boundary (if any):                               |
| Regionally Important Geological Site       | Distance:  |
|  | % Overlap with Site Boundary (if any):                               |
| Local Wildlife Site                        | Distance: 496m - Priory Farm, Stamford                               |
|  | % Overlap with Site Boundary (if any):                               |
| Local Nature Reserve                       | Distance: 9860m - Stanton's Pit                                      |
|  | % Overlap with Site Boundary (if any):                               |
| Ancient Woodland                           | Distance: 2698m - No Name Associated                                 |
|  | % Overlap with Site Boundary (if any):                               |
| Priority Habitat                           | Distance: 305m - Deciduous woodland                                  |
|  | % Overlap with Site Boundary (if any):                               |
| HISTORIC ENVIRONMENT                       |  |
| Grade I Listed Building                    | Distance: 250m - Brazenose College Gate. Retaining Walls Of College. |
|  | No. of Grade I Listed Buildings within Site Boundary (if any): 0     |
| Grade II* Listed Building                  | Distance: 261m - Brazenose School House (Part Of Stamford School)    |
|  | No. of Grade II* Listed Buildings within Site Boundary (if any): 0   |
| Grade II Listed Building                   | Distance: 114m - 32 And 33, St Leonard'S Street                      |
|  | No. of Grade II Listed Buildings within Site Boundary (if any): 0    |
| Scheduled Monument                         | Distance: 136m - Greyfriars Priory (site of)                         |
|  | % Overlap with Site Boundary (if any):                               |

| Conservation Area                            | Distance: 29m - Stamford Conservation Area   |
|--|--|
|  | % Overlap with Site Boundary (if any):   |
| Registered Park and Garden                   | Distance: 308m - Burghley House  |
|  | % Overlap with Site Boundary (if any):   |
| LANDSCAPE                                    |  |
| Tree Preservation Order (TPO)                | Distance: 237m - 88-Stamford (Priory House)  |
|  | No. of TPO's within Site Boundary (if any): 0  |
|  |  |
| Flood Zone 2                                 | Distance: 34   |
|  | % Overlap with Site Boundary (if any):   |
| Flood Zone 3                                 | Distance: 39   |
|  | % Overlap with Site Boundary (if any):   |
| LAND, SOIL, AND WATER RESOURCES              |  |
| Agricultural Land Classification – Grade I   | % Overlap with Site Boundary (if any): No Overlap with Grade 1 Agricultural Land                 |
| Agricultural Land Classification – Grade II  | % Overlap with Site Boundary (if any): No Overlap with Grade 2 Agricultural Land                 |
| Agricultural Land Classification – Grade III | % Overlap with Site Boundary (if any): No Overlap with Grade 3 Agricultural Land                 |
| Mineral Safeguarding Area                    | % Overlap with Site Boundary (if any):   |
| Mineral Consultation Area                    | % Overlap with Site Boundary (if any):   |
|  |  |
| River  | Distance: 124m   |
|  | % Overlap with Site Boundary (if any):   |
| Source Protection Zone                       | % Overlap with Site Boundary (if any): Direct overlap with Source Protection Zones 2/2c and/or 3 |
| COMMUNITY WELLBEING                          |  |
| Employment Site                              | Distance: 856m - SKLP322   |
|  | % Overlap with Site Boundary (if any):   |
| Primary Service - Shop                       | Distance: 324m   |
|  | No. of Shops within Site Boundary (if any): 0  |
| Primary Service – Primary School             | Distance: 985m   |
|  | No. of Primary Schools within Site Boundary (if any): 0  |
| Primary Service – Secondary School/College   | Distance: 344m   |
|  | No. of Secondary Schools/Colleges within Site Boundary (if any): 0                               |
| Primary Service – Surgery                    | Distance: 423m   |
|  | No. of Surgeries within Site Boundary (if any): 0  |
| Town Centre                                  | Distance: 251m - Stamford Town Centre  |
|  | % Overlap with Site Boundary (if any):   |
| Open Space                                   | Distance: 188m - Priory Road South Allotments  |
|  | % Overlap with Site Boundary (if any):   |
| TRANSPORTATION                               |  |
| Bus Route                                    | Distance: 248m   |
| Bus Stop                                     | Distance: 286m   |
|  | No. of Bus Stops within Site Boundary (if any): 0  |
| Train Station                                | Distance: 763m   |
|  | No. of Train Stations within Site Boundary (if any): 0   |
| Public Right of Way (PROW)                   | Distance: 664m - Fp joining bridleway 6 &10  |

## <u>SKPR-87</u>

Site Name Newstead Farm (Larger) 55



| Assessed Site Surrounding Site             | 200 0 200 400 600 800 1.000 m   |
|--|---|
| AIR QUALITY                                |   |
| Air Quality Management Area (AQMA)         | Distance: The nearest AQMA site is more than 15km away  |
|  | % Overlap with Site Boundary (if any):  |
| BIODIVERSITY AND GEODIVERSITY              |   |
| Internationally Protected Site             | Distance: 4683m - Special Area of Conservation (SAC)  |
|  | % Overlap with Site Boundary (if any):  |
| Site of Special Scientific Interest (SSSI) | Distance:3556m - Tolethorpe Road Verges   |
|  | % Overlap with Site Boundary (if any):  |
| Local Geological Site                      | Distance: 8549m - Stanton's Pit   |
|  | % Overlap with Site Boundary (if any):  |
| Regionally Important Geological Site       | Distance:   |
|  | % Overlap with Site Boundary (if any):  |
| Local Wildlife Site                        | Distance: 925m - Priory Farm, Stamford  |
|  | % Overlap with Site Boundary (if any):  |
| Local Nature Reserve                       | Distance: 8549m - Stanton's Pit   |
|  | % Overlap with Site Boundary (if any):  |
| Ancient Woodland                           | Distance: 2803m - Uffington New Wood  |
|  | % Overlap with Site Boundary (if any):  |
| Priority Habitat                           | Distance: 215m - Deciduous woodland   |
|  | % Overlap with Site Boundary (if any): Deciduous woodland (1% Overlap), Good qualit<br>semi-improved grassland (0% Overlap) |
| HISTORIC ENVIRONMENT                       |   |
| Grade I Listed Building                    | Distance: 1224m - Remains Of St Leonard'S Priory  |
|  | No. of Grade I Listed Buildings within Site Boundary (if any): 0  |
| Grade II* Listed Building                  | Distance: 1599m - Brazenose School House (Part Of Stamford School)  |
|  | No. of Grade II* Listed Buildings within Site Boundary (if any): 0  |
| Grade II Listed Building                   | Distance: 612m - House And Cart Shed At Newstead Mill   |
|  | No. of Grade II Listed Buildings within Site Boundary (if any): 0   |
| Scheduled Monument                         | Distance: 958m - Causewayed camp  |
|  | % Overlap with Site Boundary (if any):  |

| Conservation Area                            | Distance: 715m - Uffington Conservation Area   |
|--|--|
|  | % Overlap with Site Boundary (if any): 0   |
| Registered Park and Garden                   | Distance: 743m - Uffington Park  |
|  | % Overlap with Site Boundary (if any): 0   |
| LANDSCAPE                                    |  |
| Tree Preservation Order (TPO)                | Distance: 744m - 91-Uffington  |
|  | No. of TPO's within Site Boundary (if any): 0  |
|  |  |
| Flood Zone 2                                 | Distance: 210  |
|  | % Overlap with Site Boundary (if any): 4   |
| Flood Zone 3                                 | Distance: 260  |
|  | % Overlap with Site Boundary (if any): 1   |
| LAND, SOIL, AND WATER RESOURCES              |  |
| Agricultural Land Classification – Grade I   | % Overlap with Site Boundary (if any): No Overlap with Grade 1 Agricultural Land   |
| Agricultural Land Classification – Grade II  | % Overlap with Site Boundary (if any): 5% - Overlap with Grade 2 Agricultural Land   |
| Agricultural Land Classification – Grade III | % Overlap with Site Boundary (if any): 95% - Overlap with Grade 3 Agricultural Land  |
| Mineral Safeguarding Area                    | % Overlap with Site Boundary (if any): Limestone Mineral Safeguarding Area (100%<br>Overlap), Sand and Gravel Minerals Safeguarding Area (68% Overlap) |
| Mineral Consultation Area                    | % Overlap with Site Boundary (if any):   |
|  |  |
| River  | Distance: 245m   |
|  | % Overlap with Site Boundary (if any): 4   |
| Source Protection Zone                       | % Overlap with Site Boundary (if any): Direct Overlap with Source Protection Zone 1  |
| COMMUNITY WELLBEING                          |  |
| Employment Site                              | Distance: 468m - SKLP322   |
|  | % Overlap with Site Boundary (if any):   |
| Primary Service - Shop                       | Distance: 542m   |
|  | No. of Shops within Site Boundary (if any): 0  |
| Primary Service – Primary School             | Distance: 1157m  |
|  | No. of Primary Schools within Site Boundary (if any): 0  |
| Primary Service – Secondary School/College   | Distance: 1176m  |
|  | No. of Secondary Schools/Colleges within Site Boundary (if any): 0   |
| Primary Service – Surgery                    | Distance: 1135m  |
|  | No. of Surgeries within Site Boundary (if any): 0  |
| Town Centre                                  | Distance: 1661m - Stamford Town Centre   |
|  | % Overlap with Site Boundary (if any):   |
| Open Space                                   | Distance: 669m - Uffington Road North Allotments   |
|  | % Overlap with Site Boundary (if any):   |
| TRANSPORTATION                               |  |
| Bus Route                                    | Distance: 644m   |
| Bus Stop                                     | Distance: 765m   |
|  | No. of Bus Stops within Site Boundary (if any): 0  |
| Train Station                                | Distance: 2367m  |
|  | No. of Train Stations within Site Boundary (if any): 0   |
| Public Right of Way (PROW)                   | Distance: 303m - Fp from River Gwash   |

Notes: \* Distances from sites to constraints have been calculated from a single point at the centre of each site boundary \*\* % Overlaps and Point Counts have been generated using the full extent of the site boundary of each site

# <u>SKPR-88</u>

Site Name Newstead Farm (Smaller)



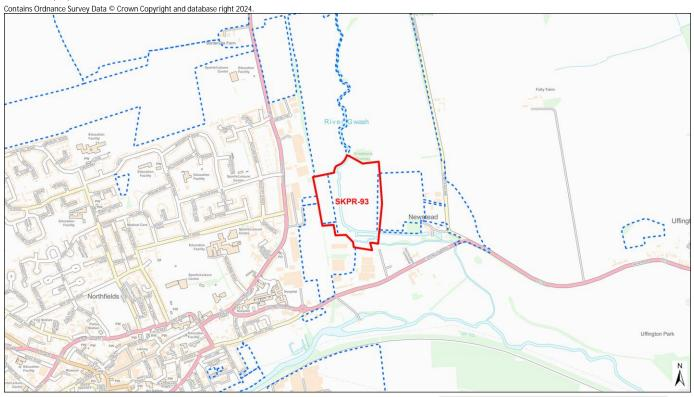
| Assessed Site                              | 100 0 100 200 300 400 500 m  |
|--|--|
| AIR QUALITY                                |  |
| Air Quality Management Area (AQMA)         | Distance: The nearest AQMA site is more than 15km away             |
|  | % Overlap with Site Boundary (if any):                             |
| BIODIVERSITY AND GEODIVERSITY              |  |
| Internationally Protected Site             | Distance: 4341m - Special Area of Conservation (SAC)               |
|  | % Overlap with Site Boundary (if any):                             |
| Site of Special Scientific Interest (SSSI) | Distance:3829m - Great Casterton Road Banks                        |
|  | % Overlap with Site Boundary (if any):                             |
| Local Geological Site                      | Distance: 8982m - Stanton's Pit                                    |
|  | % Overlap with Site Boundary (if any):                             |
| Regionally Important Geological Site       | Distance:  |
|  | % Overlap with Site Boundary (if any):                             |
| Local Wildlife Site                        | Distance: 546m - Priory Farm, Stamford                             |
|  | % Overlap with Site Boundary (if any):                             |
| Local Nature Reserve                       | Distance: 8982m - Stanton's Pit                                    |
|  | % Overlap with Site Boundary (if any):                             |
| Ancient Woodland                           | Distance: 3043m - Uffington New Wood                               |
|  | % Overlap with Site Boundary (if any):                             |
| Priority Habitat                           | Distance: 251m - Deciduous woodland                                |
|  | % Overlap with Site Boundary (if any):                             |
| HISTORIC ENVIRONMENT                       |  |
| Grade I Listed Building                    | Distance: 872m - Remains Of St Leonard'S Priory                    |
| 5  | No. of Grade I Listed Buildings within Site Boundary (if any): 0   |
| Grade II* Listed Building                  | Distance: 1342m - Brazenose School House (Part Of Stamford School) |
|  | No. of Grade II* Listed Buildings within Site Boundary (if any): 0 |
| Grade II Listed Building                   | Distance: 218m - House And Cart Shed At Newstead Mill              |
| , , , , , , , , , , , , , , , , , , ,      | No. of Grade II Listed Buildings within Site Boundary (if any): 0  |
| Scheduled Monument                         | Distance: 807m - Ruins and site of St Leonard's Priory             |
|  | % Overlap with Site Boundary (if any):                             |

| Conservation Area                            | Distance: 372m - Uffington Conservation Area   |
|--|--|
|  | % Overlap with Site Boundary (if any):   |
| Registered Park and Garden                   | Distance: 380m - Uffington Park  |
|  | % Overlap with Site Boundary (if any):   |
| LANDSCAPE                                    |  |
| Tree Preservation Order (TPO)                | Distance: 377m - 91-Uffington  |
|  | No. of TPO's within Site Boundary (if any): 0  |
|  |  |
| Flood Zone 2                                 | Distance: 142  |
|  | % Overlap with Site Boundary (if any): 3   |
| Flood Zone 3                                 | Distance: 172  |
|  | % Overlap with Site Boundary (if any):   |
| LAND, SOIL, AND WATER RESOURCES              |  |
| Agricultural Land Classification – Grade I   | % Overlap with Site Boundary (if any): No Overlap with Grade 1 Agricultural Land   |
| Agricultural Land Classification – Grade II  | % Overlap with Site Boundary (if any): No Overlap with Grade 2 Agricultural Land   |
| Agricultural Land Classification – Grade III | % Overlap with Site Boundary (if any): 100% - Overlap with Grade 3 Agricultural Land   |
| Mineral Safeguarding Area                    | % Overlap with Site Boundary (if any): Limestone Mineral Safeguarding Area (100%   |
|  | Overlap), Sand and Gravel Minerals Safeguarding Area (87% Overlap)   |
| Mineral Consultation Area                    | % Overlap with Site Boundary (if any):   |
|  |  |
| River  | Distance: 159m   |
|  | % Overlap with Site Boundary (if any): 1   |
| Source Protection Zone                       | % Overlap with Site Boundary (if any): Direct Overlap with Source Protection Zone 1  |
| COMMUNITY WELLBEING                          |  |
| Employment Site                              | Distance: 353m - SKLP322   |
|  | % Overlap with Site Boundary (if any):   |
| Primary Service - Shop                       | Distance: 504m   |
|  | No. of Shops within Site Boundary (if any): 0  |
| Primary Service – Primary School             | Distance: 1145m  |
|  | No. of Primary Schools within Site Boundary (if any): 0  |
| Primary Service – Secondary School/College   | Distance: 1010m  |
|  | No. of Secondary Schools/Colleges within Site Boundary (if any): 0   |
| Primary Service – Surgery                    | Distance: 866m   |
|  | No. of Surgeries within Site Boundary (if any): 0  |
| Town Centre                                  | Distance: 1409m - Stamford Town Centre   |
|  | % Overlap with Site Boundary (if any):   |
|  | , • • • • • • • • • • • • • • • • • • •  |
| Open Space                                   | Distance: 244m - Uffington Road North Allotments   |
| Open Space                                   | Distance: 244m - Uffington Road North Allotments<br>% Overlap with Site Boundary (if any):   |
|  | Distance: 244m - Uffington Road North Allotments<br>% Overlap with Site Boundary (if any):   |
| TRANSPORTATION                               |  |
| TRANSPORTATION<br>Bus Route                  | % Overlap with Site Boundary (if any):   |
| TRANSPORTATION<br>Bus Route                  | % Overlap with Site Boundary (if any):         Distance: 307m         Distance: 622m   |
| TRANSPORTATION<br>Bus Route<br>Bus Stop      | % Overlap with Site Boundary (if any):         Distance: 307m         Distance: 622m         No. of Bus Stops within Site Boundary (if any): 0                         |
| TRANSPORTATION<br>Bus Route                  | % Overlap with Site Boundary (if any):         Distance: 307m         Distance: 622m         No. of Bus Stops within Site Boundary (if any): 0         Distance: 2068m |
| TRANSPORTATION<br>Bus Route<br>Bus Stop      | % Overlap with Site Boundary (if any):         Distance: 307m         Distance: 622m         No. of Bus Stops within Site Boundary (if any): 0                         |

Notes: \* Distances from sites to constraints have been calculated from a single point at the centre of each site boundary \*\* % Overlaps and Point Counts have been generated using the full extent of the site boundary of each site

## <u>SKPR-93</u>

Site Name Land North of Uffington Road



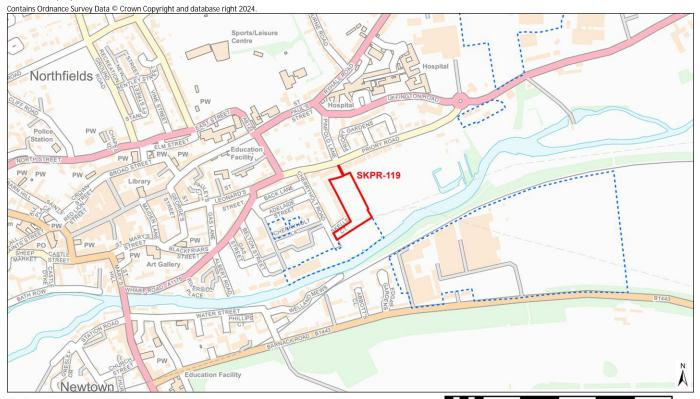
| AIR QUALITY                                | 200 0 200 400 600 800 1,000 m                                      |
|--|--|
|  |  |
| Air Quality Management Area (AQMA)         | Distance: The nearest AQMA site is more than 15km away             |
|  | % Overlap with Site Boundary (if any):                             |
| BIODIVERSITY AND GEODIVERSITY              |  |
| nternationally Protected Site              | Distance: 4510m - Special Area of Conservation (SAC)               |
|  | % Overlap with Site Boundary (if any):                             |
| Site of Special Scientific Interest (SSSI) | Distance:3574m - Great Casterton Road Banks                        |
|  | % Overlap with Site Boundary (if any):                             |
| Local Geological Site                      | Distance: 8974m - Stanton's Pit                                    |
|  | % Overlap with Site Boundary (if any):                             |
| Regionally Important Geological Site       | Distance:  |
|  | % Overlap with Site Boundary (if any):                             |
| Local Wildlife Site                        | Distance: 598m - Priory Farm, Stamford                             |
|  | % Overlap with Site Boundary (if any):                             |
| Local Nature Reserve                       | Distance: 8974m - Stanton's Pit                                    |
|  | % Overlap with Site Boundary (if any):                             |
| Ancient Woodland                           | Distance: 3246m - Uffington New Wood                               |
|  | % Overlap with Site Boundary (if any):                             |
| Priority Habitat                           | Distance: 207m - Deciduous woodland                                |
|  | % Overlap with Site Boundary (if any):                             |
| HISTORIC ENVIRONMENT                       |  |
| Grade I Listed Building                    | Distance: 728m - Remains Of St Leonard'S Priory                    |
|  | No. of Grade I Listed Buildings within Site Boundary (if any): 0   |
| Grade II* Listed Building                  | Distance: 1131m - Brazenose School House (Part Of Stamford School) |
|  | No. of Grade II* Listed Buildings within Site Boundary (if any): 0 |
| Grade II Listed Building                   | Distance: 435m - House And Cart Shed At Newstead Mill              |
| 5  | No. of Grade II Listed Buildings within Site Boundary (if any): 0  |
| Scheduled Monument                         | Distance: 666m - Ruins and site of St Leonard's Priory             |
|  | % Overlap with Site Boundary (if any):                             |

| Conservation Area                            | Distance: 588m - Uffington Conservation Area  |
|--|---|
|  | % Overlap with Site Boundary (if any):  |
| Registered Park and Garden                   | Distance: 598m - Uffington Park   |
|  | % Overlap with Site Boundary (if any):  |
| LANDSCAPE                                    |   |
| Tree Preservation Order (TPO)                | Distance: 431m - TPO-382  |
|  | No. of TPO's within Site Boundary (if any): 0   |
|  |   |
| Flood Zone 2                                 | Distance: 4   |
|  | % Overlap with Site Boundary (if any): 36   |
| Flood Zone 3                                 | Distance: 15  |
|  | % Overlap with Site Boundary (if any): 15   |
| LAND, SOIL, AND WATER RESOURCES              |   |
| Agricultural Land Classification – Grade I   | % Overlap with Site Boundary (if any): No Overlap with Grade 1 Agricultural Land  |
| Agricultural Land Classification – Grade II  | % Overlap with Site Boundary (if any): No Overlap with Grade 2 Agricultural Land  |
| Agricultural Land Classification – Grade III | % Overlap with Site Boundary (if any): 99% - Overlap with Grade 3 Agricultural Land   |
| Mineral Safeguarding Area                    | % Overlap with Site Boundary (if any): Limestone Mineral Safeguarding Area (100%<br>Overlap), Sand and Gravel Minerals Safeguarding Area (100% Overlap) |
| Mineral Consultation Area                    | % Overlap with Site Boundary (if any):  |
| River  | Distance: 37m   |
|  | % Overlap with Site Boundary (if any): 22   |
| Source Protection Zone                       | % Overlap with Site Boundary (if any): Direct Overlap with Source Protection Zone 1   |
| COMMUNITY WELLBEING                          |   |
| Employment Site                              | Distance: 101m - SKLP322  |
|  | % Overlap with Site Boundary (if any): 15   |
| Primary Service - Shop                       | Distance: 349m  |
|  | No. of Shops within Site Boundary (if any): 0   |
| Primary Service – Primary School             | Distance: 893m  |
|  | No. of Primary Schools within Site Boundary (if any): 0   |
| Primary Service – Secondary School/College   | Distance: 764m  |
|  | No. of Secondary Schools/Colleges within Site Boundary (if any): 0  |
| Primary Service – Surgery                    | Distance: 656m  |
|  | No. of Surgeries within Site Boundary (if any): 0   |
| Town Centre                                  | Distance: 1196m - Stamford Town Centre  |
|  | % Overlap with Site Boundary (if any):  |
| Open Space                                   | Distance: 239m - Uffington Road North Allotments  |
|  | % Overlap with Site Boundary (if any): 0  |
| TRANSPORTATION                               |   |
| Bus Route                                    | Distance: 356m  |
| Bus Stop                                     | Distance: 367m  |
|  | No. of Bus Stops within Site Boundary (if any): 0   |
| Train Station                                | Distance: 1883m   |
|  | No. of Train Stations within Site Boundary (if any): 0  |
|  | (if any). o   |

Notes: \* Distances from sites to constraints have been calculated from a single point at the centre of each site boundary \*\* % Overlaps and Point Counts have been generated using the full extent of the site boundary of each site

Site Name Cherryholt Road Paddock, Stamford

0.9



| Assessed Site                              | 100 0 100 200 300 400 500 m  |
|--|--|
| AIR QUALITY                                |  |
| Air Quality Management Area (AQMA)         | Distance: The nearest AQMA site is more than 15km away                                 |
|  | % Overlap with Site Boundary (if any):   |
| BIODIVERSITY AND GEODIVERSITY              |  |
| Internationally Protected Site             | Distance: 4396m - Special Area of Conservation (SAC)                                   |
|  | % Overlap with Site Boundary (if any):   |
| Site of Special Scientific Interest (SSSI) | Distance:3211m - Great Casterton Road Banks  |
|  | % Overlap with Site Boundary (if any):   |
| Local Geological Site                      | Distance: 9807m - Stanton's Pit  |
|  | % Overlap with Site Boundary (if any):   |
| Regionally Important Geological Site       | Distance:  |
|  | % Overlap with Site Boundary (if any):   |
| Local Wildlife Site                        | Distance: 344m - Priory Farm, Stamford   |
|  | % Overlap with Site Boundary (if any):   |
| Local Nature Reserve                       | Distance: 9807m - Stanton's Pit  |
|  | % Overlap with Site Boundary (if any):   |
| Ancient Woodland                           | Distance: 2840m - No Name Associated   |
|  | % Overlap with Site Boundary (if any):   |
| Priority Habitat                           | Distance: 297m - Deciduous woodland  |
|  | % Overlap with Site Boundary (if any):   |
| HISTORIC ENVIRONMENT                       |  |
| Grade I Listed Building                    | Distance: 300m - Remains Of St Leonard'S Priory  |
|  | No. of Grade I Listed Buildings within Site Boundary (if any): 0                       |
| Grade II* Listed Building                  | Distance: 358m - Brazenose School House (Part Of Stamford School)                      |
|  | No. of Grade II* Listed Buildings within Site Boundary (if any): 0                     |
| Grade II Listed Building                   | Distance: 194m - Wall Of Former Grey Friary Fronting Priory Road And Brazenose<br>Lane |
|  | No. of Grade II Listed Buildings within Site Boundary (if any): 0                      |
| Scheduled Monument                         | Distance: 146m - Greyfriars Priory (site of)   |

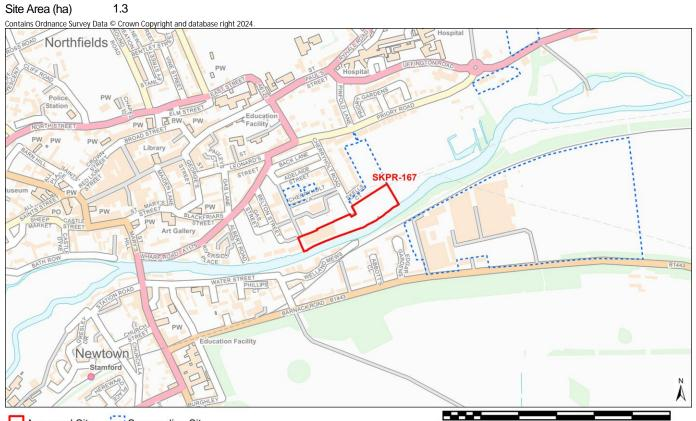
|  | % Overlap with Site Boundary (if any):  |
|--|---|
| Conservation Area                            | Distance: 108m - Stamford Conservation Area   |
|  | % Overlap with Site Boundary (if any):  |
| Registered Park and Garden                   | Distance: 316m - Burghley House   |
|  | % Overlap with Site Boundary (if any):  |
| LANDSCAPE                                    |   |
| Tree Preservation Order (TPO)                | Distance: 202m - TPO-374  |
|  | No. of TPO's within Site Boundary (if any): 0   |
|  |   |
| Flood Zone 2                                 | Distance: 11  |
|  | % Overlap with Site Boundary (if any): 43   |
| Flood Zone 3                                 | Distance: 25  |
|  | % Overlap with Site Boundary (if any): 35   |
| LAND, SOIL, AND WATER RESOURCES              |   |
| Agricultural Land Classification – Grade I   | % Overlap with Site Boundary (if any): No Overlap with Grade 1 Agricultural Land  |
| Agricultural Land Classification – Grade II  | % Overlap with Site Boundary (if any): No Overlap with Grade 2 Agricultural Land  |
| Agricultural Land Classification – Grade III | % Overlap with Site Boundary (if any): No Overlap with Grade 3 Agricultural Land  |
| Mineral Safeguarding Area                    | % Overlap with Site Boundary (if any): Limestone Mineral Safeguarding Area (16%<br>Overlap), Sand and Gravel Minerals Safeguarding Area (16% Overlap) |
| Mineral Consultation Area                    | % Overlap with Site Boundary (if any):  |
| River  | Distance: 100m  |
|  | % Overlap with Site Boundary (if any):  |
| Source Protection Zone                       | % Overlap with Site Boundary (if any): Direct overlap with Source Protection Zones 2/2c and/or 3  |
| COMMUNITY WELLBEING                          |   |
| Employment Site                              | Distance: 749m - SKLP322  |
|  | % Overlap with Site Boundary (if any):  |
| Primary Service - Shop                       | Distance: 459m  |
|  | No. of Shops within Site Boundary (if any): 0   |
| Primary Service – Primary School             | Distance: 1030m   |
|  | No. of Primary Schools within Site Boundary (if any): 0   |
| Primary Service – Secondary School/College   | Distance: 352m  |
|  | No. of Secondary Schools/Colleges within Site Boundary (if any): 0  |
| Primary Service – Surgery                    | Distance: 409m  |
|  | No. of Surgeries within Site Boundary (if any): 0   |
| Town Centre                                  | Distance: 378m - Stamford Town Centre   |
|  | % Overlap with Site Boundary (if any):  |
| Open Space                                   | Distance: 36m - Priory Road South Allotments  |
|  | % Overlap with Site Boundary (if any): 0  |
| TRANSPORTATION                               |   |
| Bus Route                                    | Distance: 280m  |
| Bus Stop                                     | Distance: 289m  |
|  | No. of Bus Stops within Site Boundary (if any): 0   |
| Train Station                                | Distance: 908m  |
|  | No. of Train Stations within Site Boundary (if any): 0  |
| Public Right of Way (PROW)                   | Distance: 572m - Fp following the Welland Canal   |

Notes: \* Distances from sites to constraints have been calculated from a single point at the centre of each site boundary

\*\* % Overlaps and Point Counts have been generated using the full extent of the site boundary of each site

### SKPR-167 Site Name

### Cherryholt House and Land



| Assessed Site Surrounding Site             | 100 0 100 200 300 400 500 m  |
|--|--|
| AIR QUALITY                                |  |
| Air Quality Management Area (AQMA)         | Distance: The nearest AQMA site is more than 15km away                                 |
|  | % Overlap with Site Boundary (if any):   |
| BIODIVERSITY AND GEODIVERSITY              |  |
| Internationally Protected Site             | Distance: 4352m - Special Area of Conservation (SAC)                                   |
|  | % Overlap with Site Boundary (if any):   |
| Site of Special Scientific Interest (SSSI) | Distance:3229m - Great Casterton Road Banks  |
|  | % Overlap with Site Boundary (if any):   |
| Local Geological Site                      | Distance: 9935m - Stanton's Pit  |
|  | % Overlap with Site Boundary (if any):   |
| Regionally Important Geological Site       | Distance:  |
|  | % Overlap with Site Boundary (if any):   |
| Local Wildlife Site                        | Distance: 408m - Priory Farm, Stamford   |
|  | % Overlap with Site Boundary (if any):   |
| Local Nature Reserve                       | Distance: 9935m - Stanton's Pit  |
|  | % Overlap with Site Boundary (if any):   |
| Ancient Woodland                           | Distance: 2733m - No Name Associated   |
|  | % Overlap with Site Boundary (if any):   |
| Priority Habitat                           | Distance: 199m - Deciduous woodland  |
|  | % Overlap with Site Boundary (if any):   |
| HISTORIC ENVIRONMENT                       |  |
| Grade I Listed Building                    | Distance: 381m - Brazenose College Gate. Retaining Walls Of College.                   |
|  | No. of Grade I Listed Buildings within Site Boundary (if any): 0                       |
| Grade II* Listed Building                  | Distance: 383m - 14 And 15, St George'S Square   |
|  | No. of Grade II* Listed Buildings within Site Boundary (if any): 0                     |
| Grade II Listed Building                   | Distance: 177m - Goods Shed East South East Of Former Stamford East Railway<br>Station |
|  | No. of Grade II Listed Buildings within Site Boundary (if any): 0                      |
| Scheduled Monument                         | Distance: 233m - Ruins and site of St Leonard's Priory                                 |

|  | % Overlap with Site Boundary (if any):  |
|--|---|
| Conservation Area                            | Distance: 122m - Stamford Conservation Area   |
|  | % Overlap with Site Boundary (if any): 0  |
| Registered Park and Garden                   | Distance: 201m - Burghley House   |
|  | % Overlap with Site Boundary (if any):  |
| LANDSCAPE                                    |   |
| Tree Preservation Order (TPO)                | Distance: 264m - 13- Stamford (Water Street)  |
|  | No. of TPO's within Site Boundary (if any): 0   |
|  |   |
| Flood Zone 2                                 | Distance: 0   |
|  | % Overlap with Site Boundary (if any): 100  |
| Flood Zone 3                                 | Distance: 0   |
|  | % Overlap with Site Boundary (if any): 96   |
| LAND, SOIL, AND WATER RESOURCES              |   |
| Agricultural Land Classification – Grade I   | % Overlap with Site Boundary (if any): No Overlap with Grade 1 Agricultural Land  |
| Agricultural Land Classification – Grade II  | % Overlap with Site Boundary (if any): No Overlap with Grade 2 Agricultural Land  |
| Agricultural Land Classification – Grade III | % Overlap with Site Boundary (if any): No Overlap with Grade 3 Agricultural Land  |
| Mineral Safeguarding Area                    | % Overlap with Site Boundary (if any): Limestone Mineral Safeguarding Area (100%<br>Overlap), Sand and Gravel Minerals Safeguarding Area (100% Overlap) |
| Mineral Consultation Area                    | % Overlap with Site Boundary (if any):  |
| River  | Distance: 11m   |
|  | % Overlap with Site Boundary (if any): 42   |
| Source Protection Zone                       | % Overlap with Site Boundary (if any): Direct overlap with Source Protection Zones 2/20<br>and/or 3   |
| COMMUNITY WELLBEING                          |   |
| Employment Site                              | Distance: 880m - SKLP322  |
|  | % Overlap with Site Boundary (if any):  |
| Primary Service - Shop                       | Distance: 460m  |
|  | No. of Shops within Site Boundary (if any): 0   |
| Primary Service – Primary School             | Distance: 1021m   |
|  | No. of Primary Schools within Site Boundary (if any): 0   |
| Primary Service – Secondary School/College   | Distance: 451m  |
|  | No. of Secondary Schools/Colleges within Site Boundary (if any): 0  |
| Primary Service – Surgery                    | Distance: 517m  |
|  | No. of Surgeries within Site Boundary (if any): 0   |
| Town Centre                                  | Distance: 389m - Stamford Town Centre   |
|  | % Overlap with Site Boundary (if any):  |
| Open Space                                   | Distance: 137m - Priory Road South Allotments   |
|  | % Overlap with Site Boundary (if any):  |
| TRANSPORTATION                               |   |
| Bus Route                                    | Distance: 378m  |
| Bus Stop                                     | Distance: 195m  |
|  | No. of Bus Stops within Site Boundary (if any): 0   |
| Train Station                                | Distance: 811m  |
|  | No. of Train Stations within Site Boundary (if any): 0  |
| Public Right of Way (PROW)                   | Distance: 676m - Fp following the Welland Canal   |

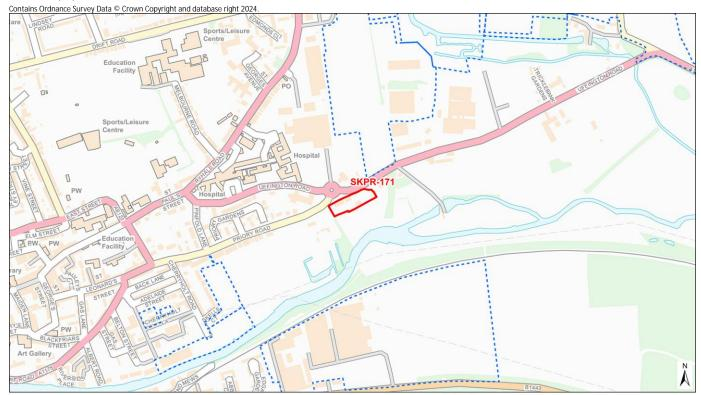
Notes: \* Distances from sites to constraints have been calculated from a single point at the centre of each site boundary

\*\* % Overlaps and Point Counts have been generated using the full extent of the site boundary of each site

Site Name La

0.45

Land at Priory Road/Uffington Road, Stamford



| Assessed Site                              | 100 0 100 200 300 400 500 m  |
|--|--|
| AIR QUALITY                                |  |
| Air Quality Management Area (AQMA)         | Distance: The nearest AQMA site is more than 15km away             |
|  | % Overlap with Site Boundary (if any):                             |
| BIODIVERSITY AND GEODIVERSITY              |  |
| Internationally Protected Site             | Distance: 4259m - Special Area of Conservation (SAC)               |
|  | % Overlap with Site Boundary (if any):                             |
| Site of Special Scientific Interest (SSSI) | Distance:3471m - Great Casterton Road Banks                        |
|  | % Overlap with Site Boundary (if any):                             |
| Local Geological Site                      | Distance: 9567m - Stanton's Pit                                    |
|  | % Overlap with Site Boundary (if any):                             |
| Regionally Important Geological Site       | Distance:  |
|  | % Overlap with Site Boundary (if any):                             |
| Local Wildlife Site                        | Distance: 116m - Priory Farm, Stamford                             |
|  | % Overlap with Site Boundary (if any):                             |
| Local Nature Reserve                       | Distance: 9567m - Stanton's Pit                                    |
|  | % Overlap with Site Boundary (if any):                             |
| Ancient Woodland                           | Distance: 3257m - No Name Associated                               |
|  | % Overlap with Site Boundary (if any):                             |
| Priority Habitat                           | Distance: 92m - Deciduous woodland                                 |
|  | % Overlap with Site Boundary (if any):                             |
| HISTORIC ENVIRONMENT                       |  |
| Grade I Listed Building                    | Distance: 122m - Remains Of St Leonard'S Priory                    |
|  | No. of Grade I Listed Buildings within Site Boundary (if any): 0   |
| Grade II* Listed Building                  | Distance: 687m - Brazenose School House (Part Of Stamford School)  |
|  | No. of Grade II* Listed Buildings within Site Boundary (if any): 0 |
| Grade II Listed Building                   | Distance: 96m - Priory Farmhouse                                   |
|  | No. of Grade II Listed Buildings within Site Boundary (if any): 0  |
| Scheduled Monument                         | Distance: 60m - Ruins and site of St Leonard's Priory              |
|  | % Overlap with Site Boundary (if any): 0                           |

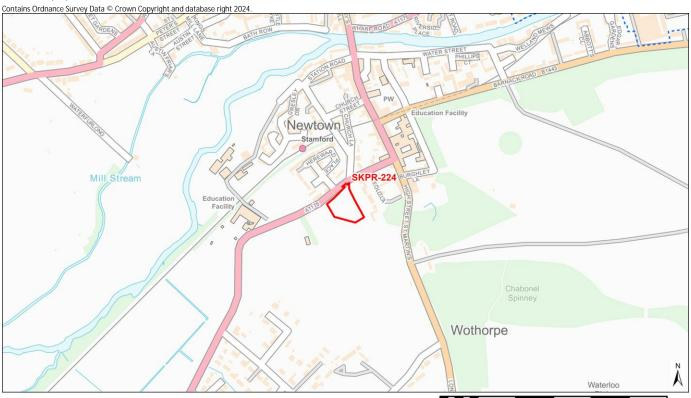
| Conservation Area                            | Distance: 382m - Stamford Conservation Area   |
|--|---|
|  | % Overlap with Site Boundary (if any):  |
| Registered Park and Garden                   | Distance: 509m - Burghley House   |
|  | % Overlap with Site Boundary (if any):  |
| LANDSCAPE                                    |   |
| Tree Preservation Order (TPO)                | Distance: 108m - 124-Stamford (Virginia Cottage)  |
|  | No. of TPO's within Site Boundary (if any): 0   |
|  |   |
| Flood Zone 2                                 | Distance: 63  |
|  | % Overlap with Site Boundary (if any):  |
| Flood Zone 3                                 | Distance: 73  |
|  | % Overlap with Site Boundary (if any):  |
| LAND, SOIL, AND WATER RESOURCES              |   |
| Agricultural Land Classification – Grade I   | % Overlap with Site Boundary (if any): No Overlap with Grade 1 Agricultural Land  |
| Agricultural Land Classification – Grade II  | % Overlap with Site Boundary (if any): No Overlap with Grade 2 Agricultural Land  |
| Agricultural Land Classification – Grade III | % Overlap with Site Boundary (if any): No Overlap with Grade 3 Agricultural Land  |
| Mineral Safeguarding Area                    | % Overlap with Site Boundary (if any): Limestone Mineral Safeguarding Area (100%<br>Overlap), Sand and Gravel Minerals Safeguarding Area (100% Overlap) |
| Mineral Consultation Area                    | % Overlap with Site Boundary (if any):  |
| River  | Distance: 69m   |
|  | % Overlap with Site Boundary (if any):  |
| Source Protection Zone                       | % Overlap with Site Boundary (if any): Direct overlap with Source Protection Zones 2/2c and/or 3  |
| COMMUNITY WELLBEING                          |   |
| Employment Site                              | Distance: 468m - SKLP322  |
|  | % Overlap with Site Boundary (if any):  |
| Primary Service - Shop                       | Distance: 227m  |
|  | No. of Shops within Site Boundary (if any): 0   |
| Primary Service – Primary School             | Distance: 1000m   |
|  | No. of Primary Schools within Site Boundary (if any): 0   |
| Primary Service – Secondary School/College   | Distance: 547m  |
|  | No. of Secondary Schools/Colleges within Site Boundary (if any): 0  |
| Primary Service – Surgery                    | Distance: 331m  |
|  | No. of Surgeries within Site Boundary (if any): 0   |
| Town Centre                                  | Distance: 741m - Stamford Town Centre   |
|  | % Overlap with Site Boundary (if any):  |
| Open Space                                   | Distance: 20m - Priory Road Allotments  |
|  | % Overlap with Site Boundary (if any): 0  |
| TRANSPORTATION                               |   |
| Bus Route                                    | Distance: 71m   |
| Bus Stop                                     | Distance: 102m  |
|  | No. of Bus Stops within Site Boundary (if any): 0   |
| Train Station                                | Distance: 1328m   |
|  | No. of Train Stations within Site Boundary (if any): 0  |
| Public Right of Way (PROW)                   | Distance: 151m - Fp following the Welland Canal   |

Notes: \* Distances from sites to constraints have been calculated from a single point at the centre of each site boundary \*\* % Overlaps and Point Counts have been generated using the full extent of the site boundary of each site

Site Name

Land at Kettering Road, Stamford

0.4



| Assessed Site                              | 100 0 100 200 300 400 50   | 00 m |
|--|--|------|
| AIR QUALITY                                |  | JU M |
| Air Quality Management Area (AQMA)         | Distance: The nearest AQMA site is more than 15km away             |      |
|  | % Overlap with Site Boundary (if any):                             |      |
| BIODIVERSITY AND GEODIVERSITY              |  |      |
| Internationally Protected Site             | Distance: 4603m - Special Area of Conservation (SAC)               |      |
|  | % Overlap with Site Boundary (if any):                             |      |
| Site of Special Scientific Interest (SSSI) | Distance:2469m - Racecourse Farm Fields                            |      |
|  | % Overlap with Site Boundary (if any):                             |      |
| Local Geological Site                      | Distance: 10535m - Stanton's Pit                                   |      |
|  | % Overlap with Site Boundary (if any):                             |      |
| Regionally Important Geological Site       | Distance:  |      |
|  | % Overlap with Site Boundary (if any):                             |      |
| Local Wildlife Site                        | Distance: 371m - Stamford Meadows                                  |      |
|  | % Overlap with Site Boundary (if any):                             |      |
| Local Nature Reserve                       | Distance: 10535m - Stanton's Pit                                   |      |
|  | % Overlap with Site Boundary (if any):                             |      |
| Ancient Woodland                           | Distance: 1922m - No Name Associated                               |      |
|  | % Overlap with Site Boundary (if any):                             |      |
| Priority Habitat                           | Distance: 172m - Deciduous woodland                                |      |
|  | % Overlap with Site Boundary (if any):                             |      |
| HISTORIC ENVIRONMENT                       |  |      |
| Grade I Listed Building                    | Distance: 305m - Church Of St Martin                               |      |
|  | No. of Grade I Listed Buildings within Site Boundary (if any): 0   |      |
| Grade II* Listed Building                  | Distance: 153m - St Martin'S Guest House                           |      |
|  | No. of Grade II* Listed Buildings within Site Boundary (if any): 0 |      |
| Grade II Listed Building                   | Distance: 87m - Fryers' Callis                                     |      |
|  | No. of Grade II Listed Buildings within Site Boundary (if any): 0  |      |
| Scheduled Monument                         | Distance: 248m - St Michael's Priory rere-dorter                   |      |
|  | % Overlap with Site Boundary (if any):                             |      |

| Conservation Area                            | Distance: 49m - Stamford Conservation Area   |
|--|--|
|  | % Overlap with Site Boundary (if any): 1   |
| Registered Park and Garden                   | Distance: 172m - Burghley House  |
|  | % Overlap with Site Boundary (if any):   |
| LANDSCAPE                                    |  |
| Tree Preservation Order (TPO)                | Distance: 386m - 324- Stamford Station Road  |
|  | No. of TPO's within Site Boundary (if any): 0  |
|  |  |
| Flood Zone 2                                 | Distance: 314  |
|  | % Overlap with Site Boundary (if any):   |
| Flood Zone 3                                 | Distance: 327  |
|  | % Overlap with Site Boundary (if any):   |
| LAND, SOIL, AND WATER RESOURCES              |  |
| Agricultural Land Classification – Grade I   | % Overlap with Site Boundary (if any): No Overlap with Grade 1 Agricultural Land                 |
| Agricultural Land Classification – Grade II  | % Overlap with Site Boundary (if any): No Overlap with Grade 2 Agricultural Land                 |
| Agricultural Land Classification – Grade III | % Overlap with Site Boundary (if any): No Overlap with Grade 3 Agricultural Land                 |
| Mineral Safeguarding Area                    | % Overlap with Site Boundary (if any): Limestone Mineral Safeguarding Area (100%                 |
|  | Overlap)   |
| Mineral Consultation Area                    | % Overlap with Site Boundary (if any):   |
|  |  |
| River  | Distance: 338m   |
|  | % Overlap with Site Boundary (if any):   |
| Source Protection Zone                       | % Overlap with Site Boundary (if any): Direct overlap with Source Protection Zones 2/2c and/or 3 |
| COMMUNITY WELLBEING                          |  |
| Employment Site                              | Distance: 1652m - SKLP322  |
|  | % Overlap with Site Boundary (if any):   |
| Primary Service - Shop                       | Distance: 654m   |
|  | No. of Shops within Site Boundary (if any): 0  |
| Primary Service – Primary School             | Distance: 239m   |
|  | No. of Primary Schools within Site Boundary (if any): 0  |
| Primary Service – Secondary School/College   | Distance: 198m   |
|  | No. of Secondary Schools/Colleges within Site Boundary (if any): 0                               |
| Primary Service – Surgery                    | Distance: 510m   |
|  | No. of Surgeries within Site Boundary (if any): 0  |
| Town Centre                                  | Distance: 457m - Stamford Town Centre  |
|  | % Overlap with Site Boundary (if any):   |
| Open Space                                   | Distance: 58m - Stamford FC  |
|  | % Overlap with Site Boundary (if any):   |
| TRANSPORTATION                               |  |
| Bus Route                                    | Distance: 743m   |
| Bus Stop                                     | Distance: 239m   |
|  | No. of Bus Stops within Site Boundary (if any): 0  |
| Train Station                                | Distance: 191m   |
|  | No. of Train Stations within Site Boundary (if any): 0   |
| Public Right of Way (PROW)                   | Distance: 5m - No name associated  |

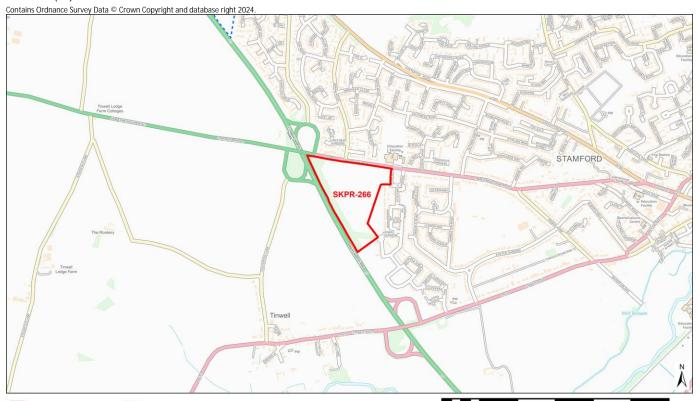
Notes: \* Distances from sites to constraints have been calculated from a single point at the centre of each site boundary \*\* % Overlaps and Point Counts have been generated using the full extent of the site boundary of each site

# <u>SKPR-266</u>

| Site Name | Stamford Gateway (Exeter Fields), Stamford |
|-----------|--|
|           | <b>J</b> ( <b>)</b>                        |

Site Area (ha)

10



| Assessed Site Surrounding Site             | 200 0 200 400 600 800 1.000 m                                      |
|--|--|
| AIR QUALITY                                |  |
| Air Quality Management Area (AQMA)         | Distance: The nearest AQMA site is more than 15km away             |
|  | % Overlap with Site Boundary (if any):                             |
| BIODIVERSITY AND GEODIVERSITY              |  |
| Internationally Protected Site             | Distance: 6374m - Ramsar, Special Protection Area (SPA)            |
|  | % Overlap with Site Boundary (if any):                             |
| Site of Special Scientific Interest (SSSI) | Distance:1128m - Great Casterton Road Banks                        |
|  | % Overlap with Site Boundary (if any):                             |
| Local Geological Site                      | Distance: 10211m - Stanton's Pit                                   |
|  | % Overlap with Site Boundary (if any):                             |
| Regionally Important Geological Site       | Distance: 14589m - South Witham Quarry                             |
|  | % Overlap with Site Boundary (if any):                             |
| Local Wildlife Site                        | Distance: 1294m - Stamford Cemetery                                |
|  | % Overlap with Site Boundary (if any):                             |
| Local Nature Reserve                       | Distance: 10211m - Stanton's Pit                                   |
|  | % Overlap with Site Boundary (if any):                             |
| Ancient Woodland                           | Distance: 1455m - No Name Associated                               |
|  | % Overlap with Site Boundary (if any):                             |
| Priority Habitat                           | Distance: 280m - Deciduous woodland                                |
|  | % Overlap with Site Boundary (if any):                             |
|  |  |
| HISTORIC ENVIRONMENT                       |  |
| Grade I Listed Building                    | Distance: 1589m - Bastion  |
|  | No. of Grade I Listed Buildings within Site Boundary (if any): 0   |
| Grade II* Listed Building                  | Distance: 887m - Church Of All Saints                              |
|  | No. of Grade II* Listed Buildings within Site Boundary (if any): 0 |
| Grade II Listed Building                   | Distance: 691m - Tinwell House                                     |
|  | No. of Grade II Listed Buildings within Site Boundary (if any): 0  |
| Scheduled Monument                         | Distance: 737m - Ermine Street, section S of Quarry Farm           |
|  | % Overlap with Site Boundary (if any):                             |

| Conservation Area                            | Distance: 1023m - Stamford Conservation Area  |
|--|---|
|  | % Overlap with Site Boundary (if any):  |
| Registered Park and Garden                   | Distance: 2322m - Burghley House  |
|  | % Overlap with Site Boundary (if any):  |
| LANDSCAPE                                    |   |
| Tree Preservation Order (TPO)                | Distance: 334m - TPO-411  |
|  | No. of TPO's within Site Boundary (if any): 0   |
|  |   |
| Flood Zone 2                                 | Distance: 901   |
|  | % Overlap with Site Boundary (if any):  |
| Flood Zone 3                                 | Distance: 907   |
|  | % Overlap with Site Boundary (if any):  |
| LAND, SOIL, AND WATER RESOURCES              |   |
| Agricultural Land Classification – Grade I   | % Overlap with Site Boundary (if any): No Overlap with Grade 1 Agricultural Land                            |
| Agricultural Land Classification – Grade II  | % Overlap with Site Boundary (if any): No Overlap with Grade 2 Agricultural Land                            |
| Agricultural Land Classification – Grade III | % Overlap with Site Boundary (if any): 91% - Overlap with Grade 3 Agricultural Land                         |
| Mineral Safeguarding Area                    | % Overlap with Site Boundary (if any): Limestone Mineral Safeguarding Area (98%<br>Overlap)                 |
| Mineral Consultation Area                    | % Overlap with Site Boundary (if any):  |
| River  | Distance: 1366m   |
|  | % Overlap with Site Boundary (if any):  |
| Source Protection Zone                       | <ul> <li>% Overlap with Site Boundary (if any): Direct overlap with Source Protection Zones 2/2c</li> </ul> |
|  | and/or 3  |
| COMMUNITY WELLBEING                          |   |
| Employment Site                              | Distance: 0m - SKLP131  |
|  | % Overlap with Site Boundary (if any): 87   |
| Primary Service - Shop                       | Distance: 744m  |
|  | No. of Shops within Site Boundary (if any): 0   |
| Primary Service – Primary School             | Distance: 265m  |
|  | No. of Primary Schools within Site Boundary (if any): 0   |
| Primary Service – Secondary School/College   | Distance: 2212m   |
|  | No. of Secondary Schools/Colleges within Site Boundary (if any): 0  |
| Primary Service – Surgery                    | Distance: 2180m   |
|  | No. of Surgeries within Site Boundary (if any): 0   |
| Town Centre                                  | Distance: 1851m - Stamford Town Centre  |
|  | % Overlap with Site Boundary (if any):  |
| Open Space                                   | Distance: 264m - Malcolm Sargent PS   |
|  | % Overlap with Site Boundary (if any):  |
| TRANSPORTATION                               |   |
| Bus Route                                    | Distance: 2246m   |
| Bus Stop                                     | Distance: 363m  |
|  | No. of Bus Stops within Site Boundary (if any): 0   |
| Train Station                                | Distance: 2063m   |
|  | No. of Train Stations within Site Boundary (if any): 0  |
| Public Right of Way (PROW)                   | Distance: 889m - Creation by LCC Nov 2008   |

### <u>SKPR-281</u>

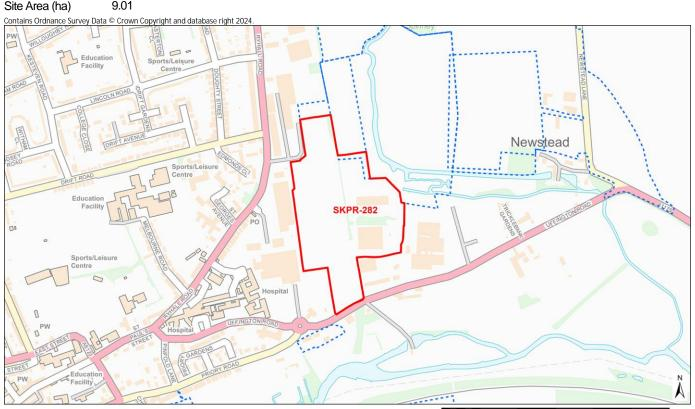
| Site Name                     | Stamford North  |
|-------------------------------|---|
| Site Area (ha)                | 53.03   |
| Contains Ordnance Survey Data | a © Crown Copyright and database right 2024.  |
|                               | Home Farm g   |
| Giebe Barn Cortes             | Little<br>Casterton   |
| on                            | 1°.   |
|                               | Borderville Farm  |
| Empirisher                    | Biosi Control |
| Assessed Site                 | Surrounding Site  |

| Assessed Site Surrounding Site             | 200 0 200 400 600 800 1,000 m  |
|--|--|
| AIR QUALITY                                |  |
| Air Quality Management Area (AQMA)         | Distance: The nearest AQMA site is more than 15km away                 |
|  | % Overlap with Site Boundary (if any):                                 |
| BIODIVERSITY AND GEODIVERSITY              |  |
| Internationally Protected Site             | Distance: 5624m - Special Area of Conservation (SAC)                   |
|  | % Overlap with Site Boundary (if any):                                 |
| Site of Special Scientific Interest (SSSI) | Distance:2563m - Great Casterton Road Banks                            |
|  | % Overlap with Site Boundary (if any):                                 |
| Local Geological Site                      | Distance: 8440m - Stanton's Pit  |
|  | % Overlap with Site Boundary (if any):                                 |
| Regionally Important Geological Site       | Distance:  |
|  | % Overlap with Site Boundary (if any):                                 |
| Local Wildlife Site                        | Distance: 1071m - Stamford Cemetery                                    |
|  | % Overlap with Site Boundary (if any):                                 |
| Local Nature Reserve                       | Distance: 8440m - Stanton's Pit  |
|  | % Overlap with Site Boundary (if any):                                 |
| Ancient Woodland                           | Distance: 3561m - No Name Associated                                   |
|  | % Overlap with Site Boundary (if any):                                 |
| Priority Habitat                           | Distance: 544m - Traditional orchard                                   |
|  | % Overlap with Site Boundary (if any): Deciduous woodland (0% Overlap) |
| HISTORIC ENVIRONMENT                       |  |
| Grade I Listed Building                    | Distance: 1239m - Brazenose College Gate. Retaining Walls Of College.  |
|  | No. of Grade I Listed Buildings within Site Boundary (if any): 0       |
| Grade II* Listed Building                  | Distance: 1258m - 19, Broad Street                                     |
|  | No. of Grade II* Listed Buildings within Site Boundary (if any): 0     |
| Grade II Listed Building                   | Distance: 1076m - Victorian Bandstand, Stamford Recreation Ground      |
|  | No. of Grade II Listed Buildings within Site Boundary (if any): 0      |
| Scheduled Monument                         | Distance: 1188m - Whitefriars Gate                                     |
|  | % Overlap with Site Boundary (if any):                                 |
| -  |  |

| Conservation Area                            | Distance: 632m - Stamford Northfields Conservation Area   |
|--|---|
|  | % Overlap with Site Boundary (if any):  |
| Registered Park and Garden                   | Distance: 1753m - Uffington Park  |
|  | % Overlap with Site Boundary (if any):  |
| LANDSCAPE                                    |   |
| Tree Preservation Order (TPO)                | Distance: 448m - 319- Stamford Mirrlees Blackstone Playing Field  |
|  | No. of TPO's within Site Boundary (if any): 0   |
|  |   |
| Flood Zone 2                                 | Distance: 805   |
|  | % Overlap with Site Boundary (if any): 9  |
| Flood Zone 3                                 | Distance: 920   |
|  | % Overlap with Site Boundary (if any): 1  |
| LAND, SOIL, AND WATER RESOURCES              |   |
| Agricultural Land Classification – Grade I   | % Overlap with Site Boundary (if any): No Overlap with Grade 1 Agricultural Land  |
| Agricultural Land Classification – Grade II  | % Overlap with Site Boundary (if any): 20% - Overlap with Grade 2 Agricultural Land   |
| Agricultural Land Classification – Grade III | % Overlap with Site Boundary (if any): 80% - Overlap with Grade 3 Agricultural Land   |
| Mineral Safeguarding Area                    | % Overlap with Site Boundary (if any): Limestone Mineral Safeguarding Area (99%<br>Overlap), Sand and Gravel Minerals Safeguarding Area (34% Overlap) |
| Mineral Consultation Area                    | % Overlap with Site Boundary (if any):  |
| River  | Distance: 930m  |
|  | % Overlap with Site Boundary (if any): 2  |
| Source Protection Zone                       | % Overlap with Site Boundary (if any): Direct Overlap with Source Protection Zone 1   |
| COMMUNITY WELLBEING                          |   |
| Employment Site                              | Distance: 917m - SKLP322  |
|  | % Overlap with Site Boundary (if any): 0  |
| Primary Service - Shop                       | Distance: 409m  |
|  | No. of Shops within Site Boundary (if any): 0   |
| Primary Service – Primary School             | Distance: 369m  |
|  | No. of Primary Schools within Site Boundary (if any): 0   |
| Primary Service – Secondary School/College   | Distance: 438m  |
|  | No. of Secondary Schools/Colleges within Site Boundary (if any): 0  |
| Primary Service – Surgery                    | Distance: 1117m   |
|  | No. of Surgeries within Site Boundary (if any): 0   |
| Town Centre                                  | Distance: 1263m - Stamford Town Centre  |
|  | % Overlap with Site Boundary (if any):  |
| Open Space                                   | Distance: 117m - Queen Eleanor High School  |
|  | % Overlap with Site Boundary (if any): 0  |
| TRANSPORTATION                               |   |
| Bus Route                                    | Distance: 507m  |
| Bus Stop                                     | Distance: 390m  |
|  | No. of Bus Stops within Site Boundary (if any): 0   |
| Train Station                                | Distance: 1954m   |
|  | No. of Train Stations within Site Boundary (if any): 0  |
| Public Right of Way (PROW)                   | Distance: 90m - Fp East side of Queen Eleanor School North  |

# <u>SKPR-282</u>

| Site Name      | Stamford East |
|----------------|---------------|
| Site Area (ha) | 9.01          |



| Assessed Site                              | 100 0 100 200 300 400 500 m  |
|--|--|
| AIR QUALITY                                |  |
| Air Quality Management Area (AQMA)         | Distance: The nearest AQMA site is more than 15km away             |
|  | % Overlap with Site Boundary (if any):                             |
| BIODIVERSITY AND GEODIVERSITY              |  |
| Internationally Protected Site             | Distance: 4431m - Special Area of Conservation (SAC)               |
|  | % Overlap with Site Boundary (if any):                             |
| Site of Special Scientific Interest (SSSI) | Distance:3459m - Great Casterton Road Banks                        |
|  | % Overlap with Site Boundary (if any):                             |
| Local Geological Site                      | Distance: 9236m - Stanton's Pit                                    |
|  | % Overlap with Site Boundary (if any):                             |
| Regionally Important Geological Site       | Distance:  |
|  | % Overlap with Site Boundary (if any):                             |
| Local Wildlife Site                        | Distance: 423m - Priory Farm, Stamford                             |
|  | % Overlap with Site Boundary (if any):                             |
| Local Nature Reserve                       | Distance: 9236m - Stanton's Pit                                    |
|  | % Overlap with Site Boundary (if any):                             |
| Ancient Woodland                           | Distance: 3524m - No Name Associated                               |
|  | % Overlap with Site Boundary (if any):                             |
| Priority Habitat                           | Distance: 250m - Deciduous woodland                                |
|  | % Overlap with Site Boundary (if any):                             |
| HISTORIC ENVIRONMENT                       |  |
| Grade I Listed Building                    | Distance: 424m - Remains Of St Leonard'S Priory                    |
|  | No. of Grade I Listed Buildings within Site Boundary (if any): 0   |
| Grade II* Listed Building                  | Distance: 857m - Brazenose School House (Part Of Stamford School)  |
|  | No. of Grade II* Listed Buildings within Site Boundary (if any): 0 |
| Grade II Listed Building                   | Distance: 401m - Hudds Mill  |
|  | No. of Grade II Listed Buildings within Site Boundary (if any): 0  |
| Scheduled Monument                         | Distance: 364m - Ruins and site of St Leonard's Priory             |
|  | % Overlap with Site Boundary (if any):                             |

| Conservation Area                            | Distance: 500m - Stamford Conservation Area   |
|--|---|
|  | % Overlap with Site Boundary (if any):  |
| Registered Park and Garden                   | Distance: 697m - Uffington Park   |
|  | % Overlap with Site Boundary (if any):  |
| LANDSCAPE                                    |   |
| Tree Preservation Order (TPO)                | Distance: 156m - TPO-382  |
|  | No. of TPO's within Site Boundary (if any): 1   |
|  |   |
| Flood Zone 2                                 | Distance: 102   |
|  | % Overlap with Site Boundary (if any): 2  |
| Flood Zone 3                                 | Distance: 158   |
|  | % Overlap with Site Boundary (if any): 0  |
| LAND, SOIL, AND WATER RESOURCES              |   |
| Agricultural Land Classification – Grade I   | % Overlap with Site Boundary (if any): No Overlap with Grade 1 Agricultural Land  |
| Agricultural Land Classification – Grade II  | % Overlap with Site Boundary (if any): No Overlap with Grade 2 Agricultural Land  |
| Agricultural Land Classification – Grade III | % Overlap with Site Boundary (if any): 34% - Overlap with Grade 3 Agricultural Land   |
| Mineral Safeguarding Area                    | % Overlap with Site Boundary (if any): Limestone Mineral Safeguarding Area (96%<br>Overlap), Sand and Gravel Minerals Safeguarding Area (96% Overlap) |
| Mineral Consultation Area                    | % Overlap with Site Boundary (if any):  |
| River  | Distance: 146m  |
|  | % Overlap with Site Boundary (if any): 0  |
| Source Protection Zone                       | % Overlap with Site Boundary (if any): Direct overlap with Source Protection Zones 2/2c and/or 3  |
|  |   |
| Employment Site                              | Distance: 147m - SKLP322  |
|  | % Overlap with Site Boundary (if any): 10   |
| Primary Service - Shop                       | Distance: 160m  |
|  | No. of Shops within Site Boundary (if any): 0   |
| Primary Service – Primary School             | Distance: 838m  |
|  | No. of Primary Schools within Site Boundary (if any): 0   |
| Primary Service – Secondary School/College   | Distance: 578m  |
|  | No. of Secondary Schools/Colleges within Site Boundary (if any): 0  |
| Primary Service – Surgery                    | Distance: 383m  |
|  | No. of Surgeries within Site Boundary (if any): 0   |
| Town Centre                                  | Distance: 924m - Stamford Town Centre   |
|  | % Overlap with Site Boundary (if any):  |
| Open Space                                   | Distance: 249m - Uffington Road North Allotments  |
|  | % Overlap with Site Boundary (if any):  |
| TRANSPORTATION                               |   |
| Bus Route                                    | Distance: 205m  |
| Bus Stop                                     | Distance: 256m  |
|  | No. of Bus Stops within Site Boundary (if any): 0   |
| Train Station                                | Distance: 1588m   |
|  | No. of Train Stations within Site Boundary (if any): 0  |
| Public Right of Way (PROW)                   | Distance: 249m - Short section off A16 passed the sewage works  |

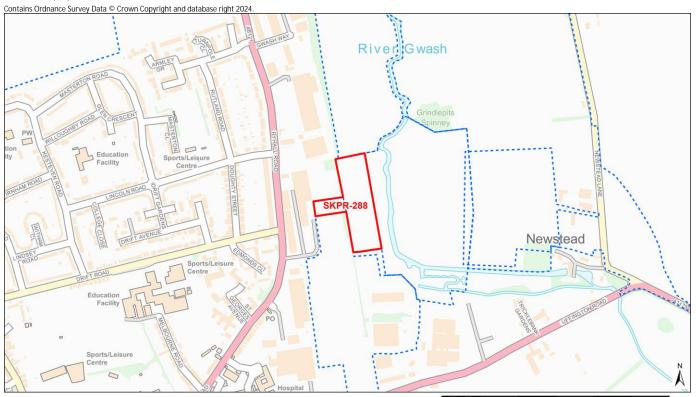
### SKPR-288

Site Name

Land East of Ryhall Road Stamford

Site Area (ha)

2.2

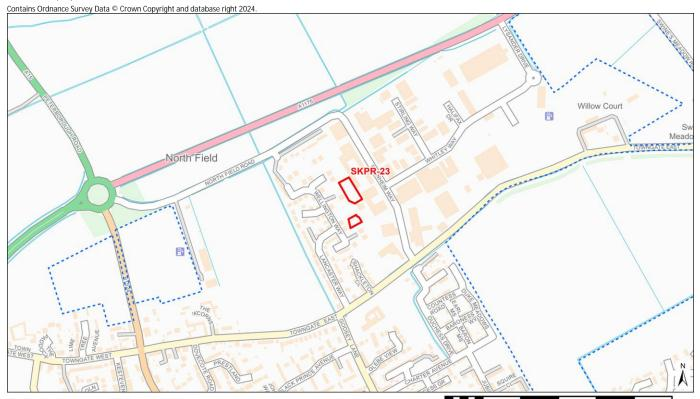


| Assessed Site                              | 100 0 100 200 300 400 500 m  |
|--|--|
| AIR QUALITY                                |  |
| Air Quality Management Area (AQMA)         | Distance: The nearest AQMA site is more than 15km away             |
|  | % Overlap with Site Boundary (if any):                             |
| BIODIVERSITY AND GEODIVERSITY              |  |
| Internationally Protected Site             | Distance: 4627m - Special Area of Conservation (SAC)               |
|  | % Overlap with Site Boundary (if any):                             |
| Site of Special Scientific Interest (SSSI) | Distance:3419m - Great Casterton Road Banks                        |
|  | % Overlap with Site Boundary (if any):                             |
| Local Geological Site                      | Distance: 8958m - Stanton's Pit                                    |
|  | % Overlap with Site Boundary (if any):                             |
| Regionally Important Geological Site       | Distance:  |
|  | % Overlap with Site Boundary (if any):                             |
| Local Wildlife Site                        | Distance: 668m - Priory Farm, Stamford                             |
|  | % Overlap with Site Boundary (if any):                             |
| Local Nature Reserve                       | Distance: 8958m - Stanton's Pit                                    |
|  | % Overlap with Site Boundary (if any):                             |
| Ancient Woodland                           | Distance: 3365m - Uffington New Wood                               |
|  | % Overlap with Site Boundary (if any):                             |
| Priority Habitat                           | Distance: 269m - Deciduous woodland                                |
|  | % Overlap with Site Boundary (if any):                             |
|  |  |
| HISTORIC ENVIRONMENT                       |  |
| Grade I Listed Building                    | Distance: 687m - Remains Of St Leonard'S Priory                    |
|  | No. of Grade I Listed Buildings within Site Boundary (if any): 0   |
| Grade II* Listed Building                  | Distance: 1022m - Brazenose School House (Part Of Stamford School) |
|  | No. of Grade II* Listed Buildings within Site Boundary (if any): 0 |
| Grade II Listed Building                   | Distance: 586m - House And Cart Shed At Newstead Mill              |
|  | No. of Grade II Listed Buildings within Site Boundary (if any): 0  |
| Scheduled Monument                         | Distance: 631m - Ruins and site of St Leonard's Priory             |
|  | % Overlap with Site Boundary (if any):                             |

| Conservation Area                            | Distance: 668m - Stamford Conservation Area   |
|--|---|
|  | % Overlap with Site Boundary (if any):  |
| Registered Park and Garden                   | Distance: 747m - Uffington Park   |
|  | % Overlap with Site Boundary (if any):  |
| LANDSCAPE                                    |   |
| Tree Preservation Order (TPO)                | Distance: 419m - 168- Stamford Drift Road   |
|  | No. of TPO's within Site Boundary (if any): 0   |
|  |   |
| Flood Zone 2                                 | Distance: 53  |
|  | % Overlap with Site Boundary (if any): 0  |
| Flood Zone 3                                 | Distance: 86  |
|  | % Overlap with Site Boundary (if any):  |
| LAND, SOIL, AND WATER RESOURCES              |   |
| Agricultural Land Classification – Grade I   | % Overlap with Site Boundary (if any): No Overlap with Grade 1 Agricultural Land  |
| Agricultural Land Classification – Grade II  | % Overlap with Site Boundary (if any): No Overlap with Grade 2 Agricultural Land  |
| Agricultural Land Classification – Grade III | % Overlap with Site Boundary (if any): 82% - Overlap with Grade 3 Agricultural Land   |
| Mineral Safeguarding Area                    | % Overlap with Site Boundary (if any): Limestone Mineral Safeguarding Area (100%<br>Overlap), Sand and Gravel Minerals Safeguarding Area (100% Overlap) |
| Mineral Consultation Area                    | % Overlap with Site Boundary (if any):  |
| River  | Distance: 75m   |
|  | % Overlap with Site Boundary (if any):  |
| Source Protection Zone                       | % Overlap with Site Boundary (if any): Direct overlap with Source Protection Zones 2/2c   |
|  | and/or 3  |
| COMMUNITY WELLBEING                          |   |
| Employment Site                              | Distance: 0m - SKLP322  |
|  | % Overlap with Site Boundary (if any): 92   |
| Primary Service - Shop                       | Distance: 237m  |
|  | No. of Shops within Site Boundary (if any): 0   |
| Primary Service – Primary School             | Distance: 738m  |
|  | No. of Primary Schools within Site Boundary (if any): 0   |
| Primary Service – Secondary School/College   | Distance: 623m  |
|  | No. of Secondary Schools/Colleges within Site Boundary (if any): 0  |
| Primary Service – Surgery                    | Distance: 558m  |
|  | No. of Surgeries within Site Boundary (if any): 0   |
| Town Centre                                  | Distance: 1084m - Stamford Town Centre  |
|  | % Overlap with Site Boundary (if any):  |
| Open Space                                   | Distance: 341m - Uffington Road North Allotments  |
|  | % Overlap with Site Boundary (if any):  |
| TRANSPORTATION                               |   |
| Bus Route                                    | Distance: 203m  |
| Bus Stop                                     | Distance: 215m  |
|  | No. of Bus Stops within Site Boundary (if any): 0   |
| Train Station                                | Distance: 1790m   |
|  | No. of Train Stations within Site Boundary (if any): 0  |
| Public Right of Way (PROW)                   | Distance: 130m - No name associated   |

# <u>SKPR-23</u>

Site NameLand at Wellington WaySite Area (ha)0.25



| Assessed Site                              | 100 0 100 200 300 400 500 m  |
|--|--|
| AIR QUALITY                                |  |
| Air Quality Management Area (AQMA)         | Distance: 14811m - AQMA No.1   |
|  | % Overlap with Site Boundary (if any):                                 |
| BIODIVERSITY AND GEODIVERSITY              |  |
| Internationally Protected Site             | Distance: 5470m - Special Area of Conservation (SAC)                   |
|  | % Overlap with Site Boundary (if any):                                 |
| Site of Special Scientific Interest (SSSI) | Distance:2203m - Langtoft Gravel Pits                                  |
|  | % Overlap with Site Boundary (if any):                                 |
| Local Geological Site                      | Distance: 3632m - Baston No. 2 Pit                                     |
|  | % Overlap with Site Boundary (if any):                                 |
| Regionally Important Geological Site       | Distance:  |
|  | % Overlap with Site Boundary (if any):                                 |
| Local Wildlife Site                        | Distance: 1402m - Deeping Mill Stream                                  |
|  | % Overlap with Site Boundary (if any):                                 |
| Local Nature Reserve                       | Distance: 10007m - Grimeshaw Wood                                      |
|  | % Overlap with Site Boundary (if any):                                 |
| Ancient Woodland                           | Distance: 5839m - Park Wood  |
|  | % Overlap with Site Boundary (if any):                                 |
| Priority Habitat                           | Distance: 1320m - Deciduous woodland                                   |
|  | % Overlap with Site Boundary (if any):                                 |
| HISTORIC ENVIRONMENT                       |  |
| Grade I Listed Building                    | Distance: 897m - The Old Rectory And The East Wing                     |
|  | No. of Grade I Listed Buildings within Site Boundary (if any): 0       |
| Grade II* Listed Building                  | Distance: 1984m - Molecey'S Mill And The Granary                       |
|  | No. of Grade II* Listed Buildings within Site Boundary (if any): 0     |
| Grade II Listed Building                   | Distance: 522m - Towngate Farm House, Farmbuildings, Wall And Railings |
|  | No. of Grade II Listed Buildings within Site Boundary (if any): 0      |
| Scheduled Monument                         | Distance: 701m - Village cross, Towngate                               |
|  | % Overlap with Site Boundary (if any):                                 |

| Conservation Area  | Distance: 604m - Market Deeping Conservation Area  |
|--|--|
|  | % Overlap with Site Boundary (if any):   |
| Registered Park and Garden                               | Distance: 5055m - Greatford Hall   |
|  | % Overlap with Site Boundary (if any):   |
| LANDSCAPE  |  |
| Tree Preservation Order (TPO)                            | Distance: 314m - 37-Market Deeping (Towngate & Godsey Lane)  |
|  | No. of TPO's within Site Boundary (if any): 0  |
|  |  |
| Flood Zone 2   | Distance: 499  |
|  | % Overlap with Site Boundary (if any):   |
| Flood Zone 3   | Distance: 499  |
|  | % Overlap with Site Boundary (if any):   |
| LAND, SOIL, AND WATER RESOURCES                          |  |
| Agricultural Land Classification – Grade I               | % Overlap with Site Boundary (if any): No Overlap with Grade 1 Agricultural Land   |
| Agricultural Land Classification – Grade II              | % Overlap with Site Boundary (if any): 100% - Overlap with Grade 2 Agricultural Land   |
| Agricultural Land Classification – Grade III             | % Overlap with Site Boundary (if any): No Overlap with Grade 3 Agricultural Land   |
| Mineral Safeguarding Area                                | % Overlap with Site Boundary (if any): Sand and Gravel Minerals Safeguarding Area (100% Overlap)   |
| Mineral Consultation Area                                | % Overlap with Site Boundary (if any):   |
| D:   |  |
| River  | Distance: 1280m  |
|  | % Overlap with Site Boundary (if any):   |
| Source Protection Zone                                   | % Overlap with Site Boundary (if any): No overlap with Source Protection Zones   |
| COMMUNITY WELLBEING                                      |  |
| Employment Site  | Distance: 452m - SKLP281   |
|  | % Overlap with Site Boundary (if any):   |
| Primary Service - Shop                                   | Distance: 624m   |
|  | No. of Shops within Site Boundary (if any): 0  |
| Primary Service – Primary School                         | Distance: 735m   |
|  | No. of Primary Schools within Site Boundary (if any): 0  |
| Primary Service – Secondary School/College               | Distance: 1914m  |
|  |  |
|  | No. of Secondary Schools/Colleges within Site Boundary (if any): 0   |
| Primary Service – Surgery                                |  |
| Primary Service – Surgery                                | No. of Secondary Schools/Colleges within Site Boundary (if any): 0   |
| Primary Service – Surgery<br>Town Centre                 | No. of Secondary Schools/Colleges within Site Boundary (if any): 0<br>Distance: 335m   |
|  | No. of Secondary Schools/Colleges within Site Boundary (if any): 0Distance: 335mNo. of Surgeries within Site Boundary (if any): 0  |
|  | No. of Secondary Schools/Colleges within Site Boundary (if any): 0         Distance: 335m         No. of Surgeries within Site Boundary (if any): 0         Distance: 1192m - Deepings Town Centre   |
| Town Centre  | No. of Secondary Schools/Colleges within Site Boundary (if any): 0         Distance: 335m         No. of Surgeries within Site Boundary (if any): 0         Distance: 1192m - Deepings Town Centre         % Overlap with Site Boundary (if any):  |
| Town Centre  | No. of Secondary Schools/Colleges within Site Boundary (if any): 0         Distance: 335m         No. of Surgeries within Site Boundary (if any): 0         Distance: 1192m - Deepings Town Centre         % Overlap with Site Boundary (if any):         Distance: 0m - Rear of Lancaster Way   |
| Town Centre<br>Open Space                                | No. of Secondary Schools/Colleges within Site Boundary (if any): 0         Distance: 335m         No. of Surgeries within Site Boundary (if any): 0         Distance: 1192m - Deepings Town Centre         % Overlap with Site Boundary (if any):         Distance: 0m - Rear of Lancaster Way   |
| Town Centre Open Space TRANSPORTATION                    | No. of Secondary Schools/Colleges within Site Boundary (if any): 0         Distance: 335m         No. of Surgeries within Site Boundary (if any): 0         Distance: 1192m - Deepings Town Centre         % Overlap with Site Boundary (if any):         Distance: 0m - Rear of Lancaster Way         % Overlap with Site Boundary (if any): 75   |
| Town Centre Open Space TRANSPORTATION Bus Route          | No. of Secondary Schools/Colleges within Site Boundary (if any): 0         Distance: 335m         No. of Surgeries within Site Boundary (if any): 0         Distance: 1192m - Deepings Town Centre         % Overlap with Site Boundary (if any):         Distance: 0m - Rear of Lancaster Way         % Overlap with Site Boundary (if any): 75         Distance: 620m  |
| Town Centre Open Space TRANSPORTATION Bus Route          | No. of Secondary Schools/Colleges within Site Boundary (if any): 0         Distance: 335m         No. of Surgeries within Site Boundary (if any): 0         Distance: 1192m - Deepings Town Centre         % Overlap with Site Boundary (if any):         Distance: 0m - Rear of Lancaster Way         % Overlap with Site Boundary (if any): 75         Distance: 620m         Distance: 346m   |
| Town Centre Open Space TRANSPORTATION Bus Route Bus Stop | No. of Secondary Schools/Colleges within Site Boundary (if any): 0         Distance: 335m         No. of Surgeries within Site Boundary (if any): 0         Distance: 1192m - Deepings Town Centre         % Overlap with Site Boundary (if any):         Distance: 0m - Rear of Lancaster Way         % Overlap with Site Boundary (if any): 75         Distance: 620m         Distance: 346m         No. of Bus Stops within Site Boundary (if any): 0 |

### <u>SKPR-26</u>

Site Name

Priory Farm Land, Deeping St James

Site Area (ha)

0.77

| Site Area (ha) 0.77<br>Contains Ordnance Survey Data © Crown Copyright and database right 2024. |   |
|---|---|
| Deeping Gate  | nes N   |
| Assessed Site   |   |
| AIR QUALITY   | 100 0 100 200 300 400 500 m   |
| Air Quality Management Area (AQMA)  | Distance: 12372m - AQMA No.1  |
|   | % Overlap with Site Boundary (if any):                                      |
| BIODIVERSITY AND GEODIVERSITY   |   |
| Internationally Protected Site  | Distance: 7666m - Special Area of Conservation (SAC)                        |
|   | % Overlap with Site Boundary (if any):                                      |
| Site of Special Scientific Interest (SSSI)  | Distance:2120m - Deeping Gravel Pits  |
|   | % Overlap with Site Boundary (if any):                                      |
| Local Geological Site   | Distance: 2264m - Deeping Lakes   |
|   | % Overlap with Site Boundary (if any):                                      |
| Regionally Important Geological Site  | Distance:   |
|   | % Overlap with Site Boundary (if any):                                      |
| Local Wildlife Site   | Distance: 2518m - Deeping Lakes   |
|   | % Overlap with Site Boundary (if any):                                      |
| Local Nature Reserve  | Distance: 8196m - Grimeshaw Wood  |
|   | % Overlap with Site Boundary (if any):                                      |
| Ancient Woodland  | Distance: 5808m - Steeping Wood   |
|   | % Overlap with Site Boundary (if any):                                      |
| Priority Habitat  | Distance: 265m - Coastal and floodplain grazing marsh                       |
|   | % Overlap with Site Boundary (if any):                                      |
| HISTORIC ENVIRONMENT  |   |
| Grade I Listed Building   | Distance: 183m - Church Of St. James  |
|   | No. of Grade I Listed Buildings within Site Boundary (if any): 0            |
| Grade II* Listed Building   | Distance: 171m - Priory Farmhouse   |
|   | No. of Grade II* Listed Buildings within Site Boundary (if any): 0          |
|   |   |
| Grade II Listed Building  | Distance: 186m - Three Table Tombs 6 Yards From South Side Of Church Of St. |
| Grade II Listed Building  | James   |
| Grade II Listed Building<br>Scheduled Monument  |   |

|  | % Overlap with Site Boundary (if any):   |
|--|--|
| Conservation Area                            | Distance: 49m - Deeping St James Conservation Area   |
|  | % Overlap with Site Boundary (if any):   |
| Registered Park and Garden                   | Distance: 7306m - Greatford Hall   |
| Registered Faik and Galden                   | % Overlap with Site Boundary (if any):   |
| LANDSCAPE                                    | 70 Overlap with one boundary (in any).   |
| Tree Preservation Order (TPO)                | Distance: 228m - TPO-368   |
|  | No. of TPO's within Site Boundary (if any): 0  |
|  | Two. of The O's with in the boundary (in any). O   |
| Flood Zone 2                                 | Distance: 238  |
|  | % Overlap with Site Boundary (if any):   |
| Flood Zone 3                                 | Distance: 239  |
| Flood Zone 3                                 |  |
|  | % Overlap with Site Boundary (if any):   |
| LAND, SOIL, AND WATER RESOURCES              | 0/ Overden with Cite Deverden (if an )) No Overden with Oracle 4 Agriculturel Lond               |
| Agricultural Land Classification – Grade I   | % Overlap with Site Boundary (if any): No Overlap with Grade 1 Agricultural Land                 |
| Agricultural Land Classification – Grade II  | % Overlap with Site Boundary (if any): No Overlap with Grade 2 Agricultural Land                 |
| Agricultural Land Classification – Grade III | % Overlap with Site Boundary (if any): 100% - Overlap with Grade 3 Agricultural Land             |
| Mineral Safeguarding Area                    | % Overlap with Site Boundary (if any): Sand and Gravel Minerals Safeguarding Area (100% Overlap) |
| Mineral Consultation Area                    | % Overlap with Site Boundary (if any):   |
| River  | Distance: 230m   |
|  | % Overlap with Site Boundary (if any):   |
| Source Protection Zone                       | % Overlap with Site Boundary (if any): No overlap with Source Protection Zones                   |
| COMMUNITY WELLBEING                          |  |
| Employment Site                              | Distance: 2016m - SKLP177  |
|  | % Overlap with Site Boundary (if any):   |
| Primary Service - Shop                       | Distance: 300m   |
|  | No. of Shops within Site Boundary (if any): 0  |
| Primary Service – Primary School             | Distance: 441m   |
|  | No. of Primary Schools within Site Boundary (if any): 0  |
| Primary Service – Secondary School/College   | Distance: 693m   |
|  | No. of Secondary Schools/Colleges within Site Boundary (if any): 0                               |
| Primary Service – Surgery                    | Distance: 2362m  |
|  | No. of Surgeries within Site Boundary (if any): 0  |
| Town Centre                                  | Distance: 1873m - Deepings Town Centre   |
|  | % Overlap with Site Boundary (if any):   |
| Open Space                                   | Distance: 126m - St James Churchyard   |
|  | % Overlap with Site Boundary (if any):   |
| TRANSPORTATION                               |  |
| Bus Route                                    | Distance: 595m   |
| Bus Stop                                     | Distance: 193m   |
|  | No. of Bus Stops within Site Boundary (if any): 0  |
| Train Station                                | Distance: 11131m   |
|  | No. of Train Stations within Site Boundary (if any): 0   |
| Public Right of Way (PROW)                   | Distance: 89m - East out of D st J towards Frognall  |

Notes: \* Distances from sites to constraints have been calculated from a single point at the centre of each site boundary

\*\* % Overlaps and Point Counts have been generated using the full extent of the site boundary of each site

## <u>SKPR-36</u>

| Site Name | Land at Towngate West |
|-----------|-----------------------|
|           |                       |

Site Area (ha) 9.44

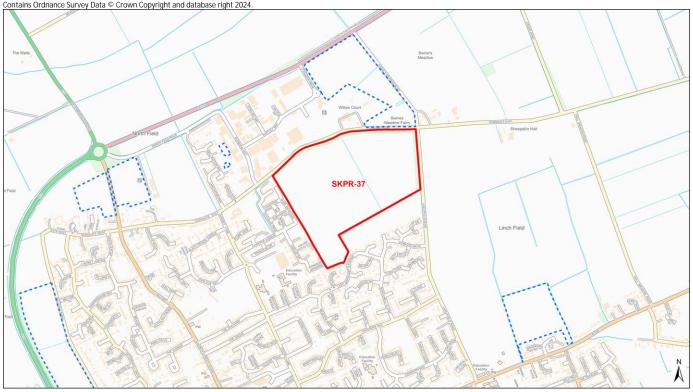


| Assessed Site                              | 100 0 100 200 300 400 500 m  |
|--|--|
| AIR QUALITY                                |  |
| Air Quality Management Area (AQMA)         | Distance: The nearest AQMA site is more than 15km away             |
|  | % Overlap with Site Boundary (if any):                             |
| BIODIVERSITY AND GEODIVERSITY              |  |
| Internationally Protected Site             | Distance: 5566m - Special Area of Conservation (SAC)               |
|  | % Overlap with Site Boundary (if any):                             |
| Site of Special Scientific Interest (SSSI) | Distance:1525m - Langtoft Gravel Pits                              |
|  | % Overlap with Site Boundary (if any):                             |
| Local Geological Site                      | Distance: 3819m - Baston No. 2 Pit                                 |
|  | % Overlap with Site Boundary (if any):                             |
| Regionally Important Geological Site       | Distance:  |
|  | % Overlap with Site Boundary (if any):                             |
| Local Wildlife Site                        | Distance: 1078m - Deeping Mill Stream                              |
|  | % Overlap with Site Boundary (if any):                             |
| Local Nature Reserve                       | Distance: 9964m - Grimeshaw Wood                                   |
|  | % Overlap with Site Boundary (if any):                             |
| Ancient Woodland                           | Distance: 5677m - Park Wood  |
|  | % Overlap with Site Boundary (if any):                             |
| Priority Habitat                           | Distance: 1075m - Deciduous woodland                               |
|  | % Overlap with Site Boundary (if any):                             |
| HISTORIC ENVIRONMENT                       |  |
| Grade I Listed Building                    | Distance: 845m - Church Of St. Guthlac                             |
|  | No. of Grade I Listed Buildings within Site Boundary (if any): 0   |
| Grade II* Listed Building                  | Distance: 1381m - Molecey'S Mill And The Granary                   |
|  | No. of Grade II* Listed Buildings within Site Boundary (if any): 0 |
| Grade II Listed Building                   | Distance: 201m - Store At Corner Farm                              |
|  | No. of Grade II Listed Buildings within Site Boundary (if any): 0  |
| Scheduled Monument                         | Distance: 225m - Village cross, Towngate                           |
|  | % Overlap with Site Boundary (if any):                             |

| Distance: 707m - Market Deeping Conservation Area                                    |
|--|
| % Overlap with Site Boundary (if any):   |
| Distance: 4383m - Greatford Hall   |
| % Overlap with Site Boundary (if any):   |
|  |
| Distance: 127m - 37-Market Deeping (Towngate & Godsey Lane)                          |
| No. of TPO's within Site Boundary (if any): 0  |
|  |
| Distance: 317  |
| % Overlap with Site Boundary (if any):   |
| Distance: 317  |
| % Overlap with Site Boundary (if any):   |
|  |
| % Overlap with Site Boundary (if any): No Overlap with Grade 1 Agricultural Land     |
| % Overlap with Site Boundary (if any): 100% - Overlap with Grade 2 Agricultural Land |
| % Overlap with Site Boundary (if any): No Overlap with Grade 3 Agricultural Land     |
| % Overlap with Site Boundary (if any): Sand and Gravel Minerals Safeguarding Area    |
| (100% Overlap)   |
| % Overlap with Site Boundary (if any):   |
|  |
| Distance: 974m   |
| % Overlap with Site Boundary (if any):   |
| % Overlap with Site Boundary (if any): No overlap with Source Protection Zones       |
|  |
| Distance: 91m - SKLP281  |
| % Overlap with Site Boundary (if any):   |
| Distance: 1010m  |
| No. of Shops within Site Boundary (if any): 0  |
| Distance: 1000m  |
| No. of Primary Schools within Site Boundary (if any): 0                              |
| Distance: 2366m  |
| No. of Secondary Schools/Colleges within Site Boundary (if any): 0                   |
| Distance: 742m   |
| No. of Surgeries within Site Boundary (if any): 0                                    |
| Distance: 1192m - Deepings Town Centre   |
| % Overlap with Site Boundary (if any):   |
| Distance: 96m - North of Towngate West   |
| % Overlap with Site Boundary (if any):   |
|  |
| Distance: 87m  |
| Distance: 234m   |
| No. of Bus Stops within Site Boundary (if any): 0                                    |
|  |
| Distance: 11140m   |
| Distance: 11140m<br>No. of Train Stations within Site Boundary (if any): 0           |
|  |

# <u>SKPR-37</u>

| Site Name                     | Land at Linchfield Road                  |
|-------------------------------|--|
| Site Area (ha)                | 32.86                                    |
| Contains Ordnance Survey Data | © Crown Copyright and database right 202 |



| Assessed Site                              | 200 0 200 400 600 800 1,000 m   |
|--|---|
| AIR QUALITY                                |   |
| Air Quality Management Area (AQMA)         | Distance: 14318m - AQMA No.1  |
|  | % Overlap with Site Boundary (if any):                                  |
| BIODIVERSITY AND GEODIVERSITY              |   |
| Internationally Protected Site             | Distance: 5811m - Special Area of Conservation (SAC)                    |
|  | % Overlap with Site Boundary (if any):                                  |
| Site of Special Scientific Interest (SSSI) | Distance:2789m - Cross Drain  |
|  | % Overlap with Site Boundary (if any):                                  |
| Local Geological Site                      | Distance: 3932m - Baston No. 2 Pit                                      |
|  | % Overlap with Site Boundary (if any):                                  |
| Regionally Important Geological Site       | Distance:   |
|  | % Overlap with Site Boundary (if any):                                  |
| Local Wildlife Site                        | Distance: 1650m - Deeping Mill Stream                                   |
|  | % Overlap with Site Boundary (if any):                                  |
| Local Nature Reserve                       | Distance: 9731m - Grimeshaw Wood  |
|  | % Overlap with Site Boundary (if any):                                  |
| Ancient Woodland                           | Distance: 6353m - Park Wood   |
|  | % Overlap with Site Boundary (if any):                                  |
| Priority Habitat                           | Distance: 1194m - Coastal and floodplain grazing marsh                  |
|  | % Overlap with Site Boundary (if any):                                  |
| HISTORIC ENVIRONMENT                       |   |
| Grade I Listed Building                    | Distance: 1076m - The Old Rectory And The East Wing                     |
|  | No. of Grade I Listed Buildings within Site Boundary (if any): 0        |
| Grade II* Listed Building                  | Distance: 1655m - Bridge, Over The River Welland                        |
|  | No. of Grade II* Listed Buildings within Site Boundary (if any): 0      |
| Grade II Listed Building                   | Distance: 1055m - Towngate Farm House, Farmbuildings, Wall And Railings |
|  | No. of Grade II Listed Buildings within Site Boundary (if any): 0       |
| Scheduled Monument                         | Distance: 1242m - Village cross, Towngate                               |
|  | % Overlap with Site Boundary (if any):                                  |

| Conservation Area                            | Distance: 714m - Market Deeping Conservation Area  |
|--|--|
|  | % Overlap with Site Boundary (if any):   |
| Registered Park and Garden                   | Distance: 5711m - Greatford Hall   |
|  | % Overlap with Site Boundary (if any):   |
| LANDSCAPE                                    |  |
| Tree Preservation Order (TPO)                | Distance: 421m - 113-Market Deeping (Lady Margarets Avenue)                                      |
|  | No. of TPO's within Site Boundary (if any): 0  |
|  |  |
| Flood Zone 2                                 | Distance: 628  |
|  | % Overlap with Site Boundary (if any):   |
| Flood Zone 3                                 | Distance: 628  |
|  | % Overlap with Site Boundary (if any):   |
| LAND, SOIL, AND WATER RESOURCES              |  |
| Agricultural Land Classification – Grade I   | % Overlap with Site Boundary (if any): No Overlap with Grade 1 Agricultural Land                 |
| Agricultural Land Classification – Grade II  | % Overlap with Site Boundary (if any): 97% - Overlap with Grade 2 Agricultural Land              |
| Agricultural Land Classification – Grade III | % Overlap with Site Boundary (if any): 3% - Overlap with Grade 3 Agricultural Land               |
| Mineral Safeguarding Area                    | % Overlap with Site Boundary (if any): Sand and Gravel Minerals Safeguarding Area (100% Overlap) |
| Mineral Consultation Area                    | % Overlap with Site Boundary (if any):   |
|  |  |
| River  | Distance: 1266m  |
|  | % Overlap with Site Boundary (if any):   |
| Source Protection Zone                       | % Overlap with Site Boundary (if any): No overlap with Source Protection Zones                   |
| COMMUNITY WELLBEING                          |  |
| Employment Site                              | Distance: 310m - SKLP177   |
|  | % Overlap with Site Boundary (if any):   |
| Primary Service - Shop                       | Distance: 558m   |
|  | No. of Shops within Site Boundary (if any): 0  |
| Primary Service – Primary School             | Distance: 606m   |
|  | No. of Primary Schools within Site Boundary (if any): 0  |
| Primary Service – Secondary School/College   | Distance: 1354m  |
|  | No. of Secondary Schools/Colleges within Site Boundary (if any): 0                               |
| Primary Service – Surgery                    | Distance: 625m   |
|  | No. of Surgeries within Site Boundary (if any): 0  |
| Town Centre                                  | Distance: 1114m - Deepings Town Centre   |
|  | % Overlap with Site Boundary (if any):   |
| Open Space                                   | Distance: 268m - Deeping Sports and Social Club  |
|  | % Overlap with Site Boundary (if any):   |
| TRANSPORTATION                               |  |
| Bus Route                                    | Distance: 1163m  |
| Bus Stop                                     | Distance: 462m   |
|  | No. of Bus Stops within Site Boundary (if any): 0  |
| Train Station                                | Distance: 12402m   |
|  |  |
|  | No. of Train Stations within Site Boundary (if any): 0   |

## <u>SKPR-55</u>

| Site Name | Land at Peterborough Road, Market Deeping     |
|-----------|---|
| Onerraine | Land at 1 otorborough 1 toda, martiet Dooping |

Site Area (ha) 3.7



| Assessed Site                              | 100 0 100 200 300 400 500 m  |
|--|--|
| AIR QUALITY                                |  |
| Air Quality Management Area (AQMA)         | Distance: 14981m - AQMA No.1                                       |
|  | % Overlap with Site Boundary (if any):                             |
| BIODIVERSITY AND GEODIVERSITY              |  |
| Internationally Protected Site             | Distance: 5526m - Special Area of Conservation (SAC)               |
|  | % Overlap with Site Boundary (if any):                             |
| Site of Special Scientific Interest (SSSI) | Distance:1691m - Langtoft Gravel Pits                              |
|  | % Overlap with Site Boundary (if any):                             |
| Local Geological Site                      | Distance: 3753m - Baston No. 2 Pit                                 |
|  | % Overlap with Site Boundary (if any):                             |
| Regionally Important Geological Site       | Distance:  |
|  | % Overlap with Site Boundary (if any):                             |
| Local Wildlife Site                        | Distance: 1133m - Deeping Mill Stream                              |
|  | % Overlap with Site Boundary (if any):                             |
| Local Nature Reserve                       | Distance: 9978m - Grimeshaw Wood                                   |
|  | % Overlap with Site Boundary (if any):                             |
| Ancient Woodland                           | Distance: 5703m - Park Wood  |
|  | % Overlap with Site Boundary (if any):                             |
| Priority Habitat                           | Distance: 1124m - Deciduous woodland                               |
|  | % Overlap with Site Boundary (if any):                             |
| HISTORIC ENVIRONMENT                       |  |
| Grade I Listed Building                    | Distance: 814m - Church Of St. Guthlac                             |
|  | No. of Grade I Listed Buildings within Site Boundary (if any): 0   |
| Grade II* Listed Building                  | Distance: 1528m - Molecey'S Mill And The Granary                   |
|  | No. of Grade II* Listed Buildings within Site Boundary (if any): 0 |
| Grade II Listed Building                   | Distance: 199m - 2 Barns And Outbuilding At Towngate Farm          |
|  | No. of Grade II Listed Buildings within Site Boundary (if any): 0  |
| Scheduled Monument                         | Distance: 261m - Village cross, Towngate                           |
|  | % Overlap with Site Boundary (if any):                             |

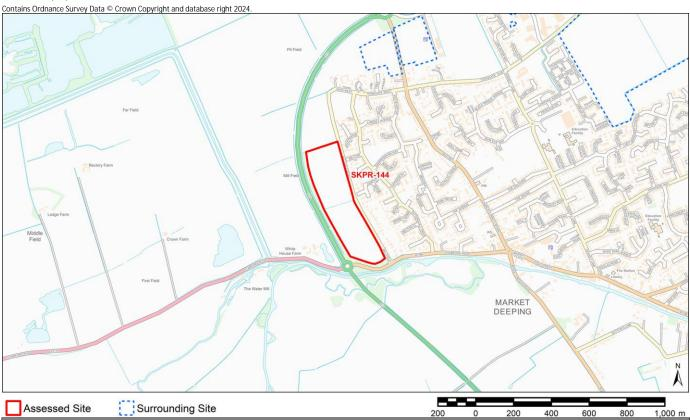
| Distance: 671m - Market Deeping Conservation Area  |
|--|
| % Overlap with Site Boundary (if any):   |
| Distance: 4549m - Greatford Hall   |
| % Overlap with Site Boundary (if any):   |
|  |
| Distance: 58m - 328- Market Deeping Northfield Road  |
| No. of TPO's within Site Boundary (if any): 1  |
|  |
| Distance: 469  |
| % Overlap with Site Boundary (if any):   |
| Distance: 469  |
| % Overlap with Site Boundary (if any):   |
|  |
| % Overlap with Site Boundary (if any): No Overlap with Grade 1 Agricultural Land                 |
| % Overlap with Site Boundary (if any): 100% - Overlap with Grade 2 Agricultural Land             |
| % Overlap with Site Boundary (if any): No Overlap with Grade 3 Agricultural Land                 |
| % Overlap with Site Boundary (if any): Sand and Gravel Minerals Safeguarding Area (100% Overlap) |
| % Overlap with Site Boundary (if any):   |
| Distance: 1120m  |
| % Overlap with Site Boundary (if any):   |
| % Overlap with Site Boundary (if any): No overlap with Source Protection Zones                   |
|  |
| Distance: 0m - SKLP281   |
| % Overlap with Site Boundary (if any): 100   |
| Distance: 880m   |
| No. of Shops within Site Boundary (if any): 0  |
| Distance: 894m   |
| No. of Primary Schools within Site Boundary (if any): 0  |
| Distance: 2244m  |
| No. of Secondary Schools/Colleges within Site Boundary (if any): 0                               |
| Distance: 589m   |
| No. of Surgeries within Site Boundary (if any): 0  |
| Distance: 1166m - Deepings Town Centre   |
| % Overlap with Site Boundary (if any):   |
| Distance: 237m - North of Towngate West  |
|  |
| % Overlap with Site Boundary (if any):   |
| % Overlap with Site Boundary (if any):   |
| % Overlap with Site Boundary (if any):<br>Distance: 84m  |
|  |
| Distance: 84m  |
| Distance: 84m<br>Distance: 254m  |
| Distance: 84m         Distance: 254m         No. of Bus Stops within Site Boundary (if any): 0   |
|  |

# <u>SKPR-144</u>

Site Name

Land to the West Millfield Road/East of A15, Market Deeping 11.1

Site Area (ha)



| AIR QUALITY                                |  |  |
|--|--|--|
| Air Quality Management Area (AQMA)         | Distance: 14551m - AQMA No.1                                       |  |
|  | % Overlap with Site Boundary (if any):                             |  |
| BIODIVERSITY AND GEODIVERSITY              |  |  |
| Internationally Protected Site             | Distance: 6330m - Special Area of Conservation (SAC)               |  |
|  | % Overlap with Site Boundary (if any):                             |  |
| Site of Special Scientific Interest (SSSI) | Distance:1520m - Langtoft Gravel Pits                              |  |
|  | % Overlap with Site Boundary (if any):                             |  |
| Local Geological Site                      | Distance: 4618m - Baston No. 2 Pit                                 |  |
|  | % Overlap with Site Boundary (if any):                             |  |
| Regionally Important Geological Site       | Distance:  |  |
|  | % Overlap with Site Boundary (if any):                             |  |
| Local Wildlife Site                        | Distance: 345m - Deeping Mill Stream                               |  |
|  | % Overlap with Site Boundary (if any):                             |  |
| Local Nature Reserve                       | Distance: 9281m - Grimeshaw Wood                                   |  |
|  | % Overlap with Site Boundary (if any):                             |  |
| Ancient Woodland                           | Distance: 5133m - Rice Wood  |  |
|  | % Overlap with Site Boundary (if any):                             |  |
| Priority Habitat                           | Distance: 337m - Deciduous woodland                                |  |
|  | % Overlap with Site Boundary (if any):                             |  |
|  |  |  |
|  |  |  |
| Grade I Listed Building                    | Distance: 721m - Church Of St. Guthlac                             |  |
|  | No. of Grade I Listed Buildings within Site Boundary (if any): 0   |  |
| Grade II* Listed Building                  | Distance: 644m - Molecey'S Mill And The Granary                    |  |
|  | No. of Grade II* Listed Buildings within Site Boundary (if any): 0 |  |
| Grade II Listed Building                   | Distance: 502m - Pigeoncote At Market Deeping Mill                 |  |
|  | No. of Grade II Listed Buildings within Site Boundary (if any): 0  |  |
| Scheduled Monument                         | Distance: 673m - Village cross, Towngate                           |  |
|  | % Overlap with Site Boundary (if any):                             |  |

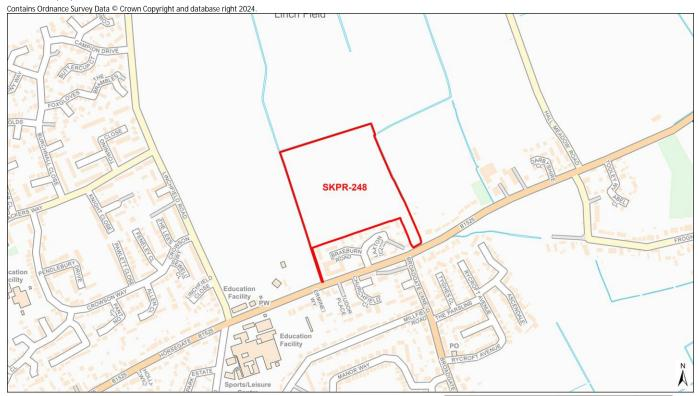
| Conservation Area                            | Distance: 609m - Market Deeping Conservation Area  |
|--|--|
|  | % Overlap with Site Boundary (if any):   |
| Registered Park and Garden                   | Distance: 4299m - Greatford Hall   |
|  | % Overlap with Site Boundary (if any):   |
| LANDSCAPE                                    |  |
| Tree Preservation Order (TPO)                | Distance: 250m - 241- Market Deeping Millfield   |
|  | No. of TPO's within Site Boundary (if any): 0  |
|  |  |
| Flood Zone 2                                 | Distance: 344  |
|  | % Overlap with Site Boundary (if any):   |
| Flood Zone 3                                 | Distance: 347  |
|  | % Overlap with Site Boundary (if any):   |
| LAND, SOIL, AND WATER RESOURCES              |  |
| Agricultural Land Classification – Grade I   | % Overlap with Site Boundary (if any): No Overlap with Grade 1 Agricultural Land                 |
| Agricultural Land Classification – Grade II  | % Overlap with Site Boundary (if any): No Overlap with Grade 2 Agricultural Land                 |
| Agricultural Land Classification – Grade III | % Overlap with Site Boundary (if any): 100% - Overlap with Grade 3 Agricultural Land             |
| Mineral Safeguarding Area                    | % Overlap with Site Boundary (if any): Sand and Gravel Minerals Safeguarding Area (100% Overlap) |
| Mineral Consultation Area                    | % Overlap with Site Boundary (if any):   |
| River  | Distance: 336m   |
|  | % Overlap with Site Boundary (if any):   |
| Source Protection Zone                       | % Overlap with Site Boundary (if any): No overlap with Source Protection Zones                   |
| COMMUNITY WELLBEING                          |  |
| Employment Site                              | Distance: 797m - SKLP281   |
|  | % Overlap with Site Boundary (if any):   |
| Primary Service - Shop                       | Distance: 1095m  |
|  | No. of Shops within Site Boundary (if any): 0  |
| Primary Service – Primary School             | Distance: 1121m  |
|  | No. of Primary Schools within Site Boundary (if any): 0  |
| Primary Service – Secondary School/College   | Distance: 2356m  |
|  | No. of Secondary Schools/Colleges within Site Boundary (if any): 0                               |
| Primary Service – Surgery                    | Distance: 1164m  |
|  | No. of Surgeries within Site Boundary (if any): 0  |
| Town Centre                                  | Distance: 881m - Deepings Town Centre  |
|  | % Overlap with Site Boundary (if any):   |
| Open Space                                   | Distance: 251m - Tattershall Drive/Sandringham Way   |
|  | % Overlap with Site Boundary (if any):   |
| TRANSPORTATION                               |  |
| Bus Route                                    | Distance: 290m   |
| Bus Stop                                     | Distance: 665m   |
|  | No. of Bus Stops within Site Boundary (if any): 0  |
| Train Station                                | Distance: 10656m   |
|  | No. of Train Stations within Site Boundary (if any): 0   |
|  | Distance: 3m - Market Deeping deletion of Part FP2 06.06.00 LCC                                  |

# SKPR-248

Site Name

Land on the north side of Spalding Road, Deeping St James 7

Site Area (ha)



| Assessed Site Surrounding Site             | 100 0 100 200 300 400 500 m  |
|--|--|
| AIR QUALITY                                |  |
| Air Quality Management Area (AQMA)         | Distance: 13212m - AQMA No.1   |
|  | % Overlap with Site Boundary (if any):   |
| BIODIVERSITY AND GEODIVERSITY              |  |
| Internationally Protected Site             | Distance: 6829m - Special Area of Conservation (SAC)                                 |
|  | % Overlap with Site Boundary (if any):   |
| Site of Special Scientific Interest (SSSI) | Distance:2488m - Cross Drain   |
|  | % Overlap with Site Boundary (if any):   |
| Local Geological Site                      | Distance: 2982m - Deeping Lakes  |
|  | % Overlap with Site Boundary (if any):   |
| Regionally Important Geological Site       | Distance:  |
|  | % Overlap with Site Boundary (if any):   |
| Local Wildlife Site                        | Distance: 2222m - Deeping Mill Stream  |
|  | % Overlap with Site Boundary (if any):   |
| Local Nature Reserve                       | Distance: 8935m - Grimeshaw Wood   |
|  | % Overlap with Site Boundary (if any):   |
| Ancient Woodland                           | Distance: 6270m - Rice Wood  |
|  | % Overlap with Site Boundary (if any):   |
| Priority Habitat                           | Distance: 668m - Coastal and floodplain grazing marsh                                |
|  | % Overlap with Site Boundary (if any):   |
| HISTORIC ENVIRONMENT                       |  |
| Grade I Listed Building                    | Distance: 814m - Church Of St. James   |
|  | No. of Grade I Listed Buildings within Site Boundary (if any): 0                     |
| Grade II* Listed Building                  | Distance: 785m - Priory Farmhouse  |
|  | No. of Grade II* Listed Buildings within Site Boundary (if any): 0                   |
| Grade II Listed Building                   | Distance: 829m - Three Table Tombs 6 Yards From South Side Of Church Of St.<br>James |
|  | No. of Grade II Listed Buildings within Site Boundary (if any): 0                    |
| Scheduled Monument                         | Distance: 924m - Village cross and lock-up, Deeping St James                         |

|  | % Overlap with Site Boundary (if any):  |
|--|---|
| Conservation Area                            | Distance: 668m - Deeping St James Conservation Area   |
|  | % Overlap with Site Boundary (if any):  |
| Registered Park and Garden                   | Distance: 6750m - Greatford Hall  |
|  | % Overlap with Site Boundary (if any):  |
| LANDSCAPE                                    |   |
| Tree Preservation Order (TPO)                | Distance: 516m - 357- Deeping St James 117 Spalding Road  |
|  | No. of TPO's within Site Boundary (if any): 0   |
|  |   |
| Flood Zone 2                                 | Distance: 10  |
|  | % Overlap with Site Boundary (if any): 29   |
| Flood Zone 3                                 | Distance: 10  |
|  | % Overlap with Site Boundary (if any): 29   |
| LAND, SOIL, AND WATER RESOURCES              |   |
| Agricultural Land Classification – Grade I   | % Overlap with Site Boundary (if any): No Overlap with Grade 1 Agricultural Land                    |
| Agricultural Land Classification – Grade II  | % Overlap with Site Boundary (if any): No Overlap with Grade 2 Agricultural Land                    |
| Agricultural Land Classification – Grade III | % Overlap with Site Boundary (if any): 100% - Overlap with Grade 3 Agricultural Land                |
| Mineral Safeguarding Area                    | % Overlap with Site Boundary (if any): Sand and Gravel Minerals Safeguarding Area<br>(100% Overlap) |
| Mineral Consultation Area                    | % Overlap with Site Boundary (if any):  |
| River  | Distance: 900m  |
|  | % Overlap with Site Boundary (if any):  |
| Source Protection Zone                       | % Overlap with Site Boundary (if any): No overlap with Source Protection Zones                      |
| COMMUNITY WELLBEING                          |   |
| Employment Site                              | Distance: 1175m - SKLP177   |
|  | % Overlap with Site Boundary (if any):  |
| Primary Service - Shop                       | Distance: 541m  |
|  | No. of Shops within Site Boundary (if any): 0   |
| Primary Service – Primary School             | Distance: 605m  |
|  | No. of Primary Schools within Site Boundary (if any): 0   |
| Primary Service – Secondary School/College   | Distance: 443m  |
|  | No. of Secondary Schools/Colleges within Site Boundary (if any): 0                                  |
| Primary Service – Surgery                    | Distance: 1663m   |
|  | No. of Surgeries within Site Boundary (if any): 0   |
| Town Centre                                  | Distance: 1453m - Deepings Town Centre  |
|  | % Overlap with Site Boundary (if any):  |
| Open Space                                   | Distance: 139m - Corner of Linchfield Road and Spalding Road  |
|  | % Overlap with Site Boundary (if any):  |
| TRANSPORTATION                               |   |
| Bus Route                                    | Distance: 242m  |
| Bus Stop                                     | Distance: 224m  |
|  | No. of Bus Stops within Site Boundary (if any): 0   |
| Train Station                                | Distance: 11938m  |
|  | No. of Train Stations within Site Boundary (if any): 0  |
| Public Right of Way (PROW)                   | Distance: 271m - No name associated   |

Notes: \* Distances from sites to constraints have been calculated from a single point at the centre of each site boundary

\*\* % Overlaps and Point Counts have been generated using the full extent of the site boundary of each site